# Local Government Tribal Consultation List Request NATIVE AMERIAN HERITAGE COMMISSION

915 Capitol Mall, RM 364 Sacramento, CA 95814 (916) 373-3710 (916) 373-5471 – Fax nahc@nahc.ca.gov

**Date:** 04/02/2019

# **Type of List Requested**

	■ CEQA Tribal Consultation List (AB 52) — Per Public Resource Code §21080.3, subs. (b), (d), (e) and 21080.3						
☐ General Plan (SB 18) – Per Government Code §65352.3.  Local Action Type:							
	☐General Plan	☐General Plan Element	☐General Plan Amendment				

□ Specific Plan Amendment □ Pre-planning Outreach

## **Required Information**

Project Title: ALTA2019-09 LACO Hartley Street PIP Lakeport Project

Local Government/Lead Agency: City of Lakeport

Contact Person: Nicholas Radtkey (Alta Archaeological Consulting)

Street Address: 15 Third Street

☐ Specific Plan

City: Santa Rosa Zip: 95404

Phone: (707) 544-4206 Fax: (707) 546-2135

Email: n.radtkey@altaac.com

**Specific Area Subject to Proposed Action** 

County: Lake City/Community: Lakeport

**Project Description:** The project proponent is proposing to improve pedestrian access along Hartley Street in the City of Lakeport. The project proposes to construct sidewalks along the western side of Hartley Street from 19<sup>th</sup> street to the northerly City Limits, and to provide crosswalks to access the eastern side of the street. The project further entails installation of fencing and retaining walls. The total length of the project is approximately 3000 feet within the City Limits (see Map 1).

### **Additional Request**

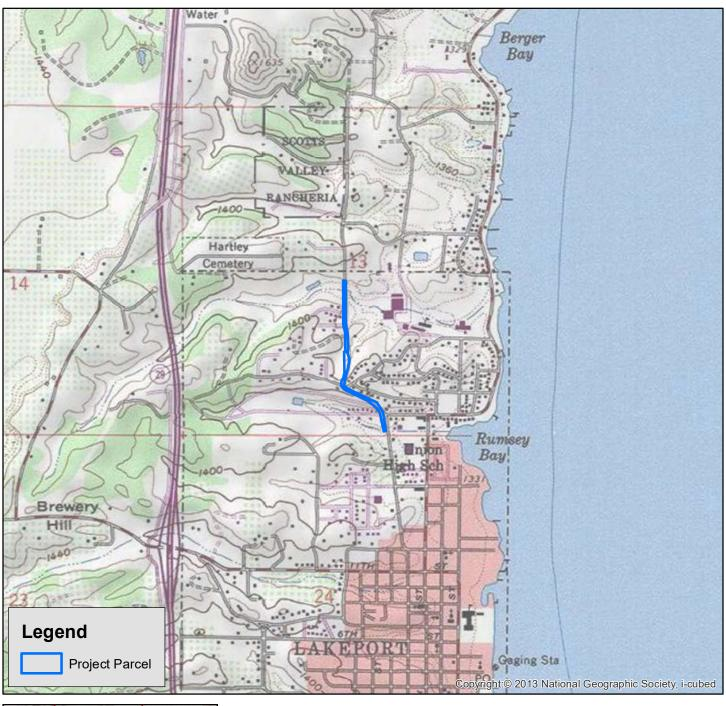
■ Sacred Lands File Search – Required Information

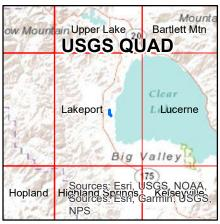
USGS 7.5' Quadrangle Name(s): Lakeport

Township: 14 North Range: 10 West

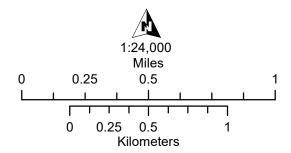
Section(s): 13, Mount Diablo Base and Meridian

Figure 2. Project Location











STATE OF CALIFORNIA Gavin Newsom, Governor

#### NATIVE AMERICAN HERITAGE COMMISSION

Cultural and Environmental Department 1550 Harbor Blvd., Suite 100

West Sacramento, CA 95691 Phone: (916) 373-3710

Email: nahc@nahc.ca.gov
Website: http://www.nahc.ca.gov

April 15, 2019

Nicholas Radtkey Alta Archaeological Consulting

VIA Email to: n.radtkey@altaac.com

RE: Native American Tribal Consultation, Pursuant to the Assembly Bill 52 (AB 52), Amendments to the California Environmental Quality Act (CEQA) (Chapter 532, Statutes of 2014), Public Resources Code Sections 5097.94 (m), 21073, 21074, 21080.3.1, 21080.3.2, 21082.3, 21083.09, 21084.2 and 21084.3, ALTA2019-09 LACO Hartley Street PIP Lakeport Project, Lake County.

Dear Mr. Radtkey:

Pursuant to Public Resources Code section 21080.3.1 (c), attached is a consultation list of tribes that are traditionally and culturally affiliated with the geographic area of the above-listed project. Please note that the intent of the AB 52 amendments to CEQA is to avoid and/or mitigate impacts to tribal cultural resources, (Pub. Resources Code §21084.3 (a)) ("Public agencies shall, when feasible, avoid damaging effects to any tribal cultural resource.")

Public Resources Code sections 21080.3.1 and 21084.3(c) require CEQA lead agencies to consult with California Native American tribes that have requested notice from such agencies of proposed projects in the geographic area that are traditionally and culturally affiliated with the tribes on projects for which a Notice of Preparation or Notice of Negative Declaration or Mitigated Negative Declaration has been filed on or after July 1, 2015. Specifically, Public Resources Code section 21080.3.1 (d) provides:

Within 14 days of determining that an application for a project is complete or a decision by a public agency to undertake a project, the lead agency shall provide formal notification to the designated contact of, or a tribal representative of, traditionally and culturally affiliated California Native American tribes that have requested notice, which shall be accomplished by means of at least one written notification that includes a brief description of the proposed project and its location, the lead agency contact information, and a notification that the California Native American tribe has 30 days to request consultation pursuant to this section.

The AB 52 amendments to CEQA law does not preclude initiating consultation with the tribes that are culturally and traditionally affiliated within your jurisdiction prior to receiving requests for notification of projects in the tribe's areas of traditional and cultural affiliation. The Native American Heritage Commission (NAHC) recommends, but does not require, early consultation as a best practice to ensure that lead agencies receive sufficient information about cultural resources in a project area to avoid damaging effects to tribal cultural resources.

The NAHC also recommends, but does not require that agencies should also include with their notification letters, information regarding any cultural resources assessment that has been completed on the area of potential effect (APE), such as:



1. The results of any record search that may have been conducted at an Information Center of the California Historical Resources Information System (CHRIS), including, but not limited to:

A listing of any and all known cultural resources that have already been recorded on or adjacent

to the APE, such as known archaeological sites;

Copies of any and all cultural resource records and study reports that may have been provided

by the Information Center as part of the records search response;

Whether the records search indicates a low, moderate, or high probability that unrecorded

cultural resources are located in the APE; and

If a survey is recommended by the Information Center to determine whether previously

unrecorded cultural resources are present.

2. The results of any archaeological inventory survey that was conducted, including:

Any report that may contain site forms, site significance, and suggested mitigation measures.

All information regarding site locations, Native American human remains, and associated funerary objects should be in a separate confidential addendum, and not be made available for

public disclosure in accordance with Government Code section 6254.10.

3. The result of any Sacred Lands File (SLF) check conducted through the Native American Heritage Commission was positive. Please contact the Pomo tribes on the attached list for more information.

Commission was positive. I loads contact the Forms those on the attached not for more into

4. Any ethnographic studies conducted for any area including all or part of the APE; and

5. Any geotechnical reports regarding all or part of the APE.

Lead agencies should be aware that records maintained by the NAHC and CHRIS are not exhaustive and a negative response to these searches does not preclude the existence of a tribal cultural resource. A tribe

may be the only source of information regarding the existence of a tribal cultural resource.

This information will aid tribes in determining whether to request formal consultation. In the event that they

do, having the information beforehand will help to facilitate the consultation process.

If you receive notification of change of addresses and phone numbers from tribes, please notify the NAHC.

With your assistance, we can assure that our consultation list remains current.

If you have any questions, please contact me at my email address: katy.sanchez@nahc.ca.gov

Sincerely,

KATY SANCHEZ

Katy Sanche 3

Associate Environmental Planner

Attachment

# **Native American Heritage Commission Tribal Consultation List** 04/12/2019

Big Valley Band of Pomo Indians Anthony Jack, Chairperson 2726 Mission Rancheria Rd. Pomo , CA 95453 Lakeport

ajack@big-valley.net

(707) 263-3924 Ext. 103

2275 Silk Road

Wappo

, CA 95492 Windsor scottg@mishewalwappotribe.com

Scott Gabaldon, Chairperson

(707) 494-9159

Elem Indian Colony Pomo Tribe Agustin Garcia, Chairperson

P.O. Box 757/ 16170 Main Stre Southeasterm Pomo

Lower Lake CA 95457 k.cole@elemindiancolonv.org

(707) 994-3400

Robinson Rancheria Band of Pomo Indians

Mishewal-Wappo Tribe of Alexander Valley

Eddie J. Crandall. Chairperson

P.O. Box 4015 Pomo

, CA 95464 Nice

tavilabasket@yahoo.com

(707) 275-0527

Habematolel Pomo of Upper Lake

Sherry Treppa. Chairperson P.O. Box 516

, CA 95485 Upper Lake

Pomo

(707) 275-0734

Pomo

Koi Nation of Northern California

Darin Beltran, Chairperson

P.O. Box 3162 Santa Rosa , CA 95402

kn@koination.com

(707) 758-7408

Scotts Valley Band of Pomo Indians

Shawn Davis, Chairperson

1005 Parallel Drive Pomo Lakeport , CA 95453 Wailaki

shawn.davis@sv-nsn.gov

(707) 263-4220

Middletown Rancheria Jose Simon III. Chairperson P.O. Box 1035

Pomo Middletown , CA 95461

Lake Miwok

sshope@middletownrancheria.

(707) 987-3670 Office

This list is current only as of the date of this document and is based on the information available to the Commission on the date it was produced.

Distribution of this list does not relieve any person of statutory responsibility as defined in Section 7050,5 of the Health and Safety Code, Section 50 97.94 of the Public Resources Code and Section 5097.98 of the Public Resources Code.

This list is applicable only for consultation with Native American tribes under Public Resources Code Sections 21080.1, 21080.3.1, and 21080.3.2 for proposed: ALTA2019-09 LACO Hartley Street PIP Lakeport Project, Lake County.



Big Valley Band of Pomo Anthony Jack, Chairperson 2726 Mission Rancheria Road Lakeport, CA 95453

Re: Invitation to Begin Consultation with Tribe - Hartley Street Pedestrian Improvements Project, City of Lakeport, Lake County, California

Dear Chairperson,

The purpose of this letter is to begin consultation on the Hartley Street Pedestrian Improvement Project. The City of Lakeport (City) plans to improve pedestrian access along Hartley Street within the City of Lakeport. Hartley Street provides access to the westerly edge of three Lakeport schools including elementary, junior high and high school campuses. The project includes construction of sidewalks along the western side of Hartley Street from 19<sup>th</sup> street to the northerly City limits, and to provide crosswalks to access the eastern side of the street. The project also entails installation of fencing and retaining walls. The total length of the project is approximately 3000 feet.

The proposed project is located in within the city limits of Lakeport along Hartley Street from 19<sup>th</sup> Street to the northerly city limits. The project area is located in Township 14 North, Range 10 West, in Section 13 of the Lakeport 7.5' USGS topographic quadrangle map. Attached to this letter is a copy of a topographic map and project area map that indicate the project location and boundaries.

Assembly Bill 52, which went into effect in July 2015, is an amendment to CEQA Section 5097.94 of the Public Resources Code. AB52 established a proactive consultation process with all California Native American tribes identified by the Native American Heritage Commission (NAHC) with cultural ties to an area. This process is implemented on projects that file a notice of preparation for an EIR or notice of intent to adopt a negative or mitigated negative declaration. Under AB52, the lead agency is required to consult with tribes at tribal request. The bill further created a new class of resources under CEQA known as Tribal Cultural Resources (TCRs).

The City has retained Alta Archaeological Consulting (ALTA) to conduct the archaeological and cultural resource surveys for this project. Mr. Alex DeGeorgey, ALTA Principal Investigator, will be contacting you shortly to initiate Native American consultation on this project. As part of this effort, Alex DeGeorgey will ask if the Tribe knows of any culturally sensitive locations at or near the project location and if the Tribe has concerns regarding the proposed project.

The City understands the sensitive nature of the environmental studies with regard to discussions on cultural resources and other environmental impacts which may affect your community. Due to this your interest and participation is invaluable to the process. The City wants to ensure that the Tribe's concerns are treated with respect and that these are addressed to the Tribe's satisfaction.

Sincerely,

Alex DeGeorgey, MA, RPA Principal Investigator

**Attachments:** Project Location Map



Elem Indian Colony Pomo Tribe Agustin Garcia, Chairperson 16170 Main Street Lower Lake, CA 95457

Re: Invitation to Begin Consultation with Tribe - Hartley Street Pedestrian Improvements Project, City of Lakeport, Lake County, California

Dear Chairperson,

The purpose of this letter is to begin consultation on the Hartley Street Pedestrian Improvement Project. The City of Lakeport (City) plans to improve pedestrian access along Hartley Street within the City of Lakeport. Hartley Street provides access to the westerly edge of three Lakeport schools including elementary, junior high and high school campuses. The project includes construction of sidewalks along the western side of Hartley Street from 19<sup>th</sup> street to the northerly City limits, and to provide crosswalks to access the eastern side of the street. The project also entails installation of fencing and retaining walls. The total length of the project is approximately 3000 feet.

The proposed project is located in within the city limits of Lakeport along Hartley Street from 19<sup>th</sup> Street to the northerly city limits. The project area is located in Township 14 North, Range 10 West, in Section 13 of the Lakeport 7.5' USGS topographic quadrangle map. Attached to this letter is a copy of a topographic map and project area map that indicate the project location and boundaries.

Assembly Bill 52, which went into effect in July 2015, is an amendment to CEQA Section 5097.94 of the Public Resources Code. AB52 established a proactive consultation process with all California Native American tribes identified by the Native American Heritage Commission (NAHC) with cultural ties to an area. This process is implemented on projects that file a notice of preparation for an EIR or notice of intent to adopt a negative or mitigated negative declaration. Under AB52, the lead agency is required to consult with tribes at tribal request. The bill further created a new class of resources under CEQA known as Tribal Cultural Resources (TCRs).

The City has retained Alta Archaeological Consulting (ALTA) to conduct the archaeological and cultural resource surveys for this project. Mr. Alex DeGeorgey, ALTA Principal Investigator, will be contacting you shortly to initiate Native American consultation on this project. As part of this effort, Alex DeGeorgey will ask if the Tribe knows of any culturally sensitive locations at or near the project location and if the Tribe has concerns regarding the proposed project.

The City understands the sensitive nature of the environmental studies with regard to discussions on cultural resources and other environmental impacts which may affect your community. Due to this your interest and participation is invaluable to the process. The City wants to ensure that the Tribe's concerns are treated with respect and that these are addressed to the Tribe's satisfaction.

Sincerely,

Alex DeGeorgey, MA, RPA Principal Investigator

**Attachments:** Project Location Map



Habematolel Pomo of Upper Lake Sherry Treppa, Chairperson P.O. Box 516 Upper Lake, CA 95485

Re: Invitation to Begin Consultation with Tribe - Hartley Street Pedestrian Improvements Project, City of Lakeport, Lake County, California

Dear Chairperson,

The purpose of this letter is to begin consultation on the Hartley Street Pedestrian Improvement Project. The City of Lakeport (City) plans to improve pedestrian access along Hartley Street within the City of Lakeport. Hartley Street provides access to the westerly edge of three Lakeport schools including elementary, junior high and high school campuses. The project includes construction of sidewalks along the western side of Hartley Street from 19<sup>th</sup> street to the northerly City limits, and to provide crosswalks to access the eastern side of the street. The project also entails installation of fencing and retaining walls. The total length of the project is approximately 3000 feet.

The proposed project is located in within the city limits of Lakeport along Hartley Street from 19<sup>th</sup> Street to the northerly city limits. The project area is located in Township 14 North, Range 10 West, in Section 13 of the Lakeport 7.5' USGS topographic quadrangle map. Attached to this letter is a copy of a topographic map and project area map that indicate the project location and boundaries.

Assembly Bill 52, which went into effect in July 2015, is an amendment to CEQA Section 5097.94 of the Public Resources Code. AB52 established a proactive consultation process with all California Native American tribes identified by the Native American Heritage Commission (NAHC) with cultural ties to an area. This process is implemented on projects that file a notice of preparation for an EIR or notice of intent to adopt a negative or mitigated negative declaration. Under AB52, the lead agency is required to consult with tribes at tribal request. The bill further created a new class of resources under CEQA known as Tribal Cultural Resources (TCRs).

The City has retained Alta Archaeological Consulting (ALTA) to conduct the archaeological and cultural resource surveys for this project. Mr. Alex DeGeorgey, ALTA Principal Investigator, will be contacting you shortly to initiate Native American consultation on this project. As part of this effort, Alex DeGeorgey will ask if the Tribe knows of any culturally sensitive locations at or near the project location and if the Tribe has concerns regarding the proposed project.

The City understands the sensitive nature of the environmental studies with regard to discussions on cultural resources and other environmental impacts which may affect your community. Due to this your interest and participation is invaluable to the process. The City wants to ensure that the Tribe's concerns are treated with respect and that these are addressed to the Tribe's satisfaction.

Sincerely,

Alex DeGeorgey, MA, RPA Principal Investigator

**Attachments:** Project Location Map



Koi Nation of Northern California Darin Beltran, Chairperson P.O. Box 3162 Santa Rosa, CA 95402

Re: Invitation to Begin Consultation with Tribe - Hartley Street Pedestrian Improvements Project, City of Lakeport, Lake County, California

Dear Chairperson,

The purpose of this letter is to begin consultation on the Hartley Street Pedestrian Improvement Project. The City of Lakeport (City) plans to improve pedestrian access along Hartley Street within the City of Lakeport. Hartley Street provides access to the westerly edge of three Lakeport schools including elementary, junior high and high school campuses. The project includes construction of sidewalks along the western side of Hartley Street from 19<sup>th</sup> street to the northerly City limits, and to provide crosswalks to access the eastern side of the street. The project also entails installation of fencing and retaining walls. The total length of the project is approximately 3000 feet.

The proposed project is located in within the city limits of Lakeport along Hartley Street from 19<sup>th</sup> Street to the northerly city limits. The project area is located in Township 14 North, Range 10 West, in Section 13 of the Lakeport 7.5' USGS topographic quadrangle map. Attached to this letter is a copy of a topographic map and project area map that indicate the project location and boundaries.

Assembly Bill 52, which went into effect in July 2015, is an amendment to CEQA Section 5097.94 of the Public Resources Code. AB52 established a proactive consultation process with all California Native American tribes identified by the Native American Heritage Commission (NAHC) with cultural ties to an area. This process is implemented on projects that file a notice of preparation for an EIR or notice of intent to adopt a negative or mitigated negative declaration. Under AB52, the lead agency is required to consult with tribes at tribal request. The bill further created a new class of resources under CEQA known as Tribal Cultural Resources (TCRs).

The City has retained Alta Archaeological Consulting (ALTA) to conduct the archaeological and cultural resource surveys for this project. Mr. Alex DeGeorgey, ALTA Principal Investigator, will be contacting you shortly to initiate Native American consultation on this project. As part of this effort, Alex DeGeorgey will ask if the Tribe knows of any culturally sensitive locations at or near the project location and if the Tribe has concerns regarding the proposed project.

The City understands the sensitive nature of the environmental studies with regard to discussions on cultural resources and other environmental impacts which may affect your community. Due to this your interest and participation is invaluable to the process. The City wants to ensure that the Tribe's concerns are treated with respect and that these are addressed to the Tribe's satisfaction.

Sincerely,

Alex DeGeorgey, MA, RPA Principal Investigator

**Attachments:** Project Location Map



Middletown Rancheria Jose Simon III, Chairperson P.O. Box 1035 Middletown, CA 95461

Re: Invitation to Begin Consultation with Tribe - Hartley Street Pedestrian Improvements Project, City of Lakeport, Lake County, California

Dear Chairperson,

The purpose of this letter is to begin consultation on the Hartley Street Pedestrian Improvement Project. The City of Lakeport (City) plans to improve pedestrian access along Hartley Street within the City of Lakeport. Hartley Street provides access to the westerly edge of three Lakeport schools including elementary, junior high and high school campuses. The project includes construction of sidewalks along the western side of Hartley Street from 19<sup>th</sup> street to the northerly City limits, and to provide crosswalks to access the eastern side of the street. The project also entails installation of fencing and retaining walls. The total length of the project is approximately 3000 feet.

The proposed project is located in within the city limits of Lakeport along Hartley Street from 19<sup>th</sup> Street to the northerly city limits. The project area is located in Township 14 North, Range 10 West, in Section 13 of the Lakeport 7.5' USGS topographic quadrangle map. Attached to this letter is a copy of a topographic map and project area map that indicate the project location and boundaries.

Assembly Bill 52, which went into effect in July 2015, is an amendment to CEQA Section 5097.94 of the Public Resources Code. AB52 established a proactive consultation process with all California Native American tribes identified by the Native American Heritage Commission (NAHC) with cultural ties to an area. This process is implemented on projects that file a notice of preparation for an EIR or notice of intent to adopt a negative or mitigated negative declaration. Under AB52, the lead agency is required to consult with tribes at tribal request. The bill further created a new class of resources under CEQA known as Tribal Cultural Resources (TCRs).

The City has retained Alta Archaeological Consulting (ALTA) to conduct the archaeological and cultural resource surveys for this project. Mr. Alex DeGeorgey, ALTA Principal Investigator, will be contacting you shortly to initiate Native American consultation on this project. As part of this effort, Alex DeGeorgey will ask if the Tribe knows of any culturally sensitive locations at or near the project location and if the Tribe has concerns regarding the proposed project.

The City understands the sensitive nature of the environmental studies with regard to discussions on cultural resources and other environmental impacts which may affect your community. Due to this your interest and participation is invaluable to the process. The City wants to ensure that the Tribe's concerns are treated with respect and that these are addressed to the Tribe's satisfaction.

Sincerely,

Alex DeGeorgey, MA, RPA Principal Investigator

**Attachments:** Project Location Map



Mischeweal-Wappo tribe of Alexander Valley Scott Gabaldon, Chairperson 2275 Silk Road Windsor, CA 95492

Re: Invitation to Begin Consultation with Tribe - Hartley Street Pedestrian Improvements Project, City of Lakeport, Lake County, California

Dear Chairperson,

The purpose of this letter is to begin consultation on the Hartley Street Pedestrian Improvement Project. The City of Lakeport (City) plans to improve pedestrian access along Hartley Street within the City of Lakeport. Hartley Street provides access to the westerly edge of three Lakeport schools including elementary, junior high and high school campuses. The project includes construction of sidewalks along the western side of Hartley Street from 19<sup>th</sup> street to the northerly City limits, and to provide crosswalks to access the eastern side of the street. The project also entails installation of fencing and retaining walls. The total length of the project is approximately 3000 feet.

The proposed project is located in within the city limits of Lakeport along Hartley Street from 19<sup>th</sup> Street to the northerly city limits. The project area is located in Township 14 North, Range 10 West, in Section 13 of the Lakeport 7.5' USGS topographic quadrangle map. Attached to this letter is a copy of a topographic map and project area map that indicate the project location and boundaries.

Assembly Bill 52, which went into effect in July 2015, is an amendment to CEQA Section 5097.94 of the Public Resources Code. AB52 established a proactive consultation process with all California Native American tribes identified by the Native American Heritage Commission (NAHC) with cultural ties to an area. This process is implemented on projects that file a notice of preparation for an EIR or notice of intent to adopt a negative or mitigated negative declaration. Under AB52, the lead agency is required to consult with tribes at tribal request. The bill further created a new class of resources under CEQA known as Tribal Cultural Resources (TCRs).

The City has retained Alta Archaeological Consulting (ALTA) to conduct the archaeological and cultural resource surveys for this project. Mr. Alex DeGeorgey, ALTA Principal Investigator, will be contacting you shortly to initiate Native American consultation on this project. As part of this effort, Alex DeGeorgey will ask if the Tribe knows of any culturally sensitive locations at or near the project location and if the Tribe has concerns regarding the proposed project.

The City understands the sensitive nature of the environmental studies with regard to discussions on cultural resources and other environmental impacts which may affect your community. Due to this your interest and participation is invaluable to the process. The City wants to ensure that the Tribe's concerns are treated with respect and that these are addressed to the Tribe's satisfaction.

Sincerely,

Alex DeGeorgey, MA, RPA Principal Investigator

**Attachments:** Project Location Map



Robinson Rancheria Band of Pomo Indians Eddie J. Crandall, Chairperson P.O. Box 4015 Nice, CA 95464

Re: Invitation to Begin Consultation with Tribe - Hartley Street Pedestrian Improvements Project, City of Lakeport, Lake County, California

Dear Chairperson,

The purpose of this letter is to begin consultation on the Hartley Street Pedestrian Improvement Project. The City of Lakeport (City) plans to improve pedestrian access along Hartley Street within the City of Lakeport. Hartley Street provides access to the westerly edge of three Lakeport schools including elementary, junior high and high school campuses. The project includes construction of sidewalks along the western side of Hartley Street from 19<sup>th</sup> street to the northerly City limits, and to provide crosswalks to access the eastern side of the street. The project also entails installation of fencing and retaining walls. The total length of the project is approximately 3000 feet.

The proposed project is located in within the city limits of Lakeport along Hartley Street from 19<sup>th</sup> Street to the northerly city limits. The project area is located in Township 14 North, Range 10 West, in Section 13 of the Lakeport 7.5' USGS topographic quadrangle map. Attached to this letter is a copy of a topographic map and project area map that indicate the project location and boundaries.

Assembly Bill 52, which went into effect in July 2015, is an amendment to CEQA Section 5097.94 of the Public Resources Code. AB52 established a proactive consultation process with all California Native American tribes identified by the Native American Heritage Commission (NAHC) with cultural ties to an area. This process is implemented on projects that file a notice of preparation for an EIR or notice of intent to adopt a negative or mitigated negative declaration. Under AB52, the lead agency is required to consult with tribes at tribal request. The bill further created a new class of resources under CEQA known as Tribal Cultural Resources (TCRs).

The City has retained Alta Archaeological Consulting (ALTA) to conduct the archaeological and cultural resource surveys for this project. Mr. Alex DeGeorgey, ALTA Principal Investigator, will be contacting you shortly to initiate Native American consultation on this project. As part of this effort, Alex DeGeorgey will ask if the Tribe knows of any culturally sensitive locations at or near the project location and if the Tribe has concerns regarding the proposed project.

The City understands the sensitive nature of the environmental studies with regard to discussions on cultural resources and other environmental impacts which may affect your community. Due to this your interest and participation is invaluable to the process. The City wants to ensure that the Tribe's concerns are treated with respect and that these are addressed to the Tribe's satisfaction.

Sincerely,

Alex DeGeorgey, MA, RPA Principal Investigator

**Attachments:** Project Location Map



Scotts Valley Band of Pomo Indians Shawn Davis, Chairperson 1005 Parallel Drive Lakeport, CA 95453

Re: Invitation to Begin Consultation with Tribe - Hartley Street Pedestrian Improvements Project, City of Lakeport, Lake County, California

Dear Chairperson,

The purpose of this letter is to begin consultation on the Hartley Street Pedestrian Improvement Project. The City of Lakeport (City) plans to improve pedestrian access along Hartley Street within the City of Lakeport. Hartley Street provides access to the westerly edge of three Lakeport schools including elementary, junior high and high school campuses. The project includes construction of sidewalks along the western side of Hartley Street from 19<sup>th</sup> street to the northerly City limits, and to provide crosswalks to access the eastern side of the street. The project also entails installation of fencing and retaining walls. The total length of the project is approximately 3000 feet.

The proposed project is located in within the city limits of Lakeport along Hartley Street from 19<sup>th</sup> Street to the northerly city limits. The project area is located in Township 14 North, Range 10 West, in Section 13 of the Lakeport 7.5' USGS topographic quadrangle map. Attached to this letter is a copy of a topographic map and project area map that indicate the project location and boundaries.

Assembly Bill 52, which went into effect in July 2015, is an amendment to CEQA Section 5097.94 of the Public Resources Code. AB52 established a proactive consultation process with all California Native American tribes identified by the Native American Heritage Commission (NAHC) with cultural ties to an area. This process is implemented on projects that file a notice of preparation for an EIR or notice of intent to adopt a negative or mitigated negative declaration. Under AB52, the lead agency is required to consult with tribes at tribal request. The bill further created a new class of resources under CEQA known as Tribal Cultural Resources (TCRs).

The City has retained Alta Archaeological Consulting (ALTA) to conduct the archaeological and cultural resource surveys for this project. Mr. Alex DeGeorgey, ALTA Principal Investigator, will be contacting you shortly to initiate Native American consultation on this project. As part of this effort, Alex DeGeorgey will ask if the Tribe knows of any culturally sensitive locations at or near the project location and if the Tribe has concerns regarding the proposed project.

The City understands the sensitive nature of the environmental studies with regard to discussions on cultural resources and other environmental impacts which may affect your community. Due to this your interest and participation is invaluable to the process. The City wants to ensure that the Tribe's concerns are treated with respect and that these are addressed to the Tribe's satisfaction.

Sincerely,

Alex DeGeorgey, MA, RPA Principal Investigator

**Attachments:** Project Location Map

MONTGOWERY VILLAGE 707 HAHMAN DR SANTA ROSA, CA, 95405-9991						
SANTA ROSA, CA, 95405-9991 056996-0663 (800) 275-8777 05/07/2019 03:55 PM						
-===	=======					
Product			Qty	Unit Price	Price	
	t-Class				\$0.55	
	(Domesti (MIDDLET (Weight:	OWN, C O Lb O ted Del	A 954611 .80 Oz) ivery Da 9/2019)	te)		
Cert	ified (@@USPS	Certif		#)	\$3.50	
Firs Lett	t-Class er (Domesti	Mail c)	1	\$0.55	\$0.55	
	(NICE, C	A 954 0 Lb 0 ed Del	ivery Dai	te)		
Cert	ified (@@USPS (7019016	Certif 5000010	ied Mail 1285687)	#>	\$3.50	
Firs	t-Class er (Domesti	Mail	1	\$0.55	\$0.55	
	(UPPER L (Weight: (Estimat	AKE, C O Lb O ced Del	A 95485) .80 Oz) ivery Dar 9/2019)	te)		
Cert	ified (@@USPS	Certif	ied Mail 1285670)	#)	\$3.50	
Firs Lett	t-Class	Mail	1	\$0.55	\$0.55	
(Pert	(SANTA F	ROSA, C.	A 95402) .80 0z) ivery Dat 9/2019)	te)	\$3.50	
	(@@USPS	000010	1285663)	#) \$0.55		
Lett	er (Domesti (LAKEPOR (Weight:	c) PT, CA O Lb O ed Del	95453) .80 Oz) ivery Dat			
	(@@USPS (7019016	000010	ied Mail 1285649)	#)	\$3.50	
Lett	(Domesti	c) 1, CA : 0 Lb 0 ed Del	95492) .80 0z) ivery Dat	\$0.55 (e)	\$0.55	
	ified (@@USPS (7019016	Certif 000010	ied Mail 1285632)	#)	\$3.50	
Lett	t-Class er (Domesti	Mail	1 A 95457) .80 0z) ivery Dat 9/2019)	\$0.55	\$0.55	
uent	171ea (@@USPS (7019016	Certif 000010:	ied Mail		\$3.50	
Tota	 1:				\$28.35	
	it Card (Card Na (Account (Approva (Transac (AID:AOO	me:VISA #:XXX) 1 #:048 tion #	(XXXXXXXX) 304D) :688)		\$28.35 Chip)	
	ZAL - Q3	^ 137			and the control of th	

U.S. Postal Service"  CERTIFIED MAIL® RECEIPT  Domestic Mail Only	U.S. Postal Service"  CERTIFIED MAIL® RECEIPT  Domestic Mail Only
For delivery information, visit our website at www.usps.com*.  LOWER_LAKE_CA 95457	For delivery information, visit our website at www.usps.com®.  SANTA RUSA F CA 75402
Cartified Mail Fee \$3.50	Certified Mail Fee \$2,50 \$0.00 \$0.663 \$1.00 \$1.0
Sent TO FIEM /MD, AND COLONY	Sent To C*, NAT 1000
Chi State 219+48 MHTD 31	City State, 21P+4° 0 0 = 0 CAA CA CILLAR
PS Form 3800, April 2015 PSN 738042-000-9047 See Reverse for Instructions  U.S. Postal Service <sup>TM</sup> CERTIFIED MAIL® RECEIPT  Domestic Mail Only	U.S. Postal Service™  CERTIFIED MAIL® RECEIPT  Domestic Mail Only
WINDSORF CA-95492 ALUSE	UPPER LAKE CA 95435 A USE
Certified Mail Fee \$3.50  Extra Services & Fees (check box, add fee & propagate)  Return Receipt (inductory)  Return Receipt (inductor)  Return Receipt (ind	St.1_00    Stata Services & Fices (check box, edd fee age reformer)   St.1_00   Return Receipt (extractor)   St.1_00   Return Receipt (extractor)   St.1_00   Return Receipt (extractor)   St.1_00   Return Receipt (extractor)   St.1_00   Adult Signature Relationed Delivery   St.1_00   Adult Signature Relationed Delivery   St.1_00   Return Receipt (extractioned Delivery St.1_00   Return Receipt (extractioned Deliv
Postage \$0.55	Postage
Sent TO SLEET GA TOWN DOPP	Steel and Ap No. of BO Box NO.  Street and Ap No. of BO Box NO.
City, State, 2Pp-4 SulV PD City, SulV PD SulV	City State, 2/P-49  PS Form 3800, April 2015 PSN 7850-02-000-9047  See Reverse for Instructions
U.S. Postal Service  CERTIFIED MAIL® RECEIPT  Domestic Mail Only  For delivery information, visit our website at www.usps.com®.  LAKERDRI + CA 95-63 A S Conflict Mail Fee \$3.50  Services & Fees Check box, add fee \$(0.00)  Return Receipt Particopoly  Return Receipt Reductions  Services & Fees Check box, add fee \$(0.00)  Return Receipt Particopoly  Certified Mail Reducted Delivery \$ \$0.00  Certified Mail Reducted College \$40.00  Return Receipt Particopoly  Return Receipt Particopoly  Services & Fees Check box, add fee \$40.00  Return Receipt Particopoly  Retu	U.S. Postal Service CERTIFIED MAIL® RECEIPT  Domestic Mail Only  For delivery information, visit our website at www.usps.com®  NICE, 0A 95664 A U.S.E.  Conflied Mail Fee \$3.50  South Receipt (Sectional)  Return Receipt (Hectorol)  Better Receipt (Hectorol)  Conflied Mail Fee \$3.50  South Receipt (Hectorol)  South Receipt (Hector
Postage \$0.55	Adult Signature Restricted Delivery \$
Total Postage and Fees 15	Total Postage and Fees 95 \$4.05
Street and Api. No. or PO Box No.  Ohy, State, 214-46 MI Solon Romal, A	Street and Apr. No., or PO Box No.
PS Form 3800, April 2015 PSN 7340-02-00-0047 See Reverse for Instructions	PS Form 3800, April 2015 PSI 7550-52-500-9047 See Reverse fol Instruction
U.S. Postal Service To CERTIFIED MAIL® RECEIPT Domestic Mail Only  For delivery information, visit our website at www.usps.com*.  **RIDDLE 10N7-CA 954.61 A	
PS Form 3800, April 2015 PSN 7500-9047 See Reverse for Instructions	



May 28, 2019

Mr. Alex DeGeorgey Principal Investigator ALTA Archaeological Consulting, LLC 15 Third Street Santa Rosa, Ca 95401

Mr. DeGeorgey,

Re: Hartley Street Pedestrian Improvements Project, City of Lakeport

Scotts Valley Band of Pomo Indians (SVBPI) is following up on your correspondence, dated May 7, 2019, regarding the above referenced project.

Hartley Street is contiguous to SVBPI's original assigned federal lands that were subsequently dissolved again by federal decree. Accordingly, SVBPI has a clear interest in this project and looks forward to both consultation and the assignment of its cultural monitor(s) during any and all ground disturbance undertaken by the project.

Please feel free to contact SVBPI's Cultural Preservation Officer, Ms. Patricia Franklin at 707. 533.2476 to discuss relevant project details.

Respectfully,

Thomas Jordan
Tribal Administrato

Titoai Adillillistrato

Cc S. Davis, SVBPI Chairman

P. Franklin, Cultural Preservation Officer