# Phase I Environmental Site Assessment

McKinley Elementary School 7812 McKinley Avenue Los Angeles, California

**ASTM E 1527-13** 

Prepared for: LAUSD



Prepared by: Rincon Consultants, Inc. Project No. 17-0431 June 28, 2017



July 28, 2017 Project Number 17-04381

Edgardo Gillera, Site Assessment Project Manager Los Angeles Unified School District Office of Environmental Health and Safety 333 S. Beaudry Avenue, 21<sup>st</sup> Floor (21-224-03) Los Angeles, California 90017 Via email: Edgardo.Gillera@LAUSD.net

Rincon Consultants, Inc.

2215 Faraday Avenue, Suite A Carlsbad, California 92008

760 918 9444 FAX 918 9449

info@rinconconsultants.com www.rinconconsultants.com

Subject: Phase I Environmental Site Assessment

McKinley Elementary School, 7812 McKinley Avenue

Los Angeles, California

Dear Mr. Gillera:

This report presents the findings of a Phase I Environmental Site Assessment (ESA) completed by Rincon Consultants, Inc. for the McKinley Elementary School property located at 7812 McKinley Avenue in Los Angeles, California. The Phase I ESA was performed in accordance with our proposal dated May 23, 2017.

The accompanying report presents our findings and provides an opinion regarding the presence of recognized environmental conditions associated with the subject property. Our work program for this project is intended to meet the guidelines outlined in the American Society for Testing and Materials (ASTM), Standard Practice for Environmental Site Assessments: Phase I Environmental Site Assessment Process (ASTM Standard E-1527-13). In addition, pursuant to ASTM E 1527-13 practice, our scope of services did not include any inquiries with respect to asbestos, lead-based paint, lead in drinking water, wetlands, regulatory compliance, cultural and historic resources, industrial hygiene, health and safety, ecological resources, endangered species, vapor intrusion or other indoor air quality, mold, or high voltage power lines.

Thank you for selecting Rincon for this project. If you have any questions, or if we can be of any future assistance, please contact us.

Sincerely,

RINCON CONSULTANTS, INC.

Julie Welch Marshall Senior Project Manager Walt Hamann, PG, CEG

Vice President, Environmental Services

### Table of Contents

#### Phase I Environmental Site Assessment

#### 7812 McKinley Avenue, Los Angeles, California

#### Los Angeles Unified School District

Executive Summary	1
Introduction	3
Purpose	3
Scope of Services	4
Significant Assumptions, Limitations, Deviations, Exceptions, Special Terms,	
and Conditions	5
User Reliance	5
Site Description	6
Location	
Subject Property and Vicinity General Characteristics	6
Descriptions of Structures, Roads, Other Improvements on the Site	6
User Provided Information	6
Physical Setting Sources	7
Topography	
Geology and Hydrogeology	7
Site Geology	7
Regional Groundwater Occurrence and Quality	
Standard Environmental Record Sources	7
Subject Property	8
Offsite Properties	8
Orphan Listings	
Additional Environmental Record Sources	
Review of Agency Files	
Subject Property	
Adjacent Properties	9
Nearby Release Properties (within 1/4 mile)	
Known or Suspect Contaminated Release Sites with Potential Vapor Migration	
Review of State of California Division of Oil and Gas Records	
Historical Use Information on the Property and the Adjoining Properties	
Review of Historic Aerial Photographs	
Review of City Directory Listings	
Review of Fire Insurance Maps	
Review of Historic Topographic Maps	
Review of Historic Building Permits	11
Summary of Historic Uses	
Subject Property	
Northern Adjacent Property	
Eastern Adjacent Properties	
Southern Adjacent Properties	14

Western Adjacent Properties	14
Gaps in Historical Sources	
Interviews	15
Interview with Owner	15
Interview with property Manager	15
Interviews with Government Officials	
Site Reconnaissance	16
Current or Past Uses in the Surrounding Areas	16
Geologic, Hydrogeologic, Hydrologic and Topographic Conditions	16
General Description of Structures	
Interior and Exterior Observations	17
Storage Tanks	17
Drums	17
Hazardous Substances and Petroleum Products	17
Unidentified Substance Containers	17
Odors	17
Pools of Liquid	17
Indications of Polychlorinated Biphenyls (PCBs)	17
Other Conditions of Concern	18
California Department of Education Safety Considerations	18
Evaluation	21
Findings	21
Opinions	22
Conclusions	23
Recommendations	23
Deviations	24
References	24
Signatures of Environmental Professionals	25
Figures	
Figure 1 – Vicinity Map	
Figure 2 – Site Map	
Figure 3 – Adjacent Land Use Map	
Figures 4 through 6 – Site Photographs	
Appendices	
Appendix 1 – Interview Documentation	
Appendix 2 – Regulatory Records Documentation	
Appendix 3 – Historical Research Documentation	
Appendix 4 – Additional Information	

#### **EXECUTIVE SUMMARY**

This report presents the findings of a Phase I Environmental Site Assessment (ESA) for the McKinley Elementary School located at 7812 McKinley Avenue, Los Angeles, California (subject property, Figure 1). The school consists of a two-story main building including an auditorium and partial basement, a second two story building (Hubert Hall), cafeteria, and multiple portable structures.

The school is in an area of primarily residential land uses with some commercial properties. The property is bounded to the north by East 78th Street, to the east by Wadsworth Avenue, to the south by East 79th Street, and to the west by McKinley Avenue. Adjacent properties to the north, east, south, and west are residential. A vacant lot and a local market are located to the southwest of the school property.

Rincon Consultants performed a reconnaissance of the subject property on June 21, 2017. The purpose of the reconnaissance was to observe existing subject property conditions and to obtain information indicating the presence of recognized environmental conditions in connection with the subject property. No evidence of hazardous materials was noted during the site reconnaissance. Although a hydraulic elevator was noted in the main school building, access to the elevator hydraulic room was not available. The site representative indicated the elevator was approximately 15-16 years old.

Environmental Data Resources (EDR) was contracted to provide a database search of public lists of sites that generate, store, treat or dispose of hazardous materials or sites for which a release or incident has occurred. The EDR search was conducted for the subject property and included data from surrounding sites within a specified radius of the property. The subject property was listed on the EMI and HAZNET databases searched by EDR. The EMI listing indicates that the subject property was associated with a release of greenhouse gases to the environment in 1990; however, the type and amount of gas or particulate release was not identified. The HAZNET listing indicates that the subject generated various types of hazardous waste for offsite disposal in 2009, 2004, 2003, 1994, and 1993. Most of the waste was described as asbestos-containing waste or other inorganic solid waste.

Based on our review of available historical documents, it appears that the subject property was undeveloped until at least 1928. By 1928, the western portion of the subject property appears to be occupied by school structures (along McKinley Avenue) with a central playground area behind the school buildings; the eastern portion of the subject property appears to be occupied by residential dwellings. By 1950, the western portion of the subject property is occupied by the main school building along McKinley Avenue, a kindergarten, an auditorium structure (indicated as built in 1929 and rebuilt in 1936), a lunch shed, and classrooms, while the eastern portion of the subject property consists of multiple parcels occupied by dwellings, some with detached auto garages. By 1963, the eastern portion of the subject property appears to be undeveloped, and by 1969 the 79th Street School (modern day McKinley Elementary) consists of the main school building along McKinley Avenue, the original kindergarten building, an additional kindergarten building (indicated as built in 1962), an auditorium structure (indicated as built in 1929 and rebuilt in 1936), a cafeteria building, several classroom buildings (indicated as built in 1959 and 1963), and a large playground. With the exception of a few added and

removed small structures or sheds, the subject property generally remains unchanged from 1969 through 1994. By 2002, five additional classroom structures had been constructed on the eastern half of the subject property along East 78th Street. By 2012, the two easternmost structures had been removed from the subject property, and the property was developed similar to today.

Based on the findings of this Phase I ESA, it is our opinion that there are no Recognized Environmental Conditions associated with the subject property. However, four potential Recognized Environmental Conditions are present, as follows:

- 1. Potential presence of organochlorine pesticides in onsite soils, especially around pre1989 current and former structures Based on the age of the main school building and
  cafeteria, which were constructed prior to 1989, and former pre-1989 buildings on the
  northern and eastern portion of the site, organochlorine pesticides used as termiticides
  may be present in onsite soils. This finding is considered a potential Recognized
  Environmental Condition.
- 2. **Potential presence of arsenic-based herbicides beneath paved areas -** Since it was formerly a common practice for LAUSD to apply an arsenic-based herbicide to soil immediately prior to paving with asphalt, we recommend sampling the onsite soils in the paved areas of the property.
- 3. Potential presence of lead in soil around pre-1993 structures Based on our review of historical sources, the existing buildings on the subject property were built between approximately 1928 and 1936. Therefore, lead-based paint may have been used on building exteriors and may be present in onsite soils in the vicinity of existing pre-1993 and former structures. The potential presence of lead in soil is a potential Recognized Environmental Condition.
- 4. Potential presence of lead-based paint and asbestos in onsite structures Based on our review of historical sources, several of the existing buildings on the subject property were constructed between approximately 1928 and 1936. Although not considered a recognized environmental condition (REC), pursuant to ASTM E 1527-13, school buildings constructed prior to 1993 may contain lead-based paint, and structures constructed prior to 1981 may contain asbestos-containing building materials. Therefore, a lead-based paint and asbestos survey is recommended prior to demolition or remodeling of onsite structures.

In addition, based on the additional site safety research conducted as part of this Phase I ESA, additional California Department of Education (CDE) safety studies may be warranted due to the following if this property was under consideration as a new school site:

• Potential flooding issues due to the proximity of the proposed school site to high volume water pipelines.

This safety consideration would likely require further study if the subject property were under consideration for acquisition for the construction of a new school. Because the property is currently in use as a school, application of this factor for potential land-acquisition purposes does not apply.



#### INTRODUCTION

This report presents the findings of a Phase I Environmental Site Assessment (ESA) for the property located at 7812 McKinley Avenue, Los Angeles, California (subject property, Figure 1). The school consists of a 2-story main building including an auditorium and partial basement, a second two story building (Hubert Hall), cafeteria, and multiple portable structures.

The Phase I ESA was performed by Rincon Consultants, Inc. for the Los Angeles Unified School District (LAUSD) in general conformance with ASTM E 1527-13. The following sections present our findings and provide our opinion as to the presence of recognized environmental conditions associated with the subject property.

#### **PURPOSE**

The purpose of this Phase I ESA was to assess the environmental conditions of the subject property, taking into account commonly and reasonably ascertainable information and to qualify for Landowner Liability Protections under the Brownfields Amendments to CERCLA Liability.

A recognized environmental condition (REC) is defined pursuant to ASTM E 1527-13 as, "the presence or likely presence of any hazardous substances or petroleum products in, on, or at a property: 1) due to any release to the environment; 2) under conditions indicative of a release to the environment; 3) under conditions that pose a material threat of a future release to the environment".

#### A Controlled REC is defined pursuant to ASTM E 1527-13 as,

"a recognized environmental condition resulting from a past release of hazardous substances or petroleum products that has been addressed to the satisfaction of the applicable regulatory authority (for example, as evidenced by the issuance of a no further action letter or equivalent, or meeting risk-based criteria established by regulatory authority), with hazardous substances or petroleum products allowed to remain in place subject to the implementation of required controls (for example, property use restrictions, activity and use limitations, institutional controls, or engineering controls). A condition considered by the environmental professional to be a controlled recognized environmental condition shall be listed in the findings section of the Phase I Environmental Site Assessment report, and as a recognized environmental condition in the conclusions section of the Phase I Environmental Site Assessment report".

#### A Historical REC is defined pursuant to ASTM E 1527-13 as,

"a past release of any hazardous substances or petroleum products that has occurred in connection with the property and has been addressed to the satisfaction of the applicable regulatory authority or meeting unrestricted use criteria established by regulatory authority, without subjecting the property to any required controls (for example, use restrictions, activity and use limitations, institutional controls, or engineering controls). Before calling the past release a historical recognized environmental condition, the environmental professional must determine whether the past release is a recognized environmental condition at the time the Phase I

Environmental Site Assessment is conducted (for example, if there has been a change in the regulatory criteria). If the EP [Environmental Professional] considers the past release to be a recognized environmental condition at the time the Phase I ESA is conducted, the condition shall be included in the conclusions section of the report as a recognized environmental condition".

#### A de minimis condition is defined pursuant to ASTM E 1527-13 as,

"a condition that generally does not present a threat to human health or the environment and that generally would not be the subject of an enforcement action if brought to the attention of appropriate governmental agencies. Conditions determined to be de minimis conditions are not recognized environmental conditions nor controlled recognized environmental conditions".

#### **SCOPE OF SERVICES**

The scope of services conducted for this study is outlined below:

- Perform a reconnaissance of the subject property to identify obvious indicators of the existence of hazardous materials.
- Observe adjacent or nearby properties from public thoroughfares in an attempt to see if such properties are likely to use, store, generate, or dispose of hazardous materials.
- Obtain and review an environmental records database search from Environmental Data Resources, Inc. (EDR) to obtain information about the potential for hazardous materials to exist at the subject property or at properties located in the vicinity of the subject property.
- Review files for the subject property and immediately adjacent properties as identified in the EDR report, as applicable.
- Review the current U.S. Geological Survey (USGS) topographic map to obtain information about the subject property's topography and uses of the subject property and properties in the vicinity of the subject property.
- Review additional pertinent record sources (e.g., California Division of Oil and Gas records, online databases of hazardous substance release sites), as necessary, to identify the presence of RECs at the subject property.
- Review reasonably ascertainable historical resources (e.g., aerial photographs, topographic maps, fire insurance maps, city directories) to assess the historical land use of the subject property and adjacent properties.
- Provide a property owner interview questionnaire to the property owner or a
  designated subject property representative identified to Rincon by the Los Angeles
  Unified School District (Client).
- Conduct interviews with other property representatives (e.g., key site manager, occupants), as applicable.
- Review Client-provided information (e.g., previous environmental reports, title documentation), as applicable.
- Conduct preliminary research outlined in the California Department of Education (CDE) Environmental Hazards Checklist regarding high voltage power transmission lines, airports, hazardous air emissions facilities within ¼ mile, railroads, pressurized gas, gasoline, or sewer pipelines, high pressure water pipelines, reservoirs, water storage tanks, and major roadways.

## SIGNIFICANT ASSUMPTIONS, LIMITATIONS, DEVIATIONS, EXCEPTIONS, SPECIAL TERMS, AND CONDITIONS

This work is intended to adhere to good commercial, customary, and generally accepted environmental investigation practices for similar investigations conducted at this time and in this geographic area. No guarantee or warranties, expressed or implied are provided. The findings and opinions conveyed in this report are based on findings derived from a site reconnaissance, review of an environmental database report, specified regulatory records and historical sources, and comments made by interviewees. This report is not intended as a comprehensive site characterization and should not be construed as such. Standard data sources relied upon during the completion of Phase I ESAs may vary with regard to accuracy and completeness. Although Rincon believes the data sources are reasonably reliable, Rincon cannot and does not guarantee the authenticity or reliability of the data sources it has used. Additionally, pursuant to our contract, the data sources reviewed included only those that are practically reviewable without the need for extraordinary analysis.

Rincon has not identified evidence that suggests that hazardous materials or petroleum products may exist at the site at levels that could require mitigation. Additional research, including surface or subsurface sampling and analysis, can reduce the Client's risks, but no techniques commonly employed can eliminate these risks altogether.

In addition, pursuant to ASTM E 1527-13 practice, our scope of services did not include any inquiries with respect to asbestos containing building materials, biological agents, cultural and historic resources, ecological resources, endangered species, health and safety, indoor air quality unrelated to release of hazardous substances or petroleum products into the environment, industrial hygiene, lead-based paint, lead in drinking water, mold, regulatory compliance, or wetlands.

#### **USER RELIANCE**

The Los Angeles Unified School District (LAUSD) has requested this assessment and will use the assessment to provide information to support the McKinley Avenue Elementary School Comprehensive Modernization Project. Prior to this comprehensive modernization, a full site access Phase I Environmental Site Assessment (ESA) is necessary to identify potential environmental hazards onsite. This Phase I ESA was prepared for use solely and exclusively by LAUSD. No other use or disclosure is intended or authorized by Rincon. Also, this report is issued with the understanding that it is to be used only in its entirety. It is intended for use only by the client, and no other person or entity may rely upon the report without the express written consent of Rincon.

#### SITE DESCRIPTION

#### Location

The subject property is an approximately 4.22 acre parcel located at 7812 McKinley Avenue, Los Angeles, California. The subject property is made up of one city block and is located west of Wadsworth Avenue, south of East 78th Street, and north of East 79th Street, on the east side of McKinley Avenue and is identified by Assessor Parcel Number (APN) 6023030902 (Figures 1 and 2).

#### **Subject Property and Vicinity General Characteristics**

The subject property is currently occupied by the McKinley Avenue Elementary School. The adjacent properties are primarily used for residential purposes, with some commercial properties.

The current adjacent land uses are described in Table 1 and depicted on Figure 3, Adjacent Land Use Map.

**Table 1 - Current Uses of Adjacent Properties** 

Area	Use
Northern Properties	E 78 <sup>th</sup> Street, followed by residential properties
Eastern Properties	Wadsworth Avenue, followed by residential properties
Western Properties	McKinley Avenue, followed by residential properties
Southwestern Properties	Intersection, vacant lot and local market, followed by residential properties
Southern Properties	E 79 <sup>th</sup> Street, followed by residential properties

#### Descriptions of Structures, Roads, Other Improvements on the Site

The school consists of a 2-story main building including an auditorium and partial basement, a second two story building (Hubert Hall), cafeteria, and multiple portable structures. Access to the property is available on McKinley Avenue and a driveway on E 78th Street.

The following is a list of utility providers for the subject property:

- Electrical and water- LADWP
- Natural gas SoCalGas
- Sewer service Los Angeles Department of Public Works Sewer Maintenance Department

#### **USER PROVIDED INFORMATION**

As described in ASTM E 1527-13 Section 6, LAUSD was provided an interview questionnaire for actual knowledge pertaining to the subject property to help identify recognized environmental conditions in connection with the property. A completed questionnaire has not been returned as of the date of this report.

#### PHYSICAL SETTING SOURCES

#### Topography

The current USGS topographic map (Inglewood Quadrangle, 2012) indicates that the subject property is situated at an elevation of approximately 140 feet above mean sea level. The subject property and adjacent properties are generally flat.

#### Geology and Hydrogeology

#### Site Geology

According to the Geologic Map of the Venice and Inglewood Quadrangles, California (2007), the subject property is underlain by Quaternary-age alluvium described as "alluvial gravel, sand, and clay, derived mostly from Santa Monica Mountains; includes gravel and sand of minor stream channels."

#### Regional Groundwater Occurrence and Quality

According to the California Groundwater Bulletin 118, the subject property is located within the Coastal Plain of Los Angeles Groundwater Basin, Central Subbasin (4-11.01). According to Bulletin 118, "This subbasin is commonly referred to as the "Central Basin" and is bounded on the north by a surface divide called the La Brea high, and on the northeast and east by emergent less permeable Tertiary rocks of the Elysian, Repetto, Merced and Puente Hills. The southeast boundary between Central Basin and Orange County Groundwater Basin roughly follows Coyote Creek, which is a regional drainage province boundary. The southwest boundary is formed by the Newport Inglewood fault system and the associated folded rocks of the Newport Inglewood uplift. The Los Angeles and San Gabriel Rivers drain inland basins and pass across the surface of the Central Basin on their way to the Pacific Ocean."

During the preparation of this Phase I ESA, we reviewed the California State Water Resources Control Board's (SWRCBs) online GeoTracker database to determine groundwater flow direction in the vicinity of the subject property. According to a Case Closure Summary (June 2013) for the World Oil Marketing Co. Station No. 2 site at 1101 East Florence Avenue, located approximately 2,500-feet north-northeast of the subject property, the depth to groundwater recorded was between 95 and 99 feet below ground surface. Flow direction was measured to vary towards the south, southeast and southwest.

#### STANDARD ENVIRONMENTAL RECORD SOURCES

EDR was contracted to provide a database search of public lists of sites that generate, store, treat or dispose of hazardous materials or sites for which a release or incident has occurred. The EDR search was conducted for the subject property and included data from surrounding sites within specified radii of the subject property. A copy of the EDR report, which specifies the ASTM search distance for each public list, is included as Appendix 2. As shown on the attached EDR report, federal, state and county lists were reviewed as part of the research effort. Please refer to

Appendix 2 for a complete listing of sites reported by EDR and a description of the databases reviewed.

The Map Findings Summary, included in the EDR report, provides a summary of the databases searched and the number of reported facilities within the search radii, in accordance with ASTM search distances as required. The following information is based on our review of the Map Findings Summary and the information contained in the EDR report.

#### **Subject Property**

The subject property was listed on the following regulatory databases searched by EDR:

- EMI Emissions Inventory Database
- HAZNET Facility and Manifest Data

#### **Offsite Properties**

Offsite properties listed by EDR fall under two general categories of databases: those reporting unauthorized releases of hazardous substances (e.g., LUST, National Priority List [a.k.a. Superfund sites], and corrective action facilities), and databases of businesses permitted to use hazardous materials or generate hazardous wastes, for which an unauthorized release has not been reported to a regulatory agency.

Rincon reviewed the EDR Radius Map and select detailed listings to evaluate their potential to impact the subject property, based on the following factors:

- Reported distance of the facility from the subject property
- The nature of the database on which the facility is listed, and/or whether the facility was listed on a database reporting unauthorized releases of hazardous materials, petroleum products, or hazardous wastes
- Reported case type (e.g., soil only, failed UST test only)
- Reported substance released (e.g., chlorinated solvents, gasoline, metals)
- Reported regulatory agency status (e.g., case closed, "no further action")
- Location of the facility with respect to the reported groundwater flow direction (discussed in the Geology and Hydrogeology section of this report)

Facilities/properties that were interpreted by Rincon to be of potential environmental concern to the subject property, based on one or more of the factors listed above, are summarized in Table 2. In accordance with ASTM, contamination migration pathways in soil, groundwater, and soil vapor were considered in our analysis of offsite properties of potential environmental concern.

Table 2 - EDR Listing Summary of Select Sites within One-Quarter Mile of the Subject Site

Site Name EDR Site ID Site A		Site Address	Distance from Subject Property	Database Reference	
Subject Property					
LA UNI SCH DIS, McKinley Ave	A1, A2	7812 McKinley Avenue	Subject Property	EMI, HAZNET	

Notes:

There are no adjacent properties listed on databases searched by EDR. EDR did not report unauthorized release sites within 1/4 mile of the subject property.

Regulatory agency information reviewed for the listings in the table above are summarized in the Additional Environmental Record Sources section of this report.

#### **Orphan Listings**

EDR reported five orphan or unmapped site listings, which EDR is unable to plot due to insufficient address information. Based on the information provided by EDR, the orphan listings are not expected to impact the subject property.

#### ADDITIONAL ENVIRONMENTAL RECORD SOURCES

#### **Review of Agency Files**

As a follow-up to the database search, Rincon reviewed regulatory information for facilities within the specified search radii that were interpreted to have the potential to impact the subject property, based on one or more factors previously discussed (e.g., distance, open case status, up-gradient location, soil vapor migration).

The following is a summary of our review of regulatory information obtained from review of online sources (e.g., State Water Resources Control Board {SWRCB} GeoTracker database, the California Department of Toxic Substances Control {DTSC} Envirostor database) and/or files requested from the applicable regulatory agency, as described below.

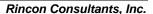
#### **Subject Property**

The following is a summary of the regulatory database listings searched by EDR for the subject property:

A. LAUSD/McKinley Avenue Elementary School: - The subject property was listed on the EMI and HAZNET databases searched by EDR. The EMI listing indicates that the subject property was associated with a release of greenhouse gases to the environment in 1990; however, the type and amount of gas or particulate release was not identified. The HAZNET listing indicates that the subject generated various types of hazardous waste for offsite disposal in 2009, 2004, 2003, 1994, and 1993. Most of the waste was described as asbestos-containing waste or other inorganic solid waste.

#### **Adjacent Properties**

No adjacent properties were listed on databases searched by EDR.



#### Nearby Release Properties (within 1/4 mile)

EDR did not report any unauthorized release properties within ¼ mile of the subject property.

#### Known or Suspect Contaminated Release Sites with Potential Vapor Migration

The EDR report was reviewed to identify nearby known or suspect contaminated sites that have the potential for contaminated vapor originating from the nearby site to be migrating beneath the subject property. Based on the ASTM E 2600-10, *Standard Guide for Vapor Encroachment Screening on Property Involved in Real Estate Transactions*, the following minimum search distances were initially used to determine if contaminated soil vapors from a nearby known or suspect contaminated site have the potential to be migrating beneath the subject property:

- 1/10 mile (528 feet) for petroleum hydrocarbons
- 1/3 mile (1,760 feet) for other contaminants of concern (COCs)

If up-gradient known or suspect contaminated sites are located within the above referenced distances from the subject property, online resources are reviewed to determine the extent of the contaminated plume at those sites. The following describes search distances for contaminated plumes of petroleum hydrocarbons and other COCs.

#### Petroleum Hydrocarbons

Based on our review of the EDR report, there are no up-gradient or adjacent suspect release sites with the potential to have petroleum hydrocarbon-impacted soil or groundwater plumes located within 30 feet of the subject property.

#### Other COCs

Based on our review of the EDR report, there are no other adjacent or up-gradient known or suspect contaminated soil or groundwater plumes located within 100 feet of the subject property.

#### Review of State of California Division of Oil and Gas Records

A review of the Department of Conservation, Division of Oil, Gas & Geothermal Resources (DOGGR) Online Mapping System indicates that no oil wells are located within 0.50 mile of the subject property. The nearest oil field, the Howard Townsite Field, is approximately 3 miles southeast of the subject property.

According to the City of Los Angeles Zoning Information and Map Access System (Zimas), the site is not located within a methane zone or methane buffer zone.

#### Radon

A radon survey was not conducted as part of this assessment. According to EDR, the subject property is located in Federal EPA Radon Zone 2 which has an indoor average level of greater than or equal to 2 picoCuries per liter (pCi/L) and less than or equal to 4 pCi/L. Additionally, according to the Radon Potential Zone Map for Southern Los Angeles County, California provided by LAUSD, the subject property is located in an area described as "Low Potential for

Indoor Radon Levels Above 4.0 Picocuries per Liter (CGS, 2005)." The radon map is included in Appendix 2.

## HISTORICAL USE INFORMATION ON THE PROPERTY AND THE ADJOINING PROPERTIES

The historic records review completed for this Phase I ESA includes topographic maps, aerial photographs, fire insurance maps (Sanborn Maps), building permits and city directories as detailed in the following sections. Table 3 provides a summary of the historical use information available for the subject property. Historical resources reviewed are included in Appendix 3.

#### Review of Historic Aerial Photographs

Aerial photographs from EDR's aerial photograph collection were obtained and reviewed. Copies of available aerial photographs are included in Appendix 3.

#### **Review of City Directory Listings**

EDR was contracted to provide copies of city directory listings for the subject property. Copies of the city directory listings are included in Appendix 3.

#### **Review of Fire Insurance Maps**

EDR was contracted to provide copies of fire insurance maps for the subject property. Copies of available Sanborn Maps are included in Appendix 3.

#### **Review of Historic Topographic Maps**

Historic topographic maps from EDR's map collection were obtained and reviewed (Appendix 3).

#### **Review of Historic Building Permits**

In an effort to obtain building permit information for the subject property, Rincon accessed the Los Angeles Department of Building and Safety online building records. Building permit record information is listed in Table 3.

#### **Summary of Historic Uses**

#### **Subject Property**

Based on our review of the documents listed above and summarized in Table 3 below, it appears that the subject property was undeveloped up until at least 1928. According to the 1928 aerial photograph, the western portion of the subject property appears to be occupied by school structures (along McKinley Avenue) with a central playground area behind the school buildings. The eastern portion of the subject property appears to be occupied by residential dwellings. According to the 1950 Sanborn Map, the western portion of the subject property is occupied by the main school building along McKinley Avenue, a kindergarten, an auditorium

structure (indicated as built in 1929 and rebuilt in 1936), a lunch shed, and classrooms while the eastern portion of the subject property consists of multiple parcels occupied by dwellings, some with detached auto garages. By 1963, the eastern portion of the subject property is no longer occupied by residential dwellings. According to the 1969 Sanborn Map, the 79th Street School (modern day McKinley Elementary) consists of the main school building along McKinley Avenue, the original kindergarten building, an additional kindergarten building (indicated as built in 1962), an auditorium structure (indicated as built in 1929 and rebuilt in 1936), a cafeteria building, several classroom buildings (indicated as built in 1959 and 1963), and a large playground. With the exception of a few added and removed small structures or sheds, the subject property generally remains unchanged from 1969 through 1994. By 2002, five additional classroom structures have been constructed on the eastern half of the subject property along East 78th Street. By 2012, the two easternmost structures have been removed from the subject property. In general, the subject property configuration does not change through from 2012 through present-day.

Table 3 - Historical Use of the Subject Property

Year	Use	Source		
	7812 McKinley Avenue, Los Angeles, California			
1896	The subject property appears to be undeveloped.	Topographic Map (TM) – Redondo Quadrangle		
1923	The subject property consists of multiple vacant parcels.	Sanborn Map (SM)		
1923	Similar to the 1896 TM.	TM – Watts Quadrangle		
1923	The subject property appears to be vacant.	Aerial Photograph (AP)		
1924	Similar to the 1923 TM.	TM – Watts Quadrangle		
1924	Permit for new building construction.	Building Permit (BP)		
1928	The subject property appears to be occupied by school structures on the west side of the property along McKinley Avenue. There appears to be a central playground area and the eastern portion of the subject property appears to be occupied by residential dwellings.	AP		
1928	Three building permits for new construction; one building permit for addition to a present school structure; permit to move temporary school bungalow to rear of lot.	BP		
1929	Permit for new building construction.	BP		
1932	Permit for building alteration/repair; permit to relocate temporary school bungalow.	BP		
1933	Permit for building alteration/repair; permit to relocate temporary school bungalow.	BP		
1934	Permit for building alteration/repair: reconstruct main building and kindergarten; three permits for new building construction.	BP		
1935	Permit for building alteration/repair: permit to tile interior.	BP		
1936	Permit for building alteration/repair: tile work.	BP		
1937	The subject property is occupied by a school, which is indicated by a flag symbol on the topographic map.	TM – Watts Quadrangle		

Year	Use	Source
1937	Permit to relocate temporary school bungalow.	BP
1938	Similar to the 1928 AP.	AP
1948	Similar to the 1937 TM; the subject property is shaded indicated development.	TM – Redondo and Downey Quadrangles
1950	The majority of the subject property remains shaded and occupied by school structures represented by a flag symbol on the topographic map; the school is indicated as 79 <sup>th</sup> Street School.	TM – Inglewood Quadrangle
1950	The western portion of the subject property is occupied by 79 <sup>th</sup> Street School which consists of the main school building along McKinley Avenue, a kindergarten, an auditorium structure (indicated as built in 1929 and rebuilt in 1936), a lunch shed, and class rooms. The eastern portion of the subject property consists of multiple parcels occupied by dwellings, some with detached auto garages.	SM
1952	Similar to the 1950 TM.	TM – Inglewood Quadrangle
1952	Similar to the 1938 AP.	AP
1952	Permit for building alteration/repair: new doors to boys and girls bathrooms, main building.	BP
1955	Two permits for new building construction.	BP
1960	Permit for new building construction.	BP
1963	The eastern portion of the subject property is no longer occupied by residential dwellings; the majority of the subject property is occupied by the 79 <sup>th</sup> Street School with buildings along East 78 <sup>th</sup> Street and McKinley Avenue; there is a paved playground area behind the school.	AP
1964	Similar to the 1952 TM.	TM – Inglewood Quadrangle
1969	The subject property is occupied by the 79 <sup>th</sup> Street School which consists of the main school building along McKinley Avenue, the original kindergarten building, an additional kindergarten building (indicated as built in 1962), an auditorium structure (indicated as built in 1929 and rebuilt in 1936), a cafeteria building, several class room buildings (indicated as built in 1959 and 1963), and a large playground; there are no residential dwellings on the eastern portion of the subject property as was depicted in the 1950 SM.	SM
1972	Similar to the 1964 TM.	TM – Inglewood Quadrangle
1972	Similar to the 1963 AP; however, there are fewer classroom structures along East 78 <sup>th</sup> Street.	AP
1977	Similar to the 1972 AP.	AP
1981	Similar to the 1977 AP.	AP
1981	Similar to the 1972 AP.	TM – Inglewood Quadrangle
1989	Similar to the 1981 with the addition of structures or sheds on the central portion of the subject property.	AP
1994	Similar to the 1981 AP with the addition of more structures or sheds on the eastern portion of the subject property.	AP
2002	The subject property remains occupied by the school; five structures have been constructed on the eastern half of the subject property (east of the auditorium/cafeteria buildings) along East 78 <sup>th</sup> Street.	AP

Year	Use	Source
2005	Similar to the 2002 AP.	AP
2009	Similar to the 2005 AP.	AP
2010	Similar to the 2009 AP.	AP
2012	Similar to the 2010 AP; however, the two easternmost structures have been removed from the subject property.	AP
2012	Similar to the 1981 TM.	TM – Inglewood Quadrangle
2016	The subject property remains occupied by the McKinley Avenue Elementary School.	Google Earth

#### **Northern Adjacent Property**

Based on our review of the documents listed above, the northern adjacent properties were undeveloped through 1923. The 1923 aerial photograph and Sanborn Map indicate that the northern adjacent properties were vacant at that time. By 1928, the northern adjacent properties (along the south side of East 78th Street) are occupied by residential dwellings with detached garages. The northern adjacent properties have historically been occupied by residential dwellings and remain so through the present-day.

#### **Eastern Adjacent Properties**

Based on our review of the documents listed above, the eastern adjacent properties were undeveloped through 1923. The 1923 aerial photograph and Sanborn Map indicate that the eastern adjacent properties were vacant at that time. By 1928, the eastern adjacent properties (along the east side of Wadsworth Avenue) are occupied by residential dwellings and apartments. The eastern adjacent properties have historically been occupied by residential dwellings and remain so through the present-day.

#### **Southern Adjacent Properties**

Based on our review of the documents listed above, the southern adjacent properties were undeveloped through 1923. The 1923 aerial photograph and Sanborn Map indicate that the southern adjacent properties were vacant at that time. By 1928, the southern adjacent properties (along the north side of East 79th Street) are occupied by residential dwellings and multi-family apartment structures (some with detached garages). The southern adjacent properties have historically been occupied by residential dwellings and remain so through the present-day.

#### **Western Adjacent Properties**

Based on our review of the documents listed above, the western adjacent properties were undeveloped through 1923. The 1923 aerial photograph and Sanborn Map indicate that the western adjacent properties were vacant at that time. By 1928, the western adjacent properties (along the east side of McKinley Avenue) are occupied by residential dwellings and apartments with detached garages. The western adjacent properties have historically been occupied by residential dwellings and remain so through the present-day. The southwestern adjacent property has been occupied by a store since at least 1950.

#### **Gaps in Historical Sources**

Several gaps of greater than five years were identified in the historical records reviewed, from 1896-1923, 1937-1948, 1981-1989, 1989-1994, and 1994-2002. These gaps are considered insignificant because the subject property land use does not change through the indicated times.

#### **INTERVIEWS**

Rincon Consultants performed interviews regarding the subject property and surrounding areas. The purpose of the interview was to discuss current and historical subject property conditions and to obtain information indicating the presence of recognized environmental conditions in connection with the property.

#### INTERVIEW WITH OWNER

As per LAUSD request, we sent the Owner Interview Questionnaire to Charles Garnett, Plant Manager for McKinley Elementary. As of the date of this report, a completed questionnaire has not been received.

#### INTERVIEW WITH PROPERTY MANAGER

On June 21, 2017, we interviewed Charles Garnett, Plant Manager for McKinley Elementary. Mr. Garnett indicated the school was built in 1925. Other information obtained during this interview is included in the Site Reconnaissance section of this report.

#### INTERVIEWS WITH GOVERNMENT OFFICIALS

Rincon accessed the Los Angeles Fire Department Public Records online database for information regarding underground storage tanks, aboveground petroleum storage tanks, and hazardous materials listed facilities. Results of the online search indicated that the subject property is listed as an inactive Certified Unified Program Agencies (CUPA) regulated facility for hazardous materials site ID FA0015739). Rincon submitted a Los Angeles Fire Department Underground Storage Tanks Request for Fire Prevention Public Records on June 13, 2017. The Fire Department responded that no files were available pertaining to USTs on the subject property. A Hazardous Materials Request Form was also submitted to the Fire Department on July 3, 2017. A list of hazardous chemicals stored on the property was provided, which included household chemicals that would be expected at a school site, such as glue, graffiti remover, etc.

In addition, we contacted the LADWP to request the dates of the three pad mounted transformers observed on the subject property. Bruce Spease, Overhead Design with LADWP, indicated that judging by the photos of the tags of the transformers that we emailed him, the transformers were likely dry transformers owned by the school. He indicated, "We have an overhead system that feeds the school on McKinley Avenue in front of the school. It most likely dips to the schools panel and then to these [pad-mounted] transformers to transform to a usable voltage inside the building. I think these must be owned and maintained by the school." We

contacted Mr. Garnett at McKinley Elementary to request more information. As of the date of this report, a response has not been received.

#### SITE RECONNAISSANCE

Rincon Consultants performed a reconnaissance of the subject property on June 21, 2017 accompanied by Charles Garnett, Plant Manager for McKinley Elementary. The purpose of the reconnaissance was to observe existing subject property conditions and to obtain information indicating the presence of recognized environmental conditions in connection with the property.

#### METHODOLOGY AND LIMITING CONDITIONS

The site reconnaissance was conducted by:

- 1. Observing the subject property from public thoroughfares,
- 2. Observing the adjacent properties from public thoroughfares,
- 3. Observing the interior of the onsite structures,
- 4. Observing the exterior of the structures,
- 5. Backtracking to correlate exterior features with interior features, as necessary, and
- 6. Observing the subject property from driveways, roads, and walking paths.

#### CURRENT USE OF THE PROPERTY AND ADJACENT PROPERTIES

The subject property is currently occupied by the McKinley Avenue Elementary School. Adjacent properties are used for residential purposes.

#### PAST USE OF THE PROPERTY AND ADJACENT PROPERTIES

Based on our site reconnaissance, former past uses at the subject property and adjacent properties are not readily apparent. However, available records indicate that the subject property has historically been used for educational purposes.

#### CURRENT OR PAST USES IN THE SURROUNDING AREAS

The subject property is surrounded by residential land uses and some commercial land uses, as detailed in the Site Description section of this report. Past uses of the surrounding area are not readily apparent based on the site reconnaissance.

### GEOLOGIC, HYDROGEOLOGIC, HYDROLOGIC AND TOPOGRAPHIC CONDITIONS

Geologic, Hydrogeologic, Hydrologic and topographic information are as previously stated in the Physical Settings Section of this report.

#### GENERAL DESCRIPTION OF STRUCTURES

Onsite structures are as described previously in the Site Description section of this report.

#### INTERIOR AND EXTERIOR OBSERVATIONS

#### **Storage Tanks**

During the site reconnaissance, above-ground storage tanks or evidence of underground storage tanks were not observed. Evidence of a former boiler was noted in the basement, however former oil storage tanks were not identified. A coal fired oven was also observed in the basement.

#### **Drums**

During the site reconnaissance, we observed multiple plastic drums/barrels of water stored for natural disaster supplies. No other drums were reported by the site representative or observed during the site reconnaissance. Rincon did not observe indications of releases from the drums on the subject property.

#### **Hazardous Substances and Petroleum Products**

With the exception of a few bottles (less than 1 gallon) of miscellaneous cleaners, no hazardous substances and petroleum products were observed during the site reconnaissance.

#### **Unidentified Substance Containers**

Unidentified substance containers or unidentified containers that might contain hazardous substances were not observed during the site reconnaissance.

#### **Odors**

During the site reconnaissance, Rincon did not identify any strong, pungent, or noxious odors.

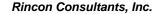
#### **Pools of Liquid**

During the site reconnaissance, Rincon did not identify any pools of liquid including standing surface water.

#### Indications of Polychlorinated Biphenyls (PCBs)

Rincon observed an elevator in the main school building. Mr. Garnett indicated the elevator was only 15-16 years old. Therefore, it is unlikely there are PCBs present in the hydraulic fluid. We were unable to observe the locked elevator room.

Mr. Garnett provided a contact number for the elevator servicing company, Excelsior elevators. On July 10, we contacted them to request confirmation on the date of the elevator and the



presence of PCBs in the hydraulic oil. As of the date of this report, a response has not been received.

#### **Other Conditions of Concern**

During the site reconnaissance Rincon did not note any of the following:

- clarifiers
- degreasers/parts washers
- pits, ponds, and lagoons
- stained soil
- stressed vegetation
- waste water
- wells
- septic systems/effluent disposal system

Sumps - A sump/sump pump was noted in the basement of the main school building.

### CALIFORNIA DEPARTMENT OF EDUCATION SAFETY CONSIDERATIONS

Rincon completed additional site safety research as part of this Phase I ESA to assist LAUSD with CDE information requirements. Rincon performed additional research regarding school site proximity to the following:

- Airports
- Railroads
- Major Roadways
- Hazardous Air Emissions and Facilities Within A Quarter Mile
- High-Voltage Power Transmission Lines
- Pressurized Gas, Gasoline, or Sewer Pipelines
- High-Pressure Water Pipelines, Reservoirs, Water Storage Tanks
- Earthquakes, Liquefaction and Landslides
- Flood or Inundation Areas
- Hazardous Disposal Sites
- Methane Zone

**Table 4 - CDE Safety Research** 

Safety Consideration	Source	Research Information
Proximity to Airports	Google Earth	The closest airport, Hawthorne Municipal Airport, is located about 4.85 miles southeast of the subject property.
Proximity to Railroads	Google Earth	The proposed site is located approximately 0.88-miles west of the nearest railroad tracks which run along Graham Avenue.
Proximity to Major Roadways	Google Earth	The proposed site is located approximately 1.15-miles east of the nearest highway: Interstate 110 – Harbor Freeway.
Hazardous Air Emissions and Facilities Within A Quarter Mile	South Coast Air Quality Management District (SCAQMD) FINDS Database http://www3.aqmd.gov/webappl/ fim/prog/search.aspx  Colleen Paine SCAQMD Public Records 909-396-2594 CPaine@aqmd.gov  LAUSD Office of Environmental Health & Safety Edgardo Gillera Site Assessment Project Manager, Environmental Programs 213-241-4578	We completed Public Records Request on the SCAQMD website on June 13, 2017 regarding locations of permitted facilities located within ¼ mile of the subject property. We were directed to the FINDS database website. According to the FINDS database, there are three permitted facilities within 1/4 –mile of the subject property. The subject property is listed on the FINDS database. Reportedly, a permit was granted in 1989 to operate a boiler with natural gas. In 1995, a permit was granted for compliance for rule 1146.1. In 2001, an application to operate a boiler was cancelled. Ms. Paine emailed us on June 27, 2017 indicating none of the facilities have active permits and therefore there are no emissions records.  On June 27, 2017, we contacted Mr. Gillera to ask if the McKinley Elementary School was listed on the Priority List of Schools Most at Risk from Air Pollution. McKinley Elementary is not listed on this list, nor is it listed on the High Risk Facility list compiled by the LAUSD Office of Environmental Health and Safety.
	Rincon Site Reconnaissance June 21, 2017	On June 21, 2017 Rincon personnel observed power lines and a pole mounted transformer on McKinley Avenue.
Proximity to High-Voltage Power Transmission Lines	Los Angeles Department of Water and Power (LADWP) Bruce Spease Elec District Mechanical Supervisor 213-367-3429	On June 27, 2017, we spoke to Mr. Spease via telephone. Mr. Spease indicated there are no power lines greater than 34.5 kilovolts (kV) in the vicinity of the subject property. One line is located along McKinley Avenue and one line is located north of 79 <sup>th</sup> Street. With the exception of the service feeder lines to the subject property, there are no underground lines in the vicinity of the subject property. The feeder lines are less than 1 kV.
Proximity to Pressurized Gas	Rincon Site Reconnaissance June 21, 2017	During the site reconnaissance on June 21, 2017, Rincon did not observe underground pipeline markers for located along E 78 <sup>th</sup> Street, Wadsworth Avenue, E 79 <sup>th</sup> Street, or McKinley Avenue.
or Gasoline Pipeline	National Pipeline Mapping Service Public Viewer https://www.npms.phmsa.dot.go v/PublicViewer/	On June 16, 2017, we reviewed the National Pipeline Mapping Service (NPMS) public viewer. No gas transmission pipelines or hazardous liquids pipelines were noted within 1,500-feet of the subject property.

Safety Consideration	Source	Research Information
	SoCal Gas/Sempra Energy Luis Ramirez Pipeline Planning Assistant Socalgastransmissionutilityrequ est@Semprautilities.Com	On June 28, 2017 we received an email from SoCalGas indicating the Transmission Department does not operate any facilities within 1,500-feet of the subject property. However, they recommended contacting Northwest Distribution to ensure no conflict with their facilities.
	Northwest Distribution Gamaliel "Gama" Vazquez Planning Associate – Compton HQ 310-605-2194 gvazquez@semprautilities.com	On June 28, 2017 we emailed Northwest Distribution to request information on any pipelines within 1,500-feet of the subject property. Two 2-inch diameter natural gas pipelines run adjacent to the subject property along E 78 <sup>th</sup> Street and E 79 <sup>th</sup> Street. Multiple small lines (< 6-inch diameter) are noted serving the neighborhood.
	Rincon Site Reconnaissance June 21, 2017	On June 21, 2017 Rincon personnel did not observe aboveground reservoirs or water storage tanks within 1,500 of the site.
Proximity to High – Volume Water Pipelines, Reservoirs, Water Storage Tanks	LADWP Engineering Terry Nguyen Civil Engineering Associate 213-367-4238 terry.nguyen@ladwp.com	On June 28, 2017, Terry Nguyen emailed us a map of water lines within 1,500 feet of the subject property. Mr. Nguyen indicated the pressure for the pipelines is expected to be between 70 and 100 psi. Based on our review of these maps, there is 4-inch diameter cement line adjacent to the north of the property along E 78 <sup>th</sup> Street. There is an 8-inch diameter cement line adjacent to the east of the property along Wadsworth Avenue. There is an 8-inch diameter cement line adjacent to the south along E 79 <sup>th</sup> Street. There is a 6-inch diameter cement line adjacent to the west along McKinley Avenue. In addition, the following 12-inch diameter lines are located within 1,500-foot radius of the subject property:  • A 12-inch diameter cement line along Central Avenue, approximately 650-feet east of the property  • A 12-inch diameter cement line along S Avalon Boulevard, approximately 1,300-feet west of the property
Provimity to	Los Angeles Department of Public Works Sewer Maintenance Department (SMD) http://dpw.lacounty.gov/smd/se wernetwork/	On July 10, 2017 we reviewed the SMD sanitary sewer network map. There are no sanitary sewer system sewer lines maintained by the Consolidated Sewer Maintenance District on or adjacent to the subject property.
Proximity to Pressurized Sewer Pipeline	City of Los Angeles Bureau of Engineering Website: https://data.lacity.org/A-Livable-and-Sustainable-City/Sewer-System/7aty-5ywx/data Email: eng.wla@lacity.org	On July 13, 2017 we reviewed the Bureau of Engineering official sanitary sewer district map. According to the map, in addition to small feeder lines, there are two sewer lines adjacent to the subject property, one adjacent to the north along 78 <sup>th</sup> Street, and one adjacent to the south along 79 <sup>th</sup> Street.

Safety Consideration	Source	Research Information
Earthquakes, Liquefaction and Landslides	Department of Conservation Alquist-Priolo http://maps.conservation.ca.gov /cgs/informationwarehouse/inde x.html?map=regulatorymaps	According to the California Geological Survey (CGS) Earthquake Zones of Required Investigation-Inglewood Quadrangle map reviewed online on June 26, 2017, the subject property is located in a liquefaction zone. The nearest fault zone is the Potrero Fault Zone, approximately 2.25 miles west of the subject property.
Flood or Inundation Areas	Los Angeles County Department of Public Works Flood Zone Determination Website http://dpw.lacounty.gov/apps/w md/floodzone/map.htm	The subject property does not appear to be located in a flood zone area.
Hazardous Disposal Sites	EDR Report	The subject property is not located within 2,000 feet of a landfill site.
Methane Zone	Los Angeles County Zimas website http://zimas.lacity.org/	The subject property is not located within a methane hazard zone or methane buffer zone.

The subject property is located approximately 650-feet and 1,300-feet from two 12-inch diameter cement lines. The California Code of Regulations (CCR) Title 5 states that school sites within 1,500-feet of an underground high-volume water lines (12 inches in diameter or greater and regardless of pressure) will require a risk analysis assessment if this site was to be considered for development as a new school site.

Based on the results of the research conducted as of the date of this report, we do not anticipate the need for additional CDE studies with regard to airports, railroads, major roadways, hazardous air emissions, high-voltage power transmission lines, water storage tanks or reservoirs, earthquakes, liquefaction and landslides, flood or inundation, hazardous disposal sites, or methane.

This information will be presented in the Preliminary Environmental Assessment (PEA) proposed for the site.

#### **EVALUATION**

#### **FINDINGS**

Known or suspect environmental conditions associated with the property include the following:

- 1. Potential presence of organochlorine pesticides (including lead and arsenic) in onsite soils, especially around pre 1989 structures
- 2. Potential presence of arsenic based herbicides beneath paved areas
- 3. Potential presence of lead based paint and asbestos in onsite structures

#### **OPINIONS**

Potential presence of organochlorine pesticides in onsite soils, especially around pre-1989 current and former structures – The Interim Guidance Evaluation of School Sites with Potential Soil Contamination as a Result Of Lead From Lead-Based Paint, Organochlorine Pesticides from Termiticides, and Polychlorinated Biphenyls from Electrical Transformers (DTSC, 2006) gives guidance on recommended soil sampling based on ages of onsite structures and likelihood of contaminants. Based on the age of the main school building and cafeteria, which were constructed prior to 1989, and former pre-1989 buildings on the northern portion of the site, organochlorine pesticides used as termiticides may be present in onsite soils. This finding is considered a potential Recognized Environmental Condition.

**Potential presence of arsenic based herbicides beneath paved areas -** Since it was formerly a common practice for LAUSD to apply an arsenic-based herbicide to soil immediately prior to paving with asphalt, arsenic may be present in the onsite soils located beneath the paved areas of the property. This finding is considered a potential Recognized Environmental Condition.

**Potential presence of lead in soil around pre-1993 structures** - Based on our review of historical sources, the existing buildings on the subject property were built between approximately 1925 and 1936. Therefore, lead-based paint may have been used on building exteriors and may be present in onsite soils in the vicinity of existing pre-1993 and former structures (as per the 2006 DTSC Interim Guidance document). The potential presence of lead in soil is a potential Recognized Environmental Condition.

Potential presence of hydraulic oils containing PCBs in the elevator and transformers utilized onsite - If PCB containing oils are present onsite, they should be replaced with non-PCB containing oils. In addition, if staining is identified in the elevator room, additional soil sampling for hydraulic oils and metals should be conducted. Since the elevator was installed in approximately 2000, it is not likely that the elevator equipment contains PCBs, and therefore the presence of a hydraulic elevator does not represent an environmental concern.

According to information provided by the LADWP, transformers observed at the subject property are likely dry-type. Therefore, the transformers do not represent an environmental concern.

Potential presence of lead based paint and asbestos in onsite structures - Based on our review of historical sources, the existing buildings on the subject property were built between approximately 1925 and 1936. Although not considered a REC, pursuant to ASTM E 1527-13, structures constructed prior to 1978 may contain lead based paint (LBP) and structures constructed prior to 1981 may contain asbestos containing building materials (ACBM). Based on the age of the onsite structures, there is the potential that LBP and ACBM were used during the construction of the onsite structures. This finding is considered a potential Recognized Environmental Condition.

In addition, based on the additional site safety research conducted as part of this Phase I ESA, additional CDE safety studies would be warranted due to the following if this property was under consideration as a new school site:

• Potential flooding issues due to the proximity of the proposed school site to high volume water pipelines.

This safety consideration would likely require further study if the subject property were under consideration for acquisition for the construction of a new school. Because the property is currently in use as a school, application of this factor for potential land-acquisition purposes does not apply.

#### CONCLUSIONS

Rincon has performed a Phase I ESA in general conformance with the scope and limitations of ASTM E 1527-13 for the McKinley Elementary School located at 7812 McKinley Avenue in Los Angeles, California. This assessment has revealed evidence of four potential Recognized Environmental Conditions that could affect modernization of the school.

Potential Recognized Environmental Conditions

- 1. Potential presence of organochlorine pesticides in onsite soils, especially around pre-1989 current and former onsite structures
- 2. Potential presence of lead in onsite soils around pre-1993 current and former onsite structures
- 3. Potential presence of arsenic-based herbicides beneath paved areas
- 4. Potential presence of lead based paint and asbestos in onsite structures

#### RECOMMENDATIONS

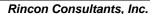
We recommend performing a Preliminary Environmental Assessment (PEA) as described below:

- Sample the onsite soils and adjacent to pre-1989 structures and near former onsite structures dated pre-1989 for organochlorine pesticides to determine if organochlorine pesticides are present in the onsite soils at acceptable concentrations.
- Sample the onsite soils adjacent to pre-1993 current and former onsite structures for lead to determine if lead-based paint applied to exteriors has impacted soil.
- Sample the onsite soils below the paved areas of the site for arsenic to determine if arsenic is present at acceptable concentrations.

Additionally, we recommend the following:

• Completion of a lead-based paint and asbestos survey prior to demolition or remodeling of onsite structures.

The CDE checklist is a set of guidelines for the selection of new school sites. However, since the McKinley Elementary School is an established school and is undergoing reconstruction, we recommend further discussions between LAUSD and the CDE to determine if the additional flooding study listed above is warranted for the existing school site.



In addition, because we are waiting for a response from SoCalGas Northwest Distribution and from the Los Angeles Bureau of Engineering, we recommend the information from this agency be reviewed and incorporated into this report.

#### **DEVIATIONS**

Deviations from ASTM E 1527-13 Practice were encountered during the completion of this Phase I ESA. A User Questionnaire and Owner Questionnaire were not completed as part of this assessment. In addition, we did not receive a response from Northwest Distribution or the Los Angeles Bureau of Engineering as part of the CDE checklist.

#### REFERENCES

The following published reference materials were used in preparation of this Phase I ESA:

<u>Environmental database</u>: Environmental Data Resources (EDR) report dated June 7, 2017.

<u>Geology</u>: Geologic Map of the Venice and Inglewood Quadrangles, Los Angeles County, California, 2007, compiled by Thomas W. Dibble, Jr.

<u>Groundwater</u>: RWQCB online database (GeoTracker); EDR June 7, 2017; Department of Water Resources Groundwater Bulletin 118, 2004.

<u>Topography</u>: USGS topographic map (Inglewood Quadrangle, 2012).

Oil and gas records: State of California, Division of Oil, Gas and Geothermal Resources website: http://maps.conservation.ca.gov/doggr/index.html#openModal.

Aerial photographs: Photos provided by EDR.

<u>City directory listings</u>: Listings provided by EDR.

<u>Historic topographic maps</u>: Maps provided by EDR.

<u>Fire insurance maps</u>: Sanborn Maps provided by EDR.

Other: DTSC, Interim Guidance Evaluation of School Sites with Potential Soil Contamination as a Result of Lead from Lead-Based Paint, Organochlorine Pesticides from Termiticides, and Polychlorinated Biphenyls from Electrical Transformers, Revised June 9, 2006; California Geological Survey, Radon Potential Zone Map for Southern Los Angeles County, California, January 2005.

12011

#### SIGNATURES OF ENVIRONMENTAL PROFESSIONALS

The qualified environmental professionals that are responsible for preparing the report include Julie Welch Marshall and Walt Hamann. Their qualifications are summarized in the following section.

"We declare that, to the best of our professional knowledge and belief, we meet the definition of Environmental Professional as defined in 312.10 of 40 CFR 312. We have the specific qualifications based on education, training and experience to assess a property of the nature, history, and setting of the subject property. We have developed and performed appropriate inquiries in conformance with the standards and practices set forth in 40 CFR Part 312."

Alle	July 28, 2017
Signature	Date
Walt Hamann	Vice President, PG, CHG, CEG
Name	Title
O 4: 44 .	
Julie Marshall	July 28, 2017
Signature	Date
Julie Welch Marshall	Senior Project Manager
Name	Title

#### QUALIFICATIONS OF ENVIRONMENTAL CONSULTANTS

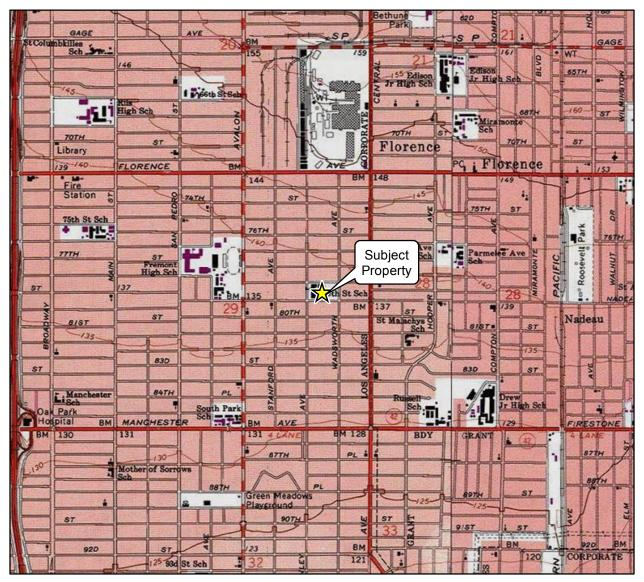
The environmental consultants responsible for conducting this Phase I ESA and preparing the report include Julie Welch Marshall and Walt Hamann. Their qualifications are summarized below.

Environmental Professional Qualifications	X2.1.1 (2) (i) - Professional Engineer or Professional Geologist License or Registration, and 3 years of full-time relevant experience	X2.1.1 (2) (ii) - Licensed or certified by the Federal Government, State, Tribe, or U.S. Territory to perform environmental inquiries	X2.1.1 (2) (iii) – Baccalaureate or Higher Degree from and accredited institution of higher education in a discipline of engineering or science and the equivalent of 5 years of full-time relevant experience	X2.1.1 (2) (iii)  – Equivalent of 10 years of full-time relevant experience
Walt Hamann	PG, CHG, CEG		MS Geology	30 years
Julie Welch Marshall			BS Environmental Engineering	22 years
Devin DiNapoli			BA Earth Science	3 years


Walt Hamann, PG, CEG, CHG, is a Principal and Senior Geologist with Rincon Consultants. He holds a Bachelor of Arts degree in geology from the University of California, Santa Barbara and a Master of Science degree in geology from the University of California, Los Angeles. He has over 30 years of experience conducting assessment and remediation projects and has prepared or overseen the preparation of hundreds of Phase I and Phase II Environmental Site Assessments throughout California. Mr. Hamann is a Professional Geologist (#4742), Certified Engineering Geologist (#1635), and Certified Hydrogeologist (#208) with the State of California.

Julie Welch Marshall is a Senior Project Manager with Rincon Consultants. She holds a Bachelor of Science degree in environmental engineering from Rensselaer Polytechnic Institute, Troy, New York, a Hazardous Materials Management Certificate from the University of California, Santa Barbara Extension program, and a Business Management Certificate from the University of California, San Diego Extension program. Ms. Marshall's responsibilities at Rincon include implementation of site assessments and development of site remediation programs within the Environmental Site Assessment and Remediation Group. Ms. Marshall has extensive experience performing Due Diligence Phase I and Phase II Environmental Site Assessments as well as managing Brownfields and various remediation projects. She has 22 years of experience conducting research, assessment and remediation projects in California.

**Devin DiNapoli** is an Environmental Scientist with Rincon Consultants. She holds a Bachelor's Degree in Earth Science from the University of Southern California. Ms. DiNapoli has experience working on Phase I Environmental Site Assessments for a variety of commercial, rural, and industrial properties. She also has experience conducting Phase II projects including soil and soil vapor assessments. Ms. DiNapoli's responsibilities at Rincon include implementation of Phase I and Phase II Environmental Site Assessments and preparing environmental reports.

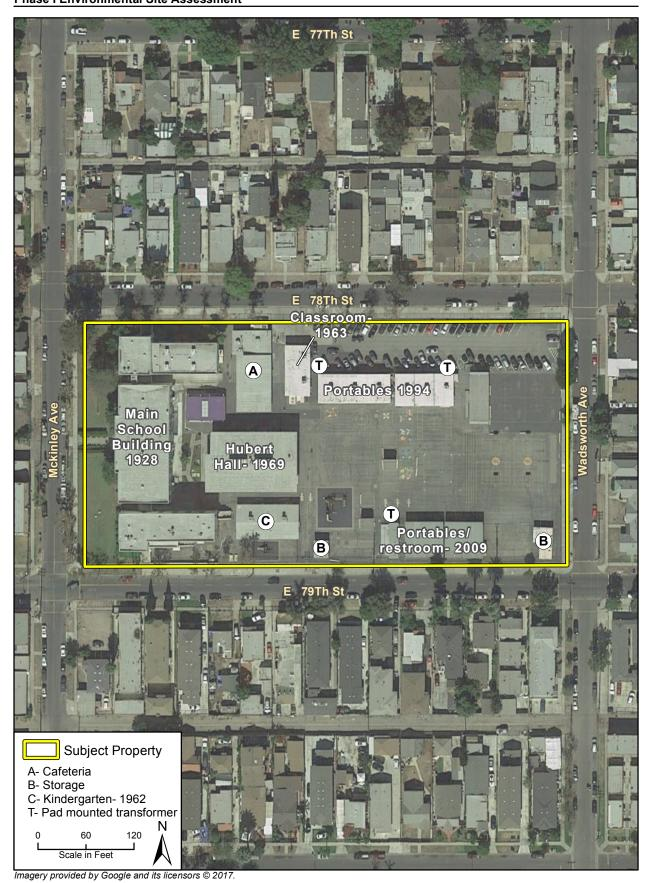


Imagery provided by National Geographic Society, ESRI and its licensors © 2017. The topographic representation depicted in this map may not portray all of the features currently found in the vicinity today and/or features depicted in this map may have changed since the original topographic map was assembled.





Vicinity Map



Site Map



Imagery provided by Google and its licensors © 2017.



**Photograph 1.** View of the exterior of McKinley Elementary School, facing southeast.




**Photograph 2.** View of the portable classrooms, facing northeast-east.



**Photograph 3.** View of the kindergarten area and Hubert Hall, facing west-northwest.



**Photograph 4.** View of the pole mounted transformer along the western property boundary, facing south.



**Photograph 5.** View of the interior of the main school building.



**Photograph 6.** View of the former boiler in the basement of the main school building.

**Site Photographs** 

Figure 4



**Photograph 7.** View of storage of earthquake supplies, including drums of water, stored in one of the onsite storage units.



**Photograph 8.** View of the interior of the onsite cafeteria.



**Photograph 9.** View of one of three onsite pad-mounted transformers.



**Photograph 10.** View of the eastern adjacent residential properties, facing northeast.




**Photograph 11.** View of southern adjacent vacant lot and southern adjacent residential properties, facing south.



**Photograph 12.** View of the western adjacent residential property, facing west.

**Site Photographs** 

Figure 5



**McKinley Avenue Elementary School** 

7812 McKinley Ave Los Angeles, CA 90001

Inquiry Number: 04959892.2r

June 07, 2017

# The EDR Radius Map™ Report with GeoCheck®



6 Armstrong Road, 4th floor Shelton, CT 06484 Toll Free: 800.352.0050 www.edrnet.com

# **TABLE OF CONTENTS**

SECTION	PAGE
Executive Summary	ES1
Overview Map.	<b>2</b>
Detail Map	3
Map Findings Summary.	4
Map Findings	
Orphan Summary	
Government Records Searched/Data Currency Tracking.	GR-1
GEOCHECK ADDENDUM	
Physical Setting Source Addendum	A-1
Physical Setting Source Summary	A-2
Physical Setting Source Map	A-7
Physical Setting Source Map Findings.	<b>A-8</b>
Physical Setting Source Records Searched	PSGR-1

**Thank you for your business.**Please contact EDR at 1-800-352-0050 with any questions or comments.

# **Disclaimer - Copyright and Trademark Notice**

This Report contains certain information obtained from a variety of public and other sources reasonably available to Environmental Data Resources, Inc. It cannot be concluded from this Report that coverage information for the target and surrounding properties does not exist from other sources. NO WARRANTY EXPRESSED OR IMPLIED, IS MADE WHATSOEVER IN CONNECTION WITH THIS REPORT. ENVIRONMENTAL DATA RESOURCES, INC. SPECIFICALLY DISCLAIMS THE MAKING OF ANY SUCH WARRANTIES, INCLUDING WITHOUT LIMITATION, MERCHANTABILITY OR FITNESS FOR A PARTICULAR USE OR PURPOSE. ALL RISK IS ASSUMED BY THE USER. IN NO EVENT SHALL ENVIRONMENTAL DATA RESOURCES, INC. BE LIABLE TO ANYONE, WHETHER ARISING OUT OF ERRORS OR OMISSIONS, NEGLIGENCE, ACCIDENT OR ANY OTHER CAUSE, FOR ANY LOSS OF DAMAGE, INCLUDING, WITHOUT LIMITATION, SPECIAL, INCIDENTAL, CONSEQUENTIAL, OR EXEMPLARY DAMAGES. ANY LIABILITY ON THE PART OF ENVIRONMENTAL DATA RESOURCES, INC. IS STRICTLY LIMITED TO A REFUND OF THE AMOUNT PAID FOR THIS REPORT. Purchaser accepts this Report "AS IS". Any analyses, estimates, ratings, environmental risk levels or risk codes provided in this Report are provided for illustrative purposes only, and are not intended to provide, nor should they be interpreted as providing any facts regarding, or prediction or forecast of, any environmental risk for any property. Only a Phase I Environmental Site Assessment performed by an environmental professional can provide information regarding the environmental risk for any property. Additionally, the information provided in this Report is not to be construed as legal advice.

Copyright 2017 by Environmental Data Resources, Inc. All rights reserved. Reproduction in any media or format, in whole or in part, of any report or map of Environmental Data Resources, Inc., or its affiliates, is prohibited without prior written permission.

EDR and its logos (including Sanborn and Sanborn Map) are trademarks of Environmental Data Resources, Inc. or its affiliates. All other trademarks used herein are the property of their respective owners.

A search of available environmental records was conducted by Environmental Data Resources, Inc (EDR). The report was designed to assist parties seeking to meet the search requirements of EPA's Standards and Practices for All Appropriate Inquiries (40 CFR Part 312), the ASTM Standard Practice for Environmental Site Assessments (E 1527-13) or custom requirements developed for the evaluation of environmental risk associated with a parcel of real estate.

### TARGET PROPERTY INFORMATION

### **ADDRESS**

7812 MCKINLEY AVE LOS ANGELES, CA 90001

# COORDINATES

Latitude (North): 33.9679600 - 33° 58' 4.65" Longitude (West): 118.2596750 - 118° 15' 34.83"

Universal Tranverse Mercator: Zone 11 UTM X (Meters): 383621.9 UTM Y (Meters): 3759124.0

Elevation: 140 ft. above sea level

### USGS TOPOGRAPHIC MAP ASSOCIATED WITH TARGET PROPERTY

Target Property Map: 5640440 INGLEWOOD, CA

Version Date: 2012

Southeast Map: 5633765 SOUTH GATE, CA

Version Date: 2012

# AERIAL PHOTOGRAPHY IN THIS REPORT

Portions of Photo from: 20140513 Source: USDA

# MAPPED SITES SUMMARY

Target Property Address: 7812 MCKINLEY AVE LOS ANGELES, CA 90001

Click on Map ID to see full detail.

MAP ID	SITE NAME	ADDRESS		RELATIVE ELEVATION	DIST (ft. & mi.) DIRECTION
A1	LA UNI SCH DIST, MCK	7812 MCKINLEY AV	EMI		TP
A2	LAUSD/MCKINLEY AVE E	7812 MCKINLEY AVE	HAZNET		TP
3	BARRAGAN AUTO SHOP	7704 MCKINLEY AVE	EDR Hist Auto	Higher	249, 0.047, NW
B4	SWING TIME CLEANERS	7803 S CENTRAL AVE	EDR Hist Cleaner	Higher	642, 0.122, East
B5	LUJAN PAUL	7719 S CENTRAL AVE	EDR Hist Cleaner	Higher	655, 0.124, ENE
C6	PALMA RECYCLING CENT	7907 S CENTRAL AVE	SWRCY	Higher	673, 0.127, ESE
<b>C7</b>	PALMA #2 RECYCLING C	7907 S CENTRAL AVE	SWRCY	Higher	673, 0.127, ESE
B8	WILLIE & HAWKS AUTO	7768 CENTRAL AVE	RCRA-SQG, FINDS, ECHO	Higher	722, 0.137, East
9	MORENO AUTO PARTS	7523 S CENTRAL AVE	RCRA-SQG, FINDS, ECHO	Higher	1244, 0.236, NE
10	SHIN'S WELDING & IRO	7914 AVALON BLVD	SWEEPS UST, CA FID UST	Lower	1304, 0.247, WSW
11	EVELING RECYCLING	8228 S CENTRAL AVE	SWRCY	Lower	1493, 0.283, SE
12	MORRIS GARAGE	8301 S AVALON BLVD	LUST	Lower	2012, 0.381, SW
13	FOMER GASOLINE STATI	7402 S AVALON BLVD	LUST	Higher	2032, 0.385, NW
14	MIRACLE MISSION BAPT	8416 S CENTRAL AVE	LUST	Lower	2080, 0.394, SSE
D15	CALDERON RECYCLING	738 E FLORENCE	SWRCY	Higher	2239, 0.424, NNW
16	GOODYEAR TRACT	900 FLORENCE AVE E F	US BROWNFIELDS	Higher	2258, 0.428, North
17	THE BUMPER SHOP, INC	803 E. FLORENCE STRE	ENVIROSTOR	Higher	2342, 0.444, North
D18	GTE - GOLETA CENTRAL	735 FLORENCE	HIST CORTESE	Higher	2395, 0.454, NNW
E19	SHELL	1020 FLORENCE AVE E	LUST	Higher	2405, 0.455, NNE
20	SPEEDY LUBE FORMER M	7200 AVALON BLVD	LUST	Higher	2525, 0.478, NW
E21	WORLD OIL CO	1101 E FLORENCE	RCRA-SQG, LUST, HIST UST, FINDS, ECHO, HIST	Higher	2544, 0.482, NNE
22	ONE-STOP RECYCLING	7100 S STANFORD AVE	SWRCY	Higher	2608, 0.494, NNW
23	W & C METAL POLISHIN	735 E MANCHESTER AVE	RCRA-SQG, ENVIROSTOR, FINDS, ECHO, HAZNET	Lower	2621, 0.496, SSW
24	FREMONT HIGH SCHOOL	7676 SOUTH SAN PEDRO	ENVIROSTOR, SCH, NPDES	Higher	2675, 0.507, WNW
25	NATIONAL SANDBLASTIN	7101 S MCKINLEY AVEN	ENVIROSTOR	Higher	2708, 0.513, NNW
26	GRAYBILL METAL POLIS	1245 E FLORENCE AVE	SEMS-ARCHIVE, RCRA-SQG, ENVIROSTOR, ICIS, FINDS	S, Higher	3003, 0.569, NE
F27	GENERAL ELECTRIC - E	6900 STANFORD AVENUE	ENVIROSTOR, VCP, HIST UST	Higher	3246, 0.615, NNW
F28	GENERAL ELECTRIC, (F	6900 STANFORD AVENUE	CA BOND EXP. PLAN	Higher	3246, 0.615, NNW
29	STUART IRONSIDES	6815 MCKINLEY AVE	ENVIROSTOR	Higher	3483, 0.660, North
G30	MIRAMONTE PRIMARY CE	HOOPER AVENUE/EAST 6	ENVIROSTOR, SCH	Higher	3900, 0.739, NNE
31	GOODYEAR TIRE & RUBB	6701 SOUTH CENTRAL A	ENVIROSTOR	Higher	3992, 0.756, NNE
G32	HOOPER/MIRAMONTE PRI	68TH STREET/HOOPER A	ENVIROSTOR, SCH	Higher	4043, 0.766, NNE
33	DAVID P GOODNAM	6600 STANFORD AVE	ENVIROSTOR, SWEEPS UST, CA FID UST	Higher	4375, 0.829, North
H34	MITCHELL INVESTORS	7702 MAIE AVE	${\sf RCRA\text{-}SQG,SLIC,UST,EMI,ENF,LOSANGELESCO}$	Higher	4385, 0.830, East
H35	WAYMIRE DRUM COMPANY	7702 MAIE AVENUE	ENVIROSTOR, HAZNET	Higher	4385, 0.830, East
36	L & B INDUSTRIES INC	7412 MAIE AVENUE	ENVIROSTOR, HAZNET	Higher	4675, 0.885, ENE
37	ALPHA CENTURION	802 EAST GAGE AVENUE	ENVIROSTOR	Higher	4846, 0.918, North
38	HOOPER/MIRAMONTE PRI	61ST STREET/NAOMI AV	ENVIROSTOR, SCH	Higher	4981, 0.943, NNE
139	SOUTH REGION HS #2,	CENTRAL AVENUE/GAGE	ENVIROSTOR, SCH, DEED	Higher	5002, 0.947, North

# MAPPED SITES SUMMARY

Target Property Address: 7812 MCKINLEY AVE LOS ANGELES, CA 90001

Click on Map ID to see full detail.

MAP	•			RELATIVE	DIST (ft. & mi.)
ID	SITE NAME	ADDRESS	DATABASE ACRONYMS	<b>ELEVATION</b>	DIRECTION (
40	TROJAN METAL PRODUCT	735 E GAGE AVE	RCRA-SQG, ENVIROSTOR, FINDS, ECHO, EMI, HAZNE	T Higher	5038, 0.954, North
41	PRPSD CHARTER SCHOOL	8145 AND 8205 BEACH	ENVIROSTOR, SCH	Lower	5133, 0.972, ESE
142	MODINE WESTERN INC.	6309 SOUTH CENTRAL A	ENVIROSTOR	Higher	5221, 0.989, North
143	ESKIMO RADIATOR	6309 SOUTH CENTRAL A	CA BOND EXP. PLAN	Higher	5221, 0.989, North

# TARGET PROPERTY SEARCH RESULTS

The target property was identified in the following records. For more information on this property see page 8 of the attached EDR Radius Map report:

Site	Database(s)	EPA ID
LA UNI SCH DIST, MCK 7812 MCKINLEY AV LOS ANGELES, CA 90001	EMI Facility Id: 72774	N/A
LAUSD/MCKINLEY AVE E 7812 MCKINLEY AVE LOS ANGELES, CA 90001	HAZNET GEPAID: CAD982046203	N/A

# **DATABASES WITH NO MAPPED SITES**

No mapped sites were found in EDR's search of available ("reasonably ascertainable ") government records either on the target property or within the search radius around the target property for the following databases:

# STANDARD ENVIRONMENTAL RECORDS

Federal NPL site list	
	National Priority List Proposed National Priority List Sites Federal Superfund Liens
Federal Delisted NPL site	e list
Delisted NPL	National Priority List Deletions
Federal CERCLIS list	
	Federal Facility Site Information listing Superfund Enterprise Management System
Federal CERCLIS NFRAF	site list
SEMS-ARCHIVE	Superfund Enterprise Management System Archive
Federal RCRA CORRAC	TS facilities list
CORRACTS	Corrective Action Report
Federal RCRA non-CORI	RACTS TSD facilities list
RCRA-TSDF	RCRA - Treatment, Storage and Disposal

Federal R	CRA ge	nerators	list
-----------	--------	----------	------

RCRA-LQG..... RCRA - Large Quantity Generators

RCRA-CESQG...... RCRA - Conditionally Exempt Small Quantity Generator

### Federal institutional controls / engineering controls registries

LUCIS....... Land Use Control Information System US ENG CONTROLS...... Engineering Controls Sites List US INST CONTROL...... Sites with Institutional Controls

### Federal ERNS list

ERNS..... Emergency Response Notification System

#### State- and tribal - equivalent NPL

RESPONSE...... State Response Sites

#### State and tribal landfill and/or solid waste disposal site lists

SWF/LF..... Solid Waste Information System

### State and tribal leaking storage tank lists

INDIAN LUST...... Leaking Underground Storage Tanks on Indian Land SLIC...... Statewide SLIC Cases

# State and tribal registered storage tank lists

FEMA UST..... Underground Storage Tank Listing

UST...... Active UST Facilities

AST..... Aboveground Petroleum Storage Tank Facilities INDIAN UST..... Underground Storage Tanks on Indian Land

### State and tribal voluntary cleanup sites

INDIAN VCP......Voluntary Cleanup Priority Listing VCP......Voluntary Cleanup Program Properties

#### State and tribal Brownfields sites

BROWNFIELDS..... Considered Brownfieds Sites Listing

#### ADDITIONAL ENVIRONMENTAL RECORDS

# Local Lists of Landfill / Solid Waste Disposal Sites

WMUDS/SWAT...... Waste Management Unit Database HAULERS...... Registered Waste Tire Haulers Listing

INDIAN ODI...... Report on the Status of Open Dumps on Indian Lands

DEBRIS REGION 9..... Torres Martinez Reservation Illegal Dump Site Locations

ODI...... Open Dump Inventory

IHS OPEN DUMPS..... Open Dumps on Indian Land

#### Local Lists of Hazardous waste / Contaminated Sites

AOCONCERN..... San Gabriel Valley Areas of Concern

US HIST CDL..... Delisted National Clandestine Laboratory Register

HIST Cal-Sites\_\_\_\_\_ Historical Calsites Database

SCH.....School Property Evaluation Program

CDL...... Clandestine Drug Labs Toxic Pits...... Toxic Pits Cleanup Act Sites

US CDL...... National Clandestine Laboratory Register

#### Local Lists of Registered Storage Tanks

HIST UST..... Hazardous Substance Storage Container Database

#### Local Land Records

LIENS..... Environmental Liens Listing LIENS 2..... CERCLA Lien Information DEED...... Deed Restriction Listing

### Records of Emergency Release Reports

HMIRS..... Hazardous Materials Information Reporting System CHMIRS...... California Hazardous Material Incident Report System

LDS..... Land Disposal Sites Listing MCS..... Military Cleanup Sites Listing SPILLS 90...... SPILLS 90 data from FirstSearch

# Other Ascertainable Records

RCRA NonGen / NLR\_\_\_\_\_\_ RCRA - Non Generators / No Longer Regulated

FUDS..... Formerly Used Defense Sites DOD..... Department of Defense Sites

SCRD DRYCLEANERS...... State Coalition for Remediation of Drycleaners Listing

US FIN ASSUR..... Financial Assurance Information EPA WATCH LIST..... EPA WATCH LIST

2020 COR ACTION.......... 2020 Corrective Action Program List

TSCA..... Toxic Substances Control Act

TRIS...... Toxic Chemical Release Inventory System

SSTS..... Section 7 Tracking Systems ROD...... Records Of Decision RMP..... Risk Management Plans

RAATS......RCRA Administrative Action Tracking System

PRP..... Potentially Responsible Parties PADS...... PCB Activity Database System

ICIS...... Integrated Compliance Information System

FTTS......FIFŘA/ TSCA Tracking System - FIFŘA (Federal Insecticide, Fungicide, & Rodenticide

Act)/TSCA (Toxic Substances Control Act)

MLTS..... Material Licensing Tracking System COAL ASH DOE..... Steam-Electric Plant Operation Data

COAL ASH EPA..... Coal Combustion Residues Surface Impoundments List

PCB TRANSFORMER...... PCB Transformer Registration Database

RADINFO...... Radiation Information Database

HIST FTTS..... FIFRA/TSCA Tracking System Administrative Case Listing

DOT OPS..... Incident and Accident Data

CONSENT...... Superfund (CERCLA) Consent Decrees

INDIAN RESERV..... Indian Reservations

FUSRAP..... Formerly Utilized Sites Remedial Action Program

UMTRA..... Uranium Mill Tailings Sites

LEAD SMELTERS..... Lead Smelter Sites

US AIRS...... Aerometric Information Retrieval System Facility Subsystem

US MINES..... Mines Master Index File

ABANDONED MINES..... Abandoned Mines

FINDS...... Facility Index System/Facility Registry System

UXO...... Unexploded Ordnance Sites

DOCKET HWC..... Hazardous Waste Compliance Docket Listing ECHO..... Enforcement & Compliance History Information

FUELS PROGRAM..... EPA Fuels Program Registered Listing

Financial Assurance Information Listing

ICE.....ICE

LOS ANGELES CO. HMS.... HMS: Street Number List

HWT...... Registered Hazardous Waste Transporter Database

MINES..... Mines Site Location Listing

MWMP..... Medical Waste Management Program Listing

PEST LIC...... Pesticide Regulation Licenses Listing

PROC...... Certified Processors Database

Notify 65...... Proposition 65 Records LA Co. Site Mitigation...... Site Mitigation List

UIC Listing

WASTEWATER PITS..... Oil Wastewater Pits Listing WDS..... Waste Discharge System

WIP..... Well Investigation Program Case List

### **EDR HIGH RISK HISTORICAL RECORDS**

#### **EDR Exclusive Records**

EDR MGP..... EDR Proprietary Manufactured Gas Plants

### **EDR RECOVERED GOVERNMENT ARCHIVES**

#### Exclusive Recovered Govt. Archives

RGA LF..... Recovered Government Archive Solid Waste Facilities List

RGA LUST...... Recovered Government Archive Leaking Underground Storage Tank

### **SURROUNDING SITES: SEARCH RESULTS**

Surrounding sites were identified in the following databases.

Elevations have been determined from the USGS Digital Elevation Model and should be evaluated on a relative (not an absolute) basis. Relative elevation information between sites of close proximity should be field verified. Sites with an elevation equal to or higher than the target property have been differentiated below from sites with an elevation lower than the target property.

Page numbers and map identification numbers refer to the EDR Radius Map report where detailed data on individual sites can be reviewed.

Sites listed in **bold italics** are in multiple databases.

Unmappable (orphan) sites are not considered in the foregoing analysis.

#### STANDARD ENVIRONMENTAL RECORDS

# Federal RCRA generators list

RCRA-SQG: RCRAInfo is EPA's comprehensive information system, providing access to data supporting the Resource Conservation and Recovery Act (RCRA) of 1976 and the Hazardous and Solid Waste Amendments (HSWA) of 1984. The database includes selective information on sites which generate, transport, store, treat and/or dispose of hazardous waste as defined by the Resource Conservation and Recovery Act (RCRA). Small quantity generators (SQGs) generate between 100 kg and 1,000 kg of hazardous waste per month.

A review of the RCRA-SQG list, as provided by EDR, and dated 12/12/2016 has revealed that there are 2 RCRA-SQG sites within approximately 0.25 miles of the target property.

Equal/Higher Elevation	Address	Direction / Distance	Map ID	Page
WILLIE & HAWKS AUTO	7768 CENTRAL AVE	E 1/8 - 1/4 (0.137 mi.)	B8	12
MORENO AUTO PARTS	7523 S CENTRAL AVE	NE 1/8 - 1/4 (0.236 mi.)	9	14

#### State- and tribal - equivalent CERCLIS

ENVIROSTOR: The Department of Toxic Substances Control's (DTSC's) Site Mitigation and Brownfields Reuse Program's (SMBRP's) EnviroStor database identifes sites that have known contamination or sites for which there may be reasons to investigate further. The database includes the following site types: Federal Superfund sites (National Priorities List (NPL)); State Response, including Military Facilities and State Superfund; Voluntary Cleanup; and School sites. EnviroStor provides similar information to the information that was available in CalSites, and provides additional site information, including, but not limited to, identification of formerly-contaminated properties that have been released for reuse, properties where environmental deed restrictions have been recorded to prevent inappropriate land uses, and risk characterization information that is used to assess potential impacts to public health and the environment at contaminated sites.

A review of the ENVIROSTOR list, as provided by EDR, and dated 01/30/2017 has revealed that there are 19 ENVIROSTOR sites within approximately 1 mile of the target property.

<b>Equal/Higher Elevation</b>	Address	Direction / Distance	Map ID	Page
THE BUMPER SHOP, INC Facility Id: 71002141 Status: Refer: Other Agency	803 E. FLORENCE STRE	N 1/4 - 1/2 (0.444 mi.)	17	26
FREMONT HIGH SCHOOL Facility Id: 60001888 Status: Active	7676 SOUTH SAN PEDRO	WNW 1/2 - 1 (0.507 mi.)	24	51
NATIONAL SANDBLASTIN	7101 S MCKINLEY AVEN	NNW 1/2 - 1 (0.513 mi.)	25	63

W & C METAL POLISHIN	735 E MANCHESTER AVE	SSW 1/4 - 1/2 (0.496 mi.)	23	46
Lower Elevation	Address	Direction / Distance	Map ID	Page
MODINE WESTERN INC. Facility Id: 60002092 Status: Inactive - Needs Evaluation	6309 SOUTH CENTRAL A	N 1/2 - 1 (0.989 mi.)	142	151
TROJAN METAL PRODUCT Facility Id: 60002328 Status: Active	735 E GAGE AVE	N 1/2 - 1 (0.954 mi.)	40	143
SOUTH REGION HS #2, Facility Id: 60000076 Status: Certified O&M - Land Use Restrict	CENTRAL AVENUE/GAGE ctions Only	N 1/2 - 1 (0.947 mi.)	139	121
HOOPER/MIRAMONTE PRI Facility Id: 19880076 Status: Inactive - Withdrawn	61ST STREET/NAOMI AV	NNE 1/2 - 1 (0.943 mi.)	38	119
ALPHA CENTURION Facility Id: 60001119 Status: Refer: EPA	802 EAST GAGE AVENUE	N 1/2 - 1 (0.918 mi.)	37	118
L & B INDUSTRIES INC Facility Id: 60002327 Status: Inactive - Action Required	7412 MAIE AVENUE	ENE 1/2 - 1 (0.885 mi.)	36	115
WAYMIRE DRUM COMPANY Facility Id: 60002332 Status: Inactive - Action Required	7702 MAIE AVENUE	E 1/2 - 1 (0.830 mi.)	H35	113
DAVID P GOODNAM Facility Id: 60002333 Status: No Action Required	6600 STANFORD AVE	N 1/2 - 1 (0.829 mi.)	33	97
HOOPER/MIRAMONTE PRI Facility Id: 19880078 Status: Inactive - Withdrawn	68TH STREET/HOOPER A	NNE 1/2 - 1 (0.766 mi.)	G32	94
GOODYEAR TIRE & RUBB Facility ld: 19300026 Status: No Further Action	6701 SOUTH CENTRAL A	NNE 1/2 - 1 (0.756 mi.)	31	93
MIRAMONTE PRIMARY CE Facility Id: 19880052 Status: Inactive - Withdrawn	HOOPER AVENUE/EAST 6	NNE 1/2 - 1 (0.739 mi.)	G30	90
STUART IRONSIDES Facility Id: 19000035 Status: Refer: 1248 Local Agency	6815 MCKINLEY AVE	N 1/2 - 1 (0.660 mi.)	29	89
GENERAL ELECTRIC - E Facility Id: 19340735 Status: Inactive - Action Required	6900 STANFORD AVENUE	NNW 1/2 - 1 (0.615 mi.)	F27	74
GRAYBILL METAL POLIS Facility Id: 19340525 Facility Id: 71003824 Status: Refer: Other Agency Status: Inactive - Action Required	1245 E FLORENCE AVE	NE 1/2 - 1 (0.569 mi.)	26	64
Facility Id: 19350405 Status: No Further Action				

Facility Id: 71003756

Status: Inactive - Needs Evaluation

PRPSD CHARTER SCHOOL 8145 AND 8205 BEACH ESE 1/2 - 1 (0.972 mi.) 41 148

Facility Id: 60001832 Status: No Further Action

# State and tribal leaking storage tank lists

Database: LUST, Date of Government Version: 03/13/2017

LUST: Leaking Underground Storage Tank (LUST) Sites included in GeoTracker. GeoTracker is the Water Boards data management system for sites that impact, or have the potential to impact, water quality in California, with emphasis on groundwater.

A review of the LUST list, as provided by EDR, has revealed that there are 6 LUST sites within approximately 0.5 miles of the target property.

Equal/Higher Elevation	Address	<b>Direction / Distance</b>	Map ID	Page
FOMER GASOLINE STATI Database: LUST, Date of Governm Status: Open - Site Assessment Global Id: T0603726504	7402 S AVALON BLVD nent Version: 03/13/2017	NW 1/4 - 1/2 (0.385 mi.)	13	18
SHELL Database: LUST REG 4, Date of G Database: LUST, Date of Governm Status: Completed - Case Closed Facility Id: R-09517 Status: Leak being confirmed Global Id: T0603704825 Global ID: T0603704825		NNE 1/4 - 1/2 (0.455 mi.)	E19	27
SPEEDY LUBE FORMER M Database: LUST REG 4, Date of G Database: LUST, Date of Governm Status: Open - Site Assessment Facility Id: 900030161 Status: Leak being confirmed Global Id: T0603700424 Global ID: T0603700424		NW 1/4 - 1/2 (0.478 mi.)	20	29
WORLD OIL CO Database: LUST REG 4, Date of G Database: LUST, Date of Governor Status: Completed - Case Closed Facility Id: R-10637 Status: Case Closed Global Id: T0603786022 Global Id: T0603704947 Global ID: T0603704947		NNE 1/4 - 1/2 (0.482 mi.)	E21	34
Lower Elevation	Address	Direction / Distance	Map ID	Page
MORRIS GARAGE	8301 S AVALON BLVD	SW 1/4 - 1/2 (0.381 mi.)	12	16

Status: Open - Eligible for Closure

Global Id: T0603755661

MIRACLE MISSION BAPT 8416 S CENTRAL AVE SSE 1/4 - 1/2 (0.394 mi.) 14

Database: LUST, Date of Government Version: 03/13/2017

Status: Completed - Case Closed Global Id: T10000004798

### ADDITIONAL ENVIRONMENTAL RECORDS

# Local Brownfield lists

US BROWNFIELDS: The EPA's listing of Brownfields properties from the Cleanups in My Community program, which provides information on Brownfields properties for which information is reported back to EPA, as well as areas served by Brownfields grant programs.

A review of the US BROWNFIELDS list, as provided by EDR, and dated 03/02/2017 has revealed that there is 1 US BROWNFIELDS site within approximately 0.5 miles of the target property.

Equal/Higher Elevation	Address	Direction / Distance	Map ID	Page
GOODYEAR TRACT	900 FLORENCE AVE E F	N 1/4 - 1/2 (0.428 mi.)	16	23

# Local Lists of Landfill / Solid Waste Disposal Sites

SWRCY: A listing of recycling facilities in California.

A review of the SWRCY list, as provided by EDR, and dated 03/13/2017 has revealed that there are 5 SWRCY sites within approximately 0.5 miles of the target property.

Equal/Higher Elevation	Address	Direction / Distance	Map ID	Page
PALMA RECYCLING CENT Cert ld: RC226177.001	7907 S CENTRAL AVE	ESE 1/8 - 1/4 (0.127 mi.)	C6	11
PALMA #2 RECYCLING C Cert Id: RC226177.002	7907 S CENTRAL AVE	ESE 1/8 - 1/4 (0.127 mi.)	C7	11
CALDERON RECYCLING Cert Id: RC193826.001	738 E FLORENCE	NNW 1/4 - 1/2 (0.424 mi.)	D15	23
ONE-STOP RECYCLING Cert ld: RC61077.001	7100 S STANFORD AVE	NNW 1/4 - 1/2 (0.494 mi.)	22	46
Lower Elevation	Address	Direction / Distance	Map ID	Page
EVELING RECYCLING Cert Id: RC231024.001	8228 S CENTRAL AVE	SE 1/4 - 1/2 (0.283 mi.)	11	16

21

### Local Lists of Registered Storage Tanks

SWEEPS UST: Statewide Environmental Evaluation and Planning System. This underground storage tank listing was updated and maintained by a company contacted by the SWRCB in the early 1990's. The listing is no longer updated or maintained. The local agency is the contact for more information on a site on the SWEEPS list.

A review of the SWEEPS UST list, as provided by EDR, and dated 06/01/1994 has revealed that there is 1 SWEEPS UST site within approximately 0.25 miles of the target property.

Lower Elevation	Address	<b>Direction / Distance</b>	Map ID	Page
SHIN'S WELDING & IRO	7914 AVALON BLVD	WSW 1/8 - 1/4 (0.247 mi.)	10	15
Comp Number: 7118				

CA FID UST: The Facility Inventory Database contains active and inactive underground storage tank locations. The source is the State Water Resource Control Board.

A review of the CA FID UST list, as provided by EDR, and dated 10/31/1994 has revealed that there is 1 CA FID UST site within approximately 0.25 miles of the target property.

Lower Elevation	Address	Direction / Distance	Map ID	Page
SHIN'S WELDING & IRO Facility ld: 19054582	7914 AVALON BLVD	WSW 1/8 - 1/4 (0.247 mi.)	10	15
Status: I				

#### Other Ascertainable Records

CA BOND EXP. PLAN: Department of Health Services developed a site-specific expenditure plan as the basis for an appropriation of Hazardous Substance Cleanup Bond Act funds. It is not updated.

A review of the CA BOND EXP. PLAN list, as provided by EDR, and dated 01/01/1989 has revealed that there are 2 CA BOND EXP. PLAN sites within approximately 1 mile of the target property.

Equal/Higher Elevation	Address	Direction / Distance	Map ID	Page
GENERAL ELECTRIC, (F	6900 STANFORD AVENUE	NNW 1/2 - 1 (0.615 mi.)	F28	89
ESKIMO RADIATOR	6309 SOUTH CENTRAL A	N 1/2 - 1 (0.989 mi.)	I43	152

HIST CORTESE: The sites for the list are designated by the State Water Resource Control Board [LUST], the Integrated Waste Board [SWF/LS], and the Department of Toxic Substances Control [CALSITES]. This listing is no longer updated by the state agency.

A review of the HIST CORTESE list, as provided by EDR, and dated 04/01/2001 has revealed that there are 2 HIST CORTESE sites within approximately 0.5 miles of the target property.

<b>Equal/Higher Elevation</b>	Address	Direction / Distance	Map ID	Page
GTE - GOLETA CENTRAL Reg Id: 3156	735 FLORENCE	NNW 1/4 - 1/2 (0.454 mi.)	D18	27
WORLD OIL CO	1101 E FLORENCE	NNE 1/4 - 1/2 (0.482 mi.)	E21	34

Reg Id: R-10637

HWP: Detailed information on permitted hazardous waste facilities and corrective action ("cleanups") tracked in EnviroStor.

A review of the HWP list, as provided by EDR, and dated 11/21/2016 has revealed that there is 1 HWP site within approximately 1 mile of the target property.

<b>Equal/Higher Elevation</b>		Address	Direction / Distance	Map ID	Page
MITCHELL II	NVESTORS	7702 MAIE AVE	E 1/2 - 1 (0.830 mi.)	H34	98
EPA Id: CA	AT000618991				
Cleanup St	tatus: PROTECTIVE FIL	FR			

#### **EDR HIGH RISK HISTORICAL RECORDS**

#### **EDR Exclusive Records**

EDR Hist Auto: EDR has searched selected national collections of business directories and has collected listings of potential gas station/filling station/service station sites that were available to EDR researchers. EDR's review was limited to those categories of sources that might, in EDR's opinion, include gas station/filling station/service station establishments. The categories reviewed included, but were not limited to gas, gas station, gasoline station, filling station, auto, automobile repair, auto service station, service station, etc. This database falls within a category of information EDR classifies as "High Risk Historical Records", or HRHR. EDR's HRHR effort presents unique and sometimes proprietary data about past sites and operations that typically create environmental concerns, but may not show up in current government records searches.

A review of the EDR Hist Auto list, as provided by EDR, has revealed that there is 1 EDR Hist Auto site within approximately 0.125 miles of the target property.

Equal/Higher Elevation	Address	Direction / Distance	Map ID	Page
BARRAGAN AUTO SHOP	7704 MCKINLEY AVE	NW 0 - 1/8 (0.047 mi.)	3	10

EDR Hist Cleaner: EDR has searched selected national collections of business directories and has collected listings of potential dry cleaner sites that were available to EDR researchers. EDR's review was limited to those categories of sources that might, in EDR's opinion, include dry cleaning establishments. The categories reviewed included, but were not limited to dry cleaners, cleaners, laundry, laundromat, cleaning/laundry, wash & dry etc. This database falls within a category of information EDR classifies as "High Risk Historical Records", or HRHR. EDR's HRHR effort presents unique and sometimes proprietary data about past sites and operations that typically create environmental concerns, but may not show up in current government records searches.

A review of the EDR Hist Cleaner list, as provided by EDR, has revealed that there are 2 EDR Hist Cleaner sites within approximately 0.125 miles of the target property.

Equal/Higher Elevation	Address	Direction / Distance	Map ID	Page
SWING TIME CLEANERS	7803 S CENTRAL AVE	E 0 - 1/8 (0.122 mi.)	B4	10
LUJAN PAUL	7719 S CENTRAL AVE	ENE 0 - 1/8 (0.124 mi.)	B5	11

Due to poor or inadequate address information, the following sites were not mapped. Count: 5 records.

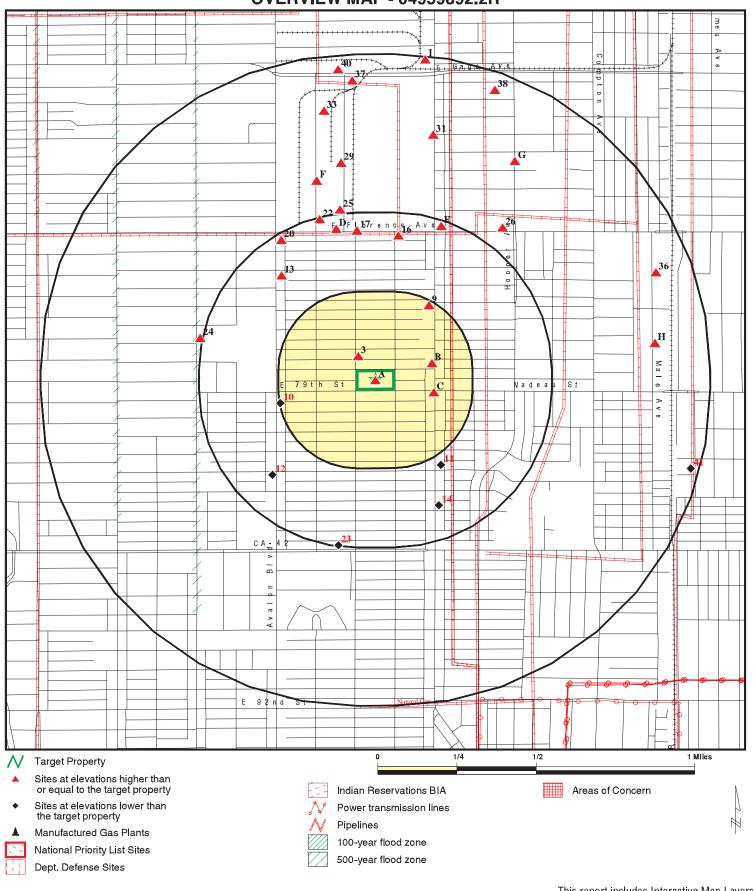
Site Name

SOUTH CENTRAL DISCOVERY PROJECT

SOUTH REGION HIGH SCHOOL #12, SITE SOUTH REGION ES #1 SITE 5 5640014 SOUTH REGION ES #2, SITE 6A 564001 Database(s)

RESPONSE, ENVIROSTOR CDL ENVIROSTOR, SCH, DEED ENVIROSTOR, SCH ENVIROSTOR, SCH

# **OVERVIEW MAP - 04959892.2R**



This report includes Interactive Map Layers to display and/or hide map information. The legend includes only those icons for the default map view.

SITE NAME: McKinley Avenue Elementary School

ADDRESS:

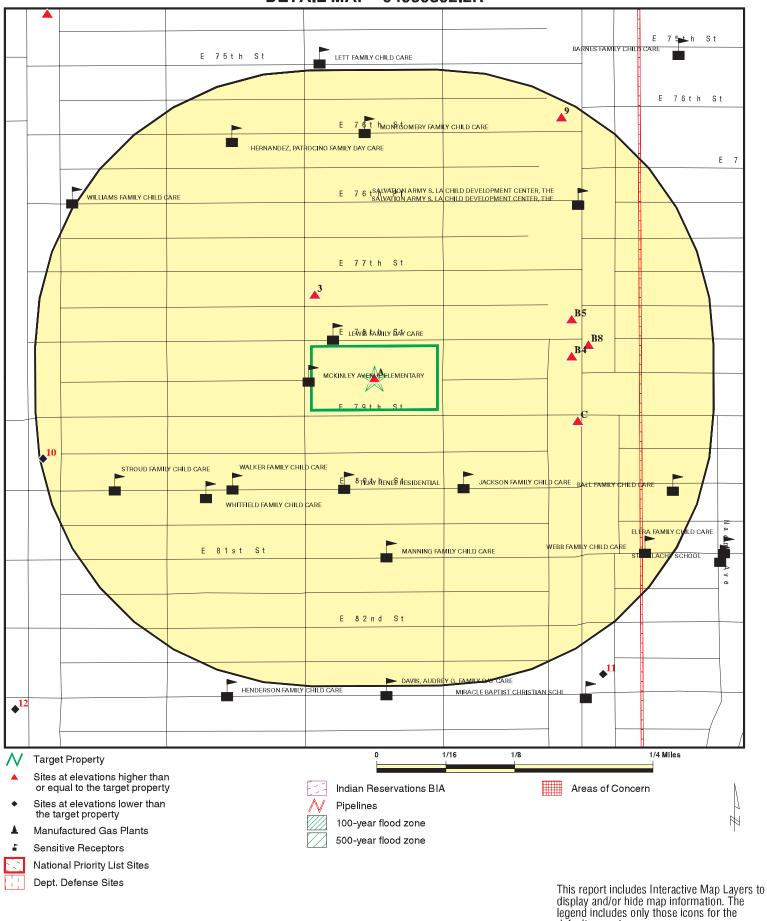
7812 McKinley Ave Los Angeles CA 90001 33.96796 / 118.259675 LAT/LONG:

CLIENT: Rincon CONTACT: Meghan Hearne

INQUIRY #: 04959892.2r June 07, 2017 8:27 pm DATE:

Copyright © 2017 EDR, Inc. © 2015 TomTom Rel. 2015.

# **DETAIL MAP - 04959892.2R**



default map view. SITE NAME: McKinley Avenue Elementary School CLIENT: Rincon 7812 McKinley Ave Los Angeles CA 90001 CONTACT: Meghan Hearne ADDRESS:

INQUIRY #: 04959892.2r LAT/LONG: 33.96796 / 118.259675 DATE: June 07, 2017 8:29 pm

Database	Search Distance (Miles)	Target Property	< 1/8	1/8 - 1/4	1/4 - 1/2	1/2 - 1	>1	Total Plotted			
STANDARD ENVIRONMENT	STANDARD ENVIRONMENTAL RECORDS										
Federal NPL site list											
NPL Proposed NPL NPL LIENS	1.000 1.000 0.001		0 0 0	0 0 NR	0 0 NR	0 0 NR	NR NR NR	0 0 0			
Federal Delisted NPL sit	e list										
Delisted NPL	1.000		0	0	0	0	NR	0			
Federal CERCLIS list											
FEDERAL FACILITY SEMS	0.500 0.500		0 0	0 0	0 0	NR NR	NR NR	0 0			
Federal CERCLIS NFRA	P site list										
SEMS-ARCHIVE	0.500		0	0	0	NR	NR	0			
Federal RCRA CORRAC	TS facilities li	ist									
CORRACTS	1.000		0	0	0	0	NR	0			
Federal RCRA non-COR	RACTS TSD f	acilities list									
RCRA-TSDF	0.500		0	0	0	NR	NR	0			
Federal RCRA generator	rs list										
RCRA-LQG RCRA-SQG RCRA-CESQG	0.250 0.250 0.250		0 0 0	0 2 0	NR NR NR	NR NR NR	NR NR NR	0 2 0			
Federal institutional con engineering controls reg											
LUCIS US ENG CONTROLS	0.500 0.500		0	0	0	NR NR	NR NR	0			
US INST CONTROL	0.500		0	0	0	NR	NR	0			
Federal ERNS list	0.004		0	ND	ND	ND	ND	0			
ERNS	0.001		0	NR	NR	NR	NR	0			
State- and tribal - equiva			0	0	0	0	ND	0			
RESPONSE	1.000	•	0	0	0	0	NR	0			
State- and tribal - equiva	1.000	•	0	0	2	17	ND	10			
ENVIROSTOR  State and tribal landfill a			0	0	2	17	NR	19			
solid waste disposal site	e lists										
SWF/LF	0.500		0	0	0	NR	NR	0			
State and tribal leaking	storage tank l	ists									
LUST	0.500		0	0	6	NR	NR	6			

Database	Search Distance (Miles)	Target Property	< 1/8	1/8 - 1/4	1/4 - 1/2	1/2 - 1	> 1	Total Plotted
	<del>` '</del>							
INDIAN LUST SLIC	0.500 0.500		0 0	0 0	0 0	NR NR	NR NR	0 0
State and tribal registere	d storage tar	nk lists						
FEMA UST	0.250		0 0	0 0	NR NR	NR	NR	0
UST AST	0.250 0.250		0	0	NR	NR NR	NR NR	0 0
INDIAN UST	0.250		0	0	NR	NR	NR	0
State and tribal voluntary	/ cleanup site	es						
INDIAN VCP VCP	0.500 0.500		0 0	0 0	0 0	NR NR	NR NR	0 0
State and tribal Brownfie	lds sites							
BROWNFIELDS	0.500		0	0	0	NR	NR	0
ADDITIONAL ENVIRONMEN	TAL RECORDS	<u>s</u>						
Local Brownfield lists								
US BROWNFIELDS	0.500		0	0	1	NR	NR	1
Local Lists of Landfill / S Waste Disposal Sites	olid							
WMUDS/SWAT SWRCY	0.500 0.500		0 0	0 2	0 3	NR NR	NR NR	0 5
HAULERS	0.001		0	NR	NR	NR	NR	0
INDIAN ODI DEBRIS REGION 9	0.500 0.500		0 0	0 0	0 0	NR NR	NR NR	0 0
ODI	0.500		0	0	0	NR	NR	0
IHS OPEN DUMPS	0.500		0	0	0	NR	NR	0
Local Lists of Hazardous Contaminated Sites	s waste /							
AOCONCERN	1.000		0	0	0	0	NR	0
US HIST CDL HIST Cal-Sites	0.001 1.000		0 0	NR 0	NR 0	NR 0	NR NR	0 0
SCH	0.250		0	0	NR	NR	NR	0
CDL Toxic Pits	0.001 1.000		0 0	NR 0	NR 0	NR 0	NR NR	0 0
US CDL	0.001		Ö	NR	NR	NR	NR	0
Local Lists of Registered	l Storage Tar	nks						
SWEEPS UST	0.250		0	1	NR	NR	NR	1
HIST UST CA FID UST	0.250 0.250		0	0 1	NR NR	NR NR	NR NR	0 1
Local Land Records	0.200		Ū		1411	1411	1411	,
LIENS	0.001		0	NR	NR	NR	NR	0
LIENS 2 DEED	0.001 0.500		0 0	NR 0	NR 0	NR NR	NR NR	0 0
	0.000		J	J	J	1417	1411	3

Database	Search Distance (Miles)	Target Property	< 1/8	1/8 - 1/4	1/4 - 1/2	1/2 - 1	> 1	Total Plotted		
Records of Emergency Release Reports										
HMIRS CHMIRS LDS MCS SPILLS 90	0.001 0.001 0.001 0.001 0.001		0 0 0 0	NR NR NR NR NR	NR NR NR NR NR	NR NR NR NR NR	NR NR NR NR NR	0 0 0 0		
Other Ascertainable Rec	ords									
RCRA NonGen / NLR FUDS DOD SCRD DRYCLEANERS US FIN ASSUR EPA WATCH LIST 2020 COR ACTION TSCA TRIS SSTS ROD RMP RAATS PRP PADS ICIS FTTS MLTS COAL ASH DOE COAL ASH EPA PCB TRANSFORMER RADINFO HIST FTTS DOT OPS CONSENT INDIAN RESERV FUSRAP UMTRA LEAD SMELTERS US AIRS US MINES ABANDONED MINES FINDS UXO DOCKET HWC ECHO FUELS PROGRAM CA BOND EXP. PLAN Cortese	0.250 1.000 1.000 0.500 0.001 0.500 0.001 0.001 0.500 0.001 0.500 0.001 0.001 0.500 0.001 0.001 0.500 0.001 0.001 0.001 0.001 0.001 0.001 0.001 0.001 0.001 0.001 0.001 0.001 0.001 0.001 0.001 0.001 0.001		000000000000000000000000000000000000000	00000RR0RRRORRRRRRRRRRORROROORROORROORR	NOOORRRRRORRRRRRRRRORRROROORRRRRORNOOB	R O O R R R R R R O R R R R R R R R R R	N N N N N N N N N N N N N N N N N N N			
CUPA Listings DRYCLEANERS EMI	0.250 0.250 0.001	1	0 0 0	0 0 NR	NR NR NR	NR NR NR	NR NR NR	0 0 1		

	Search Distance	Target						Total
Database	(Miles)	Property	< 1/8	1/8 - 1/4	1/4 - 1/2	1/2 - 1	> 1	Plotted
ENF	0.001		0	NR	NR	NR	NR	0
Financial Assurance	0.001		0	NR	NR	NR	NR	0
HAZNET	0.001	1	Ő	NR	NR	NR	NR	1
ICE	0.001	•	Ö	NR	NR	NR	NR	0
HIST CORTESE	0.500		Ő	0	2	NR	NR	2
LOS ANGELES CO. HMS	0.001		Ö	NR	NR	NR	NR	0
HWP	1.000		Ö	0	0	1	NR	1
HWT	0.250		Ō	Ō	NR	NR	NR	Ó
MINES	0.001		0	NR	NR	NR	NR	0
MWMP	0.250		0	0	NR	NR	NR	0
NPDES	0.001		0	NR	NR	NR	NR	0
PEST LIC	0.001		0	NR	NR	NR	NR	0
PROC	0.500		0	0	0	NR	NR	0
Notify 65	1.000		0	0	0	0	NR	0
LA Co. Site Mitigation	0.001		0	NR	NR	NR	NR	0
UIC	0.001		0	NR	NR	NR	NR	0
WASTEWATER PITS	0.500		0	0	0	NR	NR	0
WDS	0.001		0	NR	NR	NR	NR	0
WIP	0.250		0	0	NR	NR	NR	0
EDR HIGH RISK HISTORICAL	RECORDS							
EDR Exclusive Records								
EDR MGP	1.000		0	0	0	0	NR	0
EDR Hist Auto	0.125		1	NR	NR	NR	NR	1
EDR Hist Cleaner	0.125		2	NR	NR	NR	NR	2
EDR RECOVERED GOVERNI	MENT ARCHIV	ES						
Exclusive Recovered Gov	rt. Archives							
RGA LF	0.001		0	NR	NR	NR	NR	0
RGA LUST	0.001		0	NR	NR	NR	NR	0
- Totals		2	3	6	14	20	0	45

# NOTES:

TP = Target Property

NR = Not Requested at this Search Distance

Sites may be listed in more than one database

Map ID MAP FINDINGS

Direction Distance

Elevation Site Database(s) EPA ID Number

A1 LA UNI SCH DIST, MCKINLEY AVE EMI \$103672123
Target 7812 MCKINLEY AV N/A

Target 7812 MCKINLEY AV
Property LOS ANGELES, CA 90001

Site 1 of 2 in cluster A

Actual: EMI: 140 ft. Year: 1990

 County Code:
 19

 Air Basin:
 SC

 Facility ID:
 72774

 Air District Name:
 SC

 SIC Code:
 8211

Air District Name: SOUTH COAST AQMD

Community Health Air Pollution Info System: Not reported Consolidated Emission Reporting Rule: Not reported

Total Organic Hydrocarbon Gases Tons/Yr: 0
Reactive Organic Gases Tons/Yr: 0
Carbon Monoxide Emissions Tons/Yr: 0
NOX - Oxides of Nitrogen Tons/Yr: 0
SOX - Oxides of Sulphur Tons/Yr: 0
Particulate Matter Tons/Yr: 0
Part. Matter 10 Micrometers and Smllr Tons/Yr:0

A2 LAUSD/MCKINLEY AVE ES HAZNET S113013555
Target 7812 MCKINLEY AVE N/A

Property LOS ANGELES, CA 90001

Site 2 of 2 in cluster A

Actual: HAZNET:

**140 ft.** envid: S113013555

Year: 2009

GEPAID: CAD982046203
Contact: DOUG SANTOS
Telephone: 2132413199
Mailing Name: Not reported

Mailing Address: 333 S BEAUDRY AVE 20 FL Mailing City, St, Zip: LOS ANGELES, CA 90017

Gen County: Not reported
TSD EPA ID: CAD009007626
TSD County: Not reported

Waste Category: Asbestos containing waste

Disposal Method: Landfill Or Surface Impoundment That Will Be Closed As Landfill( To

Include On-Site Treatment And/Or Stabilization)

Tons: 102

Cat Decode: Not reported Method Decode: Not reported Facility County: Los Angeles

envid: \$113013555 Year: 2009

GEPAID: CAD982046203
Contact: DOUG SANTOS
Telephone: 2132413199
Mailing Name: Not reported

Mailing Address: 333 S BEAUDRY AVE 20 FL Mailing City,St,Zip: LOS ANGELES, CA 90017

Gen County: Not reported TSD EPA ID: CAD028409019

**EDR ID Number** 

Map ID MAP FINDINGS

Direction
Distance

Elevation Site Database(s) EPA ID Number

### LAUSD/MCKINLEY AVE ES (Continued)

S113013555

**EDR ID Number** 

TSD County: Not reported

Waste Category: Other inorganic solid waste

Disposal Method: Storage, Bulking, And/Or Transfer Off Site--No Treatment/Reovery

(H010-H129) Or (H131-H135)

Tons: 0.04

Cat Decode: Not reported Method Decode: Not reported Facility County: Los Angeles

envid: S113013555

Year: 2004

GEPAID: CAD982046203

Contact: YI HWA KIM DEPUTY DIRECTOR

Telephone: 2137435086 Mailing Name: Not reported

Mailing Address: 333 S BEAUDRY AVE 20 FL Mailing City, St, Zip: LOS ANGELES, CA 90017

Gen County: Not reported
TSD EPA ID: CAD028409019
TSD County: Not reported

Waste Category: Other inorganic solid waste

Disposal Method: Transfer Station

Tons: 0.04

Cat Decode: Not reported Method Decode: Not reported Facility County: Los Angeles

envid: \$113013555 Year: 2003

GEPAID: CAD982046203

Contact: YI HWA KIM DEPUTY DIRECTOR

Telephone: 2137435086 Mailing Name: Not reported

Mailing Address: 333 S BEAUDRY AVE 20 FL Mailing City, St, Zip: LOS ANGELES, CA 90017

Gen County: Not reported TSD EPA ID: NVT330010000 TSD County: Not reported

Waste Category: Other inorganic solid waste

Disposal Method: Disposal, Other

Tons: 16.85
Cat Decode: Not reported
Method Decode: Not reported
Facility County: Los Angeles

envid: \$113013555 Year: 1994

GEPAID: CAD982046203

Contact: LOS ANGELES USD Telephone: 2137435086

Mailing Name: Not reported
Mailing Address: 1449 S SAN PEDRO ST
Mailing City,St,Zip: LOS ANGELES, CA 900153119

Gen County: Not reported
TSD EPA ID: CAD067786749
TSD County: Not reported

Waste Category: Asbestos containing waste

Direction Distance

**EDR ID Number** Elevation Site Database(s) **EPA ID Number** 

### LAUSD/MCKINLEY AVE ES (Continued)

S113013555

Disposal Method: Disposal, Land Fill

10.9564 Tons: Cat Decode: Not reported Method Decode: Not reported Facility County: San Diego

> Click this hyperlink while viewing on your computer to access 1 additional CA\_HAZNET: record(s) in the EDR Site Report.

**BARRAGAN AUTO SHOP EDR Hist Auto** 1020850675 NW 7704 MCKINLEY AVE N/A

< 1/8 0.047 mi. 249 ft.

**EDR Hist Auto** Relative:

LOS ANGELES, CA 90001

Higher

Year: Name: Type: Actual:

2001 **BARRAGAN AUTO SHOP** General Automotive Repair Shops 141 ft. 2002 **BARRAGAN AUTO SHOP** General Automotive Repair Shops 2003 BARRAGAN AUTO SHOP General Automotive Repair Shops 2004 **BARRAGAN AUTO SHOP** General Automotive Repair Shops 2005 BARRAGAN AUTO SHOP General Automotive Repair Shops 2006 **BARRAGAN AUTO SHOP** General Automotive Repair Shops 2007 **BARRAGAN AUTO SHOP** General Automotive Repair Shops

> 2008 **BARRAGAN AUTO SHOP** General Automotive Repair Shops

В4 **SWING TIME CLEANERS EDR Hist Cleaner** 1018619186 N/A

**East 7803 S CENTRAL AVE** < 1/8 LOS ANGELES, CA 90001

**EDR Hist Cleaner** 

0.122 mi.

642 ft. Site 1 of 3 in cluster B

Relative: Higher

Year: Name:

Type: Actual: 1972 WEINBERG PHILIP & SYLVIA Drycleaning Plants, Except Rugs 141 ft. 1973 WEINBERG PHILLIP & SILVIA Drycleaning Plants, Except Rugs WEINBERG PHILLIP & SILVIA Drycleaning Plants, Except Rugs 1974 1975 WEINBERG PHILLIP & SYLVIA Drycleaning Plants, Except Rugs Drycleaning Plants, Except Rugs 1976 WEINBERG PHILLIP SYLVIA NORMAN

Garment Pressing And Cleaners' Agents **SWING TIME CLEANERS** 1994 Garment Pressing And Cleaners' Agents 1995 SWING TIME CLEANERS 1996 SWING TIME CLEANERS Garment Pressing And Cleaners' Agents 1997 **SWING TIME CLEANERS** Garment Pressing And Cleaners' Agents 1998 **SWING TIME CLEANERS** Garment Pressing And Cleaners' Agents

Direction Distance **EDR ID Number** Elevation Site Database(s) **EPA ID Number** 

**B5 LUJAN PAUL EDR Hist Cleaner** 1009189896 **ENE** 

7719 S CENTRAL AVE N/A

LOS ANGELES, CA < 1/8 0.124 mi.

655 ft. Site 2 of 3 in cluster B

Relative:

**EDR Hist Cleaner** 

Higher

Year: Name: Type:

Actual: 1937 **LUJAN PAUL CLOTHES PRESSERS AND CLEANERS** 142 ft.

C6 **PALMA RECYCLING CENTER** SWRCY S118156811 **7907 S CENTRAL AVE ESE** N/A

1/8-1/4 LOS ANGELES, CA 90001

0.127 mi.

673 ft. Site 1 of 2 in cluster C

SWRCY: Relative:

Reg Id: 226177 Higher Cert Id: RC226177.001 Actual: Mailing Address: 1025 E Mission Blvd

140 ft. Mailing City: Pomona Mailing State: CA

Mailing Zip Code: 91766 Website: Not reported

palmarecyclingc@hotmail.com Email: Phone Number: (310) 469-8491

Grand Father: Ν

Rural: Ν

08/22/2015 Operation Begin Date:

Aluminium: Υ Glass: Υ Plastic: Υ Υ Bimetal: N/A Agency:

Monday Hours Of Operation: 8:00 am - 5:00 pm Tuesday Hours Of Operation: 8:00 am - 5:00 pm Wednesday Hours Of Operation: 8:00 am - 5:00 pm Thursday Hours Of Operation: 8:00 am - 5:00 pm Friday Hours Of Operation: 8:00 am - 5:00 pm Saturday Hours Of Operation: 8:00 am - 5:00 pm

Sunday Hours Of Operation: CLOSED Organization ID:

Organization Name: Palma #2 Recycling Center

SWRCY S119777686 **C7 PALMA #2 RECYCLING CENTER** 

**ESE 7907 S CENTRAL AVE** LOS ANGELES, CA 90001

1/8-1/4 0.127 mi.

673 ft. Site 2 of 2 in cluster C

SWRCY: Relative:

Reg Id: 226177 Higher Cert Id: RC226177.002 Actual: Mailing Address: 1025 E Mission Blvd 140 ft.

Mailing City: Pomona Mailing State: CA Mailing Zip Code: 91766

N/A

Direction Distance

**EDR ID Number** Elevation Site Database(s) **EPA ID Number** 

### PALMA #2 RECYCLING CENTER (Continued)

Website:

Not reported

palmarecyclingc@hotmail.com Email:

(310) 469-8491 Phone Number:

Grand Father: Rural:

Operation Begin Date: 02/01/2017

Aluminium: Glass: Υ Plastic: Υ Bimetal: Υ N/A Agency:

Monday Hours Of Operation: 8:00 am - 5:00 pm Tuesday Hours Of Operation: 8:00 am - 5:00 pm Wednesday Hours Of Operation: 8:00 am - 5:00 pm Thursday Hours Of Operation: 8:00 am - 5:00 pm Friday Hours Of Operation: 8:00 am - 5:00 pm Saturday Hours Of Operation: 8:00 am - 5:00 pm

Sunday Hours Of Operation: **CLOSED** Organization ID: 226177

Palma #2 Recycling Center Organization Name:

**B8 WILLIE & HAWKS AUTO** RCRA-SQG 1000284656 **East** 7768 CENTRAL AVE **FINDS** CAD981985385

1/8-1/4 0.137 mi.

722 ft. Site 3 of 3 in cluster B

RCRA-SQG: Relative:

Date form received by agency: 03/27/1987 Higher

LOS ANGELES, CA 90001

WILLIE & HAWKS AUTO Facility name: Actual: Facility address: 7768 CENTRAL AVE 142 ft. LOS ANGELES, CA 90001

> EPA ID: CAD981985385

Mailing address: **CENTRAL AVE** 

LOS ANGELES, CA 90001 Contact: **ENVIRONMENTAL MANAGER** 

Contact address: 7768 CENTRAL AVE

LOS ANGELES, CA 90001

Contact country: US

Contact telephone: (213) 587-9648 Contact email: Not reported

EPA Region:

Classification: Small Small Quantity Generator

Handler: generates more than 100 and less than 1000 kg of hazardous Description:

waste during any calendar month and accumulates less than 6000 kg of hazardous waste at any time; or generates 100 kg or less of hazardous waste during any calendar month, and accumulates more than 1000 kg of

hazardous waste at any time

Owner/Operator Summary:

WILFRED SEMMOTT Owner/operator name: Owner/operator address: NOT REQUIRED

NOT REQUIRED, ME 99999

Owner/operator country: Not reported Owner/operator telephone: (415) 555-1212

Legal status: Private Owner/Operator Type: Owner

S119777686

**ECHO** 

Map ID MAP FINDINGS

Direction Distance Elevation

on Site Database(s) EPA ID Number

### WILLIE & HAWKS AUTO (Continued)

1000284656

**EDR ID Number** 

Owner/Op start date: Not reported Owner/Op end date: Not reported

Owner/operator name: NOT REQUIRED Owner/operator address: NOT REQUIRED

NOT REQUIRED, ME 99999

Owner/operator country:

Owner/operator telephone:

Legal status:

Owner/Operator Type:

Owner/Op start date:

Owner/Op end date:

Not reported

Not reported

Not reported

Handler Activities Summary:

U.S. importer of hazardous waste: No Mixed waste (haz. and radioactive): No Recycler of hazardous waste: No Transporter of hazardous waste: No Treater, storer or disposer of HW: No Underground injection activity: No On-site burner exemption: Nο Furnace exemption: No Used oil fuel burner: No Used oil processor: No User oil refiner: No Used oil fuel marketer to burner: No Used oil Specification marketer: No Used oil transfer facility: No Used oil transporter: No

Violation Status: No violations found

FINDS:

Registry ID: 110002765268

Environmental Interest/Information System

RCRAInfo is a national information system that supports the Resource Conservation and Recovery Act (RCRA) program through the tracking of events and activities related to facilities that generate, transport, and treat, store, or dispose of hazardous waste. RCRAInfo allows RCRA program staff to track the notification, permit, compliance, and corrective action activities required under RCRA.

<u>Click this hyperlink</u> while viewing on your computer to access additional FINDS: detail in the EDR Site Report.

ECHO:

Envid: 1000284656 Registry ID: 110002765268

DFR URL: http://echo.epa.gov/detailed-facility-report?fid=110002765268

Map ID MAP FINDINGS

Direction Distance

Distance EDR ID Number
Elevation Site EPA ID Number

9 MORENO AUTO PARTS RCRA-SQG 1004675854 NE 7523 S CENTRAL AVE FINDS CAR000077834

1/8-1/4 0.236 mi. 1244 ft.

Actual:

146 ft.

Relative: RCRA-SQG:

Higher Date form received by agency: 07/13/2000

LOS ANGELES, CA 90001

Facility name: MORENO AUTO PARTS
Facility address: 7523 S CENTRAL AVE
LOS ANGELES, CA 90001

EPA ID: CAR000077834

Contact: JORGE MORENO

Contact address: 7523 S CENTRAL AVE

7523 S CENTRAL AVE LOS ANGELES, CA 90001

Contact country: US

Contact telephone: (213) 588-0033 Contact email: Not reported

EPA Region: 09

Classification: Small Small Quantity Generator

Description: Handler: generates more than 100 and less than 1000 kg of hazardous

waste during any calendar month and accumulates less than 6000 kg of hazardous waste at any time; or generates 100 kg or less of hazardous waste during any calendar month, and accumulates more than 1000 kg of

**ECHO** 

hazardous waste at any time

Owner/Operator Summary:

Owner/operator name: MORENO AUTO PARTS
Owner/operator address: 7523 S CENTRAL AVE
LOS ANGELES, CA 90001

Owner/operator country: Not reported Owner/operator telephone: (213) 588-0033

Legal status: Private
Owner/Operator Type: Owner
Owner/Op start date: Not reported
Owner/Op end date: Not reported

Handler Activities Summary:

U.S. importer of hazardous waste: No Mixed waste (haz. and radioactive): No Recycler of hazardous waste: No Transporter of hazardous waste: Nο Treater, storer or disposer of HW: No Underground injection activity: No On-site burner exemption: No Furnace exemption: No Used oil fuel burner: No Used oil processor: No User oil refiner: No Used oil fuel marketer to burner: No Used oil Specification marketer: No Used oil transfer facility: No Used oil transporter: No

. Waste code: D002

. Waste name: CORROSIVE WASTE

Violation Status: No violations found

Direction Distance

**EDR ID Number** Elevation Site Database(s) **EPA ID Number** 

#### **MORENO AUTO PARTS (Continued)**

1004675854

S101586896

N/A

**SWEEPS UST** 

**CA FID UST** 

FINDS:

Registry ID: 110002940293

Environmental Interest/Information System

RCRAInfo is a national information system that supports the Resource Conservation and Recovery Act (RCRA) program through the tracking of events and activities related to facilities that generate, transport, and treat, store, or dispose of hazardous waste. RCRAInfo allows RCRA program staff to track the notification, permit, compliance, and corrective action activities required under RCRA.

STATE MASTER

Click this hyperlink while viewing on your computer to access additional FINDS: detail in the EDR Site Report.

ECHO:

Envid: 1004675854 Registry ID: 110002940293

DFR URL: http://echo.epa.gov/detailed-facility-report?fid=110002940293

SHIN'S WELDING & IRON WORK'S **WSW** 1/8-1/4

**7914 AVALON BLVD** LOS ANGELES, CA 90001

0.247 mi.

1304 ft.

10

SWEEPS UST: Relative:

Status: Not reported Lower

Comp Number: 7118 Actual: Number: Not reported

139 ft. Board Of Equalization: Not reported Not reported Referral Date: Action Date: Not reported Not reported Created Date: Not reported Owner Tank Id: SWRCB Tank Id: Not reported Tank Status: Not reported Capacity: Not reported

Active Date: Not reported Tank Use: Not reported STG: Not reported Content: Not reported

Number Of Tanks: 0

CA FID UST:

Facility ID: 19054582 Regulated By: UTNKI Regulated ID: Not reported Cortese Code: Not reported SIC Code: Not reported Facility Phone: 2130000000 Mail To: Not reported

7914 AVALON BLVD Mailing Address:

Direction Distance

**EDR ID Number** Elevation Site Database(s) **EPA ID Number** 

SHIN'S WELDING & IRON WORK'S (Continued)

Mailing Address 2: Not reported

LOS ANGELES 900010000 Mailing City, St, Zip:

Contact: Not reported Contact Phone: Not reported **DUNs Number:** Not reported NPDES Number: Not reported EPA ID: Not reported Not reported Comments: Inactive Status:

**EVELING RECYCLING** 11 SE **8228 S CENTRAL AVE** 1/4-1/2 LOS ANGELES, CA 90002

0.283 mi. 1493 ft.

Actual:

137 ft.

SWRCY: Relative: Lower

Reg Id: 231024 RC231024.001 Cert Id: Mailing Address: 1225 E 87th Place

Mailing City: Los Angeles Mailing State: CA Mailing Zip Code: 90002 Website: Not reported

evelingbaca9@gmail.com Email:

Phone Number: (323) 494-1502

Grand Father: Ν Rural: Ν

Operation Begin Date: 05/17/2016

Aluminium: Υ Glass: Υ Υ Plastic: Bimetal: Υ Agency: N/A

Monday Hours Of Operation: 8:00 am - 5:00 pm Tuesday Hours Of Operation: 8:00 am - 5:00 pm Wednesday Hours Of Operation: 8:00 am - 5:00 pm Thursday Hours Of Operation: 8:00 am - 5:00 pm Friday Hours Of Operation: 8:00 am - 5:00 pm Saturday Hours Of Operation: 8:00 am - 5:00 pm Sunday Hours Of Operation: 8:00 am - 3:00 pm

Organization ID: 231024

Organization Name: **Eveling Recycling** 

**MORRIS GARAGE** LUST S109117678 12 N/A

SW 8301 S AVALON BLVD 1/4-1/2 LOS ANGELES, CA 90003

0.381 mi. 2012 ft.

136 ft.

LUST: Relative: Region: Lower

STATE Global Id: T0603755661 Actual: Latitude: 33.9636295910004 Longitude: -118.265438579376

Case Type: LUST Cleanup Site S101586896

S111711571

N/A

SWRCY

Map ID MAP FINDINGS

Direction Distance

Elevation Site Database(s) EPA ID Number

#### **MORRIS GARAGE (Continued)**

S109117678

**EDR ID Number** 

Status: Open - Eligible for Closure

Status Date: 11/19/2014
Lead Agency: SWRCB
Case Worker: MC

Local Agency: LOS ANGELES, CITY OF

RB Case Number:
LOC Case Number:
Not reported
File Location:
Potential Media Affect:
Potential Contaminants of Concern:
Gasoline

Site History: There is a State Water Board closure Order for this case issued

11/19/2014. The State Water Board needs confirmation that the corrective action wells and wastes have been removed from the site in order to close the case. Once confirmation has been received State Water Board can issue a Uniform Closure Letter and close the case.

Attempts to reach the RP have failed. gwl 4/14/2016.

Click here to access the California GeoTracker records for this facility:

Contact:

Global Id: T0603755661

Contact Type: Local Agency Caseworker

Contact Name: ELOY LUNA

Organization Name: LOS ANGELES, CITY OF

Address: 200 North Main Street, Suite 1780

City: LOS ANGELES
Email: eloy.luna@lacity.org
Phone Number: Not reported

Global Id: T0603755661

Contact Type: Regional Board Caseworker
Contact Name: MATTHEW COHEN

Organization Name: SWRCB
Address: 1001 I Street
City: SACRAMENTO

Email: mcohen@waterboards.ca.gov

Phone Number: 9163415751

Global Id: T0603755661

Contact Type: Regional Board Caseworker

Contact Name: YUE RONG

Organization Name: LOS ANGELES RWQCB (REGION 4)

Address: 320 W. 4TH ST., SUITE 200

City: Los Angeles

Email: yrong@waterboards.ca.gov

Phone Number: Not reported

Status History:

Global Id: T0603755661

Status: Open - Case Begin Date

Status Date: 06/07/2000

Global Id: T0603755661

Status: Open - Eligible for Closure

Status Date: 01/03/2014

Global Id: T0603755661

Map ID MAP FINDINGS

Direction Distance

Elevation Site Database(s) EPA ID Number

MORRIS GARAGE (Continued)

Status: Open - Eligible for Closure

Status Date: 11/19/2014

Global Id: T0603755661

Status: Open - Site Assessment

Status Date: 08/24/2000

Regulatory Activities:

 Global Id:
 T0603755661

 Action Type:
 Other

 Date:
 06/27/2000

 Action:
 Leak Reported

 Global Id:
 T0603755661

 Action Type:
 RESPONSE

 Date:
 06/27/2000

Action: Tank Removal Report / UST Sampling Report

 Global Id:
 T0603755661

 Action Type:
 ENFORCEMENT

 Date:
 11/19/2014

Action: State Water Board Closure Order

Global Id: T0603755661
Action Type: ENFORCEMENT
Date: 06/24/2014

Action: Notification - Public Notice of Case Closure

 Global Id:
 T0603755661

 Action Type:
 Other

 Date:
 06/07/2000

 Action:
 Leak Discovery

13 FOMER GASOLINE STATION LUST \$109117615 NW 7402 S AVALON BLVD N/A

1/4-1/2 0.385 mi. 2032 ft.

Relative: LUST: Higher Region: STATE

LOS ANGELES, CA 90003

Case Type: LUST Cleanup Site
Status: Open - Site Assessment
Status Date: 06/21/2000

Status Date: 06/21/2000

Lead Agency: LOS ANGELES RWQCB (REGION 4)

Case Worker: JC

Local Agency: LOS ANGELES, CITY OF

RB Case Number: 900030307
LOC Case Number: TTXS0001758
File Location: Not reported
Potential Media Affect: Soil
Potential Contaminants of Concern: Diesel
Site History: Not reported

**EDR ID Number** 

S109117678

Map ID MAP FINDINGS
Direction

Distance

Elevation Site Database(s) EPA ID Number

### FOMER GASOLINE STATION (Continued)

S109117615

**EDR ID Number** 

Click here to access the California GeoTracker records for this facility:

Contact:

Global Id: T0603726504

Contact Type: Local Agency Caseworker

Contact Name: ELOY LUNA

Organization Name: LOS ANGELES, CITY OF

Address: 200 North Main Street, Suite 1780

City: LOS ANGELES
Email: eloy.luna@lacity.org
Phone Number: Not reported

Global Id: T0603726504

Contact Type: Regional Board Caseworker

Contact Name: JOSHUA CWIKLA

Organization Name: LOS ANGELES RWQCB (REGION 4)

Address: 320 W. 4th Street, Suite 200

City: LOS ANGELES

Email: joshua.cwikla@waterboards.ca.gov

Phone Number: 2135766713

Status History:

Global Id: T0603726504

Status: Open - Case Begin Date

Status Date: 01/10/2000

Global Id: T0603726504

Status: Open - Site Assessment

Status Date: 06/21/2000

Regulatory Activities:

Global Id: T0603726504
Action Type: ENFORCEMENT
Date: 06/21/2000

Action: Notice of Violation - #162202

Global Id: T0603726504
Action Type: ENFORCEMENT
Date: 10/11/2016

Action: Health and Safety Code Section 25296.10(c)

 Global Id:
 T0603726504

 Action Type:
 ENFORCEMENT

 Date:
 01/19/2016

Action: Health and Safety Code Section 25296.10(c)

 Global Id:
 T0603726504

 Action Type:
 ENFORCEMENT

 Date:
 04/28/2015

 Action:
 Staff Letter

 Global Id:
 T0603726504

 Action Type:
 RESPONSE

 Date:
 02/13/2017

Action: Site Assessment Report

Map ID MAP FINDINGS

Direction Distance

Elevation Site Database(s) EPA ID Number

### FOMER GASOLINE STATION (Continued)

S109117615

**EDR ID Number** 

 Global Id:
 T0603726504

 Action Type:
 RESPONSE

 Date:
 01/11/2017

Action: Soil and Water Investigation Report

 Global Id:
 T0603726504

 Action Type:
 ENFORCEMENT

 Date:
 03/18/2015

Action: Referral to Regional Board

 Global Id:
 T0603726504

 Action Type:
 ENFORCEMENT

 Date:
 06/24/2016

Action: Health and Safety Code Section 25296.10(c)

 Global Id:
 T0603726504

 Action Type:
 ENFORCEMENT

 Date:
 11/02/2015

Action: Health and Safety Code Section 25296.10(c)

 Global Id:
 T0603726504

 Action Type:
 Other

 Date:
 01/18/2000

 Action:
 Leak Reported

 Global Id:
 T0603726504

 Action Type:
 RESPONSE

 Date:
 01/18/2000

Action: Tank Removal Report / UST Sampling Report

 Global Id:
 T0603726504

 Action Type:
 RESPONSE

 Date:
 01/18/2000

Action: Tank Removal Report / UST Sampling Report

 Global Id:
 T0603726504

 Action Type:
 RESPONSE

 Date:
 01/18/2000

 Action:
 Request for Closure

 Global Id:
 T0603726504

 Action Type:
 RESPONSE

 Date:
 08/01/2015

Action: Soil and Water Investigation Workplan - Regulator Responded

 Global Id:
 T0603726504

 Action Type:
 RESPONSE

 Date:
 12/31/2015

Action: Soil and Water Investigation Workplan - Regulator Responded

 Global Id:
 T0603726504

 Action Type:
 RESPONSE

 Date:
 06/08/2016

Action: Site Assessment Report - Regulator Responded

Global Id: T0603726504 Action Type: RESPONSE

Direction Distance

**EDR ID Number** Elevation Site Database(s) **EPA ID Number** 

### **FOMER GASOLINE STATION (Continued)**

S109117615

Date: 08/24/2016

Soil and Water Investigation Workplan - Regulator Responded Action:

Global Id: T0603726504 Action Type: **ENFORCEMENT** Date: 05/29/2015 Staff Letter Action:

Global Id: T0603726504 Action Type: Other 01/10/2000 Date: Leak Discovery Action:

STATE

14 MIRACLE MISSION BAPTIST CHURCH LUST S113482345

**8416 S CENTRAL AVE** N/A

SSE 1/4-1/2 LOS ANGELES, CA 90001

0.394 mi. 2080 ft.

LUST: Relative: Region: Lower

T10000004798 Global Id: Actual: Latitude: 33.962218 134 ft. Longitude: -118.25607

> Case Type: **LUST Cleanup Site** Status: Completed - Case Closed

Status Date: 01/13/2015 SWRCB Lead Agency: Case Worker: MC

Local Agency: LOS ANGELES COUNTY

RB Case Number: Not reported LOC Case Number: Not reported Local Agency File Location: Potential Media Affect: Not reported

Potential Contaminants of Concern: Lead, Benzene, Diesel, Ethylbenzene, Gasoline, MTBE / TBA / Other Fuel

Oxygenates, Naphthalene, Toluene, Total Petroleum Hydrocarbons (TPH),

**Xylene** 

Site History: Not reported

Click here to access the California GeoTracker records for this facility:

Contact:

T10000004798 Global Id:

Contact Type: Local Agency Caseworker Contact Name: KATTYA BATRES RINZE LOS ANGELES COUNTY Organization Name: 900 SOUTH FREMONT AVE Address:

ALHAMBRA City:

Email: gbatres@dpw.lacounty.gov

Phone Number: Not reported

Global Id: T10000004798

Contact Type: Regional Board Caseworker

Contact Name: MATTHEW COHEN

Organization Name: **SWRCB** Address: 1001 I Street **SACRAMENTO** City:

Distance

Elevation Site Database(s) EPA ID Number

MIRACLE MISSION BAPTIST CHURCH (Continued)

Email: mcohen@waterboards.ca.gov

Phone Number: 9163415751

Status History:

Global Id: T10000004798

Status: Completed - Case Closed

Status Date: 01/13/2015

Global Id: T10000004798

Status: Open - Case Begin Date

Status Date: 12/06/2012

Global Id: T10000004798

Status: Open - Eligible for Closure

Status Date: 12/19/2013

Global Id: T10000004798

Status: Open - Eligible for Closure

Status Date: 08/05/2014

Global Id: T10000004798

Status: Open - Site Assessment

Status Date: 06/04/2013

Regulatory Activities:

 Global Id:
 T10000004798

 Action Type:
 Other

 Date:
 12/06/2012

 Action:
 Leak Discovery

 Global Id:
 T1000004798

 Action Type:
 ENFORCEMENT

 Date:
 06/26/2013

Action: Referral to Regional Board

 Global Id:
 T10000004798

 Action Type:
 ENFORCEMENT

 Date:
 08/05/2014

Action: State Water Board Closure Order

 Global Id:
 T10000004798

 Action Type:
 ENFORCEMENT

 Date:
 01/13/2015

Action: Closure/No Further Action Letter

 Global Id:
 T10000004798

 Action Type:
 Other

 Date:
 12/06/2012

 Action:
 Leak Stopped

 Global Id:
 T10000004798

 Action Type:
 Other

 Date:
 12/28/2012

 Action:
 Leak Reported

Global Id: T10000004798

**EDR ID Number** 

S113482345

Elevation Site Database(s) EPA ID Number

MIRACLE MISSION BAPTIST CHURCH (Continued)

Action Type: ENFORCEMENT

Date: 05/05/2014

Action: Notification - Public Notice of Case Closure

D15 CALDERON RECYCLING SWRCY S113894377

NNW 738 E FLORENCE 1/4-1/2 LOS ANGELES, CA 90001

0.424 mi.

2239 ft. Site 1 of 2 in cluster D

Relative: SWRCY:

 Higher
 Reg ld:
 193826

 Cert ld:
 RC193826.001

 Actual:
 Mailing Address:
 877 E 41st St

 148 ft.
 Mailing City:
 Los Angeles

Mailing State: CA
Mailing Zip Code: 90011
Website: Not reported

Email: bohemer19@hotmail.com

Phone Number: (323) 592-2933

Grand Father: N Rural: N

Operation Begin Date: 09/30/2013

 Aluminium:
 Y

 Glass:
 Y

 Plastic:
 Y

 Bimetal:
 Y

 Agency:
 N/A

Monday Hours Of Operation:

Tuesday Hours Of Operation:

Wednesday Hours Of Operation:

Thursday Hours Of Operation:

Friday Hours Of Operation:

Saturday Hours Of Operation:

Standay Hours Of Operation:

Sunday Hours Of Operation: CLOSED Organization ID: 179851

Organization Name: Calderon Recycling

\_\_\_\_

16 GOODYEAR TRACT US BROWNFIELDS 1014949009
North 900 FLORENCE AVE E FLORENCE-GRAHAM N/A

1/4-1/2 LOS ANGELES, CA 90001

0.428 mi. 2258 ft.

Relative: US BROWNFIELDS:

Higher Recipient name: R9 Brownfields TBA (previously Superfund TBA)

Grant type: TBA

Actual: Property name: GOODYEAR TRACT

151 ft. Property #: Not reported

Property #: Not reported
Parcel size: 208
Property Description: Not reported
Latitude: 33.974493

Longitude: -118.25840700000003

HCM label: Address Matching-House Number

Map scale: Not reported

**EDR ID Number** 

S113482345

N/A

Map ID MAP FINDINGS
Direction

Distance EDR ID Number
Elevation Site EDR ID Number
Database(s) EPA ID Number

**GOODYEAR TRACT (Continued)** 

1014949009

Point of reference: Entrance Point of a Facility or Station
Datum: North American Datum of 1983

ACRES property ID: 11263
Start date: Not reported
Completed date: Not reported
Acres cleaned up: Not reported
Cleanup funding: Not reported
Cleanup funding source: Not reported

Assessment funding: 15636

Assessment funding source: US EPA - TBA Funding

Redevelopment funding:
Redev. funding source:
Redev. funding entity name:
Redevelopment start date:
Assessment funding entity:
Cleanup funding entity:
Grant type:

Not reported
Not reported
EPA
Not reported
Hazardous

Accomplishment type: Phase II Environmental Assessment

Accomplishment count: 1
Cooperative agreement #: n/a

Ownership entity:

Current owner:

Did owner change:

Cleanup required:

Video available:

Not reported

Unknown

Not reported

Not reported

Not reported

Not reported

Institutional controls required: \(\text{\clip}\)

IC Category proprietary controls: Not reported IC cat. info. devices: Not reported Not reported IC cat. gov. controls: IC cat. enforcement permit tools: Not reported IC in place date: Not reported IC in place: Not reported State/tribal program date: Not reported Not reported State/tribal program ID: State/tribal NFA date: Not reported Air contaminated: Not reported Air cleaned: Not reported Asbestos found: Not reported Asbestos cleaned: Not reported Controled substance found: Not reported Not reported Controled substance cleaned: Drinking water affected: Not reported Not reported Drinking water cleaned: Not reported Groundwater affected: Groundwater cleaned: Not reported Lead contaminant found: Not reported Lead cleaned up: Not reported No media affected: Not reported Not reported Unknown media affected: Other cleaned up: Not reported Other metals found: Not reported Not reported Other metals cleaned: Other contaminants found: Not reported Other contams found description: Not reported PAHs found: Not reported

Not reported

PAHs cleaned up:

Map ID MAP FINDINGS
Direction

Distance Elevation Site

Database(s)

**GOODYEAR TRACT (Continued)** 

1014949009

**EDR ID Number** 

**EPA ID Number** 

PCBs found: Not reported PCBs cleaned up: Not reported Petro products found: Not reported Petro products cleaned: Not reported Sediments found: Not reported Sediments cleaned: Not reported Soil affected: Not reported Not reported Soil cleaned up: Surface water cleaned: Not reported VOCs found: Not reported Not reported VOCs cleaned: Cleanup other description: Not reported Not reported Num. of cleanup and re-dev. jobs: Past use greenspace acreage: Not reported Past use residential acreage: Not reported Past use commercial acreage: Not reported Not reported Past use industrial acreage: Future use greenspace acreage: Not reported Future use residential acreage: Not reported Future use commercial acreage: Not reported Not reported Future use industrial acreage: Greenspace acreage and type: Not reported Superfund Fed. landowner flag: Not reported Arsenic cleaned up: Not reported Cadmium cleaned up: Not reported Not reported Chromium cleaned up: Copper cleaned up: Not reported Iron cleaned up: Not reported mercury cleaned up: Not reported nickel cleaned up: Not reported Not reported No clean up: Pesticides cleaned up: Not reported Not reported Selenium cleaned up: SVOCs cleaned up: Not reported Not reported Unknown clean up: Arsenic contaminant found: Not reported Cadmium contaminant found: Not reported Chromium contaminant found: Not reported Copper contaminant found: Not reported Not reported Iron contaminant found: Not reported Mercury contaminant found: Nickel contaminant found: Not reported No contaminant found: Not reported Not reported Pesticides contaminant found: Not reported Selenium contaminant found: SVOCs contaminant found: Not reported Not reported Unknown contaminant found: Future Use: Multistory Not reported Media affected Bluiding Material: Not reported Media affected indoor air: Not reported Building material media cleaned up: Not reported Indoor air media cleaned up: Not reported Unknown media cleaned up: Not reported Not reported Past Use: Multistory Highlights: Not reported IC Data Address: Not reported Redev Completition Date: Not reported

Direction Distance

**EDR ID Number** Elevation Site Database(s) **EPA ID Number** 

**GOODYEAR TRACT (Continued)** 

1014949009

S110494377

N/A

# Below Poverty: 4208 % Below Poverty: 3.1% 8561 # Low Income: % Low Income: 1.5% Meidan Income: 6715 # Unemployed: 665 % Unemployed: 19.6% # Vacant Housing: 325 % Vacant Housing: 40.2%

17 THE BUMPER SHOP, INC. **ENVIROSTOR** 

North 1/4-1/2 0.444 mi. 2342 ft.

**803 E. FLORENCE STREET** LOS ANGELES, CA 90001

Relative: Higher

**ENVIROSTOR:** 

Facility ID: 71002141

Refer: Other Agency Status: Actual: Not reported Status Date: 150 ft. Not reported Site Code: Site Type: Tiered Permit Site Type Detailed: **Tiered Permit** Not reported Acres:

NO NPL:

Regulatory Agencies: NONE SPECIFIED Lead Agency: NONE SPECIFIED Program Manager: Not reported Supervisor: Not reported

Division Branch: Cleanup Chatsworth

Assembly: 43 Senate: 25

Special Program: Not reported NO

Restricted Use:

Site Mgmt Req: NONE SPECIFIED Funding: Not reported Latitude: 34.17094 -118.3378 Longitude:

APN: NONE SPECIFIED Past Use: NONE SPECIFIED Potential COC: NONE SPECIFIED Confirmed COC: NONE SPECIFIED NONE SPECIFIED Potential Description: Alias Name: CAD003082790

Alias Type: **EPA Identification Number** 

Alias Name: 71002141

Alias Type: **Envirostor ID Number** 

Completed Info:

Not reported Completed Area Name: Completed Sub Area Name: Not reported Not reported Completed Document Type: Completed Date: Not reported Comments: Not reported

Future Area Name: Not reported Future Sub Area Name: Not reported Future Document Type: Not reported

Direction Distance

**EDR ID Number** Elevation Site Database(s) **EPA ID Number** 

THE BUMPER SHOP, INC. (Continued)

S110494377

Future Due Date: Not reported Not reported Schedule Area Name: Not reported Schedule Sub Area Name: Schedule Document Type: Not reported Schedule Due Date: Not reported Schedule Revised Date: Not reported

D18 **GTE - GOLETA CENTRAL OFFI** HIST CORTESE \$105024616

N/A

LUST S102436797

N/A

NNW 735 FLORENCE

1/4-1/2 LOS ANGELES, CA 90001

0.454 mi.

2395 ft. Site 2 of 2 in cluster D

HIST CORTESE: Relative:

**CORTESE** Higher Region: Facility County Code: 19 Actual: Reg By: **LTNKA** 149 ft. Reg Id: 3156

**1020 FLORENCE AVE E** NNE GARDENA, CA 90003

1/4-1/2 0.455 mi.

E19

2405 ft. Site 1 of 2 in cluster E

Relative:

Actual:

150 ft.

LUST: Higher

STATE Region: Global Id: T0603704825 Latitude: 33.9747268 Longitude: -118.2564537 Case Type: LUST Cleanup Site

Completed - Case Closed Status:

12/12/1989 Status Date:

LOS ANGELES, CITY OF Lead Agency:

Case Worker: EL

LOS ANGELES, CITY OF Local Agency:

**RB Case Number:** R-09517 LOC Case Number: Not reported File Location: Not reported Potential Media Affect: Soil Potential Contaminants of Concern: Gasoline Site History: Not reported

Click here to access the California GeoTracker records for this facility:

Contact:

Global Id: T0603704825

Contact Type: Local Agency Caseworker

Contact Name: **ELOY LUNA** 

Organization Name: LOS ANGELES, CITY OF Address: 200 North Main Street, Suite 1780

LOS ANGELES City:

eloy.luna@lacity.org Email: Phone Number: Not reported

T0603704825 Global Id:

Contact Type: Regional Board Caseworker

Direction Distance

**EDR ID Number** Elevation Site Database(s) **EPA ID Number** 

SHELL (Continued) S102436797

Contact Name: YUE RONG

LOS ANGELES RWQCB (REGION 4) Organization Name:

Address: 320 W. 4TH ST., SUITE 200

City: Los Angeles

Email: yrong@waterboards.ca.gov

Phone Number: Not reported

Status History:

Global Id: T0603704825

Status: Completed - Case Closed

Status Date: 12/12/1989

Global Id: T0603704825

Status: Open - Case Begin Date

Status Date: 01/18/1989

Global Id: T0603704825

Status: Open - Site Assessment

08/10/1989 Status Date:

Regulatory Activities:

Global Id: T0603704825 Action Type: Other 01/18/1989 Date: Action: Leak Discovery

Global Id: T0603704825 Action Type: **ENFORCEMENT** Date: 12/12/1989 Action: File review

Global Id: T0603704825 Action Type: Other 06/14/1989 Date: Leak Reported Action:

LUST REG 4:

Region: Regional Board: 04

County: Los Angeles Facility Id: R-09517

Leak being confirmed Status:

Gasoline Substance: Substance Quantity: Not reported Local Case No: Not reported

Case Type: Soil

Abatement Method Used at the Site: Not reported

Global ID: T0603704825 W Global ID: Not reported Staff: UNK Local Agency: 19000 Cross Street: **CENTRAL Enforcement Type:** Not reported Date Leak Discovered: 1/18/1989

Date Leak First Reported: 6/14/1989

Direction Distance

Elevation Site Database(s) **EPA ID Number** 

SHELL (Continued) S102436797

Date Leak Record Entered: 8/10/1989 Date Confirmation Began: 8/10/1989 Date Leak Stopped: Not reported

Date Case Last Changed on Database: 8/10/1989 Date the Case was Closed: Not reported

Subsurface Monitoring How Leak Discovered:

How Leak Stopped: Not reported Cause of Leak: UNK Leak Source: UNK Operator: Not reported Water System: Not reported Well Name: Not reported

Approx. Dist To Production Well (ft): 3571.3787072387047963707379027

Source of Cleanup Funding: UNK Preliminary Site Assessment Workplan Submitted: Not reported Preliminary Site Assessment Began: Not reported Pollution Characterization Began: Not reported Remediation Plan Submitted: Not reported Remedial Action Underway: Not reported Post Remedial Action Monitoring Began: Not reported **Enforcement Action Date:** Not reported Not reported Historical Max MTBE Date: Hist Max MTBE Conc in Groundwater: Not reported Hist Max MTBE Conc in Soil: Not reported Significant Interim Remedial Action Taken: Not reported

**GW Qualifier:** Not reported Soil Qualifier: Not reported Organization: Not reported Owner Contact: Not reported UNKNOWN Responsible Party: RP Address: Not reported Program: LUST

Lat/Long: 33.9747268 / -1 Local Agency Staff: Not reported Not reported Beneficial Use: Not reported Priority: Cleanup Fund Id: Not reported Suspended: Not reported Assigned Name: Not reported Summary: Not reported

**SPEEDY LUBE FORMER MOBIL #11-GM4** 

STATE

NW 7200 AVALON BLVD 1/4-1/2 LOS ANGELES, CA 90003

0.478 mi. 2525 ft.

20

LUST: Relative: Region: Higher

Global Id: T0603700424 Actual: Latitude: 33.9746966 146 ft. Longitude: -118.2650739 Case Type:

**LUST Cleanup Site** Status: Open - Site Assessment Status Date: 07/13/2015

LOS ANGELES RWQCB (REGION 4) Lead Agency:

Case Worker:

Local Agency: LOS ANGELES, CITY OF LUST S102433571

N/A

**EDR ID Number** 

Direction Distance

Elevation Site Database(s) EPA ID Number

## SPEEDY LUBE FORMER MOBIL #11-GM4 (Continued)

S102433571

**EDR ID Number** 

RB Case Number: 900030161
LOC Case Number: TT
File Location: Not reported
Potential Media Affect: Soil
Potential Contaminants of Concern: Gasoline
Site History: Not reported

Click here to access the California GeoTracker records for this facility:

Contact:

Global Id: T0603700424

Contact Type: Local Agency Caseworker

Contact Name: ELOY LUNA

Organization Name: LOS ANGELES, CITY OF

Address: 200 North Main Street, Suite 1780

City: LOS ANGELES
Email: eloy.luna@lacity.org
Phone Number: Not reported

Global Id: T0603700424

Contact Type: Regional Board Caseworker

Contact Name: JOSHUA CWIKLA

Organization Name: LOS ANGELES RWQCB (REGION 4)

Address: 320 W. 4th Street, Suite 200

City: LOS ANGELES

Email: joshua.cwikla@waterboards.ca.gov

Phone Number: 2135766713

Status History:

Global Id: T0603700424

Status: Open - Case Begin Date

Status Date: 07/18/1986

 Global Id:
 T0603700424

 Status:
 Open - Inactive

 Status Date:
 05/06/2008

Global Id: T0603700424

Status: Open - Site Assessment

Status Date: 07/22/1986

Global Id: T0603700424

Status: Open - Site Assessment

Status Date: 07/29/2014

Global Id: T0603700424

Status: Open - Site Assessment

Status Date: 07/13/2015

Regulatory Activities:

 Global Id:
 T0603700424

 Action Type:
 ENFORCEMENT

 Date:
 07/13/2015

 Action:
 Staff Letter

Global Id: T0603700424
Action Type: RESPONSE

Direction Distance

Elevation Site Database(s) EPA ID Number

#### SPEEDY LUBE FORMER MOBIL #11-GM4 (Continued)

S102433571

**EDR ID Number** 

Date: 05/15/2017

Action: Soil and Water Investigation Report

 Global Id:
 T0603700424

 Action Type:
 ENFORCEMENT

 Date:
 10/13/2016

 Action:
 Staff Letter

 Global Id:
 T0603700424

 Action Type:
 ENFORCEMENT

 Date:
 04/08/2015

 Action:
 Staff Letter

 Global Id:
 T0603700424

 Action Type:
 ENFORCEMENT

 Date:
 12/14/2015

 Action:
 Staff Letter

 Global Id:
 T0603700424

 Action Type:
 RESPONSE

 Date:
 03/11/2016

Action: Soil and Water Investigation Report

 Global Id:
 T0603700424

 Action Type:
 ENFORCEMENT

 Date:
 04/26/2016

 Action:
 Staff Letter

 Global Id:
 T0603700424

 Action Type:
 ENFORCEMENT

 Date:
 02/15/2017

 Action:
 Staff Letter

 Global Id:
 T0603700424

 Action Type:
 ENFORCEMENT

 Date:
 06/17/2015

 Action:
 Staff Letter

 Global Id:
 T0603700424

 Action Type:
 ENFORCEMENT

 Date:
 03/18/2015

Action: Referral to Regional Board

 Global Id:
 T0603700424

 Action Type:
 Other

 Date:
 07/22/1986

 Action:
 Leak Reported

 Global Id:
 T0603700424

 Action Type:
 RESPONSE

 Date:
 11/20/2016

Action: Soil and Water Investigation Report

 Global Id:
 T0603700424

 Action Type:
 Other

 Date:
 07/18/1986

 Action:
 Leak Discovery

Direction Distance

**EDR ID Number** Elevation Site Database(s) **EPA ID Number** 

#### SPEEDY LUBE FORMER MOBIL #11-GM4 (Continued)

S102433571

Global Id: T0603700424 RESPONSE Action Type: 11/03/2016 Date:

Action: Site Assessment Report

Global Id: T0603700424 Action Type: **RESPONSE** Date: 10/10/2016

Action: Other Report / Document

T0603700424 Global Id: Action Type: **ENFORCEMENT** Date: 11/30/2016 Action: Staff Letter

T0603700424 Global Id: **ENFORCEMENT** Action Type: Date: 07/12/2016 Action: Staff Letter

Global Id: T0603700424 Action Type: **ENFORCEMENT** 09/18/2015 Date: Action: Staff Letter

T0603700424 Global Id: Action Type: **RESPONSE** Date: 01/31/2012 Action: Correspondence

Global Id: T0603700424 Action Type: **RESPONSE** Date: 08/26/1993

Action: Other Report / Document

Global Id: T0603700424 **RESPONSE** Action Type: Date:

Action: Soil and Water Investigation Workplan - Regulator Responded

T0603700424 Global Id: Action Type: **RESPONSE** Date: 07/10/2015

Action: Soil and Water Investigation Workplan - Regulator Responded

Global Id: T0603700424 Action Type: **RESPONSE** Date: 03/10/2016

Action: Site Assessment Report - Regulator Responded

T0603700424 Global Id: Action Type: RESPONSE Date: 12/08/2015

Action: Other Report / Document - Regulator Responded

Global Id: T0603700424 Action Type: **RESPONSE** 

Direction Distance

**EDR ID Number** Elevation Site Database(s) **EPA ID Number** 

## SPEEDY LUBE FORMER MOBIL #11-GM4 (Continued)

S102433571

Date: 09/15/2015

Action: Correspondence - Regulator Responded

Global Id: T0603700424 Action Type: RESPONSE Date: 07/01/2016

Action: Soil and Water Investigation Workplan - Regulator Responded

Global Id: T0603700424 Action Type: **RESPONSE** 07/10/2015 Date: Action: Correspondence

Global Id: T0603700424 Action Type: RESPONSE Date: 01/30/2017

Action: Soil and Water Investigation Workplan - Regulator Responded

LUST REG 4:

Region: Regional Board: 04

County: Los Angeles 900030161 Facility Id:

Leak being confirmed Status:

Substance: Gasoline Substance Quantity: Not reported Local Case No: Not reported Case Type: Soil

Abatement Method Used at the Site: Not reported

Global ID: T0603700424 W Global ID: Not reported Staff: UNK Local Agency: 19050

Cross Street: FLORENCE AVE **Enforcement Type:** Not reported Date Leak Discovered: 7/18/1986

Date Leak First Reported: 7/22/1986

Date Leak Record Entered: 12/31/1986 Date Confirmation Began: 7/22/1986 Date Leak Stopped: Not reported

Date Case Last Changed on Database: 8/11/1987 Date the Case was Closed: Not reported

How Leak Discovered: OM

How Leak Stopped: Not reported Cause of Leak: UNK Leak Source: Piping KANG, M.K. Operator: Water System: Not reported Well Name: Not reported

Approx. Dist To Production Well (ft): 4586.6704984208695830399844401

Source of Cleanup Funding: **Piping** Preliminary Site Assessment Workplan Submitted: Not reported Not reported Preliminary Site Assessment Began: Pollution Characterization Began: Not reported Remediation Plan Submitted: Not reported Remedial Action Underway: Not reported

Direction Distance

**EDR ID Number** Elevation Site Database(s) **EPA ID Number** 

#### SPEEDY LUBE FORMER MOBIL #11-GM4 (Continued)

S102433571

Post Remedial Action Monitoring Began: Not reported **Enforcement Action Date:** Not reported Historical Max MTBE Date: Not reported Hist Max MTBE Conc in Groundwater: Not reported Hist Max MTBE Conc in Soil: Not reported Significant Interim Remedial Action Taken: Not reported

GW Qualifier: Not reported Soil Qualifier: Not reported Organization: Not reported Owner Contact: Not reported

MOBIL OIL CORPORATION Responsible Party:

RP Address: PO BOX 2122, LOS ANGELES, CA 90051

Program: LUST

Lat/Long: 33.9746966 / -1

Local Agency Staff: PEJ

Beneficial Use: Not reported Not reported Priority: Cleanup Fund Id: Not reported Suspended: Not reported Assigned Name: Not reported Not reported Summary:

WORLD OIL CO E21 RCRA-SQG 1000278342 NNE 1101 E FLORENCE LUST CAD981160369

1/4-1/2 LOS ANGELES, CA 90001 0.482 mi.

**FINDS ECHO HIST CORTESE** 

**HIST UST** 

2544 ft. Site 2 of 2 in cluster E

Relative:

RCRA-SQG: Higher

Date form received by agency: 09/01/1996

Actual: Facility name: WORLD OIL CO 150 ft. Facility address: 1101 E FLORENCE

LOS ANGELES, CA 90001

EPA ID: CAD981160369 Mailing address: 9302 S GARFIELD SOUTH GATE, CA 90280

Not reported Contact: Contact address: Not reported Not reported

Contact country:

Contact telephone: Not reported Contact email: Not reported

EPA Region:

Classification: Small Small Quantity Generator

Description: Handler: generates more than 100 and less than 1000 kg of hazardous

waste during any calendar month and accumulates less than 6000 kg of hazardous waste at any time; or generates 100 kg or less of hazardous waste during any calendar month, and accumulates more than 1000 kg of

hazardous waste at any time

Owner/Operator Summary:

Owner/operator name: WORLD OIL MARKETING CO #2

Owner/operator address: NOT REQUIRED

NOT REQUIRED, ME 99999

Owner/operator country: Not reported Owner/operator telephone: (415) 555-1212

Direction Distance Elevation

tion Site Database(s) EPA ID Number

#### **WORLD OIL CO (Continued)**

1000278342

**EDR ID Number** 

Legal status: Private
Owner/Operator Type: Owner
Owner/Op start date: Not reported
Owner/Op end date: Not reported

Owner/operator name: NOT REQUIRED Owner/operator address: NOT REQUIRED

NOT REQUIRED, ME 99999

Owner/operator country: Not reported
Owner/operator telephone: (415) 555-1212
Legal status: Private
Owner/Operator Type: Operator
Owner/Op start date: Not reported
Owner/Op end date: Not reported

#### Handler Activities Summary:

U.S. importer of hazardous waste: No Mixed waste (haz. and radioactive): No Recycler of hazardous waste: No Transporter of hazardous waste: No Treater, storer or disposer of HW: Nο Underground injection activity: No On-site burner exemption: No Furnace exemption: No Used oil fuel burner: No Used oil processor: No User oil refiner: No Used oil fuel marketer to burner: No Used oil Specification marketer: No Used oil transfer facility: No Used oil transporter: No

#### Historical Generators:

Date form received by agency: 10/29/1985
Site name: WORLD OIL CO
Classification: Large Quantity Generator

Violation Status: No violations found

LUST:

 Region:
 STATE

 Global Id:
 T0603786022

 Latitude:
 33.975

 Longitude:
 -118.256

Case Type: LUST Cleanup Site
Status: Completed - Case Closed

Status Date: 08/13/2013

Lead Agency: LOS ANGELES RWQCB (REGION 4)

Case Worker: CET

Local Agency: LOS ANGELES COUNTY

RB Case Number: R-10637A
LOC Case Number: Not reported
File Location: Not reported

Potential Media Affect: Other Groundwater (uses other than drinking water), Soil

Potential Contaminants of Concern: Gasoline Site History: Not reported

Direction Distance Elevation

on Site Database(s) EPA ID Number

WORLD OIL CO (Continued)

1000278342

**EDR ID Number** 

Click here to access the California GeoTracker records for this facility:

Contact:

Global Id: T0603786022

Contact Type: Regional Board Caseworker

Contact Name: CHANDRA TYLER

Organization Name: LOS ANGELES RWQCB (REGION 4)

Address: Not reported City: R4 UNKNOWN

Email: cetyler@waterboards.ca.gov

Phone Number: Not reported

Global Id: T0603786022

Contact Type: Local Agency Caseworker

Contact Name: TIM SMITH

Organization Name: LOS ANGELES COUNTY Address: 900 S. FREMONT AVE.

City: ALHAMBRA

Email: tsmith@dpw.lacounty.gov

Phone Number: Not reported

Status History:

Global Id: T0603786022

Status: Completed - Case Closed

Status Date: 08/13/2013

Global Id: T0603786022

Status: Open - Assessment & Interim Remedial Action

Status Date: 06/08/2009

Global Id: T0603786022

Status: Open - Case Begin Date

Status Date: 02/12/2008

Global Id: T0603786022

Status: Open - Eligible for Closure

Status Date: 03/26/2013

Global Id: T0603786022
Status: Open - Remediation

Status Date: 03/20/2008

Global Id: T0603786022
Status: Open - Remediation

Status Date: 04/08/2008

Global Id: T0603786022 Status: Open - Remediation

Status Date: 04/25/2012

Global Id: T0603786022

Status: Open - Site Assessment

Status Date: 02/12/2008

Global Id: T0603786022

Status: Open - Site Assessment

Direction Distance

Elevation Site Database(s) EPA ID Number

WORLD OIL CO (Continued) 1000278342

Status Date: 03/20/2008

Global Id: T0603786022

Status: Open - Site Assessment

Status Date: 04/08/2008

Regulatory Activities:

 Global Id:
 T0603786022

 Action Type:
 ENFORCEMENT

 Date:
 08/13/2013

Action: Closure/No Further Action Letter

 Global Id:
 T0603786022

 Action Type:
 RESPONSE

 Date:
 07/15/2011

Action: Monitoring Report - Semi-Annually

 Global Id:
 T0603786022

 Action Type:
 RESPONSE

 Date:
 10/07/2009

Action: Other Report / Document

 Global Id:
 T0603786022

 Action Type:
 RESPONSE

 Date:
 01/15/2009

Action: Risk Assessment Report

 Global Id:
 T0603786022

 Action Type:
 RESPONSE

 Date:
 12/15/2008

Action: Final Remedial Action Report / Corrective Action Report

 Global Id:
 T0603786022

 Action Type:
 RESPONSE

 Date:
 04/15/2009

Action: Remedial Progress Report

 Global Id:
 T0603786022

 Action Type:
 RESPONSE

 Date:
 07/15/2009

Action: Monitoring Report - Semi-Annually

 Global Id:
 T0603786022

 Action Type:
 RESPONSE

 Date:
 06/19/2009

 Action:
 Correspondence

 Global Id:
 T0603786022

 Action Type:
 RESPONSE

 Date:
 01/15/2009

Action: Remedial Progress Report

 Global Id:
 T0603786022

 Action Type:
 ENFORCEMENT

 Date:
 06/05/2008

 Action:
 \* No Action

**EDR ID Number** 

Direction Distance Elevation

on Site Database(s) EPA ID Number

**WORLD OIL CO (Continued)** 

1000278342

**EDR ID Number** 

 Global Id:
 T0603786022

 Action Type:
 ENFORCEMENT

 Date:
 08/22/2008

 Action:
 Staff Letter

 Global Id:
 T0603786022

 Action Type:
 RESPONSE

 Date:
 07/15/2010

Action: Monitoring Report - Semi-Annually

Global Id: T0603786022
Action Type: RESPONSE
Date: 10/15/2010

Action: Monitoring Report - Semi-Annually

 Global Id:
 T0603786022

 Action Type:
 RESPONSE

 Date:
 11/15/2010

Action: Soil and Water Investigation Report

 Global Id:
 T0603786022

 Action Type:
 ENFORCEMENT

 Date:
 06/13/2008

 Action:
 Staff Letter

 Global Id:
 T0603786022

 Action Type:
 ENFORCEMENT

 Date:
 06/15/2009

 Action:
 Staff Letter

 Global Id:
 T0603786022

 Action Type:
 ENFORCEMENT

 Date:
 06/12/2013

Action: Notification - Preclosure

 Global Id:
 T0603786022

 Action Type:
 RESPONSE

 Date:
 01/15/2010

Action: Monitoring Report - Semi-Annually

 Global Id:
 T0603786022

 Action Type:
 RESPONSE

 Date:
 06/17/2009

Action: Other Report / Document

 Global Id:
 T0603786022

 Action Type:
 RESPONSE

 Date:
 08/04/2009

Action: Interim Remedial Action Report

 Global Id:
 T0603786022

 Action Type:
 RESPONSE

 Date:
 06/22/2009

 Action:
 Other Workplan

Global Id: T0603786022 Action Type: RESPONSE

Direction Distance

**EDR ID Number** Elevation Site Database(s) **EPA ID Number** 

**WORLD OIL CO (Continued)** 

1000278342

Date: 04/15/2009

Pilot Study/ Treatability Report Action:

Global Id: T0603786022 Action Type: **RESPONSE** 02/23/2009 Date:

Action: Pilot Study/ Treatability Report

Global Id: T0603786022 Action Type: RESPONSE Date: 07/15/2009

Remedial Progress Report Action:

Global Id: T0603786022 Action Type: RESPONSE Date: 07/15/2009

Action: Monitoring Report - Semi-Annually

Global Id: T0603786022 **RESPONSE** Action Type: Date: 04/15/2011

Action: Other Report / Document

Global Id: T0603786022 Action Type: **ENFORCEMENT** Date: 12/18/2008 Action: Staff Letter

T0603786022 Global Id: Action Type: RESPONSE 01/15/2011 Date:

Action: Monitoring Report - Semi-Annually

Global Id: T0603786022 **RESPONSE** Action Type: 03/20/2008 Date:

Action: Corrective Action Plan / Remedial Action Plan

T0603786022 Global Id: Action Type: RESPONSE Date: 04/15/2010

Action: Monitoring Report - Semi-Annually

T0603786022 Global Id: **RESPONSE** Action Type: Date: 03/18/2010

Action: Well Installation Report

T0603786022 Global Id: Action Type: **RESPONSE** Date: 03/22/2010

Action: Soil and Water Investigation Report

Global Id: T0603786022 Action Type: RESPONSE Date: 08/04/2009

Action: Soil and Water Investigation Report

Direction Distance

**EDR ID Number** Elevation Site Database(s) **EPA ID Number** 

#### **WORLD OIL CO (Continued)**

1000278342

Global Id: T0603786022 RESPONSE Action Type: 08/19/2009 Date:

Action: Well Installation Report

Global Id: T0603786022 **RESPONSE** Action Type: Date: 07/15/2008 Action: Other Workplan

T0603786022 Global Id: Action Type: **RESPONSE** Date: 07/15/2008

Action: Soil and Water Investigation Workplan

Global Id: T0603786022 **RESPONSE** Action Type: Date: 07/15/2008

Action: Preliminary Site Assessment Report

Global Id: T0603786022 Action Type: **RESPONSE** Date: 07/15/2008

Action: Other Report / Document

Global Id: T0603786022 Action Type: **RESPONSE** Date: 03/20/2008

Action: Soil and Water Investigation Workplan

Global Id: T0603786022 Action Type: **RESPONSE** Date: 04/14/2008

Action: Soil and Water Investigation Workplan

Global Id: T0603786022 Action Type: **RESPONSE** Date: 04/14/2008

Corrective Action Plan / Remedial Action Plan Action:

T0603786022 Global Id: Action Type: **RESPONSE** Date: 04/14/2008

Other Report / Document Action:

Global Id: T0603786022 Action Type: **RESPONSE** Date: 01/15/2012

Action: Monitoring Report - Semi-Annually

T0603786022 Global Id: Action Type: **RESPONSE** Date: 10/15/2011

Action: Other Report / Document

Global Id: T0603786022 Action Type: **RESPONSE** 

Direction Distance Elevation

evation Site Database(s) EPA ID Number

WORLD OIL CO (Continued)

1000278342

**EDR ID Number** 

Date: 08/24/2009

Action: CAP/RAP - Feasibility Study Report

 Global Id:
 T0603786022

 Action Type:
 RESPONSE

 Date:
 07/15/2012

Action: Monitoring Report - Semi-Annually

 Global Id:
 T0603786022

 Action Type:
 RESPONSE

 Date:
 03/28/2012

Action: Soil and Water Investigation Workplan

 Global Id:
 T0603786022

 Action Type:
 RESPONSE

 Date:
 07/15/2012

Action: Remedial Progress Report

 Global Id:
 T0603786022

 Action Type:
 RESPONSE

 Date:
 01/15/2009

Action: Monitoring Report - Quarterly

 Global Id:
 T0603786022

 Action Type:
 RESPONSE

 Date:
 10/15/2008

Action: Interim Remedial Action Plan

 Global Id:
 T0603786022

 Action Type:
 ENFORCEMENT

 Date:
 03/12/2008

 Action:
 Staff Letter

 Global Id:
 T0603786022

 Action Type:
 RESPONSE

 Date:
 02/26/2013

Action: Soil and Water Investigation Report

 Global Id:
 T0603786022

 Action Type:
 ENFORCEMENT

 Date:
 04/25/2012

 Action:
 Staff Letter

 Global Id:
 T0603786022

 Action Type:
 Other

 Date:
 02/12/2008

 Action:
 Leak Reported

 Global Id:
 T0603786022

 Action Type:
 RESPONSE

 Date:
 01/15/2013

Action: Monitoring Report - Semi-Annually

 Global Id:
 T0603786022

 Action Type:
 Other

 Date:
 02/12/2008

 Action:
 Leak Discovery

Direction Distance

Elevation Site Database(s) EPA ID Number

#### WORLD OIL CO (Continued)

1000278342

**EDR ID Number** 

 Global Id:
 T0603786022

 Action Type:
 ENFORCEMENT

 Date:
 06/08/2009

 Action:
 Staff Letter

 Global Id:
 T0603786022

 Action Type:
 RESPONSE

 Date:
 10/15/2008

Action: Monitoring Report - Quarterly

 Global Id:
 T0603786022

 Action Type:
 RESPONSE

 Date:
 11/21/2008

Action: Soil and Water Investigation Report

 Global Id:
 T0603786022

 Action Type:
 RESPONSE

 Date:
 11/18/2008

 Action:
 Correspondence

 Global Id:
 T0603786022

 Action Type:
 REMEDIATION

 Date:
 12/08/2008

Action: Soil Vapor Extraction (SVE)

 Global Id:
 T0603786022

 Action Type:
 REMEDIATION

 Date:
 01/27/2009

Action: Ex Situ Physical/Chemical Treatment (other than P&T, SVE, or

Excavation)

 Region:
 STATE

 Global Id:
 T0603704947

 Latitude:
 33.9749858286763

 Longitude:
 -118.256068377246

 Case Type:
 LUST Cleanup Site

 Status:
 Completed - Case Closed

Status Date: 06/17/1998

Lead Agency: LOS ANGELES RWQCB (REGION 4)

Case Worker: Not reported

Local Agency: LOS ANGELES COUNTY

RB Case Number: R-10637
LOC Case Number: Not reported
File Location: Not reported
Potential Media Affect: Soil
Potential Contaminants of Concern: Gasoline
Site History: Not reported

Click here to access the California GeoTracker records for this facility:

Contact:

Global Id: T0603704947

Contact Type: Local Agency Caseworker

Contact Name: JOHN AWUJO

Organization Name: LOS ANGELES COUNTY Address: 900 S FREMONT AVE

City: ALHAMBRA

Direction Distance

**EDR ID Number** Elevation Site Database(s) **EPA ID Number** 

**WORLD OIL CO (Continued)** 1000278342

Email: jawujo@dpw.lacounty.gov

6264583507 Phone Number:

Status History:

Global Id: T0603704947

Status: Completed - Case Closed

06/17/1998 Status Date:

Global Id: T0603704947

Status: Open - Case Begin Date

Status Date: 03/06/1995

Global Id: T0603704947

Status: Open - Site Assessment

Status Date: 05/03/1995

Global Id: T0603704947

Status: Open - Site Assessment

Status Date: 03/11/1997

Regulatory Activities:

Global Id: T0603704947 Action Type: Other 03/06/1995 Date: Action: Leak Discovery

Global Id: T0603704947 Action Type: Other 03/20/1995 Date: Leak Reported Action:

LUST REG 4:

Region: 04 Regional Board:

County: Los Angeles R-10637 Facility Id: Case Closed Status: Gasoline Substance: Substance Quantity: Not reported Local Case No: Not reported Case Type: Soil

Abatement Method Used at the Site: Not reported

Global ID: T0603704947 W Global ID: Not reported Staff: EHI Local Agency: 19000

Cross Street: **CENTRAL AVE** Enforcement Type: Not reported Date Leak Discovered: 3/6/1995

Date Leak First Reported: 3/20/1995

Date Leak Record Entered: 3/7/1996 Date Confirmation Began: 5/3/1995 Date Leak Stopped: Not reported

Date Case Last Changed on Database: 8/18/1998 Date the Case was Closed: 6/17/1998

Direction Distance

Elevation Site Database(s) EPA ID Number

WORLD OIL CO (Continued)

1000278342

**EDR ID Number** 

How Leak Discovered: Subsurface Monitoring

How Leak Stopped: Not reported
Cause of Leak: Not reported
Leak Source: Not reported

Operator: MR. GREGORY A. MICHAEL

Water System: Not reported Well Name: Not reported

Approx. Dist To Production Well (ft): 3530.4497105890388030296023069

Source of Cleanup Funding: Not reported Preliminary Site Assessment Workplan Submitted: Not reported 3/11/1997 Preliminary Site Assessment Began: Pollution Characterization Began: Not reported Remediation Plan Submitted: Not reported Remedial Action Underway: Not reported Post Remedial Action Monitoring Began: Not reported Not reported **Enforcement Action Date:** Historical Max MTBE Date: Not reported Hist Max MTBE Conc in Groundwater: Not reported Hist Max MTBE Conc in Soil: 64

Significant Interim Remedial Action Taken: Not reported

GW Qualifier: Not reported Soil Qualifier: Not reported Organization: Not reported Owner Contact: Not reported

Responsible Party: WORLD OIL MARKETING COMPANY

RP Address: P.O. BOX 1966, SOUTH GATE CA 90280-1966

Program: LUST

Lat/Long: 33.9748368 / -1
Local Agency Staff: Not reported
Beneficial Use: Not reported

Priority: LOP/HIGH - ADMINISTRATIVE (CLOSURE/SB2004/ENFORCEMENT)

Cleanup Fund Id: Not reported
Suspended: Not reported
Assigned Name: Not reported

Summary: FILE MISSING 05/13/98 -

LETTER IN RESPONSE TO NO ACTION RECOMMENDED 06/04/98 - CORRECTION TO TANK REMOVAL & SUBSURFACE INV.RPT. 08/18/98 - WELL ABANDONMENT

**REPORT** 

HIST UST:

File Number: 000288E6

URL: http://geotracker.waterboards.ca.gov/ustpdfs/pdf/000288E6.pdf

 Region:
 STATE

 Facility ID:
 0000003944

 Facility Type:
 Gas Station

 Other Type:
 Not reported

 Contact Name:
 RON COLEMAN

 Telephone:
 2135608801

Owner Name: WORLD OIL MARKETING COMPANY

Owner Address: 9302 S. GARFIELD AVENUE
Owner City,St,Zip: SOUTH GATE, CA 90280

Total Tanks: 0004

Tank Num: 001
Container Num: 0201
Year Installed: Not reported
Tank Capacity: 00012000

Distance Elevation

Site Database(s) EPA ID Number

WORLD OIL CO (Continued) 1000278342

Tank Used for: PRODUCT
Type of Fuel: REGULAR
Container Construction Thickness: Not reported
Leak Detection: Stock Inventor

002 Tank Num: Container Num: 0202 Year Installed: Not reported Tank Capacity: 00012000 Tank Used for: **PRODUCT UNLEADED** Type of Fuel: Container Construction Thickness: Not reported Leak Detection: Stock Inventor

Tank Num: 003 Container Num: 0203 Year Installed: Not reported 00010000 Tank Capacity: Tank Used for: **PRODUCT** Type of Fuel: **PREMIUM** Container Construction Thickness: Not reported Leak Detection: Stock Inventor

Tank Num: 004 Container Num: 0204 Year Installed: Not reported 00010000 Tank Capacity: Tank Used for: **PRODUCT** Type of Fuel: **UNLEADED** Container Construction Thickness: Not reported Leak Detection: Stock Inventor

Click here for Geo Tracker PDF:

FINDS:

Registry ID: 110002678031

Environmental Interest/Information System

California Hazardous Waste Tracking System - Datamart (HWTS-DATAMART) provides California with information on hazardous waste shipments for generators, transporters, and treatment, storage, and disposal facilities.

RCRAInfo is a national information system that supports the Resource Conservation and Recovery Act (RCRA) program through the tracking of events and activities related to facilities that generate, transport, and treat, store, or dispose of hazardous waste. RCRAInfo allows RCRA program staff to track the notification, permit, compliance, and corrective action activities required under RCRA.

STATE MASTER

<u>Click this hyperlink</u> while viewing on your computer to access additional FINDS: detail in the EDR Site Report.

**EDR ID Number** 

Direction Distance

**EDR ID Number** Elevation Site Database(s) **EPA ID Number** 

**WORLD OIL CO (Continued)** 1000278342

ECHO:

1000278342 Envid: Registry ID: 110002678031

DFR URL: http://echo.epa.gov/detailed-facility-report?fid=110002678031

HIST CORTESE:

CORTESE Region: Facility County Code: 19 Reg By: **LTNKA** Reg Id: R-10637

**ONE-STOP RECYCLING** SWRCY S117968751 22 NNW 7100 S STANFORD AVE N/A

1/4-1/2 0.494 mi.

2608 ft.

SWRCY: Relative: 61077 Reg Id: Higher

LOS ANGELES, CA 90001

RC61077.001 Cert Id: Actual: Mailing Address: 7100 Stanford Ave 149 ft. Mailing City: Los Angeles

Mailing State: CA Mailing Zip Code: 90001 Website: Not reported Email: Not reported Phone Number: (323) 559-2639

Grand Father: Ν Rural: Ν

Operation Begin Date: 05/06/2015

Aluminium: Glass: Υ Plastic: Υ Υ Bimetal: Agency: N/A

Monday Hours Of Operation: 6:30 am - 6:00 pm Tuesday Hours Of Operation: 6:30 am - 6:00 pm Wednesday Hours Of Operation: 6:30 am - 6:00 pm Thursday Hours Of Operation: 6:30 am - 6:00 pm Friday Hours Of Operation: 6:30 am - 6:00 pm Saturday Hours Of Operation: 7:00 am - 3:00 pm

Sunday Hours Of Operation: CLOSED Organization ID: 61077

Organization Name: Interstate Non-Ferrous Corp

**W & C METAL POLISHING & PLATING** RCRA-SQG 1000105911 23 SSW 735 E MANCHESTER AVE **ENVIROSTOR** CAD980881403

1/4-1/2 LOS ANGELES, CA 90001 **FINDS** 0.496 mi. **ECHO** 2621 ft. **HAZNET** 

RCRA-SQG: Relative:

Date form received by agency: 09/01/1996 Lower

W & C METAL POLISHING & PLATING Facility name:

Actual: Facility address: 735 E MANCHESTER AVE

132 ft.

Direction Distance

Elevation Site Database(s) EPA ID Number

#### W & C METAL POLISHING & PLATING (Continued)

1000105911

**EDR ID Number** 

LOS ANGELES, CA 90001

EPA ID: CAD980881403
Contact: Not reported
Contact address: Not reported

Not reported

Contact country: US

Contact telephone: Not reported Contact email: Not reported

EPA Region: 09

Land type: Facility is not located on Indian land. Additional information is not known.

Classification: Small Small Quantity Generator

Description: Handler: generates more than 100 and less than 1000 kg of hazardous

waste during any calendar month and accumulates less than 6000 kg of hazardous waste at any time; or generates 100 kg or less of hazardous waste during any calendar month, and accumulates more than 1000 kg of

hazardous waste at any time

Owner/Operator Summary:

Owner/operator name: NOT REQUIRED Owner/operator address: NOT REQUIRED

NOT REQUIRED, ME 99999

Owner/operator country: Not reported
Owner/operator telephone: (415) 555-1212
Legal status: Private
Owner/Operator Type: Owner

Owner/Operator Type: Owner
Owner/Op start date: Not reported
Owner/Op end date: Not reported

Owner/operator name: NOT REQUIRED Owner/operator address: NOT REQUIRED

NOT REQUIRED, ME 99999

Owner/operator country: Not reported
Owner/operator telephone: (415) 555-1212
Legal status: Private
Owner/Operator Type: Operator
Owner/Op start date: Not reported
Owner/Op end date: Not reported

# Handler Activities Summary:

U.S. importer of hazardous waste: Nο Mixed waste (haz. and radioactive): No Recycler of hazardous waste: No Transporter of hazardous waste: No Treater, storer or disposer of HW: No Underground injection activity: No On-site burner exemption: No Furnace exemption: No Used oil fuel burner: No No Used oil processor: User oil refiner: No Used oil fuel marketer to burner: No Used oil Specification marketer: No Used oil transfer facility: No Used oil transporter: No

Direction Distance

Elevation Site Database(s) EPA ID Number

## W & C METAL POLISHING & PLATING (Continued)

1000105911

**EDR ID Number** 

**Historical Generators:** 

Date form received by agency: 02/09/1984

Site name: W & C METAL POLISHING & PLATING

Classification: Large Quantity Generator

Facility Has Received Notices of Violations:

Regulation violated:

Area of violation:

Generators - General

Date violation determined: 08/02/1985
Date achieved compliance: 01/01/1986
Violation lead agency: State

Enforcement action: WRITTEN INFORMAL

Enforcement action date: 08/02/1985
Enf. disposition status: Not reported
Enf. disp. status date: Not reported
Enforcement lead agency: State
Proposed penalty amount: Not reported
Final penalty amount: Not reported
Paid penalty amount: Not reported

**Evaluation Action Summary:** 

Evaluation date: 08/02/1985

Evaluation: COMPLIANCE EVALUATION INSPECTION ON-SITE

Area of violation: Generators - General

Date achieved compliance: 01/01/1986 Evaluation lead agency: State

ENVIROSTOR:

Facility ID: 71003756

Status: Inactive - Needs Evaluation

Status Date: 08/02/2012
Site Code: Not reported
Site Type: Tiered Permit
Site Type Detailed: Tiered Permit

Acres: 0 NPL: NO

Regulatory Agencies:
Lead Agency:
Program Manager:
Supervisor:
Division Branch:
NONE SPECIFIED
NONE SPECIFIED
Not reported
Philip Chandler
Cleanup Chatsworth

Assembly: 59 Senate: 30

Special Program: Not reported

Restricted Use: NO

Site Mgmt Req: NONE SPECIFIED Funding: Not reported Latitude: 33.96042 Longitude: -118.2617

APN: NONE SPECIFIED
Past Use: NONE SPECIFIED
Potential COC: NONE SPECIFIED
Confirmed COC: NONE SPECIFIED
Potential Description: NONE SPECIFIED
Alias Name: CAD980881403

Alias Type: EPA Identification Number

Direction Distance Elevation

**EDR ID Number** Site Database(s) **EPA ID Number** 

## W & C METAL POLISHING & PLATING (Continued)

1000105911

Alias Name: 110002673045 EPA (FRS#) Alias Type: 71003756 Alias Name:

**Envirostor ID Number** Alias Type:

Completed Info:

PROJECT WIDE Completed Area Name: Completed Sub Area Name: Not reported

Completed Document Type: Compliance Verification

Completed Date: 01/13/2004

Comments: Inspection report sent on 1/13/2004

Completed Area Name: PROJECT WIDE Completed Sub Area Name: Not reported

Completed Document Type: Compliance Verification

Completed Date: 01/13/2004

Comments: Inspection report sent on 1/13/2004

Completed Area Name: PROJECT WIDE Completed Sub Area Name: Not reported Completed Document Type: Phase 1 Completed Date: 01/13/2004 Comments: Not reported

Future Area Name: Not reported Not reported Future Sub Area Name: Future Document Type: Not reported Not reported Future Due Date: Schedule Area Name: Not reported Schedule Sub Area Name: Not reported Not reported Schedule Document Type: Not reported Schedule Due Date: Schedule Revised Date: Not reported

FINDS:

Registry ID: 110002673045

Environmental Interest/Information System

RCRAInfo is a national information system that supports the Resource Conservation and Recovery Act (RCRA) program through the tracking of events and activities related to facilities that generate, transport, and treat, store, or dispose of hazardous waste. RCRAInfo allows RCRA program staff to track the notification, permit, compliance, and

corrective action activities required under RCRA.

Click this hyperlink while viewing on your computer to access additional FINDS: detail in the EDR Site Report.

ECHO:

Envid: 1000105911 Registry ID: 110002673045

DFR URL: http://echo.epa.gov/detailed-facility-report?fid=110002673045

HAZNET:

Direction Distance

Elevation Site Database(s) EPA ID Number

## W & C METAL POLISHING & PLATING (Continued)

1000105911

**EDR ID Number** 

envid: 1000105911 Year: 2002

GEPAID: CAD980881403

Contact: -Telephone: --

Mailing Name: Not reported

Mailing Address: 735 E MANCHESTER AVE
Mailing City, St, Zip: LOS ANGELES, CA 900010000

Gen County: Not reported
TSD EPA ID: CAT080033681
TSD County: Not reported

Waste Category: Alkaline solution without metals pH >= 12.5

Disposal Method: Recycler
Tons: 1.16
Cat Decode: Not reported
Method Decode: Not reported
Facility County: Los Angeles

envid: 1000105911 Year: 2002

GEPAID: CAD980881403

Contact: -Telephone: --

Mailing Name: Not reported

Mailing Address: 735 E MANCHESTER AVE
Mailing City,St,Zip: LOS ANGELES, CA 900010000

Gen County: Not reported
TSD EPA ID: CAT080033681
TSD County: Not reported

Waste Category: Liquids with nickel >= 134 Mg./L

Disposal Method: Recycler Tons: 2.41

Cat Decode: Not reported Method Decode: Not reported Facility County: Los Angeles

envid: 1000105911 Year: 2002

GEPAID: CAD980881403

Contact: --Telephone: --

Mailing Name: Not reported

Mailing Address: 735 E MANCHESTER AVE
Mailing City,St,Zip: LOS ANGELES, CA 900010000

Gen County: Not reported
TSD EPA ID: CAD088504881
TSD County: Not reported

Waste Category: Liquids with pH <= 2 with metals

Disposal Method: Transfer Station

Tons: 0.02

Cat Decode: Not reported Method Decode: Not reported Facility County: Los Angeles

envid: 1000105911 Year: 2002

GEPAID: CAD980881403

Direction Distance

**EDR ID Number** Elevation Site Database(s) **EPA ID Number** 

## W & C METAL POLISHING & PLATING (Continued)

1000105911

Contact: Telephone:

Mailing Name: Not reported

Mailing Address: 735 E MANCHESTER AVE Mailing City, St, Zip: LOS ANGELES, CA 900010000

Gen County: Not reported TSD EPA ID: CAT080033681 Not reported TSD County: Waste Category: Liquids with pH <= 2

Disposal Method: Recycler 0.64 Tons: Cat Decode:

Not reported Method Decode: Not reported Facility County: Los Angeles

envid: 1000105911 Year: 2002

GEPAID: CAD980881403

Contact: Telephone:

Mailing Name: Not reported

735 E MANCHESTER AVE Mailing Address: Mailing City, St, Zip: LOS ANGELES, CA 900010000

Gen County: Not reported TSD EPA ID: CAD028409019 TSD County: Not reported

Waste Category: Off-specification, aged or surplus organics

Disposal Method: Treatment, Tank

Tons: 0.03

Cat Decode: Not reported Method Decode: Not reported Facility County: Los Angeles

> Click this hyperlink while viewing on your computer to access 8 additional CA\_HAZNET: record(s) in the EDR Site Report.

FREMONT HIGH SCHOOL 24 WNW **7676 SOUTH SAN PEDRO STREET** 1/2-1 LOS ANGELES, CA 90003

**ENVIROSTOR** S113804689 SCH N/A **NPDES** 

0.507 mi. 2675 ft.

Relative:

**ENVIROSTOR:** 

Facility ID: 60001888 Higher Status: Active

Actual: Status Date: 05/15/2013 140 ft. Site Code: 304646 School Cleanup Site Type:

> Site Type Detailed: School 6.5 Acres: NPL: NO Regulatory Agencies: **SMBRP SMBRP** Lead Agency: Program Manager: Amit Pathak Supervisor: Yolanda Garza

Southern California Schools & Brownfields Outreach Division Branch:

Assembly: 59 Senate: 30

Direction Distance

Elevation Site Database(s) EPA ID Number

## FREMONT HIGH SCHOOL (Continued)

S113804689

**EDR ID Number** 

Special Program: Not reported

Restricted Use: NO

Site Mgmt Req: NONE SPECIFIED Funding: School District Latitude: 33.96939 Longitude: -118.2669 APN: 6022026900

Past Use: INCINERATOR - OTHER, SCHOOL - HIGH SCHOOL

Potential COC: Arsenic Dioxin (as 2,3,7,8-TCDD TEQ Lead Polynuclear aromatic

hydrocarbons (PAHs Dieldrin

Confirmed COC: NONE SPECIFIED

Potential Description: SOIL

 Alias Name:
 6022026900

 Alias Type:
 APN

 Alias Name:
 304646

Alias Type: Project Code (Site Code)

Alias Name: 60001888

Alias Type: Envirostor ID Number

Completed Info:

Completed Area Name: PROJECT WIDE Completed Sub Area Name: Not reported

Completed Document Type: Preliminary Endangerment Assessment Report

Completed Date: 06/27/2013

Comments: DTSC reviewed the PEA Equivalent Report and, on June 27, 2013,

determined that a response action is required for the Site. DTSC provided comments on the Report which identified areas that require further investigation and other discrepancies in the Report; DTSC

requested a response to comments by July 31, 2013.

Completed Area Name: PROJECT WIDE
Completed Sub Area Name: Not reported
Completed Document Type: 4.15 Request
Completed Date: 07/16/2013

Comments: On July 16, 2013, DTSC provided partial site approval on 2.5 acres of

the Site and signed the SFPD 4.15 Form documenting the commitment of LAUSD and DTSC to California Department of Education to complete the required response action prior to project occupancy. DTSC recommended LAUSD coordinate a meeting with DTSC and submit a Supplemental Site

Investigation Workplan and project schedule.

Completed Area Name: PROJECT WIDE Completed Sub Area Name: Not reported

Completed Document Type: Supplemental Site Investigation Workplan

Completed Date: 09/25/2013

Comments: DTSC approved the Supplemental Site Investigation Workplan for Areas

1, 2, and 4, as revised.

Completed Area Name: PROJECT WIDE
Completed Sub Area Name: Not reported
Completed Document Type: Fieldwork
Completed Date: 07/25/2013

Comments: On July 25, 2013, DTSC geologist conducted oversight during soil

sampling activities in the western area of Area 1. Based on a Site Visit Report prepared by the DTSC geologist, it appeared that soil samples were collected at three revised locations, due to encountering subsurface concrete, which appeared to be in fill material placed after historic building demolition for surface

MAP FINDINGS Map ID Direction

Distance

Elevation Site **EPA ID Number** Database(s)

## FREMONT HIGH SCHOOL (Continued)

S113804689

**EDR ID Number** 

completions.

PROJECT WIDE Completed Area Name: Completed Sub Area Name: Not reported

Completed Document Type: Supplemental Site Investigation Workplan

Completed Date: 07/02/2014

Comments: Approved the Workplan for Area 3.

PROJECT WIDE Completed Area Name: Completed Sub Area Name: Not reported

Completed Document Type: Supplemental Site Investigation Report

03/18/2014 Completed Date:

Comments: On March 18, 2014, DTSC approved the SSI Report with a No Further

Action determination for (the remaining portions of) Area 2 and a

Further Action determination for Areas 1 and 4.

PROJECT WIDE Completed Area Name: Completed Sub Area Name: Not reported

Completed Document Type: Supplemental Site Investigation Report

Completed Date: 12/01/2014

Comments: DTSC approved the Supplemental Site Investigation Report for Area 3,

including the recommendation that a Removal Action Workplan be

prepared for Areas 3 and 4.

PROJECT WIDE Completed Area Name: Completed Sub Area Name: Not reported Completed Document Type: Community Profile Completed Date: 01/12/2015

Comments: DTSC finalized the Public Participation Plan.

PROJECT WIDE Completed Area Name: Completed Sub Area Name: Not reported Completed Document Type: Other Report Completed Date: 05/07/2014

In a letter, dated May 7, 2014, DTSC concurred with the Comments:

recommendations of the Technical Memorandum. DTSC also requested the report documenting removal of the limited quantity of OCP-impacted soil be submitted within 30 days of completion of such activities (to be conducted around July 2014) and an updated project schedule for

Areas 1, 3, and 4 be provided by May 12, 2014.

PROJECT WIDE Completed Area Name: Completed Sub Area Name: Not reported Completed Document Type: Other Report Completed Date: 10/14/2014

Via email on October 14, 2014, DTSC indicated that the Technical Comments:

Memorandum of Summary of Field Activities for Area 1, dated September 23, 2014, appears to adequately document the goal of the soil removal

and that the information should be incorporated into future Site

documents.

Completed Area Name: PROJECT WIDE Completed Sub Area Name: Not reported

Completed Document Type: Public Participation Plan / Community Relations Plan

Completed Date: 05/15/2014

Comments: On May 15, 2015, a Community Survey was distributed (in English and

Spanish).

Direction Distance

**EDR ID Number** Elevation Site **EPA ID Number** Database(s)

## FREMONT HIGH SCHOOL (Continued)

S113804689

PROJECT WIDE Completed Area Name: Completed Sub Area Name: Not reported Completed Document Type: Fieldwork Completed Date: 07/24/2014

Comments: DTSC also visited the site on 7/24/2014 for soil gas sampling.

Completed Area Name: PROJECT WIDE Completed Sub Area Name: Not reported Completed Document Type: Other Report Completed Date: 06/29/2015

Comments: DTSC sent the letter to LAUSD.

Completed Area Name: **PROJECT WIDE** Completed Sub Area Name: Not reported

Completed Document Type: Removal Action Workplan

Completed Date: 10/05/2015 Comments: Not reported

Completed Area Name: PROJECT WIDE Completed Sub Area Name: Not reported Completed Document Type: **Fact Sheets** Completed Date: 08/12/2015

Comments: A Community Update was distributed announcing that the draft Removal

Action Workplan for Areas 3 and 5 is available for public review.

Completed Area Name: PROJECT WIDE Completed Sub Area Name: Not reported Completed Document Type: **Public Notice** Completed Date: 08/12/2015

Sent for News Papers...Public Comment From August 20 to September 21, Comments:

2015

Completed Area Name: **PROJECT WIDE** Completed Sub Area Name: Not reported

Completed Document Type: Removal Action Completion Report

Completed Date: 03/29/2016 Comments: Not reported

PROJECT WIDE Completed Area Name: Completed Sub Area Name: Not reported Completed Document Type: Fieldwork Completed Date: 12/31/2015

Comments: Area 3 RAW Field Implementation is completed. DTSC is waiting for the

Area 3 RACR.

PROJECT WIDE Completed Area Name: Completed Sub Area Name: Not reported

Completed Document Type: Annual Oversight Cost Estimate

Completed Date: 09/08/2014 Comments: Not reported

Completed Area Name: PROJECT WIDE Completed Sub Area Name: Not reported

Completed Document Type: Annual Oversight Cost Estimate

Completed Date: 09/22/2015

Comments: Annual Cost Estimate emailed and mailed to LAUSD.

Direction Distance

Elevation Site Database(s) EPA ID Number

## FREMONT HIGH SCHOOL (Continued)

S113804689

**EDR ID Number** 

Completed Area Name: PROJECT WIDE Completed Sub Area Name: Not reported

Completed Document Type: Annual Oversight Cost Estimate

Completed Date: 09/15/2016

Comments: Annual Cost Estimates Letter, dated 9/15/16, sent to LAUSD.

Completed Area Name: PROJECT WIDE Completed Sub Area Name: Not reported

Completed Document Type: CEQA - Initial Study/ Neg. Declaration

Completed Date: 08/13/2015 Comments: As Final

Completed Area Name: PROJECT WIDE Completed Sub Area Name: Not reported

Completed Document Type: CEQA - Initial Study/ Neg. Declaration

Completed Date: 10/05/2015 Comments: Not reported

Completed Area Name: PROJECT WIDE Completed Sub Area Name: Not reported

Completed Document Type: School Cleanup Agreement

Completed Date: 06/17/2013

Comments: On June 17, 2013, an amended Master School Cleanup Agreement was

fully executed to include this project on the List of Proposed School

Sites of the Agreement.

Completed Area Name: PROJECT WIDE
Completed Sub Area Name: Not reported
Completed Document Type: Correspondence
Ompleted Date: 07/31/2015
Comments: Not reported

Completed Area Name: PROJECT WIDE
Completed Sub Area Name: Not reported
Completed Document Type: Pre-HARP Form
Completed Date: 07/18/2014
Comments: Not reported

Future Area Name:

Future Sub Area Name:

Future Document Type:

Future Due Date:

Schedule Area Name:

Not reported

Not reported

Not reported

PROJECT WIDE

Schedule Sub Area Name:

Not reported

Schedule Document Type: Removal Action Completion Report

Schedule Due Date: 06/13/2016
Schedule Revised Date: 07/13/2017
Schedule Area Name: PROJECT WIDE
Schedule Sub Area Name: Not reported
Schedule Document Type: Land Use Restriction

Schedule Due Date: 04/22/2016 Schedule Revised Date: 03/07/2017

SCH:

Facility ID: 60001888
Site Type: School Cleanup

Direction Distance

Elevation Site Database(s) EPA ID Number

## FREMONT HIGH SCHOOL (Continued)

S113804689

**EDR ID Number** 

Site Type Detail: School

Site Mgmt. Req.: NONE SPECIFIED

Acres: 6.5
National Priorities List: NO
Cleanup Oversight Agencies: SMBRP
Lead Agency: SMBRP

Lead Agency Description: DTSC - Site Cleanup Program

Project Manager: Amit Pathak Supervisor: Yolanda Garza

Division Branch: Southern California Schools & Brownfields Outreach

Site Code: 304646
Assembly: 59
Senate: 30
Special Program Status: Not repo

Special Program Status: Not reported Status: Active Status Date: 05/15/2013 Restricted Use: NO

Funding: School District
Latitude: 33.96939
Longitude: -118.2669
APN: 6022026900

Past Use: INCINERATOR - OTHER, SCHOOL - HIGH SCHOOL

Potential COC: Arsenic, Dioxin (as 2,3,7,8-TCDD TEQ, Lead, Polynuclear aromatic

hydrocarbons (PAHs, Dieldrin

Confirmed COC: NONE SPECIFIED

Potential Description: SOIL
Alias Name: 6022026900
Alias Type: APN
Alias Name: 304646

Alias Type: Project Code (Site Code)

Alias Name: 60001888

Alias Type: Envirostor ID Number

Completed Info:

Completed Area Name: PROJECT WIDE Completed Sub Area Name: Not reported

Completed Document Type: Preliminary Endangerment Assessment Report

Completed Date: 06/27/2013

Comments: DTSC reviewed the PEA Equivalent Report and, on June 27, 2013, determined that a response action is required for the Site DTSC.

determined that a response action is required for the Site. DTSC provided comments on the Report which identified areas that require further investigation and other discrepancies in the Report; DTSC

requested a response to comments by July 31, 2013.

Completed Area Name: PROJECT WIDE
Completed Sub Area Name: Not reported
Completed Document Type: 4.15 Request
Completed Date: 07/16/2013

Comments: On July 16, 2013, DTSC provided partial site approval on 2.5 acres of

the Site and signed the SFPD 4.15 Form documenting the commitment of LAUSD and DTSC to California Department of Education to complete the required response action prior to project occupancy. DTSC recommended LAUSD coordinate a meeting with DTSC and submit a Supplemental Site

Investigation Workplan and project schedule.

Completed Area Name: PROJECT WIDE Completed Sub Area Name: Not reported

Completed Document Type: Supplemental Site Investigation Workplan

Direction Distance

Elevation Site **EPA ID Number** Database(s)

## FREMONT HIGH SCHOOL (Continued)

S113804689

**EDR ID Number** 

Completed Date: 09/25/2013

Comments: DTSC approved the Supplemental Site Investigation Workplan for Areas

1, 2, and 4, as revised.

Completed Area Name: PROJECT WIDE Completed Sub Area Name: Not reported Completed Document Type: Fieldwork Completed Date: 07/25/2013

On July 25, 2013, DTSC geologist conducted oversight during soil Comments:

> sampling activities in the western area of Area 1. Based on a Site Visit Report prepared by the DTSC geologist, it appeared that soil samples were collected at three revised locations, due to encountering subsurface concrete, which appeared to be in fill material placed after historic building demolition for surface

completions.

PROJECT WIDE Completed Area Name: Completed Sub Area Name: Not reported

Completed Document Type: Supplemental Site Investigation Workplan

Completed Date: 07/02/2014

Comments: Approved the Workplan for Area 3.

PROJECT WIDE Completed Area Name: Completed Sub Area Name: Not reported

Completed Document Type: Supplemental Site Investigation Report

Completed Date: 03/18/2014

Comments: On March 18, 2014, DTSC approved the SSI Report with a No Further

Action determination for (the remaining portions of) Area 2 and a

Further Action determination for Areas 1 and 4.

PROJECT WIDE Completed Area Name: Completed Sub Area Name: Not reported

Completed Document Type: Supplemental Site Investigation Report

Completed Date: 12/01/2014

DTSC approved the Supplemental Site Investigation Report for Area 3, Comments:

including the recommendation that a Removal Action Workplan be

prepared for Areas 3 and 4.

PROJECT WIDE Completed Area Name: Completed Sub Area Name: Not reported Completed Document Type: Community Profile Completed Date: 01/12/2015

Comments: DTSC finalized the Public Participation Plan.

Completed Area Name: **PROJECT WIDE** Completed Sub Area Name: Not reported Completed Document Type: Other Report Completed Date: 05/07/2014

Comments: In a letter, dated May 7, 2014, DTSC concurred with the

recommendations of the Technical Memorandum. DTSC also requested the report documenting removal of the limited quantity of OCP-impacted soil be submitted within 30 days of completion of such activities (to be conducted around July 2014) and an updated project schedule for

Areas 1, 3, and 4 be provided by May 12, 2014.

PROJECT WIDE Completed Area Name: Completed Sub Area Name: Not reported

Map ID MAP FINDINGS
Direction

Distance

Elevation Site Database(s) EPA ID Number

## FREMONT HIGH SCHOOL (Continued)

S113804689

**EDR ID Number** 

Completed Document Type: Other Report Completed Date: 10/14/2014

Comments: Via email on October 14, 2014, DTSC indicated that the Technical Memorandum of Summary of Field Activities for Area 1, dated September 23, 2014, appears to adequately document the goal of the soil removal

and that the information should be incorporated into future Site

documents.

Completed Area Name: PROJECT WIDE Completed Sub Area Name: Not reported

Completed Document Type: Public Participation Plan / Community Relations Plan

Completed Date: 05/15/2014

Comments: On May 15, 2015, a Community Survey was distributed (in English and

Spanish).

Completed Area Name: PROJECT WIDE
Completed Sub Area Name: Not reported
Completed Document Type: Fieldwork
Completed Date: 07/24/2014

Comments: DTSC also visited the site on 7/24/2014 for soil gas sampling.

Completed Area Name: PROJECT WIDE
Completed Sub Area Name: Not reported
Completed Document Type: Other Report
Completed Date: 06/29/2015

Comments: DTSC sent the letter to LAUSD.

Completed Area Name: PROJECT WIDE Completed Sub Area Name: Not reported

Completed Document Type: Removal Action Workplan

Completed Date: 10/05/2015 Comments: Not reported

Completed Area Name: PROJECT WIDE
Completed Sub Area Name: Not reported
Completed Document Type: Fact Sheets
Completed Date: 08/12/2015

Comments: A Community Update was distributed announcing that the draft Removal

Action Workplan for Areas 3 and 5 is available for public review.

Completed Area Name: PROJECT WIDE
Completed Sub Area Name: Not reported
Completed Document Type: Public Notice
Completed Date: 08/12/2015

Comments: Sent for News Papers...Public Comment From August 20 to September 21,

2015

Completed Area Name: PROJECT WIDE Completed Sub Area Name: Not reported

Completed Document Type: Removal Action Completion Report

Completed Date: 03/29/2016
Comments: Not reported

Completed Area Name: PROJECT WIDE
Completed Sub Area Name: Not reported
Completed Document Type: Fieldwork
Completed Date: 12/31/2015

Direction Distance

Elevation Site Database(s) EPA ID Number

## FREMONT HIGH SCHOOL (Continued)

S113804689

**EDR ID Number** 

Comments: Area 3 RAW Field Implementation is completed. DTSC is waiting for the

Area 3 RACR.

Completed Area Name: PROJECT WIDE Completed Sub Area Name: Not reported

Completed Document Type: Annual Oversight Cost Estimate

Completed Date: 09/08/2014
Comments: Not reported

Completed Area Name: PROJECT WIDE Completed Sub Area Name: Not reported

Completed Document Type: Annual Oversight Cost Estimate

Completed Date: 09/22/2015

Comments: Annual Cost Estimate emailed and mailed to LAUSD.

Completed Area Name: PROJECT WIDE Completed Sub Area Name: Not reported

Completed Document Type: Annual Oversight Cost Estimate

Completed Date: 09/15/2016

Comments: Annual Cost Estimates Letter, dated 9/15/16, sent to LAUSD.

Completed Area Name: PROJECT WIDE Completed Sub Area Name: Not reported

Completed Document Type: CEQA - Initial Study/ Neg. Declaration

Completed Date: 08/13/2015 Comments: As Final

Completed Area Name: PROJECT WIDE Completed Sub Area Name: Not reported

Completed Document Type: CEQA - Initial Study/ Neg. Declaration

Completed Date: 10/05/2015 Comments: Not reported

Completed Area Name: PROJECT WIDE Completed Sub Area Name: Not reported

Completed Document Type: School Cleanup Agreement

Completed Date: 06/17/2013

Comments: On June 17, 2013, an amended Master School Cleanup Agreement was

fully executed to include this project on the List of Proposed School

Sites of the Agreement.

Completed Area Name: PROJECT WIDE
Completed Sub Area Name: Not reported
Completed Date: 07/31/2015
Comments: Not reported

Completed Area Name: PROJECT WIDE
Completed Sub Area Name: Not reported
Completed Document Type: Pre-HARP Form
Completed Date: 07/18/2014
Comments: Not reported

Future Area Name: Not reported Future Sub Area Name: Not reported Future Document Type: Not reported Future Due Date: Not reported

Direction Distance

Elevation Site Database(s) EPA ID Number

## FREMONT HIGH SCHOOL (Continued)

S113804689

**EDR ID Number** 

Schedule Area Name: PROJECT WIDE Schedule Sub Area Name: Not reported

Schedule Document Type: Removal Action Completion Report

Schedule Due Date: 06/13/2016
Schedule Revised Date: 07/13/2017
Schedule Area Name: PROJECT WIDE
Schedule Sub Area Name: Not reported
Schedule Document Type: Land Use Restriction

Schedule Due Date: 04/22/2016 Schedule Revised Date: 03/07/2017

#### NPDES:

Npdes Number:
Region:
Regulatory Measure Id:
Not reported
Not reported
Not reported
Not reported
4
Regulatory Measure Id:
Order No:
Not reported
Not reported
Not reported

Regulatory Measure Type: Construction Place Id: Not reported WDID: 4 19C367347 Program Type: Not reported Adoption Date Of Regulatory Measure: Not reported Effective Date Of Regulatory Measure: Not reported Expiration Date Of Regulatory Measure: Not reported Termination Date Of Regulatory Measure: Not reported Discharge Name: Not reported Discharge Address: Not reported Discharge City: Not reported Discharge State: Not reported Discharge Zip: Not reported RECEIVED DATE: 7/30/2013 PROCESSED DATE: 8/6/2013 STATUS CODE NAME: Active 8/6/2013 STATUS DATE: PLACE SIZE: 10.61 PLACE SIZE UNIT: Acres **FACILITY CONTACT NAME:** Michael Lee **FACILITY CONTACT TITLE:** Design Manager

FACILITY CONTACT EMAIL: michael.x.lee@lausd.net

OPERATOR NAME: Los Angeles Unified School District

213-820-0546

Not reported

**OPERATOR ADDRESS:** 333 S Beaudry Ave OPERATOR CITY: Los Angeles California **OPERATOR STATE: OPERATOR ZIP:** 90017 **OPERATOR CONTACT NAME:** Michael Lee **OPERATOR CONTACT TITLE:** Design Manager **OPERATOR CONTACT PHONE:** 213-820-0546 OPERATOR CONTACT PHONE EXT: Not reported

FACILITY CONTACT PHONE: FACILITY CONTACT PHONE EXT:

OPERATOR CONTACT EMAIL: michael.x.lee@lausd.net

OPERATOR TYPE: State Agency

DEVELOPER NAME: Pinner Construction Company Inc

DEVELOPER ADDRESS: 1255 S Lewis St DEVELOPER CITY: Anaheim California

Map ID MAP FINDINGS
Direction

Distance Elevation Site

Site Database(s) EPA ID Number

## FREMONT HIGH SCHOOL (Continued)

S113804689

**EDR ID Number** 

DEVELOPER ZIP: 92805
DEVELOPER CONTACT NAME: Huey Nguyen

DEVELOPER CONTACT TITLE: Not reported

CONSTYPE LINEAR UTILITY IND: N
EMERGENCY PHONE NO: Not reported

EMERGENCY PHONE EXT: Not reported

CONSTYPE ABOVE GROUND IND:

CONSTYPE BELOW GROUND IND:

CONSTYPE CABLE LINE IND:

CONSTYPE COMM LINE IND:

CONSTYPE COMMERTIAL IND:

CONSTYPE ELECTRICAL LINE IND:

CONSTYPE GAS LINE IND:

N

CONSTYPE INDUSTRIAL IND:

N

CONSTYPE OTHER DESRIPTION: Not reported

CONSTYPE OTHER IND: N
CONSTYPE RECONS IND: Y
CONSTYPE RESIDENTIAL IND: N
CONSTYPE TRANSPORT IND: N

CONSTYPE UTILITY DESCRIPTION: Not reported

CONSTYPE UTILITY IND: N
CONSTYPE WATER SEWER IND: N
DIR DISCHARGE USWATER IND: N

RECEIVING WATER NAME:

CERTIFIER NAME:

CERTIFIER TITLE:

CERTIFICATION DATE:

PRIMARY SIC:

SECONDARY SIC:

Talal Balaa

Not reported

30-JUL-13

Not reported

Not reported

Not reported

Not reported

Not reported

TERTIARY SIC:

Not reported

Npdes Number: CAS000002
Facility Status: Active
Agency Id: 0
Region: 4
Regulatory Measure Id: 427437

Order No: 2009-0009-DWQ

Regulatory Measure Type: Enrollee Place Id: Not reported WDID: 4 19C367347 Program Type: Construction Adoption Date Of Regulatory Measure: Not reported Effective Date Of Regulatory Measure: 08/06/2013 **Expiration Date Of Regulatory Measure:** Not reported Termination Date Of Regulatory Measure: Not reported

Discharge Name: Los Angeles Unified School District

Discharge Address: 333 S Beaudry Ave Discharge City: Los Angeles Discharge State: California Discharge Zip: 90017 RECEIVED DATE: Not reported PROCESSED DATE: Not reported STATUS CODE NAME: Not reported STATUS DATE: Not reported PLACE SIZE: Not reported PLACE SIZE UNIT: Not reported FACILITY CONTACT NAME: Not reported

Map ID MAP FINDINGS
Direction

Distance EDR ID Number
Elevation Site EDR ID Number
Database(s) EPA ID Number

FREMONT HIGH SCHOOL (Continued)

S113804689

**FACILITY CONTACT TITLE:** Not reported FACILITY CONTACT PHONE: Not reported FACILITY CONTACT PHONE EXT: Not reported **FACILITY CONTACT EMAIL:** Not reported **OPERATOR NAME** Not reported **OPERATOR ADDRESS:** Not reported OPERATOR CITY: Not reported Not reported **OPERATOR STATE: OPERATOR ZIP:** Not reported **OPERATOR CONTACT NAME:** Not reported **OPERATOR CONTACT TITLE:** Not reported **OPERATOR CONTACT PHONE:** Not reported OPERATOR CONTACT PHONE EXT: Not reported **OPERATOR CONTACT EMAIL:** Not reported **OPERATOR TYPE:** Not reported **DEVELOPER NAME:** Not reported **DEVELOPER ADDRESS:** Not reported DEVELOPER CITY: Not reported **DEVELOPER STATE:** Not reported **DEVELOPER ZIP:** Not reported **DEVELOPER CONTACT NAME:** Not reported Not reported **DEVELOPER CONTACT TITLE:** CONSTYPE LINEAR UTILITY IND: Not reported **EMERGENCY PHONE NO:** Not reported **EMERGENCY PHONE EXT:** Not reported CONSTYPE ABOVE GROUND IND: Not reported CONSTYPE BELOW GROUND IND: Not reported CONSTYPE CABLE LINE IND: Not reported CONSTYPE COMM LINE IND: Not reported CONSTYPE COMMERTIAL IND: Not reported CONSTYPE ELECTRICAL LINE IND: Not reported CONSTYPE GAS LINE IND: Not reported CONSTYPE INDUSTRIAL IND: Not reported CONSTYPE OTHER DESRIPTION: Not reported CONSTYPE OTHER IND: Not reported CONSTYPE RECONS IND: Not reported CONSTYPE RESIDENTIAL IND: Not reported CONSTYPE TRANSPORT IND: Not reported CONSTYPE UTILITY DESCRIPTION: Not reported CONSTYPE UTILITY IND: Not reported Not reported CONSTYPE WATER SEWER IND: DIR DISCHARGE USWATER IND: Not reported RECEIVING WATER NAME: Not reported Not reported **CERTIFIER NAME:** Not reported **CERTIFIER TITLE: CERTIFICATION DATE:** Not reported PRIMARY SIC: Not reported SECONDARY SIC: Not reported TERTIARY SIC: Not reported

Direction Distance

Distance Elevation Site EDR ID Number Database(s) EPA ID Number

25 NATIONAL SANDBLASTING CO INC ENVIROSTOR S102860884
NNW 7101 S MCKINLEY AVENUE N/A

1/2-1 0.513 mi. 2708 ft.

Relative: ENVIROSTOR:

HigherFacility ID:19350405Status:No Further ActionActual:Status Date:12/01/1985151 ft.Site Code:Not reported

LOS ANGELES, CA 90001

Site Code: Not reported
Site Type: Historical
Site Type Detailed: \* Historical
Acres: Not reported
NPL: NO

Regulatory Agencies: NONE SPECIFIED NONE SPECIFIED NONE SPECIFIED Not reported Supervisor: \* Mmonroy Cleanup Cypress

Assembly: 59 Senate: 30

Special Program: \* Site Char & Assess Grant (CERCLA 104)

Restricted Use: NO
Site Mgmt Req: NONE SPECIFIED
Funding: Not reported
Latitude: 33.97577
Longitude: -118.2617

APN: NONE SPECIFIED Past Use: SAND BLASTING

Potential COC: NONE SPECIFIED No Contaminants found

Confirmed COC: 31000-NO Potential Description: NMA

Alias Name: CLOTHING MFG (QUEST 3/83)

Alias Type: Alternate Name

Alias Name: MISSION WATER CO (QUEST 3/83)

Alias Type: Alternate Name
Alias Name: CAD028564862

Alias Type: EPA Identification Number

Alias Name: 19350405

Alias Type: Envirostor ID Number

Completed Info:

Completed Area Name: PROJECT WIDE
Completed Sub Area Name: Not reported
Completed Document Type: \* Discovery
Completed Date: \* 02/24/1983

Comments: FACILITY IDENTIFIED LA CHAM OF COMM BUS DIR 1969-70

Completed Area Name: PROJECT WIDE
Completed Sub Area Name: Not reported
Completed Document Type: Site Screening
Completed Date: 10/25/1994

Comments: Database verification project confirms NFA for DTSC.

Completed Area Name: PROJECT WIDE Completed Sub Area Name: Not reported

Completed Document Type: Preliminary Assessment Report

Completed Date: 12/01/1985

Comments: SOURCE ACT: SANDBLASTING & SHOT PEENING ALLOYS OF

Direction Distance

**EDR ID Number** Elevation Site Database(s) **EPA ID Number** 

#### NATIONAL SANDBLASTING CO INC (Continued)

S102860884

STEEL, STAINLESS, ALUM & TITANIM YR OF OPER: 1968 TO PRESENT. FAC TYPE: BAG HOUSE FOR DUST CONTROL. WASTE: SAND/ MATLS IN ROLL OFF BOXES & DISP(NON-HZD) SUBMIT TO EPA PRELIM ASSESS DONE CERCLA 104

Future Area Name: Not reported Not reported Future Sub Area Name: Not reported Future Document Type: Future Due Date: Not reported Schedule Area Name: Not reported Schedule Sub Area Name: Not reported Schedule Document Type: Not reported Schedule Due Date: Not reported Schedule Revised Date: Not reported

26 **GRAYBILL METAL POLISHING** SEMS-ARCHIVE 1000360790 CAD981450760 ΝE **1245 E FLORENCE AVE** RCRA-SQG

1/2-1 LOS ANGELES, CA 90001 **ENVIROSTOR** 0.569 mi. ICIS **FINDS** 3003 ft. **ECHO** Relative: **HAZNET** 

Higher LOS ANGELES CO. HMS **WDS** Actual:

149 ft. SEMS-ARCHIVE:

> 903489 Site ID: EPA ID: CAD981450760

Federal Facility: Ν

NPL: Not on the NPL

Non NPL Status: NFRAP-Site does not qualify for the NPL based on existing information

Following information was gathered from the prior CERCLIS update completed in 10/2013:

0903489 Site ID:

Federal Facility: Not a Federal Facility NPL Status: Not on the NPL

Non NPL Status: NFRAP-Site does not qualify for the NPL based on existing information

**CERCLIS-NFRAP Site Contact Details:** 

Contact Sequence ID: 13288713.00000 Person ID: 13003854.00000

Contact Sequence ID: 13294308.00000 Person ID: 13003858.00000

Contact Sequence ID: 13300166.00000 Person ID: 13004003.00000

CERCLIS-NFRAP Site Alias Name(s):

Alias Name: GRAYBILL METAL POLISHING

Alias Address: Not reported

CA

CERCLIS-NFRAP Assessment History:

Action: DISCOVERY

Date Started: // Date Completed: 11/01/87

Direction Distance

Elevation Site Database(s) **EPA ID Number** 

## **GRAYBILL METAL POLISHING (Continued)**

1000360790

**EDR ID Number** 

Priority Level: Not reported

**ARCHIVE SITE** Action:

Date Started: Date Completed: 11/14/88 Priority Level: Not reported

Action: PRELIMINARY ASSESSMENT

Date Started: 11 Date Completed: 11/14/88

Priority Level: NFRAP-Site does not qualify for the NPL based on existing information

RCRA-SQG:

Date form received by agency: 09/01/1996

Facility name: **GRAYBILL METAL POLISHING** Facility address: 1245 E FLORENCE AVE

LOS ANGELES, CA 90001

EPA ID: CAD981450760 Contact: Not reported Contact address: Not reported Not reported

US

Contact country: Contact telephone: Not reported

Contact email: Not reported

EPA Region:

Land type: Facility is not located on Indian land. Additional information is not known.

Small Small Quantity Generator Classification:

Description: Handler: generates more than 100 and less than 1000 kg of hazardous

waste during any calendar month and accumulates less than 6000 kg of hazardous waste at any time; or generates 100 kg or less of hazardous waste during any calendar month, and accumulates more than 1000 kg of

hazardous waste at any time

Owner/Operator Summary:

NOT REQUIRED Owner/operator name: Owner/operator address: **NOT REQUIRED** 

NOT REQUIRED, ME 99999

Owner/operator country: Not reported Owner/operator telephone: (415) 555-1212 Legal status: Private Owner/Operator Type: Operator Owner/Op start date: Not reported Owner/Op end date: Not reported

FORREST GRAYBILL Owner/operator name: Owner/operator address: **NOT REQUIRED** 

NOT REQUIRED, ME 99999

Owner/operator country: Not reported Owner/operator telephone: (415) 555-1212 Legal status: Private Owner/Operator Type: Owner Owner/Op start date: Not reported Owner/Op end date: Not reported

Handler Activities Summary:

U.S. importer of hazardous waste:

Direction Distance

**EDR ID Number** Elevation Site Database(s) **EPA ID Number** 

## **GRAYBILL METAL POLISHING (Continued)**

1000360790

Mixed waste (haz. and radioactive): Recycler of hazardous waste: No Transporter of hazardous waste: No Treater, storer or disposer of HW: No Underground injection activity: No On-site burner exemption: No Furnace exemption: No Used oil fuel burner: Nο Used oil processor: No User oil refiner: No Used oil fuel marketer to burner: No Used oil Specification marketer: No Used oil transfer facility: No Used oil transporter: No

**Historical Generators:** 

Date form received by agency: 03/04/1986

**GRAYBILL METAL POLISHING** Site name: Classification: Large Quantity Generator

Facility Has Received Notices of Violations:

Regulation violated: Not reported Area of violation: Generators - General

Date violation determined: 10/18/2005 Date achieved compliance: 06/07/2006 Violation lead agency: State

Enforcement action: WRITTEN INFORMAL

Enforcement action date: 10/18/2005 Enf. disposition status: Not reported Enf. disp. status date: Not reported Enforcement lead agency: State

Proposed penalty amount: Not reported Final penalty amount: Not reported Not reported Paid penalty amount:

Regulation violated: Not reported

Area of violation: Generators - Records/Reporting

Date violation determined: 10/18/2005 Date achieved compliance: 06/07/2006 Violation lead agency: State

WRITTEN INFORMAL Enforcement action:

Enforcement action date: 10/18/2005 Enf. disposition status: Not reported Enf. disp. status date: Not reported Enforcement lead agency: State

Proposed penalty amount: Not reported Final penalty amount: Not reported Paid penalty amount: Not reported

Regulation violated: Not reported Area of violation: Generators - General

Date violation determined: 10/18/2005 06/07/2006 Date achieved compliance: Violation lead agency: State

INITIAL 3008(A) COMPLIANCE Enforcement action:

Enforcement action date: 04/07/2006

Direction Distance

Elevation Site Database(s) EPA ID Number

# **GRAYBILL METAL POLISHING (Continued)**

1000360790

**EDR ID Number** 

Enf. disposition status: Not reported Enf. disp. status date: Not reported Enforcement lead agency: State Proposed penalty amount: Not reported Final penalty amount: Not reported Paid penalty amount: Not reported

Regulation violated: Not reported
Area of violation: Generators - General

Date violation determined: 10/18/2005 Date achieved compliance: 06/07/2006 Violation lead agency: State Enforcement action: Not reported Enforcement action date: Not reported Enf. disposition status: Not reported Enf. disp. status date: Not reported Enforcement lead agency: Not reported Proposed penalty amount: Not reported Final penalty amount: Not reported Paid penalty amount: Not reported

**Evaluation Action Summary:** 

Evaluation date: 06/07/2006

Evaluation: NOT A SIGNIFICANT NON-COMPLIER

Area of violation:

Date achieved compliance:

Evaluation lead agency:

Not reported

Not reported

State

Evaluation date: 10/18/2005

Evaluation: SIGNIFICANT NON-COMPLIER

Area of violation:

Date achieved compliance:

Evaluation lead agency:

Not reported

Not reported

State

Evaluation date: 10/18/2005

Evaluation: COMPLIANCE EVALUATION INSPECTION ON-SITE

Area of violation: Generators - Records/Reporting

Date achieved compliance: 06/07/2006 Evaluation lead agency: State

Evaluation date: 10/18/2005

Evaluation: COMPLIANCE EVALUATION INSPECTION ON-SITE

Area of violation: Generators - General

Date achieved compliance: 06/07/2006 Evaluation lead agency: State

Evaluation date: 03/19/2002

Evaluation: COMPLIANCE EVALUATION INSPECTION ON-SITE

Area of violation:

Date achieved compliance:

Evaluation lead agency:

Not reported
Not reported
State

**ENVIROSTOR:** 

Facility ID: 19340525

Status: Refer: Other Agency
Status Date: 08/15/1995
Site Code: Not reported

Direction Distance

Elevation Site Database(s) EPA ID Number

## **GRAYBILL METAL POLISHING (Continued)**

1000360790

**EDR ID Number** 

Site Type: Historical
Site Type Detailed: \* Historical
Acres: Not reported
NPL: NO

Regulatory Agencies: NONE SPECIFIED Lead Agency: NONE SPECIFIED Program Manager: Not reported Supervisor: \* Mmonroy

Division Branch: Cleanup Chatsworth

Assembly: 59
Senate: 33
Special Program: \* CERC2
Restricted Use: NO

Site Mgmt Req: NONE SPECIFIED
Funding: Not reported
Latitude: 33.97509
Longitude: -118.2526
APN: 6010016028
Past Use: NONE SPECIFIED

Potential COC: \* LIQUIDS WITH PH <= 2 \* Metals - Sludge \* ACID SOLUTION 2>PH WITH

METALS \* OTHER INORGANIC SOLID WASTE

Confirmed COC: NONE SPECIFIED Potential Description: NONE SPECIFIED

Alias Name: GRAY BILLS METAL POLISHING

Alias Type: Alternate Name
Alias Name: 6010016028
Alias Type: APN
Alias Name: CAD981450760

Alias Name. CAD901450760

Alias Type: EPA Identification Number

Alias Name: 110002711441 Alias Type: EPA (FRS #) Alias Name: 19340525

Alias Type: Envirostor ID Number

Completed Info:

Completed Area Name: PROJECT WIDE
Completed Sub Area Name: Not reported
Completed Document Type: \* Discovery
Completed Date: \* 10/22/1982

Comments: FACILITY IDENTIFIED L.A. CHAM OF COMM BUS DIR 1966

Completed Area Name: PROJECT WIDE
Completed Sub Area Name: Not reported
Completed Document Type: Site Screening
Completed Date: 08/16/1994

Comments: Site screening conducted. No evidence of contamination, refer to

County because of generator status.

Completed Area Name: PROJECT WIDE Completed Sub Area Name: Not reported

Completed Document Type: Preliminary Assessment Report

Completed Date: 10/12/1987

Comments: PRELIM ASSESS DONE SURFACE IMPOUNDMENT DETERMINED TO BE A CLARIFIER;

NO KNOWN CONTAMINATION; RE- CEIVES REGULAR INSPECTIONS BY COUNTY

HEALTH, THEREFORE, REFERRED TO COUNTY HEALTH

Completed Area Name: PROJECT WIDE Completed Sub Area Name: Not reported

Direction Distance

**EDR ID Number** Elevation Site Database(s) **EPA ID Number** 

#### **GRAYBILL METAL POLISHING (Continued)**

1000360790

Completed Document Type: Site Screening Completed Date: 12/18/1986

SITE SCREENING DONE PA RATIONALE: NEED ANOTHER FACILITY DRIVE-BY AND Comments:

FILE SEARCH FOR MORE INFO.

Future Area Name: Not reported Not reported Future Sub Area Name: Future Document Type: Not reported Future Due Date: Not reported Schedule Area Name: Not reported Schedule Sub Area Name: Not reported Not reported Schedule Document Type: Schedule Due Date: Not reported Schedule Revised Date: Not reported

Facility ID: 71003824

Inactive - Action Required Status:

Status Date: 02/08/2013 Site Code: Not reported **Tiered Permit** Site Type: Site Type Detailed: Tiered Permit

Acres: 1 NPL: NO Regulatory Agencies: **HWMP HWMP** Lead Agency:

Program Manager: Johnson Abraham Supervisor: Shahir Haddad

Division Branch: Southern California Schools & Brownfields Outreach

Assembly: 59 Senate: 33 Special Program:

Not reported

Restricted Use: NO

Site Mamt Reg: NONE SPECIFIED Funding: Not reported 33.97492 Latitude: -118.2527 Longitude:

APN: NONE SPECIFIED

Past Use: METAL PLATING - CHROME, METAL PLATING - OTHER

Potential COC: Arsenic Lead Confirmed COC: Arsenic Lead

Potential Description: SOIL

Alias Name: CAD981450760

Alias Type: **EPA Identification Number** 

Alias Name: 110002711441 Alias Type: EPA (FRS#) Alias Name: 71003824

Alias Type: **Envirostor ID Number** 

Completed Info:

Completed Area Name: PROJECT WIDE Completed Sub Area Name: Not reported

Completed Document Type: Site Inspections/Visit (Non LUR)

Completed Date: 04/07/2006 Comments: Not reported

PROJECT WIDE Completed Area Name: Completed Sub Area Name: Not reported Completed Document Type: Other

Direction Distance

Elevation Site Database(s) **EPA ID Number** 

#### **GRAYBILL METAL POLISHING (Continued)**

1000360790

**EDR ID Number** 

Completed Date: 12/13/2006

Comments: Inspection report sent on 12/13/2006

Future Area Name: Not reported Future Sub Area Name: Not reported Not reported Future Document Type: Not reported Future Due Date: Not reported Schedule Area Name: Schedule Sub Area Name: Not reported Schedule Document Type: Not reported Schedule Due Date: Not reported Not reported Schedule Revised Date:

ICIS:

Enforcement Action ID: 09-2006-0126 FRS ID: 110002711441 Action Name: **Graybill Plating** 

Facility Name: **GRAYBILL METAL POLISHING** Facility Address: 1245 EAST FLORENCE AVENUE LOS ANGELES, CA 90001

Enforcement Action Type: CERCLA 106 AO For Resp Action/Imm Haz

Facility County: LOS ANGELES

Program System Acronym: ICIS

Enforcement Action Forum Desc: Administrative - Formal

EA Type Code: 106 Facility SIC Code: 3471 Federal Facility ID: Not reported Latitude in Decimal Degrees: 33.974756 Longitude in Decimal Degrees: -118.253074 Permit Type Desc: Not reported Program System Acronym: 600002272 Facility NAICS Code: Not reported Tribal Land Code: Not reported

Facility Name: **GRAYBILL METAL POLISHING** Address: 1245 E FLORENCE AVE

Tribal Indicator: Ν Fed Facility: No NAIC Code: Not reported SIC Code: 3471

Facility Name: **GRAYBILL METAL POLISHING** 1245 E FLORENCE AVE Address:

Tribal Indicator: Ν Fed Facility: No

NAIC Code: Not reported SIC Code: 3471

**GRAYBILL METAL POLISHING** Facility Name: Address: 1245 E FLORENCE AVE

Tribal Indicator: Ν Fed Facility: No

NAIC Code: Not reported

SIC Code: 3471

**GRAYBILL METAL POLISHING** Facility Name:

Direction Distance Elevation

tance EDR ID Number vation Site Database(s) EPA ID Number

## **GRAYBILL METAL POLISHING (Continued)**

1000360790

Address: 1245 E FLORENCE AVE

Tribal Indicator: N Fed Facility: No

NAIC Code: Not reported SIC Code: 3471

FINDS:

Registry ID: 110002711441

Environmental Interest/Information System

California Hazardous Waste Tracking System - Datamart (HWTS-DATAMART) provides California with information on hazardous waste shipments for generators, transporters, and treatment, storage, and disposal facilities.

RCRAInfo is a national information system that supports the Resource Conservation and Recovery Act (RCRA) program through the tracking of events and activities related to facilities that generate, transport, and treat, store, or dispose of hazardous waste. RCRAInfo allows RCRA program staff to track the notification, permit, compliance, and corrective action activities required under RCRA.

SUPERFUND (NON-NPL)

#### STATE MASTER

ICIS (Integrated Compliance Information System) is the Integrated Compliance Information System and provides a database that, when complete, will contain integrated Enforcement and Compliance information across most of EPA's programs. The vision for ICIS is to replace EPA's independent databases that contain Enforcement data with a single repository for that information. Currently, ICIS contains all Federal Administrative and Judicial enforcement actions. This information is maintained in ICIS by EPA in the Regional offices and it Headquarters. A future release of ICIS will replace the Permit Compliance System (PCS) which supports the NPDES and will integrate that information with Federal actions already in the system. ICIS also has the capability to track other activities occurring in the Region that support Compliance and Enforcement programs. These include; Incident Tracking, Compliance Assistance, and Compliance Monitoring.

<u>Click this hyperlink</u> while viewing on your computer to access additional FINDS: detail in the EDR Site Report.

ECHO:

Envid: 1000360790 Registry ID: 110002711441

DFR URL: http://echo.epa.gov/detailed-facility-report?fid=110002711441

HAZNET:

envid: 1000360790 Year: 2004

GEPAID: CAD981450760

Contact: STEVE GRAYBILL/PRESIDENT

Direction Distance

Elevation Site Database(s) EPA ID Number

## **GRAYBILL METAL POLISHING (Continued)**

1000360790

**EDR ID Number** 

Telephone: 2135858575 Mailing Name: Not reported

Mailing Address: 1245 E FLORENCE AVE
Mailing City,St,Zip: LOS ANGELES, CA 900012432

Gen County: Not reported
TSD EPA ID: CAD008488025
TSD County: Not reported

Waste Category: Liquids with pH <= 2 with metals

Disposal Method: Recycler
Tons: 0.45
Cat Decode: Not reported
Method Decode: Not reported
Facility County: Los Angeles

envid: 1000360790 Year: 2003

GEPAID: CAD981450760

Contact: STEVE GRAYBILL/PRESIDENT

Telephone: 2135858575 Mailing Name: Not reported

Mailing Address: 1245 E FLORENCE AVE
Mailing City,St,Zip: LOS ANGELES, CA 900012432

Gen County: Not reported
TSD EPA ID: CAD097030993
TSD County: Not reported

Waste Category: Liquids with chromium (VI) >= 500 Mg./L

Disposal Method: Recycler
Tons: 1.45
Cat Decode: Not reported
Method Decode: Not reported
Facility County: Los Angeles

envid: 1000360790 Year: 2003

GEPAID: CAD981450760

Contact: STEVE GRAYBILL/PRESIDENT

Telephone: 2135858575 Mailing Name: Not reported

Mailing Address: 1245 E FLORENCE AVE
Mailing City,St,Zip: LOS ANGELES, CA 900012432

Gen County: Not reported
TSD EPA ID: AZT050010685
TSD County: Not reported

Waste Category: Liquids with cyanides >= 1,000 Mg./L

Disposal Method: Recycler Tons: 0.05

Cat Decode: Not reported Method Decode: Not reported Facility County: Los Angeles

envid: 1000360790 Year: 2003

GEPAID: CAD981450760

Contact: STEVE GRAYBILL/PRESIDENT

Telephone: 2135858575 Mailing Name: Not reported

Mailing Address: 1245 E FLORENCE AVE

Direction Distance

**EDR ID Number** Elevation Site Database(s) **EPA ID Number** 

## **GRAYBILL METAL POLISHING (Continued)**

1000360790

Mailing City,St,Zip: LOS ANGELES, CA 900012432

Not reported Gen County: TSD EPA ID: CAD097030993 TSD County: Not reported

Waste Category: Liquids with pH <= 2 with metals

Disposal Method: Treatment, Tank

Tons: 0.22

Not reported Cat Decode: Method Decode: Not reported Facility County: Los Angeles

1000360790 envid: Year: 2003

GEPAID: CAD981450760

STEVE GRAYBILL/PRESIDENT Contact:

Telephone: 2135858575 Mailing Name: Not reported

Mailing Address: 1245 E FLORENCE AVE Mailing City, St, Zip: LOS ANGELES, CA 900012432

Gen County: Not reported CAD097030993 TSD EPA ID: TSD County: Not reported

Waste Category: Other inorganic solid waste

Disposal Method: Disposal, Other Tons: 0.33

Cat Decode: Not reported Method Decode: Not reported Facility County: Los Angeles

> Click this hyperlink while viewing on your computer to access 48 additional CA\_HAZNET: record(s) in the EDR Site Report.

#### LOS ANGELES CO. HMS:

Region: LA Permit Category: S

Facility Id: 001783-045141

Facility Type: S6 Facility Status: Closed Area: 29 Permit Number: CGI011226 Permit Status: Closed

Region: LA Permit Category: I

001783-I01858 Facility Id:

Facility Type: 01 Facility Status: Closed Area: 29 Permit Number: 000005426 Permit Status: Closed

Region: LA Permit Category: S

Facility Id: 033349-058910

Facility Type: S5 Facility Status: Closed Area: 29

Direction Distance

**EDR ID Number** Elevation Site **EPA ID Number** Database(s)

#### **GRAYBILL METAL POLISHING (Continued)**

1000360790

Permit Number: 000806769 Permit Status: Closed

WDS:

Facility ID: 4 191011226

Other - Does not fall into the category of Municipal/Domestic, Facility Type:

Industrial, Agricultural or Solid Waste (Class I, II or III)

Facility Status: Active - Any facility with a continuous or seasonal discharge that is

under Waste Discharge Requirements.

NPDES Number: CAS000001 The 1st 2 characters designate the state. The remaining 7

are assigned by the Regional Board

Subregion:

Facility Telephone: Not reported Facility Contact: Not reported

Agency Name: AMERICAN ELECTRO PLATING

Agency Address: Not reported

Agency City, St, Zip:

Agency Contact: Not reported Agency Telephone: Not reported Agency Type: Private SIC Code: Λ

SIC Code 2: Not reported Primary Waste Type: Not reported Primary Waste: Not reported Waste Type2: Not reported Waste2: Not reported Primary Waste Type: Not reported Secondary Waste: Not reported Secondary Waste Type: Not reported

Design Flow: 0 Baseline Flow:

Reclamation: No reclamation requirements associated with this facility.

POTW: The facility is not a POTW.

Minor Threat to Water Quality. A violation of a regional board order Treat To Water:

should cause a relatively minor impairment of beneficial uses compared to a major or minor threat. Not: All nurds without a TTWQ will be considered a minor threat to water quality unless coded at a higher Level. A Zero (0) may be used to code those NURDS that are found to

represent no threat to water quality.

Category C - Facilities having no waste treatment systems, such as Complexity:

> cooling water dischargers or thosewho must comply through best management practices, facilities with passive waste treatment and disposal systems, such as septic systems with subsurface disposal, or dischargers having waste storage systems with land disposal such as

dairy waste ponds.

F27 **GENERAL ELECTRIC - ENDURA** NNW **6900 STANFORD AVENUE** 

LOS ANGELES, CA 90001 1/2-1

0.615 mi.

3246 ft. Site 1 of 2 in cluster F

**ENVIROSTOR:** Relative:

19340735 Facility ID: Higher

Status: Inactive - Action Required

Actual: Status Date: 04/26/2016 151 ft. Site Code: 301776

U001560121

N/A

**ENVIROSTOR** 

**HIST UST** 

**VCP** 

Direction Distance

**EDR ID Number** Elevation Site Database(s) **EPA ID Number** 

#### **GENERAL ELECTRIC - ENDURA (Continued)**

U001560121

Site Type: Voluntary Cleanup Voluntary Cleanup Site Type Detailed:

Acres: 1.84 NPL: NO Regulatory Agencies: **SMBRP SMBRP** Lead Agency: Program Manager: Not reported Philip Chandler Supervisor: Division Branch: Cleanup Chatsworth

Assembly: 30 Senate:

Special Program: Polanco Redevelopment MOA

Restricted Use: NO

Site Mgmt Req: NONE SPECIFIED Funding: Responsible Party

Latitude: 33.97726 Longitude: -118.2625

APN: 6007-016-014, 6007016014

Past Use: ELECTRIC GENERATION/SUBSTATION, MANUFACTURING - OTHER, TRANSFORMER

**REPAIR** 

Potential COC: Benzene Lead Polynuclear aromatic hydrocarbons (PAHs TPH-diesel

TPH-gas Lead Polychlorinated biphenyls (PCBs Polynuclear aromatic

hydrocarbons (PAHs TPH-diesel TPH-gas

Confirmed COC: Not reported

OTH, SOIL, OTH, SOIL Potential Description:

Alias Name: **ENDURA METAL PRODUCTS (FORMERLY)** 

Alias Type: Alternate Name Alias Name: **GENERAL ELECTRIC** Alias Type: Alternate Name Alias Name: 6007-016-014 Alias Type: APN

Alias Name: 6007016014 Alias Type: APN

Alias Name: CAD980816144

**EPA Identification Number** Alias Type:

CAD982505083 Alias Name:

**EPA Identification Number** Alias Type:

Alias Name: 110033619788 Alias Type: EPA (FRS#) Alias Name: P33067 **PCode** Alias Type: Alias Name: 301300

Alias Type: Project Code (Site Code)

Alias Name: 301776

Project Code (Site Code) Alias Type:

Alias Name: 19340735

Alias Type: **Envirostor ID Number** 

Completed Info:

Completed Area Name: PROJECT WIDE Completed Sub Area Name: Not reported Completed Document Type: Correspondence Completed Date: 10/18/2002

DTSC grated a three week extension for submittal of the Site Comments:

Characterization Work Plan

Completed Area Name: PROJECT WIDE Completed Sub Area Name: Not reported

Direction Distance

Elevation Site Database(s) EPA ID Number

## **GENERAL ELECTRIC - ENDURA (Continued)**

U001560121

**EDR ID Number** 

Completed Document Type: Annual Oversight Cost Estimate

Completed Date: 10/29/2009

Comments: Letter issued on 10/29/2009

Completed Area Name: PROJECT WIDE Completed Sub Area Name: Not reported

Completed Document Type: CEQA - Initial Study/ Environmental Impact Report

Completed Date: 05/01/2007

Comments: Document prepared for The Community Redevelopment Agency of the City

of Los Angeles

Completed Area Name: PROJECT WIDE
Completed Sub Area Name: Not reported
Completed Document Type: Litigation Support
Completed Date: 11/14/2002

Comments: Summary by Activity Letter was issued on November 14, 2002

Completed Area Name: PROJECT WIDE
Completed Sub Area Name: Not reported
Completed Document Type: Correspondence
Completed Date: 04/29/2016

Comments: Letter issued on 4/29/2016

Completed Area Name: PROJECT WIDE
Completed Sub Area Name: Not reported
Completed Document Type: Correspondence
Completed Date: 09/17/2001

Comments: SCS Engineers Correspondence issued on 9/17/2001

Completed Area Name: PROJECT WIDE
Completed Sub Area Name: Not reported
Completed Document Type: Pre-HARP Form
Completed Date: 10/20/2005

Comments: Presite Visit Form signed on 10/20/2005

Completed Area Name: PROJECT WIDE
Completed Sub Area Name: Not reported
Completed Document Type: Correspondence
Completed Date: 08/08/2003
Comments: Not reported

Completed Area Name: PROJECT WIDE
Completed Sub Area Name: Not reported
Completed Document Type: Correspondence
Completed Date: 04/19/2016

Comments: Email sent by GE on 4/19/2016 indicated that field mobilization to

conduct the excavation according to Remedial Design and

Implementation Plan will commence on the week of May 9th, 2016

Completed Area Name: PROJECT WIDE
Completed Sub Area Name: Not reported
Completed Document Type: Correspondence
Completed Date: 10/22/2001

Comments: Based on review of document Completion Report for Demolition,

Disposal and New Site Improvements at the General Electric Company, June 5, 2001 Work Plan for the investigation of the subject site was redrafted to more accurately reflect the proposed sampling locations

Direction Distance

Elevation Site Database(s) EPA ID Number

#### **GENERAL ELECTRIC - ENDURA (Continued)**

U001560121

**EDR ID Number** 

with respect to former and current features of the property.

Completed Area Name: PROJECT WIDE
Completed Sub Area Name: Not reported
Completed Document Type: Site Screening
Completed Date: 02/20/1990

Comments: SITE SCREENING DONE EPA LEAD ON GENERAL ELECTRIC COMPANY EPA WILL

REACTIVATE GENERAL ELECTRIC FILE; NO FURTHER ACTION FOR ENDURA

Completed Area Name: PROJECT WIDE
Completed Sub Area Name: Not reported
Completed Document Type: Site Screening
Completed Date: 11/16/1988

Comments: SITE SCREENING DONE SITE IS CURRENTLY ON THE BEP; DHS WILL CONTINUE

TO WORK WITH GE TO CLEANUP THE SITE, INCLUDING THE PCB CONTAMINATION

Completed Area Name: PROJECT WIDE
Completed Sub Area Name: Not reported
Completed Document Type: Site Screening
Completed Date: 03/22/1988

Comments: REASSESSMENT OF PA DONE BY E&E RECOMMENDS NFA UNDER CERCLA for EPA

DUE TO INSUFFICIENT SCORE FOR NPL INCLUSION.

Completed Area Name: PROJECT WIDE
Completed Sub Area Name: Not reported
Completed Document Type: Technical Workplan
Completed Date: 03/25/2004

Comments: DTSC has determined that the response to comments satisfactorily

addresses the concerns detailed in our January 8, 2003 letter.DTSC approves the proposed workplan,provided that the comments are

addressed prior to the field work.

Completed Area Name: PROJECT WIDE Completed Sub Area Name: Not reported

Completed Document Type: Preliminary Endangerment Assessment Report

Completed Date: 02/05/2001 Comments: Not reported

Completed Area Name: PROJECT WIDE
Completed Sub Area Name: Not reported
Completed Document Type: Phase 1
Completed Date: 06/01/1999
Comments: Not reported

Completed Area Name: PROJECT WIDE
Completed Sub Area Name: Not reported
Completed Document Type: Community Profile
Completed Date: 10/04/2001
Comments: Not reported

Completed Area Name: PROJECT WIDE
Completed Sub Area Name: Not reported
Completed Document Type: Monitoring Report
Completed Date: 04/26/2007

Comments: DTSC File Room does not a review/approval letter of the subject

report.

Direction Distance

Elevation Site Database(s) EPA ID Number

#### **GENERAL ELECTRIC - ENDURA (Continued)**

U001560121

**EDR ID Number** 

Completed Area Name: PROJECT WIDE
Completed Sub Area Name: Not reported
Completed Document Type: Monitoring Report
Completed Date: 07/30/2007

Comments: DTSC File Room does not a review/approval letter of the subject

report.

Completed Area Name: PROJECT WIDE
Completed Sub Area Name: Not reported
Completed Document Type: Monitoring Report
Completed Date: 11/01/2007

Comments: DTSC File Room does not a review/approval letter of the subject

report.

Completed Area Name: PROJECT WIDE
Completed Sub Area Name: Not reported
Completed Document Type: Monitoring Report
Completed Date: 01/25/2008

Comments: DTSC File Room does not a review/approval letter of the subject

report.

Completed Area Name: PROJECT WIDE
Completed Sub Area Name: Not reported
Completed Document Type: Monitoring Report
Completed Date: 07/24/2008

Comments: DTSC File Room does not a review/approval letter of the subject

report.

Completed Area Name: PROJECT WIDE Completed Sub Area Name: Not reported

Completed Document Type: Site Characterization Workplan

Completed Date: 03/25/2004 Comments: Not reported

Completed Area Name: PROJECT WIDE
Completed Sub Area Name: Not reported
Completed Document Type: Technical Report
Completed Date: 08/08/2003
Comments: Not reported

Completed Area Name: PROJECT WIDE
Completed Sub Area Name: Not reported
Completed Document Type: Technical Report
Completed Date: 10/31/2003

Comments: File room does not have a review letter of submitted documents

Completed Area Name: PROJECT WIDE
Completed Sub Area Name: Not reported
Completed Document Type: Technical Report
Completed Date: 09/29/2004

Comments: File room does not have a review letter of submitted technical

memorandum

Completed Area Name: PROJECT WIDE
Completed Sub Area Name: Not reported
Completed Document Type: Technical Workplan
Completed Date: 06/02/2004

Direction Distance

Elevation Site Database(s) EPA ID Number

#### **GENERAL ELECTRIC - ENDURA (Continued)**

U001560121

**EDR ID Number** 

Comments: File Room does not have an approval letter of the Work Plan Addendum.

Completed Area Name: PROJECT WIDE
Completed Sub Area Name: Not reported
Completed Document Type: Pre-HARP Form
Completed Date: 03/11/2004

Comments: HARP Presite visit form signed on 10/20/2005

Completed Area Name: PROJECT WIDE
Completed Sub Area Name: Not reported
Completed Document Type: Polanco Agreement
Completed Date: 12/07/2005
Comments: Not reported

Completed Area Name: PROJECT WIDE Completed Sub Area Name: Not reported

Completed Document Type: Preliminary Endangerment Assessment Workplan

Completed Date: 07/23/2001 Comments: Not reported

Completed Area Name: PROJECT WIDE
Completed Sub Area Name: Not reported
Completed Document Type: Technical Report
Completed Date: 10/02/2002
Comments: Not reported

Completed Area Name: PROJECT WIDE Completed Sub Area Name: Not reported

Completed Document Type: Remedial Investigation Report

Completed Date: 04/17/2007

Comments: "Deep Soil & Groundwater Investigation Report OU-2" was approved.

Completed Area Name: PROJECT WIDE Completed Sub Area Name: Not reported

Completed Document Type: Pilot Study/Treatability Workplan

Completed Date: 10/20/2006

Comments: Response to comments and notification letter sent by RP is uploaded.

Completed Area Name: PROJECT WIDE Completed Sub Area Name: Not reported

Completed Document Type: Remedial Design - Preliminary/Intermediate

Completed Date: 08/01/2008
Comments: Report approved.

Completed Area Name: PROJECT WIDE Completed Sub Area Name: Not reported

Completed Document Type: Remedial Investigation Report

Completed Date: 11/19/2008

Comments: DTSC File room does not have a approval letter of Site

Characterization Report, however, according to URS' Response To Comments Letter of September 19, 2007, it appears that DTSC HERD

concerns (Letter of April 11, 2007) were addressed

Completed Area Name: PROJECT WIDE Completed Sub Area Name: Not reported

Completed Document Type: Site Characterization Workplan

Completed Date: 10/18/2005

Direction Distance

Elevation Site Database(s) EPA ID Number

## **GENERAL ELECTRIC - ENDURA (Continued)**

U001560121

**EDR ID Number** 

Comments: Final Addendum Work Plan includes site background information and a

Field Sampling Plan for the proposed investigation activities

Completed Area Name: PROJECT WIDE
Completed Sub Area Name: Not reported
Completed Document Type: Technical Report
Completed Date: 10/02/2002
Comments: Not reported

Completed Area Name: PROJECT WIDE Completed Sub Area Name: Not reported

Completed Document Type: Remedial Action Implementation Workplan

Completed Date: 11/19/2008
Comments: Not reported

Completed Area Name: PROJECT WIDE
Completed Sub Area Name: Not reported
Completed Document Type: Technical Report
Completed Date: 04/17/1987

Comments: DTSC file room does not have a document approving submitted report

Completed Area Name: PROJECT WIDE
Completed Sub Area Name: Not reported
Completed Document Type: Technical Report
Completed Date: 11/01/1993

Comments: DTSC file room does not have a document approving submitted report

Completed Area Name: PROJECT WIDE Completed Sub Area Name: Not reported

Completed Document Type: Amendment - Order/Agreement

Completed Date: 01/11/2007 Comments: Not reported

Completed Area Name: PROJECT WIDE
Completed Sub Area Name: Not reported
Completed Document Type: Litigation Support
Completed Date: 07/05/2006

Comments: Letter issued on July 5, 2006 regarding invoice numbers 05SM2228

(January 26, 2006) and 05SM2621 (May 8, 2006)

Completed Area Name: PROJECT WIDE
Completed Sub Area Name: Not reported
Completed Document Type: Correspondence
Completed Date: 12/14/2006

Comments: Letter issued by URS addressing DTSC GSU request for Groundwater

Monitoring

Completed Area Name: PROJECT WIDE Completed Sub Area Name: Not reported

Completed Document Type: CEQA - Initial Study/ Neg. Declaration

Completed Date: 06/19/2007

Comments: Initial Study/Environmental Assessment report was reviewed and

comments were emailed to Mr. Weissmen from City of Los Angeles Community Development Department during the public review period.

Future Area Name: Not reported Future Sub Area Name: Not reported

Direction Distance

Elevation Site Database(s) EPA ID Number

## **GENERAL ELECTRIC - ENDURA (Continued)**

U001560121

**EDR ID Number** 

Future Document Type: Not reported
Future Due Date: Not reported
Schedule Area Name: Not reported
Schedule Sub Area Name: Not reported
Schedule Document Type: Not reported
Schedule Due Date: Not reported
Schedule Revised Date: Not reported

VCP:

Facility ID: 19340735
Site Type: Voluntary Cleanup
Site Type Detail: Voluntary Cleanup
Site Mgmt. Req.: NONE SPECIFIED

Acres: 1.84
National Priorities List: NO
Cleanup Oversight Agencies: SMBRP
Lead Agency: SMBRP

Lead Agency Description: DTSC - Site Cleanup Program

Project Manager: Not reported
Supervisor: Philip Chandler
Division Branch: Cleanup Chatsworth

 Site Code:
 301776

 Assembly:
 59

 Senate:
 30

Special Programs Code: Polanco Redevelopment MOA Status: Polanco Redevelopment MOA Inactive - Action Required

Status Date: 04/26/2016 Restricted Use: NO

Funding: Responsible Party
Lat/Long: 33.97726 / -118.2625
APN: 6007-016-014, 6007016014

Past Use: ELECTRIC GENERATION/SUBSTATION, MANUFACTURING - OTHER, TRANSFORMER

REPAIR

Potential COC: 30003, 30013, 30019, 30024, 30025, 30013, 30018, 30019, 30024, 30025

Confirmed COC:

Potential Description: OTH, SOIL, OTH, SOIL

Alias Name: ENDURA METAL PRODUCTS (FORMERLY)

Alias Type: Alternate Name
Alias Name: GENERAL ELECTRIC
Alias Type: Alternate Name
Alias Name: 6007-016-014

 Alias Type:
 APN

 Alias Name:
 6007016014

 Alias Type:
 APN

Alias Name: CAD980816144

Alias Type: EPA Identification Number

Alias Name: CAD982505083

Alias Type: EPA Identification Number

 Alias Name:
 110033619788

 Alias Type:
 EPA (FRS #)

 Alias Name:
 P33067

 Alias Type:
 PCode

 Alias Name:
 301300

Alias Type: Project Code (Site Code)

Alias Name: 301776

Alias Type: Project Code (Site Code)

Alias Name: 19340735

Direction Distance

**EDR ID Number** Elevation Site Database(s) **EPA ID Number** 

#### **GENERAL ELECTRIC - ENDURA (Continued)**

U001560121

Alias Type: **Envirostor ID Number** 

Completed Info:

PROJECT WIDE Completed Area Name: Completed Sub Area Name: Not reported Completed Document Type: Correspondence Completed Date: 10/18/2002

Comments: DTSC grated a three week extension for submittal of the Site

Characterization Work Plan

Completed Area Name: PROJECT WIDE Completed Sub Area Name: Not reported

Completed Document Type: Annual Oversight Cost Estimate

Completed Date: 10/29/2009

Comments: Letter issued on 10/29/2009

Completed Area Name: PROJECT WIDE Completed Sub Area Name: Not reported

Completed Document Type: CEQA - Initial Study/ Environmental Impact Report

Completed Date: 05/01/2007

Comments: Document prepared for The Community Redevelopment Agency of the City

of Los Angeles

Completed Area Name: PROJECT WIDE Completed Sub Area Name: Not reported Completed Document Type: Litigation Support Completed Date: 11/14/2002

Comments: Summary by Activity Letter was issued on November 14, 2002

Completed Area Name: PROJECT WIDE Completed Sub Area Name: Not reported Completed Document Type: Correspondence Completed Date: 04/29/2016

Comments: Letter issued on 4/29/2016

Completed Area Name: PROJECT WIDE Completed Sub Area Name: Not reported Completed Document Type: Correspondence Completed Date: 09/17/2001

Comments: SCS Engineers Correspondence issued on 9/17/2001

PROJECT WIDE Completed Area Name: Completed Sub Area Name: Not reported Completed Document Type: Pre-HARP Form Completed Date: 10/20/2005

Comments: Presite Visit Form signed on 10/20/2005

Completed Area Name: PROJECT WIDE Completed Sub Area Name: Not reported Completed Document Type: Correspondence Completed Date: 08/08/2003 Comments: Not reported

PROJECT WIDE Completed Area Name: Completed Sub Area Name: Not reported Completed Document Type: Correspondence Completed Date: 04/19/2016

Email sent by GE on 4/19/2016 indicated that field mobilization to Comments:

Distance

Elevation Site Database(s) EPA ID Number

## **GENERAL ELECTRIC - ENDURA (Continued)**

U001560121

**EDR ID Number** 

conduct the excavation according to Remedial Design and Implementation Plan will commence on the week of May 9th, 2016

Completed Area Name: PROJECT WIDE
Completed Sub Area Name: Not reported
Completed Document Type: Correspondence
Completed Date: 10/22/2001

Comments: Based on review of document Completion Report for Demolition,

Disposal and New Site Improvements at the General Electric Company, June 5, 2001 Work Plan for the investigation of the subject site was redrafted to more accurately reflect the proposed sampling locations

with respect to former and current features of the property.

Completed Area Name: PROJECT WIDE
Completed Sub Area Name: Not reported
Completed Document Type: Site Screening
Completed Date: 02/20/1990

Comments: SITE SCREENING DONE EPA LEAD ON GENERAL ELECTRIC COMPANY EPA WILL

REACTIVATE GENERAL ELECTRIC FILE; NO FURTHER ACTION FOR ENDURA

Completed Area Name: PROJECT WIDE
Completed Sub Area Name: Not reported
Completed Document Type: Site Screening
Completed Date: 11/16/1988

Comments: SITE SCREENING DONE SITE IS CURRENTLY ON THE BEP; DHS WILL CONTINUE

TO WORK WITH GE TO CLEANUP THE SITE, INCLUDING THE PCB CONTAMINATION

Completed Area Name: PROJECT WIDE
Completed Sub Area Name: Not reported
Completed Document Type: Site Screening
Completed Date: 03/22/1988

Comments: REASSESSMENT OF PA DONE BY E&E RECOMMENDS NFA UNDER CERCLA for EPA

DUE TO INSUFFICIENT SCORE FOR NPL INCLUSION.

Completed Area Name: PROJECT WIDE
Completed Sub Area Name: Not reported
Completed Document Type: Technical Workplan
Completed Date: 03/25/2004

Comments: DTSC has determined that the response to comments satisfactorily

addresses the concerns detailed in our January 8, 2003 letter.DTSC approves the proposed workplan, provided that the comments are

addressed prior to the field work.

Completed Area Name: PROJECT WIDE Completed Sub Area Name: Not reported

Completed Document Type: Preliminary Endangerment Assessment Report

Completed Date: 02/05/2001 Comments: Not reported

Completed Area Name: PROJECT WIDE
Completed Sub Area Name: Not reported
Completed Document Type: Phase 1
Completed Date: 06/01/1999
Comments: Not reported

Completed Area Name: PROJECT WIDE Completed Sub Area Name: Not reported

Direction Distance

**EDR ID Number** Elevation Site Database(s) **EPA ID Number** 

#### **GENERAL ELECTRIC - ENDURA (Continued)**

U001560121

Community Profile Completed Document Type: Completed Date: 10/04/2001 Comments: Not reported

Completed Area Name: PROJECT WIDE Completed Sub Area Name: Not reported Completed Document Type: Monitoring Report Completed Date: 04/26/2007

Comments: DTSC File Room does not a review/approval letter of the subject

report.

Completed Area Name: PROJECT WIDE Completed Sub Area Name: Not reported Completed Document Type: Monitoring Report Completed Date: 07/30/2007

Comments: DTSC File Room does not a review/approval letter of the subject

report.

Completed Area Name: PROJECT WIDE Completed Sub Area Name: Not reported Monitoring Report Completed Document Type: Completed Date: 11/01/2007

Comments: DTSC File Room does not a review/approval letter of the subject

report.

Completed Area Name: PROJECT WIDE Completed Sub Area Name: Not reported Completed Document Type: Monitoring Report Completed Date: 01/25/2008

Comments: DTSC File Room does not a review/approval letter of the subject

report.

Completed Area Name: **PROJECT WIDE** Completed Sub Area Name: Not reported Completed Document Type: Monitoring Report Completed Date: 07/24/2008

Comments: DTSC File Room does not a review/approval letter of the subject

report.

Completed Area Name: PROJECT WIDE Completed Sub Area Name: Not reported

Completed Document Type: Site Characterization Workplan

Completed Date: 03/25/2004 Comments: Not reported

PROJECT WIDE Completed Area Name: Completed Sub Area Name: Not reported Completed Document Type: **Technical Report** Completed Date: 08/08/2003 Comments: Not reported

Completed Area Name: PROJECT WIDE Completed Sub Area Name: Not reported Completed Document Type: **Technical Report** Completed Date: 10/31/2003

Comments: File room does not have a review letter of submitted documents

Direction Distance

Elevation Site Database(s) EPA ID Number

#### **GENERAL ELECTRIC - ENDURA (Continued)**

U001560121

**EDR ID Number** 

Completed Area Name: PROJECT WIDE
Completed Sub Area Name: Not reported
Completed Document Type: Technical Report
Completed Date: 09/29/2004

Comments: File room does not have a review letter of submitted technical

memorandum

Completed Area Name: PROJECT WIDE
Completed Sub Area Name: Not reported
Completed Document Type: Technical Workplan
Completed Date: 06/02/2004

Comments: File Room does not have an approval letter of the Work Plan Addendum.

Completed Area Name: PROJECT WIDE
Completed Sub Area Name: Not reported
Completed Document Type: Pre-HARP Form
Completed Date: 03/11/2004

Comments: HARP Presite visit form signed on 10/20/2005

Completed Area Name: PROJECT WIDE
Completed Sub Area Name: Not reported
Completed Document Type: Polanco Agreement
Completed Date: 12/07/2005
Comments: Not reported

Completed Area Name: PROJECT WIDE Completed Sub Area Name: Not reported

Completed Document Type: Preliminary Endangerment Assessment Workplan

Completed Date: 07/23/2001 Comments: Not reported

Completed Area Name: PROJECT WIDE
Completed Sub Area Name: Not reported
Completed Document Type: Technical Report
Completed Date: 10/02/2002
Comments: Not reported

Completed Area Name: PROJECT WIDE Completed Sub Area Name: Not reported

Completed Document Type: Remedial Investigation Report

Completed Date: 04/17/2007

Comments: "Deep Soil & Groundwater Investigation Report OU-2" was approved.

Completed Area Name: PROJECT WIDE Completed Sub Area Name: Not reported

Completed Document Type: Pilot Study/Treatability Workplan

Completed Date: 10/20/2006

Comments: Response to comments and notification letter sent by RP is uploaded.

Completed Area Name: PROJECT WIDE Completed Sub Area Name: Not reported

Completed Document Type: Remedial Design - Preliminary/Intermediate

Completed Date: 08/01/2008
Comments: Report approved.

Completed Area Name: PROJECT WIDE Completed Sub Area Name: Not reported

Direction Distance

Elevation Site Database(s) EPA ID Number

## **GENERAL ELECTRIC - ENDURA (Continued)**

U001560121

**EDR ID Number** 

Completed Document Type: Remedial Investigation Report

Completed Date: 11/19/2008

Comments: DTSC File room does not have a approval letter of Site

Characterization Report, however, according to URS' Response To Comments Letter of September 19, 2007, it appears that DTSC HERD

concerns (Letter of April 11, 2007) were addressed

Completed Area Name: PROJECT WIDE Completed Sub Area Name: Not reported

Completed Document Type: Site Characterization Workplan

Completed Date: 10/18/2005

Comments: Final Addendum Work Plan includes site background information and a

Field Sampling Plan for the proposed investigation activities

Completed Area Name: PROJECT WIDE
Completed Sub Area Name: Not reported
Completed Document Type: Technical Report
Completed Date: 10/02/2002
Comments: Not reported

Completed Area Name: PROJECT WIDE Completed Sub Area Name: Not reported

Completed Document Type: Remedial Action Implementation Workplan

Completed Date: 11/19/2008 Comments: Not reported

Completed Area Name: PROJECT WIDE
Completed Sub Area Name: Not reported
Completed Document Type: Technical Report
Completed Date: 04/17/1987

Comments: DTSC file room does not have a document approving submitted report

Completed Area Name: PROJECT WIDE
Completed Sub Area Name: Not reported
Completed Document Type: Technical Report
Completed Date: 11/01/1993

Comments: DTSC file room does not have a document approving submitted report

Completed Area Name: PROJECT WIDE Completed Sub Area Name: Not reported

Completed Document Type: Amendment - Order/Agreement

Completed Date: 01/11/2007 Comments: 01/11/2007

Completed Area Name: PROJECT WIDE
Completed Sub Area Name: Not reported
Completed Document Type: Litigation Support
Completed Date: 07/05/2006

Comments: Letter issued on July 5, 2006 regarding invoice numbers 05SM2228

(January 26, 2006) and 05SM2621 (May 8, 2006)

Completed Area Name: PROJECT WIDE
Completed Sub Area Name: Not reported
Completed Document Type: Correspondence
Completed Date: 12/14/2006

Comments: Letter issued by URS addressing DTSC GSU request for Groundwater

Monitoring

Direction Distance

Elevation Site Database(s) EPA ID Number

#### **GENERAL ELECTRIC - ENDURA (Continued)**

U001560121

**EDR ID Number** 

Completed Area Name: PROJECT WIDE Completed Sub Area Name: Not reported

Completed Document Type: CEQA - Initial Study/ Neg. Declaration

Completed Date: 06/19/2007

Comments: Initial Study/Environmental Assessment report was reviewed and

comments were emailed to Mr. Weissmen from City of Los Angeles Community Development Department during the public review period.

Future Area Name: Not reported Future Sub Area Name: Not reported Not reported Future Document Type: Not reported Future Due Date: Not reported Schedule Area Name: Schedule Sub Area Name: Not reported Schedule Document Type: Not reported Schedule Due Date: Not reported Schedule Revised Date: Not reported

HIST UST:

File Number: Not reported URL: Not reported Region: STATE 500000067752

Facility Type: Other

Other Type: UNUSED REPAIR SHOP

Contact Name: Not reported Telephone: 5183852440

Owner Name: GENERAL ELECTRIC COMPANY, REAL
Owner Address: 1 RIVER ROAD, BUILDING 36-206
Owner City, St, Zip: SCHNENECTADY, NY 12345

Total Tanks: 0010

Tank Num: 001 Container Num: 1

Year Installed:

Tank Capacity:

00000000

Tank Used for:

Type of Fuel:

Container Construction Thickness:

Leak Detection:

None

Tank Num: 002 Container Num: 2

Year Installed:

Tank Capacity:

O0000000

Tank Used for:

Type of Fuel:

Container Construction Thickness:

Leak Detection:

Not reported

None

Tank Num: 003 Container Num: 3

Year Installed:

Tank Capacity:

00000000

Tank Used for:

Type of Fuel:

Container Construction Thickness:

Not reported

Not reported

Direction Distance Elevation

Site Database(s) **EPA ID Number** 

## **GENERAL ELECTRIC - ENDURA (Continued)**

Leak Detection: None

004 Tank Num: Container Num: 4

Year Installed: Not reported 00000000 Tank Capacity: Tank Used for: WASTE Type of Fuel: Not reported Container Construction Thickness: Not reported Leak Detection: None

005 Tank Num: Container Num:

Year Installed: Not reported 00000000 Tank Capacity: **PRODUCT** Tank Used for: 06 Type of Fuel:

Container Construction Thickness: Not reported Leak Detection: None

Tank Num: 006 Container Num: 6

Year Installed: Not reported Tank Capacity: 00000000 **PRODUCT** Tank Used for: Type of Fuel: 06

Container Construction Thickness: Not reported Leak Detection: None

Tank Num: 007 Container Num:

Not reported Year Installed: Tank Capacity: 00000000 Tank Used for: **PRODUCT** Type of Fuel: 06

Container Construction Thickness: Not reported Leak Detection: None

Tank Num: 800 Container Num: 8

Year Installed: Not reported Tank Capacity: 00000000 Tank Used for: **PRODUCT** Type of Fuel: 06

Container Construction Thickness: Not reported Leak Detection: None

Tank Num: 009 Container Num:

Year Installed: Not reported Tank Capacity: 00000000 Tank Used for: WASTE Not reported Type of Fuel: Container Construction Thickness: Not reported None

Leak Detection:

Tank Num: 010 U001560121

**EDR ID Number** 

Direction Distance

**EDR ID Number** Elevation Site Database(s) **EPA ID Number** 

**GENERAL ELECTRIC - ENDURA (Continued)** 

U001560121

Container Num: 10

Not reported Year Installed: Tank Capacity: 00000000 Tank Used for: **PRODUCT** Type of Fuel: DIESEL Container Construction Thickness: Not reported Leak Detection: None

**GENERAL ELECTRIC, (FORMERLY ENDURA)** F28

CA BOND EXP. PLAN \$100833511

N/A

NNW **6900 STANFORD AVENUE** LOS ANGELES, CA 90001 1/2-1

0.615 mi.

3246 ft. Site 2 of 2 in cluster F CA BOND EXP. PLAN: Relative:

Reponsible Party: BACKLOG SITE CLEANUP PLANNING REPORT Higher

Project Revenue Source Company: Not reported Actual: Project Revenue Source Addr: Not reported 151 ft. Project Revenue Source City, St, Zip: Not reported

> Project Revenue Source Desc: This site is projected for cleanup funded by responsible parties, with

reimbursement to DHS for staff and related costs. However, if the responsible parties fail to provide funding for cleanup, another funding source will need

to be established.

Site Description: The facility was formerly used by General Electric to repair and reprocess

> transformers. Endura Metals used the site to manufacture stainless steel kitchen and restaurant cabinets and tables. This site was listed as Endura

Metals in the January, 1987 Expenditure Plan.

Hazardous Waste Desc: Polychlorinated biphenyls (PCBs) and polychlorinated dibenzofurans (PCDFs) were

found at elevated levels at the site.

Threat To Public Health & Env:

Site Activity Status:

The primary threat to the public and environment is through direct contact.

The County Health Department has requested DHS assistance at the site. General Electric has offered to conduct additional characterization but has refused to enter into an enforceable agreement. DHS requested General Electric to conduct

fence repairs in October, 1988 to limit site access.

STUART IRONSIDES ENVIROSTOR \$106797554 **6815 MCKINLEY AVE** North N/A

1/2-1 0.660 mi. 3483 ft.

29

**ENVIROSTOR:** Relative:

Facility ID: 19000035 Higher

LOS ANGELES, CA 90001

Status: Refer: 1248 Local Agency Actual: Status Date: 12/14/2001

153 ft. Site Code: Not reported Evaluation Site Type:

Site Type Detailed: Evaluation Acres: Not reported NPL: NO

Regulatory Agencies: NONE SPECIFIED Lead Agency: NONE SPECIFIED Program Manager: Not reported

Supervisor: Referred - Not Assigned Division Branch: Cleanup Cypress

52 Assembly:

Direction Distance

**EDR ID Number** Elevation Site Database(s) **EPA ID Number** 

#### STUART IRONSIDES (Continued)

S106797554

Senate: Not reported Not reported Special Program:

Restricted Use: NO

Site Mgmt Req: NONE SPECIFIED Funding: Not Applicable

Latitude: Longitude: 0

APN: NONE SPECIFIED Past Use: NONE SPECIFIED Potential COC: NONE SPECIFIED Confirmed COC: NONE SPECIFIED Potential Description: NONE SPECIFIED 19000035 Alias Name:

Alias Type: **Envirostor ID Number** 

Completed Info:

Completed Area Name: Not reported Completed Sub Area Name: Not reported Completed Document Type: Not reported Completed Date: Not reported Comments: Not reported

Future Area Name: Not reported Future Sub Area Name: Not reported Future Document Type: Not reported Future Due Date: Not reported Schedule Area Name: Not reported Not reported Schedule Sub Area Name: Schedule Document Type: Not reported Schedule Due Date: Not reported Schedule Revised Date: Not reported

G30 **MIRAMONTE PRIMARY CENTER** 

**HOOPER AVENUE/EAST 69TH STREET/EAST 70TH STREET** 

1/2-1 LOS ANGELES, CA 90001

0.739 mi.

NNE

3900 ft. Site 1 of 2 in cluster G

**ENVIROSTOR:** Relative:

Facility ID: 19880052 Higher Inactive - Withdrawn Status:

Actual: Status Date: 08/20/2002

153 ft. Site Code: 304114

> Site Type: School Investigation

Site Type Detailed: School Acres: 2 NPL: NO Regulatory Agencies: **SMBRP SMBRP** Lead Agency: Program Manager: Not reported Supervisor: Mark Malinowski

Division Branch: Southern California Schools & Brownfields Outreach

Assembly: 59 Senate: 33

Special Program: Not reported Restricted Use: NO

NONE SPECIFIED Site Mgmt Req: School District Funding:

**ENVIROSTOR** 

**SCH** 

S105840737

N/A

Direction Distance

**EDR ID Number** Elevation Site Database(s) **EPA ID Number** 

## **MIRAMONTE PRIMARY CENTER (Continued)**

S105840737

Latitude: 33.97749 Longitude: -118.2511

APN: NONE SPECIFIED Past Use: **RESIDENTIAL AREA** Potential COC: NONE SPECIFIED NONE SPECIFIED Confirmed COC: Potential Description: NONE SPECIFIED

Alias Name: LAUSD-MIRAMONTE PRIMARY CENTER

Alias Type: Alternate Name

Alias Name: LAUSD-MIRAMONTE PRIMARY CENTER/VCA

Alias Type: Alternate Name

LOS ANGELES UNIFIED SCHOOL DISTRICT Alias Name:

Alias Type: Alternate Name

Alias Name: MIRAMONTE PRIMARY CENTER

Alias Type: Alternate Name

Alias Name: 304019

Project Code (Site Code) Alias Type:

Alias Name: 304114

Alias Type: Project Code (Site Code)

Alias Name: 19880052

Alias Type: **Envirostor ID Number** 

Completed Info:

Completed Area Name: PROJECT WIDE Completed Sub Area Name: Not reported Completed Document Type: Phase 1 Completed Date: 02/04/2000 Comments: Not reported

Completed Area Name: PROJECT WIDE Completed Sub Area Name: Not reported

Completed Document Type: Cost Recovery Closeout Memo

Completed Date: 08/20/2002 Comments: Not reported

PROJECT WIDE Completed Area Name: Completed Sub Area Name: Not reported

Completed Document Type: **Environmental Oversight Agreement** 

Completed Date: 02/10/2000 Comments: Not reported

Future Area Name: Not reported Future Sub Area Name: Not reported Future Document Type: Not reported Future Due Date: Not reported Schedule Area Name: Not reported Schedule Sub Area Name: Not reported Schedule Document Type: Not reported Schedule Due Date: Not reported Schedule Revised Date: Not reported

#### SCH:

Facility ID: 19880052

Site Type: School Investigation

Site Type Detail: School

Site Mgmt. Req.: NONE SPECIFIED

Direction Distance

Elevation Site Database(s) EPA ID Number

# MIRAMONTE PRIMARY CENTER (Continued)

S105840737

**EDR ID Number** 

Acres: 2
National Priorities List: NO
Cleanup Oversight Agencies: SMBRP
Lead Agency: SMBRP

Lead Agency Description: DTSC - Site Cleanup Program

Project Manager: Not reported Supervisor: Mark Malinowski

Division Branch: Southern California Schools & Brownfields Outreach

 Site Code:
 304114

 Assembly:
 59

 Senate:
 33

Special Program Status: Not reported Status: Inactive - Withdrawn

Status Date: 08/20/2002

Restricted Use: NO

Funding: School District Latitude: 33.97749
Longitude: -118.2511

APN: NONE SPECIFIED
Past Use: RESIDENTIAL AREA
Potential COC: NONE SPECIFIED
Confirmed COC: NONE SPECIFIED
Potential Description: NONE SPECIFIED

Alias Name: LAUSD-MIRAMONTE PRIMARY CENTER

Alias Type: Alternate Name

Alias Name: LAUSD-MIRAMONTE PRIMARY CENTER/VCA

Alias Type: Alternate Name

Alias Name: LOS ANGELES UNIFIED SCHOOL DISTRICT

Alias Type: Alternate Name

Alias Name: MIRAMONTE PRIMARY CENTER

Alias Type: Alternate Name

Alias Name: 304019

Alias Type: Project Code (Site Code)

Alias Name: 304114

Alias Type: Project Code (Site Code)

Alias Name: 19880052

Alias Type: Envirostor ID Number

Completed Info:

Completed Area Name: PROJECT WIDE
Completed Sub Area Name: Not reported
Completed Document Type: Phase 1
Completed Date: 02/04/2000
Comments: Not reported

Completed Area Name: PROJECT WIDE Completed Sub Area Name: Not reported

Completed Document Type: Cost Recovery Closeout Memo

Completed Date: 08/20/2002 Comments: Not reported

Completed Area Name: PROJECT WIDE Completed Sub Area Name: Not reported

Completed Document Type: Environmental Oversight Agreement

Completed Date: 02/10/2000
Comments: Not reported

Future Area Name: Not reported

Direction Distance

**EDR ID Number** Elevation Site Database(s) **EPA ID Number** 

**MIRAMONTE PRIMARY CENTER (Continued)** 

S105840737

Future Sub Area Name: Not reported Future Document Type: Not reported Future Due Date: Not reported Schedule Area Name: Not reported Schedule Sub Area Name: Not reported Not reported Schedule Document Type: Not reported Schedule Due Date: Schedule Revised Date: Not reported

**GOODYEAR TIRE & RUBBER COMPANY** NNE **6701 SOUTH CENTRAL AVENUE** 

ENVIROSTOR \$101480727

N/A

1/2-1 LOS ANGELES, CA 90001

0.756 mi. 3992 ft.

31

**ENVIROSTOR:** Relative:

Higher Actual:

156 ft.

Facility ID: 19300026 Status: No Further Action 12/08/1994 Status Date: Site Code: Not reported Site Type: Historical Site Type Detailed: \* Historical

0 Acres: NPL: NO

Regulatory Agencies: NONE SPECIFIED NONE SPECIFIED Lead Agency: Program Manager: Not reported Supervisor: \* Mmonroy

Division Branch: Cleanup Chatsworth

Assembly: 59 Senate: 33

\* Site Char & Assess Grant (CERCLA 104) Special Program:

Restricted Use: NO Site Mgmt Req: NONE SPECIFIED Funding: Not reported 33.97888 Latitude: Longitude: -118.2561

NONE SPECIFIED APN:

Past Use: MANUFACTURING - OTHER

Potential COC: \* HYDROCARBON SOLVENTS \* OXYGENATED SOLVENTS \* UNSPECIFIED SOLVENT

MIXTURES Arsenic Polychlorinated biphenyls (PCBs

Confirmed COC: NONE SPECIFIED

SOIL, SV Potential Description:

UNITED STATES POST OFFICE Alias Name:

Alias Type: Alternate Name Alias Name: CAD981414345

**EPA Identification Number** Alias Type:

Alias Name: 19300026

Alias Type: **Envirostor ID Number** 

Completed Info:

PROJECT WIDE Completed Area Name: Completed Sub Area Name: Not reported Site Screening Completed Document Type: Completed Date: 12/08/1994

Comments: CalSites Validation Program confirms NFA for DTSC.

Completed Area Name: **PROJECT WIDE** 

Direction Distance

**EDR ID Number** Elevation Site Database(s) **EPA ID Number** 

#### **GOODYEAR TIRE & RUBBER COMPANY (Continued)**

S101480727

S107736473

N/A

**ENVIROSTOR** 

**SCH** 

Completed Sub Area Name: Not reported Completed Document Type: Site Screening Completed Date: 11/08/1988

Comments: Site Screening Done: DHS will conduct a Site Inspection (low

priority) to determine the extent of soil contamination and threat to

public health.

PROJECT WIDE Completed Area Name: Completed Sub Area Name: Not reported Completed Document Type: \* Discovery Completed Date: 01/05/1982

Facility Identified: LA Chamber of Commerce Bus. Dir 1958. Comments:

Future Area Name: Not reported Future Sub Area Name: Not reported Future Document Type: Not reported Not reported Future Due Date: Schedule Area Name: Not reported Schedule Sub Area Name: Not reported Schedule Document Type: Not reported Not reported Schedule Due Date: Schedule Revised Date: Not reported

**HOOPER/MIRAMONTE PRIMARY SCHOOL NO. 10** G32 NNE **68TH STREET/HOOPER AVENUE/69TH STREET** 

LOS ANGELES, CA 90001

0.766 mi.

1/2-1

4043 ft. Site 2 of 2 in cluster G

**ENVIROSTOR:** Relative:

Facility ID: Higher 19880078 Status: Inactive - Withdrawn

Actual: 03/20/2000 Status Date:

153 ft. Site Code: 304156

> Site Type: School Investigation

> > Site Type Detailed: School Acres: 2 NPL: NO Regulatory Agencies: **SMBRP** Lead Agency: **SMBRP** Program Manager: Not reported Supervisor: Mark Malinowski

Southern California Schools & Brownfields Outreach Division Branch:

Assembly: 59 Senate: 33

Special Program: Not reported

Restricted Use: NO

NONE SPECIFIED Site Mgmt Req: Funding: School District Latitude: 33.978 Longitude: -118.2520 APN: NONE SPECIFIED

Past Use: **RESIDENTIAL AREA** Potential COC: NONE SPECIFIED Confirmed COC: NONE SPECIFIED Potential Description: NONE SPECIFIED

HOOPER/MIRAMONTE PRIMARY SCHOOL #10 Alias Name:

Alias Type: Alternate Name

Direction Distance

Elevation Site Database(s) EPA ID Number

# HOOPER/MIRAMONTE PRIMARY SCHOOL NO. 10 (Continued)

S107736473

**EDR ID Number** 

Alias Name: LAUSD-HOOPER/MIRAMONTE PRIMARY #10/CDE

Alias Type: Alternate Name

Alias Name: LAUSD-HOOPER/MIRAMONTE PRIMARY #10/VCA

Alias Type: Alternate Name

Alias Name: LOS ANGELES UNIFIED SCHOOL DISTRICT

Alias Type: Alternate Name

Alias Name: 304080

Alias Type: Project Code (Site Code)

Alias Name: 304156

Alias Type: Project Code (Site Code)

Alias Name: 19880078

Alias Type: Envirostor ID Number

Completed Info:

Completed Area Name: PROJECT WIDE
Completed Sub Area Name: Not reported
Completed Document Type: Phase 1
Completed Date: 02/11/2000
Comments: Not reported

Completed Area Name: PROJECT WIDE Completed Sub Area Name: Not reported

Completed Document Type: Environmental Oversight Agreement

Completed Date: 02/10/2000 Comments: Not reported

Completed Area Name: PROJECT WIDE Completed Sub Area Name: Not reported

Completed Document Type: Cost Recovery Closeout Memo

Completed Date: 03/20/2000 Comments: Not reported

Future Area Name: Not reported Future Sub Area Name: Not reported Not reported Future Document Type: Not reported Future Due Date: Not reported Schedule Area Name: Schedule Sub Area Name: Not reported Schedule Document Type: Not reported Schedule Due Date: Not reported Schedule Revised Date: Not reported

SCH:

Facility ID: 19880078

Site Type: School Investigation

Site Type Detail: School

Site Mgmt. Req.: NONE SPECIFIED

Acres:

National Priorities List: NO
Cleanup Oversight Agencies: SMBRP
Lead Agency: SMBRP

Lead Agency Description: DTSC - Site Cleanup Program

2

Project Manager: Not reported Supervisor: Mark Malinowski

Division Branch: Southern California Schools & Brownfields Outreach

Site Code: 304156

Direction Distance

Elevation Site Database(s) EPA ID Number

# HOOPER/MIRAMONTE PRIMARY SCHOOL NO. 10 (Continued)

S107736473

**EDR ID Number** 

Assembly: 59 Senate: 33

Special Program Status: Not reported Status: Inactive - Withdrawn

Status Date: 03/20/2000

Restricted Use: NO

Funding: School District
Latitude: 33.978
Longitude: -118.2520
APN: NONE SPECIFIED
Past Use: RESIDENTIAL AREA
Potential COC: NONE SPECIFIED

Past Use: RESIDENTIAL AREA
Potential COC: NONE SPECIFIED
Confirmed COC: NONE SPECIFIED
Potential Description: NONE SPECIFIED

Alias Name: HOOPER/MIRAMONTE PRIMARY SCHOOL #10

Alias Type: Alternate Name

Alias Name: LAUSD-HOOPER/MIRAMONTE PRIMARY #10/CDE

Alias Type: Alternate Name

Alias Name: LAUSD-HOOPER/MIRAMONTE PRIMARY #10/VCA

Alias Type: Alternate Name

Alias Name: LOS ANGELES UNIFIED SCHOOL DISTRICT

Alias Type: Alternate Name

Alias Name: 304080

Alias Type: Project Code (Site Code)

Alias Name: 304156

Alias Type: Project Code (Site Code)

Alias Name: 19880078

Alias Type: Envirostor ID Number

Completed Info:

Completed Area Name: PROJECT WIDE
Completed Sub Area Name: Not reported
Completed Document Type: Phase 1
Completed Date: 02/11/2000
Comments: Not reported

Completed Area Name: PROJECT WIDE Completed Sub Area Name: Not reported

Completed Document Type: Environmental Oversight Agreement

Completed Date: 02/10/2000 Comments: Not reported

Completed Area Name: PROJECT WIDE Completed Sub Area Name: Not reported

Completed Document Type: Cost Recovery Closeout Memo

Completed Date: 03/20/2000 Comments: Not reported

Not reported Future Area Name: Not reported Future Sub Area Name: Future Document Type: Not reported Not reported Future Due Date: Schedule Area Name: Not reported Not reported Schedule Sub Area Name: Not reported Schedule Document Type: Schedule Due Date: Not reported Schedule Revised Date: Not reported

Direction Distance

**EDR ID Number** Elevation Site Database(s) **EPA ID Number** 

33 **DAVID P GOODNAM ENVIROSTOR** S101583913 North 6600 STANFORD AVE **SWEEPS UST** N/A

LOS ANGELES, CA 90001 1/2-1

0.829 mi. 4375 ft.

Actual:

**ENVIROSTOR:** Relative:

60002333 Higher Facility ID:

Status: No Action Required Status Date: 09/13/2016

157 ft. Site Code: 301749 Site Type: Evaluation Site Type Detailed: Evaluation

Acres: NO NPL: Regulatory Agencies: **SMBRP** Lead Agency: **SMBRP** 

Program Manager: Narine Aghakiant Supervisor: Javier Hinojosa Division Branch: Cleanup Chatsworth

, 59 Assembly: , 30 Senate: EPA - PASI Special Program:

Restricted Use: NO Site Mgmt Req: NONE SPECIFIED Funding: **EPA Grant** 

Latitude: 33.97943 -118.2625 Longitude:

APN: NONE SPECIFIED

Past Use: ABOVE GROUND STORAGE TANKS, VEHICLE MAINTENANCE

Potential COC: NONE SPECIFIED Confirmed COC: NONE SPECIFIED Potential Description: NONE SPECIFIED Alias Name: 301749

Alias Type: Project Code (Site Code)

Alias Name: 60002333

**Envirostor ID Number** Alias Type:

Completed Info:

Completed Area Name: **PROJECT WIDE** Completed Sub Area Name: Not reported PA/SI Site Screening Completed Document Type:

Completed Date: 06/17/2016 Comments: Not reported

Future Area Name: Not reported Future Sub Area Name: Not reported Not reported Future Document Type: Future Due Date: Not reported Schedule Area Name: Not reported Not reported Schedule Sub Area Name: Not reported Schedule Document Type: Schedule Due Date: Not reported Schedule Revised Date: Not reported

SWEEPS UST:

Status: Not reported

Comp Number: 7226

Number: Not reported **CA FID UST** 

Direction Distance

**EDR ID Number** Elevation Site Database(s) **EPA ID Number** 

**DAVID P GOODNAM (Continued)** 

S101583913

Board Of Equalization: Not reported Not reported Referral Date: Action Date: Not reported Created Date: Not reported Owner Tank Id: Not reported Not reported SWRCB Tank Id: Not reported Tank Status: Capacity: Not reported Active Date: Not reported Tank Use: Not reported STG: Not reported Not reported Content: Number Of Tanks:

CA FID UST:

19007288 Facility ID: UTNKA Regulated By: Regulated ID: Not reported Cortese Code: Not reported SIC Code: Not reported Facility Phone: 2130000000 Mail To: Not reported

Mailing Address: 6600 STANFORD AVE

Mailing Address 2: Not reported

LOS ANGELES 900010000 Mailing City, St, Zip:

Contact: Not reported Not reported Contact Phone: **DUNs Number:** Not reported NPDES Number: Not reported Not reported EPA ID: Not reported Comments: Status: Active

H34 **MITCHELL INVESTORS** RCRA-SQG 1000300369 CAT000618991 **East** 7702 MAIE AVE SLIC

1/2-1 LOS ANGELES, CA 90001

0.830 mi. **EMI** 4385 ft. Site 1 of 2 in cluster H **ENF** 

LOS ANGELES CO. HMS Relative: **HWP** 

Higher **NPDES** LA Co. Site Mitigation

Actual:

146 ft. RCRA-SQG:

Date form received by agency: 05/08/2001

Facility name: MITCHELL INVESTORS

Facility address: 7702 MAIE AVE LOS ANGELES, CA 90001

EPA ID: CAT000618991 Mailing address: 579 LAKE HURON LN

**BOULDER CITY, NE 89005** 

EDWARD WAYMIRE Contact: Contact address: 579 LAKE HURON LN

**BOULDER CITY, NE 89005** 

Contact country: US

(702) 294-0037 Contact telephone: Contact email: Not reported

UST

Direction Distance

Elevation Site Database(s) EPA ID Number

# MITCHELL INVESTORS (Continued)

1000300369

**EDR ID Number** 

EPA Region: 09 Land type: County

Classification: Small Small Quantity Generator

Description: Handler: generates more than 100 and less than 1000 kg of hazardous

waste during any calendar month and accumulates less than 6000 kg of hazardous waste at any time; or generates 100 kg or less of hazardous waste during any calendar month, and accumulates more than 1000 kg of

hazardous waste at any time

Owner/Operator Summary:

Owner/operator name: MITCHELL INVESTORS
Owner/operator address: 579 LAKE HURON LN
BOULDER CITY, NE 89005

Owner/operator country: Not reported
Owner/operator telephone: (702) 294-0037
Legal status: Private
Owner/Operator Type: Owner
Owner/Op start date: Not reported
Owner/Op end date: Not reported

#### Handler Activities Summary:

U.S. importer of hazardous waste: No Mixed waste (haz. and radioactive): No Recycler of hazardous waste: No Transporter of hazardous waste: No Treater, storer or disposer of HW: No Underground injection activity: No On-site burner exemption: No Furnace exemption: No Used oil fuel burner: No Used oil processor: No User oil refiner: No Used oil fuel marketer to burner: No Used oil Specification marketer: No Used oil transfer facility: No Used oil transporter: No

#### Historical Generators:

Date form received by agency: 05/08/2001

Site name: MITCHELL INVESTORS
Classification: Large Quantity Generator

Waste code: D002

Waste name: CORROSIVE WASTE

Date form received by agency: 09/01/1996

Site name: MITCHELL INVESTORS
Classification: Small Quantity Generator

Date form received by agency: 04/16/1990

Site name: WAYMIRE DRUM CO INC Classification: Large Quantity Generator

Facility Has Received Notices of Violations: Regulation violated: F - 262.10-12.A Map ID MAP FINDINGS
Direction

Distance

Elevation Site Database(s) EPA ID Number

#### **MITCHELL INVESTORS (Continued)**

1000300369

**EDR ID Number** 

Area of violation: Generators - General

Date violation determined: 04/12/1984
Date achieved compliance: 04/03/1986
Violation lead agency: State
Enforcement action: Not reported
Enf. disposition status: Not reported

Enf. disp. status date: Not reported Enforcement lead agency: Not reported Proposed penalty amount: Not reported Final penalty amount: Not reported Paid penalty amount: Not reported

**Evaluation Action Summary:** 

Evaluation date: 04/12/1984

Evaluation: COMPLIANCE EVALUATION INSPECTION ON-SITE

Area of violation: Generators - General

Date achieved compliance: 04/03/1986 Evaluation lead agency: State

SLIC:

Region: STATE

Facility Status:Open - InactiveStatus Date:02/03/2016Global Id:SL204AC1742

Lead Agency: LOS ANGELES RWQCB (REGION 4)

Lead Agency Case Number:Not reportedLatitude:33.9699214723709Longitude:-118.244068593918Case Type:Cleanup Program Site

Case Worker: BA

Local Agency: Not reported
RB Case Number: 0215
File Location: Regional Board

Potential Media Affected: Other Groundwater (uses other than drinking water), Soil, Soil Vapor

Potential Contaminants of Concern: Not reported

Site History: The for

The former Waymire Drum Company facility (site) is located in south Los Angeles at 7702 south Maie Avenue, approximately 5.5 miles from downtown Los Angeles. Residential houses are located adjacent to the site across Maie Avenue. The former facility served as an automated drum reconditioning and recycling facility from approximately the late 1920s to 1992, where used drums were brought in, cleaned, and re-painted for resale. Following site inspections by the California Department of Public Health (CDPH), successive environmental site investigations were conducted in 1990, 1991, 1992, 1995, 1999 and from 1999 to 2003 under the oversight of the regional board and other agencies. The site investigations indicate that the soil and

groundwater beneath the site are impacted with hazardous chemical

releases consisting of volatile organic compounds (VOCs),

semi-volatile organic compounds (SVOCs), heavy metals, petroleum

hydrocarbons, and other potential contaminants.

Click here to access the California GeoTracker records for this facility:

SLIC REG 4:

Region: 4

Facility Status: Site Assessment

Direction Distance

**EDR ID Number** Elevation Site Database(s) **EPA ID Number** 

# **MITCHELL INVESTORS (Continued)**

1000300369

SLIC: 0215 VOCs/ Substance: SSH Staff:

UST:

Facility ID:

Permitting Agency: LOS ANGELES, CITY OF

33.9712329 Latitude: Longitude: -118.2428329

EMI:

1987 Year: County Code: 19 Air Basin: SC Facility ID: 18293 Air District Name: SC SIC Code: 3412

SOUTH COAST AQMD Air District Name:

Community Health Air Pollution Info System: Not reported Consolidated Emission Reporting Rule: Not reported

Total Organic Hydrocarbon Gases Tons/Yr: 38 Reactive Organic Gases Tons/Yr: 35 Carbon Monoxide Emissions Tons/Yr: 0 NOX - Oxides of Nitrogen Tons/Yr: 2 SOX - Oxides of Sulphur Tons/Yr: 0 Particulate Matter Tons/Yr: 0 Part. Matter 10 Micrometers and Smllr Tons/Yr:0

1990 Year: County Code: 19 Air Basin: SC Facility ID: 18293 Air District Name: SC SIC Code: 3412

SOUTH COAST AQMD Air District Name:

Community Health Air Pollution Info System: Not reported Consolidated Emission Reporting Rule: Not reported

Total Organic Hydrocarbon Gases Tons/Yr: 39 Reactive Organic Gases Tons/Yr: 37 Carbon Monoxide Emissions Tons/Yr: 4 NOX - Oxides of Nitrogen Tons/Yr: 1 SOX - Oxides of Sulphur Tons/Yr: 0 Particulate Matter Tons/Yr: Part. Matter 10 Micrometers and Smllr Tons/Yr:0

Year: 1995 County Code: 19 Air Basin: SC Facility ID: 18293 Air District Name: SC SIC Code: 3412

SOUTH COAST AQMD Air District Name:

Community Health Air Pollution Info System: Not reported Consolidated Emission Reporting Rule: Not reported

Total Organic Hydrocarbon Gases Tons/Yr: 0 Reactive Organic Gases Tons/Yr: 0

Direction Distance Elevation

ance EDR ID Number vation Site Database(s) EPA ID Number

Not reported

Not reported

#### **MITCHELL INVESTORS (Continued)**

1000300369

Carbon Monoxide Emissions Tons/Yr: 0
NOX - Oxides of Nitrogen Tons/Yr: 0
SOX - Oxides of Sulphur Tons/Yr: 0
Particulate Matter Tons/Yr: 0
Part. Matter 10 Micrometers and Smllr Tons/Yr:0

ENF:

Region:

NAICS Code 3:

NAICS Desc 3:

Facility Id: 273546 Agency Name: Not reported Place Type: Discharge Source Place Subtype: Non-point Source Facility Type: Industrial Agency Type: Not reported # Of Agencies: Not reported Place Latitude: Not reported Place Longitude: Not reported SIC Code 1: Not reported SIC Desc 1: Not reported SIC Code 2: Not reported SIC Desc 2: Not reported SIC Code 3: Not reported SIC Desc 3: Not reported NAICS Code 1: Not reported NAICS Desc 1: Not reported NAICS Code 2: Not reported NAICS Desc 2: Not reported

# Of Places: 1

Source Of Facility: Enf Action Design Flow: Not reported Threat To Water Quality: Not reported Complexity: Not reported Pretreatment: Not reported Facility Waste Type: Not reported Facility Waste Type 2: Not reported Facility Waste Type 3: Not reported Facility Waste Type 4: Not reported Not reported Program: Program Category1: Not reported Program Category2: **TANKS** # Of Programs: Not reported WDID: Not reported Reg Measure Id: Not reported Reg Measure Type: Not reported Region: Not reported Not reported Order #: Npdes# CA#: Not reported Major-Minor: Not reported Npdes Type: Not reported Reclamation: Not reported Dredge Fill Fee: Not reported 301H: Not reported Application Fee Amt Received: Not reported Status: Not reported Status Date: Not reported

Direction Distance

**EDR ID Number** Elevation Site Database(s) **EPA ID Number** 

#### **MITCHELL INVESTORS (Continued)**

1000300369

Effective Date: Not reported Not reported Expiration/Review Date: Not reported Termination Date: WDR Review - Amend: Not reported WDR Review - Revise/Renew: Not reported Not reported WDR Review - Rescind: WDR Review - No Action Required: Not reported WDR Review - Pending: Not reported WDR Review - Planned: Not reported Status Enrollee: Not reported Individual/General: Not reported Fee Code: Not reported Direction/Voice: Not reported Enforcement Id(EID): 389512

Region: Order / Resolution Number: R4-2012-0110 Enforcement Action Type: Admin Civil Liability

Effective Date: 02/07/2013 Adoption/Issuance Date: 02/07/2013 Achieve Date: Not reported Termination Date: Not reported ACL Issuance Date: 06/22/2012 **EPL Issuance Date:** Not reported

Status: Active

Title: ACL R4-2012-0110 for Mitchell Investors LLC

Description: Complaint No. R4-2012-0110

Program: SLIC Latest Milestone Completion Date:

Not reported

# Of Programs1:

**Total Assessment Amount:** 107818 Initial Assessed Amount: 90515 Liability \$ Amount: 107818 Project \$ Amount: 0 Liability \$ Paid: 0 Project \$ Completed: 0 Total \$ Paid/Completed Amount: 0

Region: 4 273546 Facility Id: Not reported Agency Name: Place Type: Discharge Source Place Subtype: Non-point Source

Facility Type: Industrial Agency Type: Not reported Not reported # Of Agencies: Place Latitude: Not reported Place Longitude: Not reported SIC Code 1: Not reported SIC Desc 1: Not reported SIC Code 2: Not reported SIC Desc 2: Not reported SIC Code 3: Not reported SIC Desc 3: Not reported NAICS Code 1: Not reported NAICS Desc 1: Not reported NAICS Code 2: Not reported NAICS Desc 2: Not reported

Direction Distance

**EDR ID Number** Elevation Site Database(s) **EPA ID Number** 

#### **MITCHELL INVESTORS (Continued)**

1000300369

NAICS Code 3: Not reported Not reported NAICS Desc 3: # Of Places: Source Of Facility: **Enf Action** 

Design Flow: Not reported Threat To Water Quality: Not reported Complexity: Not reported Pretreatment: Not reported Facility Waste Type: Not reported Facility Waste Type 2: Not reported Facility Waste Type 3: Not reported Facility Waste Type 4: Not reported Program: Not reported Program Category1: Not reported Program Category2: **TANKS** # Of Programs: Not reported WDID: Not reported Reg Measure Id: Not reported Reg Measure Type: Not reported Region: Not reported Order #: Not reported Npdes# CA#: Not reported Not reported Major-Minor: Npdes Type: Not reported Reclamation: Not reported Dredge Fill Fee: Not reported 301H: Not reported Application Fee Amt Received: Not reported Status: Not reported Status Date: Not reported Effective Date: Not reported Expiration/Review Date: Not reported Termination Date: Not reported WDR Review - Amend: Not reported Not reported WDR Review - Revise/Renew: Not reported WDR Review - Rescind: WDR Review - No Action Required: Not reported WDR Review - Pending: Not reported WDR Review - Planned: Not reported Status Enrollee: Not reported Individual/General: Not reported Fee Code: Not reported Direction/Voice: Not reported 389498 Enforcement Id(EID):

Region: Order / Resolution Number: Not reported Enforcement Action Type: Notice of Violation Effective Date: 12/02/2010 Adoption/Issuance Date: 12/02/2010 Not reported Achieve Date: 12/02/2010 Termination Date: ACL Issuance Date: Not reported **EPL Issuance Date:** Not reported Status: Historical

Title: NOV 12/02/2010 for E. Waymire, Waymire Drum, R. Shahbazian, Mitchell

Investors

Description: NOV for failure to submit required technical reports in

MAP FINDINGS Map ID Direction

Distance Elevation

**EDR ID Number** Site Database(s) **EPA ID Number** 

#### **MITCHELL INVESTORS (Continued)**

1000300369

violation of CAO No. R4-2010-0095

SLIC Program: Latest Milestone Completion Date: Not reported

# Of Programs1: **Total Assessment Amount:** 0 Initial Assessed Amount: 0 Liability \$ Amount: 0 Project \$ Amount: 0 Liability \$ Paid: 0 Project \$ Completed: 0 Total \$ Paid/Completed Amount: 0

Region: Facility Id: 273546

Mitchell Investors LLC Agency Name: Place Type: Discharge Source Place Subtype: Non-point Source Facility Type: Industrial

Agency Type: **Privately-Owned Business** 

# Of Agencies:

Place Latitude: Not reported Place Longitude: Not reported SIC Code 1: Not reported SIC Desc 1: Not reported SIC Code 2: Not reported SIC Desc 2: Not reported SIC Code 3: Not reported SIC Desc 3: Not reported NAICS Code 1: Not reported NAICS Desc 1: Not reported NAICS Code 2: Not reported NAICS Desc 2: Not reported NAICS Code 3: Not reported NAICS Desc 3: Not reported

# Of Places:

Source Of Facility: Reg Meas Not reported Design Flow: Threat To Water Quality: Not reported Not reported Complexity: Pretreatment: Not reported Facility Waste Type: Not reported Facility Waste Type 2: Not reported Facility Waste Type 3: Not reported Facility Waste Type 4: Not reported Program: SLIC Program Category1: **TANKS** Program Category2: **TANKS** 

# Of Programs: WDID: 4SLIC215 Reg Measure Id: 157760 Reg Measure Type: Unregulated

Region: Order #: Not reported Npdes# CA#: Not reported Major-Minor: Not reported Npdes Type: Not reported Reclamation: Not reported

Direction Distance

**EDR ID Number** Elevation Site Database(s) **EPA ID Number** 

**MITCHELL INVESTORS (Continued)** 

1000300369

Dredge Fill Fee: Not reported Not reported 301H: Application Fee Amt Received: Not reported Status: Never Active Status Date: 03/05/2013 Effective Date: Not reported Not reported Expiration/Review Date: Termination Date: Not reported WDR Review - Amend: Not reported WDR Review - Revise/Renew: Not reported WDR Review - Rescind: Not reported WDR Review - No Action Required: Not reported WDR Review - Pending: Not reported WDR Review - Planned: Not reported

Status Enrollee: Individual/General:

Fee Code: Not reported Direction/Voice: Passive Enforcement Id(EID): 389497

Region: 4

Order / Resolution Number: R4-2010-0095

Enforcement Action Type: Clean-up and Abatement Order

Effective Date: 07/22/2010 Adoption/Issuance Date: 07/22/2010 Achieve Date: Not reported Termination Date: Not reported ACL Issuance Date: Not reported **EPL Issuance Date:** Not reported Status: Active

CAO R4-2010-0095 for E. Waymire, Waymire Drum, R. Shahbazian, Mitchell Title:

> Investors Not reported SLIC

Program: Latest Milestone Completion Date: Not reported

# Of Programs1: Total Assessment Amount: 0 Initial Assessed Amount: 0 Liability \$ Amount: 0 Project \$ Amount: 0 Liability \$ Paid: n Project \$ Completed: 0 Total \$ Paid/Completed Amount: 0

Description:

Region: Facility Id: 273546

Agency Name: Mitchell Investors LLC Place Type: Discharge Source Place Subtype: Non-point Source

Facility Type: Industrial

Agency Type: Privately-Owned Business

# Of Agencies:

Place Latitude: Not reported Not reported Place Longitude: SIC Code 1: Not reported SIC Desc 1: Not reported SIC Code 2: Not reported SIC Desc 2: Not reported

MAP FINDINGS Map ID Direction

Distance Elevation Site

Database(s) **EPA ID Number** 

# **MITCHELL INVESTORS (Continued)**

1000300369

**EDR ID Number** 

SIC Code 3: Not reported SIC Desc 3: Not reported NAICS Code 1: Not reported NAICS Desc 1: Not reported NAICS Code 2: Not reported NAICS Desc 2: Not reported NAICS Code 3: Not reported NAICS Desc 3: Not reported

# Of Places:

Source Of Facility: Reg Meas Design Flow: Not reported Not reported Threat To Water Quality: Complexity: Not reported Pretreatment: Not reported Facility Waste Type: Not reported Facility Waste Type 2: Not reported Facility Waste Type 3: Not reported Facility Waste Type 4: Not reported Program: SLIC Program Category1: **TANKS** 

Program Category2: **TANKS** # Of Programs: 1

4SLIC215 Reg Measure Id: 157760 Reg Measure Type: Unregulated

Region:

Order #: Not reported Npdes# CA#: Not reported Major-Minor: Not reported Npdes Type: Not reported Reclamation: Not reported Dredge Fill Fee: Not reported 301H: Not reported Application Fee Amt Received: Not reported Never Active Status: 03/05/2013 Status Date: Not reported Effective Date: Expiration/Review Date: Not reported Termination Date: Not reported WDR Review - Amend: Not reported

WDR Review - Revise/Renew: Not reported Not reported WDR Review - Rescind: WDR Review - No Action Required: Not reported WDR Review - Pending: Not reported WDR Review - Planned: Not reported

Status Enrollee: Ν Individual/General:

Fee Code: Not reported Direction/Voice: **Passive** 356590 Enforcement Id(EID): Region: Order / Resolution Number: NOV

Notice of Violation Enforcement Action Type: Effective Date: 10/01/2008 Adoption/Issuance Date: 10/01/2008 Not reported Achieve Date: Termination Date: 10/01/2008

Distance EDR ID Number
Elevation Site EDR ID Number
Database(s) EPA ID Number

**MITCHELL INVESTORS (Continued)** 

1000300369

ACL Issuance Date: Not reported EPL Issuance Date: Not reported Status: Historical

Title: NOV sent 10/1/08 to Mitchell Investors for overdue technical reports.

Description: NOV sent 10/1/08 to Mitchell Investors for overdue

technical reports for the former Waymire Drum Company site.

Program: SLIC
Latest Milestone Completion Date: Not reported

# Of Programs1: 1
Total Assessment Amount: 0
Initial Assessed Amount: 0
Liability \$ Amount: 0
Project \$ Amount: 0
Liability \$ Paid: 0
Project \$ Completed: 0
Total \$ Paid/Completed Amount: 0

Region: 4 Facility Id: 273546

Agency Name: Mitchell Investors LLC
Place Type: Discharge Source
Place Subtype: Non-point Source

Facility Type: Industrial

Agency Type: Privately-Owned Business

# Of Agencies:

Place Latitude: Not reported Place Longitude: Not reported SIC Code 1: Not reported SIC Desc 1: Not reported SIC Code 2: Not reported SIC Desc 2: Not reported SIC Code 3: Not reported SIC Desc 3: Not reported NAICS Code 1: Not reported Not reported NAICS Desc 1: NAICS Code 2: Not reported NAICS Desc 2: Not reported NAICS Code 3: Not reported NAICS Desc 3: Not reported

# Of Places:

Source Of Facility: Reg Meas Design Flow: Not reported Threat To Water Quality: Not reported Not reported Complexity: Pretreatment: Not reported Not reported Facility Waste Type: Facility Waste Type 2: Not reported Facility Waste Type 3: Not reported Facility Waste Type 4: Not reported Program: SLIC Program Category1: **TANKS** Program Category2: **TANKS** # Of Programs:

WDID: 4SLIC215
Reg Measure Id: 157760
Reg Measure Type: Unregulated

Region:

Direction Distance

**EDR ID Number** Elevation Site Database(s) **EPA ID Number** 

# **MITCHELL INVESTORS (Continued)**

1000300369

Order #: Not reported Npdes# CA#: Not reported Major-Minor: Not reported Npdes Type: Not reported Reclamation: Not reported Dredge Fill Fee: Not reported 301H: Not reported Not reported Application Fee Amt Received: Status: **Never Active** Status Date: 03/05/2013 Effective Date: Not reported Expiration/Review Date: Not reported Not reported Termination Date: WDR Review - Amend: Not reported Not reported WDR Review - Revise/Renew: WDR Review - Rescind: Not reported WDR Review - No Action Required: Not reported WDR Review - Pending: Not reported WDR Review - Planned: Not reported Ν

Status Enrollee: Individual/General:

Fee Code: Not reported Passive Direction/Voice: Enforcement Id(EID): 227895 Region: Order / Resolution Number: SEL

Enforcement Action Type: Staff Enforcement Letter

Effective Date: 09/12/2000 Adoption/Issuance Date: Not reported Achieve Date: 1/2/2001 Termination Date: 09/12/2000 ACL Issuance Date: Not reported **EPL Issuance Date:** Not reported Status: Historical

Enforcement - 4SLIC215 Title:

Description: Notice of Noncompliance sent 9/12/00 for 3 overdue

groundwater monitoring reports.

Program: SLIC Latest Milestone Completion Date: Not reported

# Of Programs1: 1 0 **Total Assessment Amount:** Initial Assessed Amount: 0 Liability \$ Amount: 0 Project \$ Amount: 0 Liability \$ Paid: 0 Project \$ Completed: 0 Total \$ Paid/Completed Amount:

LOS ANGELES CO. HMS:

Region: LA Permit Category: S

000044-062697 Facility Id:

Facility Type: S5 Facility Status: Permit Area: 29 000844820 Permit Number: Permit Status: Permit

Direction Distance

Elevation Site Database(s) EPA ID Number

# MITCHELL INVESTORS (Continued)

1000300369

**EDR ID Number** 

HWP:

EPA Id: CAT000618991
Cleanup Status: PROTECTIVE FILER

Latitude: 33.96994 Longitude: -118.2445

Facility Type: Historical - Non-Operating

Facility Size:

Team:

Not reported

Not reported

Supervisor:

Not reported

Not reported

Not reported

Not reported

Site Code:

Not reported

Site Code:

Sembly District:

S9

Senate District:

33

Public Information Officer: Not reported Public Information Officer: Not reported

Activities:

EPA ld: CAT000618991

Facility Type: Historical - Non-Operating

Unit Names: Not reported

Event Description: Protective Filer Status - PROTECTIVE FILER (RECEIVED)

Actual Date: 04/17/1984

EPA Id: CAT000618991

Facility Type: Historical - Non-Operating

Unit Names: Not reported

Event Description: Protective Filer Status - PROTECTIVE FILER (APPROVED)

Actual Date: 04/17/1984

NPDES:

PLACE SIZE: PLACE SIZE UNIT:

Npdes Number: Not reported Facility Status: Not reported Agency Id: Not reported Region: Regulatory Measure Id: 440423 Order No: Not reported Industrial Regulatory Measure Type: Place Id: Not reported WDID: 4 191024411 Program Type: Not reported Adoption Date Of Regulatory Measure: Not reported Effective Date Of Regulatory Measure: Not reported Expiration Date Of Regulatory Measure: Not reported Termination Date Of Regulatory Measure: 12/17/2014 Discharge Name: Not reported Discharge Address: Not reported Discharge City: Not reported Discharge State: Not reported Discharge Zip: Not reported RECEIVED DATE: 8/12/2013 PROCESSED DATE: 8/12/2013 STATUS CODE NAME: Terminated 2/9/2015 STATUS DATE:

FACILITY CONTACT NAME: Artem Artenyan

30000

SqFt

FACILITY CONTACT TITLE: Owner

Direction Distance Elevation

**EDR ID Number** Site Database(s) **EPA ID Number** 

#### **MITCHELL INVESTORS (Continued)**

1000300369

**FACILITY CONTACT PHONE:** 323-816-3214 FACILITY CONTACT PHONE EXT: Not reported FACILITY CONTACT EMAIL: Not reported **OPERATOR NAME:** Artem Artenyan **OPERATOR ADDRESS:** Not reported **OPERATOR CITY:** Not reported **OPERATOR STATE:** Not reported **OPERATOR ZIP:** Not reported **OPERATOR CONTACT NAME:** Not reported **OPERATOR CONTACT TITLE:** Not reported **OPERATOR CONTACT PHONE:** Not reported OPERATOR CONTACT PHONE EXT: Not reported **OPERATOR CONTACT EMAIL:** Not reported **OPERATOR TYPE:** Private Individual **DEVELOPER NAME:** Not reported **DEVELOPER ADDRESS:** Not reported **DEVELOPER CITY:** Not reported **DEVELOPER STATE:** California **DEVELOPER ZIP:** Not reported **DEVELOPER CONTACT NAME:** Not reported **DEVELOPER CONTACT TITLE:** Not reported Not reported CONSTYPE LINEAR UTILITY IND: **EMERGENCY PHONE NO:** Not reported **EMERGENCY PHONE EXT:** Not reported CONSTYPE ABOVE GROUND IND: Not reported CONSTYPE BELOW GROUND IND: Not reported CONSTYPE CABLE LINE IND: Not reported CONSTYPE COMM LINE IND: Not reported CONSTYPE COMMERTIAL IND: Not reported CONSTYPE ELECTRICAL LINE IND: Not reported CONSTYPE GAS LINE IND: Not reported CONSTYPE INDUSTRIAL IND: Not reported CONSTYPE OTHER DESRIPTION: Not reported CONSTYPE OTHER IND: Not reported CONSTYPE RECONS IND: Not reported CONSTYPE RESIDENTIAL IND: Not reported CONSTYPE TRANSPORT IND: Not reported CONSTYPE UTILITY DESCRIPTION: Not reported CONSTYPE UTILITY IND: Not reported Not reported CONSTYPE WATER SEWER IND: DIR DISCHARGE USWATER IND: Ν RECEIVING WATER NAME: LA River **CERTIFIER NAME:** Not reported

**CERTIFIER TITLE:** Not reported Not reported CERTIFICATION DATE:

PRIMARY SIC: 5015-Motor Vehicle Parts, Used

SECONDARY SIC: Not reported TERTIARY SIC: Not reported

CAS000001 Npdes Number: Facility Status: **Terminated** 

Agency Id: Region: Regulatory Measure Id: 440423 Order No: 97-03-DWQ Regulatory Measure Type: Enrollee Place Id: Not reported

Direction Distance Elevation

Site Database(s) EPA ID Number

# MITCHELL INVESTORS (Continued)

1000300369

**EDR ID Number** 

WDID: 4 191024411 Program Type: Industrial Adoption Date Of Regulatory Measure: Not reported Effective Date Of Regulatory Measure: 08/12/2013 **Expiration Date Of Regulatory Measure:** Not reported Termination Date Of Regulatory Measure: 12/17/2014 Discharge Name: Artem Artenyan Discharge Address: 7702 Maie Ave Discharge City: Los Angeles Discharge State: California Discharge Zip: 90001 RECEIVED DATE: Not reported PROCESSED DATE: Not reported STATUS CODE NAME: Not reported STATUS DATE: Not reported PLACE SIZE: Not reported PLACE SIZE UNIT: Not reported **FACILITY CONTACT NAME:** Not reported **FACILITY CONTACT TITLE:** Not reported **FACILITY CONTACT PHONE:** Not reported FACILITY CONTACT PHONE EXT: Not reported Not reported **FACILITY CONTACT EMAIL:** OPERATOR NAME: Not reported **OPERATOR ADDRESS:** Not reported **OPERATOR CITY:** Not reported **OPERATOR STATE:** Not reported OPERATOR ZIP: Not reported **OPERATOR CONTACT NAME:** Not reported **OPERATOR CONTACT TITLE:** Not reported **OPERATOR CONTACT PHONE:** Not reported OPERATOR CONTACT PHONE EXT: Not reported OPERATOR CONTACT EMAIL: Not reported **OPERATOR TYPE:** Not reported **DEVELOPER NAME:** Not reported **DEVELOPER ADDRESS:** Not reported DEVELOPER CITY: Not reported **DEVELOPER STATE:** Not reported **DEVELOPER ZIP:** Not reported **DEVELOPER CONTACT NAME:** Not reported **DEVELOPER CONTACT TITLE:** Not reported Not reported CONSTYPE LINEAR UTILITY IND: Not reported **EMERGENCY PHONE NO: EMERGENCY PHONE EXT:** Not reported Not reported CONSTYPE ABOVE GROUND IND: CONSTYPE BELOW GROUND IND: Not reported CONSTYPE CABLE LINE IND: Not reported CONSTYPE COMM LINE IND: Not reported CONSTYPE COMMERTIAL IND: Not reported CONSTYPE ELECTRICAL LINE IND: Not reported CONSTYPE GAS LINE IND: Not reported CONSTYPE INDUSTRIAL IND: Not reported CONSTYPE OTHER DESRIPTION: Not reported CONSTYPE OTHER IND: Not reported CONSTYPE RECONS IND: Not reported CONSTYPE RESIDENTIAL IND: Not reported CONSTYPE TRANSPORT IND: Not reported CONSTYPE UTILITY DESCRIPTION: Not reported

Direction Distance

Elevation Site Database(s) **EPA ID Number** 

**MITCHELL INVESTORS (Continued)** 

1000300369

S113179080

N/A

**ENVIROSTOR** 

**HAZNET** 

**EDR ID Number** 

CONSTYPE UTILITY IND: Not reported CONSTYPE WATER SEWER IND: Not reported DIR DISCHARGE USWATER IND: Not reported RECEIVING WATER NAME: Not reported **CERTIFIER NAME:** Not reported Not reported **CERTIFIER TITLE:** Not reported **CERTIFICATION DATE:** PRIMARY SIC: Not reported SECONDARY SIC: Not reported TERTIARY SIC: Not reported

LA Co. Site Mitigation:

Facility ID: FA0016946 Site ID: SD0010150 Jurisdiction: County Case ID: RO0010150 Abated: Yes Assigned To: LR

Entered Date: 05/11/2004 Abated Date: 09/07/1995

**WAYMIRE DRUM COMPANY INC** H35 **East** 

7702 MAIE AVENUE LOS ANGELES, CA 90001

0.830 mi.

1/2-1

4385 ft. Site 2 of 2 in cluster H

Relative: Higher

**ENVIROSTOR:** 

Facility ID: 60002332

Status: Inactive - Action Required

Actual: 146 ft.

Status Date: 09/06/2016 Site Code: 301740 Evaluation Site Type: Site Type Detailed: Evaluation Acres: 2

NPL: NO Regulatory Agencies: **SMBRP SMBRP** Lead Agency: Program Manager: Sara Vela Supervisor: Javier Hinojosa Division Branch: Cleanup Chatsworth

, 59 Assembly: Senate: , 33 Special Program: EPA - PASI

Restricted Use:

NONE SPECIFIED Site Mgmt Req: Funding: **EPA Grant** 

Latitude: 33.96984 Longitude: -118.2441

APN: NONE SPECIFIED Past Use: NONE SPECIFIED Potential COC: NONE SPECIFIED NONE SPECIFIED Confirmed COC: Potential Description: NONE SPECIFIED Alias Name: 301740

Project Code (Site Code) Alias Type:

Alias Name: 60002332

Direction Distance

**EDR ID Number** Elevation Site Database(s) **EPA ID Number** 

# **WAYMIRE DRUM COMPANY INC (Continued)**

S113179080

**Envirostor ID Number** Alias Type:

Completed Info:

PROJECT WIDE Completed Area Name: Completed Sub Area Name: Not reported Completed Document Type: PA/SI Site Screening

Completed Date: 09/20/2016 Comments: Not reported

Future Area Name: Not reported Future Sub Area Name: Not reported Future Document Type: Not reported Not reported Future Due Date: Schedule Area Name: Not reported Schedule Sub Area Name: Not reported Not reported Schedule Document Type: Not reported Schedule Due Date: Schedule Revised Date: Not reported

HAZNET:

S113179080 envid:

Year: 2012

GEPAID: CAR000214700 Contact: ALDO RIVAS Telephone: 9048169490 Mailing Name: Not reported

Mailing Address: 6900 S MCKINLEY AVE

Mailing City, St, Zip: LOS ANGELES, CA 900010000

Gen County: Los Angeles CAD982444481 TSD EPA ID: San Bernardino TSD County: Waste Category: Not reported

Disposal Method: Storage, Bulking, And/Or Transfer Off Site--No Treatment/Reovery

(H010-H129) Or (H131-H135)

12.51 Tons: Cat Decode: Not reported Method Decode: Not reported Facility County: Los Angeles

S113179080 envid:

Year: 2012

GEPAID: CAR000214700 Contact: ALDO RIVAS Telephone: 9048169490 Mailing Name: Not reported

Mailing Address: 6900 S MCKINLEY AVE Mailing City, St, Zip: LOS ANGELES, CA 900010000

Gen County: Los Angeles CAD982444481 TSD EPA ID: San Bernardino TSD County: Waste Category: Not reported

Disposal Method: Storage, Bulking, And/Or Transfer Off Site--No Treatment/Reovery

(H010-H129) Or (H131-H135)

Tons: 0.12

Cat Decode: Not reported Not reported Method Decode: Facility County: Los Angeles

Direction Distance

**EDR ID Number** Elevation Site Database(s) **EPA ID Number** 

# **WAYMIRE DRUM COMPANY INC (Continued)**

S113179080

S113000010

N/A

**ENVIROSTOR** 

**HAZNET** 

envid: S113179080

Year: 2011

CAR000214700 GEPAID: Contact: ALDO RIVAS Telephone: 9048169490 Mailing Name: Not reported Mailing Address: 7702 MAIE AVE # A

Mailing City,St,Zip: LOS ANGELES, CA 900012641

Gen County: Not reported TSD EPA ID: CAD008364432 TSD County: Not reported

Other inorganic solid waste Waste Category:

Storage, Bulking, And/Or Transfer Off Site--No Treatment/Reovery Disposal Method:

(H010-H129) Or (H131-H135)

Tons: 0.1925 Cat Decode: Not reported Method Decode: Not reported Facility County: Los Angeles

Evaluation

L & B INDUSTRIES INC. 36 **ENE 7412 MAIE AVENUE** 1/2-1 LOS ANGELES, CA 90001

0.885 mi. 4675 ft.

**ENVIROSTOR:** Relative:

Facility ID: 60002327 Higher

Status: Inactive - Action Required

Actual: Status Date: 09/06/2016 151 ft. Site Code: 301739 Site Type: Evaluation

Site Type Detailed:

3.38 Acres: NO NPL: **SMBRP** Regulatory Agencies: Lead Agency: **SMBRP** Program Manager: Sara Vela Javier Hinojosa Supervisor: Division Branch: Cleanup Chatsworth

, 59 Assembly: Senate: , 33 Special Program: EPA - PASI NO Restricted Use:

NONE SPECIFIED Site Mgmt Req: **EPA Grant** Funding: Latitude: 33.97290 Longitude: -118.2439

NONE SPECIFIED APN: NONE SPECIFIED Past Use: Potential COC: NONE SPECIFIED Confirmed COC: NONE SPECIFIED NONE SPECIFIED Potential Description: 301739 Alias Name:

Alias Type: Project Code (Site Code)

Alias Name: 60002327

**Envirostor ID Number** Alias Type:

Completed Info:

Direction Distance

Elevation Site Database(s) EPA ID Number

# L & B INDUSTRIES INC. (Continued)

S113000010

**EDR ID Number** 

Completed Area Name: PROJECT WIDE
Completed Sub Area Name: Not reported
Completed Document Type: PA/SI Site Screening

Completed Date: 09/20/2016 Comments: Not reported

Completed Area Name: PROJECT WIDE
Completed Sub Area Name: Not reported
Completed Document Type: PA/SI Site Screening

Completed Date: 09/20/2016

Comments: .

Completed Area Name: PROJECT WIDE
Completed Sub Area Name: Not reported
Completed Document Type: PA/SI Site Screening

Completed Date: 09/20/2016

Comments: .

Future Area Name: Not reported Future Sub Area Name: Not reported Future Document Type: Not reported Future Due Date: Not reported Schedule Area Name: Not reported Schedule Sub Area Name: Not reported Schedule Document Type: Not reported Schedule Due Date: Not reported Schedule Revised Date: Not reported

HAZNET:

envid: \$113000010 Year: 2003

GEPAID: CAD020171286

Contact: UNDELIVERABLE FEE FORM 4-94

Telephone: Not reported
Mailing Name: Not reported
Mailing Address: 7412 MAIE AVE

Mailing City, St, Zip: LOS ANGELES, CA 900012635

Gen County: Not reported
TSD EPA ID: CAD981696420
TSD County: Not reported

Waste Category: Waste oil and mixed oil

Disposal Method: Recycler Tons: 0.41 Cat Decode: Not repo

Cat Decode: Not reported Method Decode: Not reported Facility County: Los Angeles

envid: \$113000010 Year: 2003

GEPAID: CAD020171286

Contact: UNDELIVERABLE FEE FORM 4-94

Telephone: Not reported
Mailing Name: Not reported
Mailing Address: 7412 MAIE AVE

Mailing City,St,Zip: LOS ANGELES, CA 900012635

Gen County: Not reported TSD EPA ID: CAD008364432

Direction Distance

**EDR ID Number** Elevation Site Database(s) **EPA ID Number** 

# L & B INDUSTRIES INC. (Continued)

S113000010

TSD County: Not reported

Waste Category: Halogenated solvents (chloroforms, methyl chloride, perchloroethylene,

etc)

Disposal Method: Recycler Tons: 0.45 Cat Decode: Not reported Method Decode: Not reported Facility County: Los Angeles

envid: S113000010 2003 Year:

GEPAID: CAD020171286

Contact: **UNDELIVERABLE FEE FORM 4-94** 

Telephone: Not reported Mailing Name: Not reported 7412 MAIE AVE Mailing Address:

Mailing City, St, Zip: LOS ANGELES, CA 900012635

Gen County: Not reported TSD EPA ID: CAD008364432 TSD County: Not reported

Waste Category: Halogenated solvents (chloroforms, methyl chloride, perchloroethylene,

etc)

Disposal Method: Recycler Tons: 0.45 Cat Decode: Not reported Method Decode: Not reported Facility County: Los Angeles

envid: S113000010 Year: 2003

GEPAID: CAD020171286

Contact: **UNDELIVERABLE FEE FORM 4-94** 

Telephone: Not reported Mailing Name: Not reported Mailing Address: 7412 MAIE AVE

Mailing City, St, Zip: LOS ANGELES, CA 900012635

Gen County: Not reported TSD EPA ID: CAD981696420 TSD County: Not reported

Waste Category: Waste oil and mixed oil

Disposal Method: Recycler Tons: 0.41 Cat Decode: Not reported Method Decode: Not reported Los Angeles Facility County:

envid: S113000010 Year: 2002 GEPAID: CAD020171286

**UNDELIVERABLE FEE FORM 4-94** Contact:

Telephone: Not reported Mailing Name: Not reported 7412 MAIE AVE Mailing Address:

Mailing City, St, Zip: LOS ANGELES, CA 900012635

Gen County: Not reported TSD EPA ID: CAD008364432 TSD County: Not reported

Direction Distance

**EDR ID Number** Elevation Site Database(s) **EPA ID Number** 

L & B INDUSTRIES INC. (Continued)

S113000010

Waste Category: Halogenated solvents (chloroforms, methyl chloride, perchloroethylene,

etc) Disposal Method: Recycler 0.9 Tons: Cat Decode:

Not reported Method Decode: Not reported Facility County: Los Angeles

> Click this hyperlink while viewing on your computer to access 27 additional CA\_HAZNET: record(s) in the EDR Site Report.

37 **ALPHA CENTURION** ENVIROSTOR S109821410 **802 EAST GAGE AVENUE** North N/A

1/2-1 0.918 mi. 4846 ft.

Relative: Higher

Actual:

161 ft.

**ENVIROSTOR:** 

LOS ANGELES, CA 90001

60001119 Facility ID: Status: Refer: EPA Status Date: 10/04/2011 Site Code: Not reported

Site Type: Evaluation Site Type Detailed: Evaluation Acres:

NPL: NO Regulatory Agencies: **SMBRP** Lead Agency: **SMBRP** 

Poonam Acharya Program Manager: Supervisor: Rita Kamat

Division Branch: Cleanup Chatsworth

Assembly: 59 30 Senate:

Special Program: EPA - PASI NO

Restricted Use:

Site Mgmt Req: NONE SPECIFIED Funding: Not Applicable Latitude: 33.98176 Longitude: -118.2613 APN: NONE SPECIFIED

Past Use: NONE SPECIFIED Potential COC: NONE SPECIFIED NONE SPECIFIED Confirmed COC: Potential Description: NONE SPECIFIED Alias Name: CAD981631823

Alias Type: **EPA Identification Number** 

Alias Name: 60001119

**Envirostor ID Number** Alias Type:

Completed Info:

Completed Area Name: PROJECT WIDE Completed Sub Area Name: Not reported Completed Document Type: PA/SI Site Screening

Completed Date: 06/30/2009 Comments: Not reported

Future Area Name: Not reported Future Sub Area Name: Not reported

Direction Distance

Elevation Site Database(s) **EPA ID Number** 

**ALPHA CENTURION (Continued)** 

Future Document Type: Not reported Not reported Future Due Date: Not reported Schedule Area Name: Schedule Sub Area Name: Not reported Schedule Document Type: Not reported Schedule Due Date: Not reported Schedule Revised Date: Not reported

**HOOPER/MIRAMONTE PRIMARY SCHOOL NO. 3** 38 NNE 61ST STREET/NAOMI AVENUE/62ND STREET

LOS ANGELES, CA 90001 1/2-1

0.943 mi. 4981 ft.

Higher

**ENVIROSTOR:** Relative:

19880076 Facility ID:

Status: Inactive - Withdrawn

Actual: Status Date: 03/20/2000 158 ft. Site Code: 304159

School Investigation Site Type:

Site Type Detailed: School Acres: 1.6 NPL: NO **SMBRP** Regulatory Agencies: Lead Agency: **SMBRP** Program Manager: Not reported Supervisor: Mark Malinowski

Division Branch: Southern California Schools & Brownfields Outreach

59 Assembly: Senate: 33

Special Program: Not reported

Restricted Use: NO

NONE SPECIFIED Site Mgmt Req: School District Funding: Latitude: 33.98126 Longitude: -118.2531

NONE SPECIFIED APN: Past Use: RESIDENTIAL AREA Potential COC: NONE SPECIFIED Confirmed COC: NONE SPECIFIED Potential Description: NONE SPECIFIED

Alias Name: HOOPER/MIRAMONTE PRIMARY SCHOOL #3

Alias Type: Alternate Name

Alias Name: LAUSD-HOOPER/MIRAMONTE PRIMARY #3/CDE

Alias Type: Alternate Name

Alias Name: LAUSD-HOOPER/MIRAMONTE PRIMARY #3/VCA

Alias Type: Alternate Name

LOS ANGELES UNIFIED SCHOOL DISTRICT Alias Name:

Alias Type: Alternate Name

Alias Name: 304076

Alias Type: Project Code (Site Code)

Alias Name: 304159

Alias Type: Project Code (Site Code)

Alias Name: 19880076

Alias Type: **Envirostor ID Number** 

Completed Info:

PROJECT WIDE Completed Area Name:

**EDR ID Number** 

S109821410

S107736476

N/A

**ENVIROSTOR** 

SCH

Direction Distance

Elevation Site Database(s) EPA ID Number

#### **HOOPER/MIRAMONTE PRIMARY SCHOOL NO. 3 (Continued)**

S107736476

**EDR ID Number** 

Completed Sub Area Name: Not reported

Completed Document Type: Cost Recovery Closeout Memo

Completed Date: 03/20/2000 Comments: Not reported

Completed Area Name: PROJECT WIDE
Completed Sub Area Name: Not reported
Completed Document Type: Phase 1
Completed Date: 02/11/2000
Comments: Not reported

Completed Area Name: PROJECT WIDE Completed Sub Area Name: Not reported

Completed Document Type: Environmental Oversight Agreement

Completed Date: 02/10/2000
Comments: Not reported

Future Area Name: Not reported Future Sub Area Name: Not reported Future Document Type: Not reported Future Due Date: Not reported Schedule Area Name: Not reported Not reported Schedule Sub Area Name: Schedule Document Type: Not reported Schedule Due Date: Not reported Schedule Revised Date: Not reported

#### SCH:

Facility ID: 19880076

Site Type: School Investigation

Site Type Detail: School

Site Mgmt. Req.: NONE SPECIFIED

Acres: 1.6
National Priorities List: NO
Cleanup Oversight Agencies: SMBRP
Lead Agency: SMBRP

Lead Agency Description: DTSC - Site Cleanup Program

Project Manager: Not reported Supervisor: Mark Malinowski

Division Branch: Southern California Schools & Brownfields Outreach

 Site Code:
 304159

 Assembly:
 59

 Senate:
 33

Special Program Status: Not reported
Status: Inactive - Withdrawn

Status Date: 03/20/2000

Restricted Use: NO

Funding: School District Latitude: 33.98126 Longitude: -118.2531

APN: NONE SPECIFIED
Past Use: RESIDENTIAL AREA
Potential COC: NONE SPECIFIED
Confirmed COC: NONE SPECIFIED
Potential Description: NONE SPECIFIED

Alias Name: HOOPER/MIRAMONTE PRIMARY SCHOOL #3

Direction Distance

**EDR ID Number** Elevation Site Database(s) **EPA ID Number** 

# **HOOPER/MIRAMONTE PRIMARY SCHOOL NO. 3 (Continued)**

S107736476

Alias Type: Alternate Name

LAUSD-HOOPER/MIRAMONTE PRIMARY #3/CDE Alias Name:

Alias Type: Alternate Name

Alias Name: LAUSD-HOOPER/MIRAMONTE PRIMARY #3/VCA

Alias Type: Alternate Name

LOS ANGELES UNIFIED SCHOOL DISTRICT Alias Name:

Alias Type: Alternate Name

Alias Name: 304076

Alias Type: Project Code (Site Code)

Alias Name: 304159

Alias Type: Project Code (Site Code)

19880076 Alias Name:

**Envirostor ID Number** Alias Type:

Completed Info:

Completed Area Name: PROJECT WIDE Completed Sub Area Name: Not reported

Completed Document Type: Cost Recovery Closeout Memo

Completed Date: 03/20/2000 Comments: Not reported

PROJECT WIDE Completed Area Name: Completed Sub Area Name: Not reported Completed Document Type: Phase 1 Completed Date: 02/11/2000 Comments: Not reported

PROJECT WIDE Completed Area Name: Completed Sub Area Name: Not reported

**Environmental Oversight Agreement** Completed Document Type:

Completed Date: 02/10/2000 Comments: Not reported

Future Area Name: Not reported Not reported Future Sub Area Name: Not reported Future Document Type: Future Due Date: Not reported Schedule Area Name: Not reported Schedule Sub Area Name: Not reported Not reported Schedule Document Type: Schedule Due Date: Not reported Schedule Revised Date: Not reported

139 **SOUTH REGION HS #2, SITE #8 CENTRAL AVENUE/GAGE AVENUE** North

1/2-1 LOS ANGELES, CA 90001

0.947 mi.

Site 1 of 3 in cluster I 5002 ft.

**ENVIROSTOR:** Relative:

Facility ID: 60000076 Higher

Status: Certified O&M - Land Use Restrictions Only

Actual: Status Date: 05/07/2014 161 ft. Site Code: 304491

School Cleanup Site Type:

Site Type Detailed: School Acres: 15.91 NPL: NO

S107735776

N/A

ENVIROSTOR

SCH

**DEED** 

Direction Distance

Elevation Site Database(s) EPA ID Number

# SOUTH REGION HS #2, SITE #8 (Continued)

S107735776

**EDR ID Number** 

Regulatory Agencies: SMBRP
Lead Agency: SMBRP
Program Manager: Ivy Osornio
Supervisor: Shahir Haddad

Division Branch: Southern California Schools & Brownfields Outreach

Assembly: 59 Senate: 33

Special Program: Not reported Restricted Use: YES

Site Mgmt Req: NONE SPECIFIED Funding: School District Latitude: 33.9833 Longitude: -118.2545

APN: 6008-013-003, 6008-013-004, 6008-013-005, 6008-013-006, 6008-013-007,

6008-013-008, 6008-013-009, 6008-013-010, 6008-013-011, 6008-013-012, 6008-013-013, 6008-013-014, 6008-013-015, 6008-013-016, 6008-013-017, 6008-013-020, 6008-013-021, 6008-013-022, 6008-013-023, 6008-013-024, 6008-013-025, 6008-013-026, 6008-013-027, 6008-013-028, 6008-013-029, 6008-013-030, 6008-013-031, 6008-013-032, 6008-013-033, 6008-013-034, 6008-013-035, 6008-013-036, 6008-013-800, 6008-014-038, 6008-014-043, 6008-014-045, 6008-014-046, 6008-014-047, 6008-014-048, 6008-015-001, 6008-015-002, 6008-015-003, 6008-015-004, 6008-015-005, 6008-015-006, 6008-015-007, 6008-015-008, 6008-015-009, 6008-015-010, 6008-015-011, 6008-015-013, 6008-015-017, 6008-015-018, 6008-015-019, 6008-015-020, 6008-015-021, 6008-015-022, 6008-015-023, 6008-015-024, 6008-015-030, 6008-015-026, 6008-015-032, 6008-015-028, 6008-015-034, 6008-015-035, 6008-015-031, 6008-015-032, 6008-015-033, 6008-015-034, 6008-015-035,

6008-015-036, 6008-015-038, 6008-016-900

Past Use: FUEL - VEHICLE STORAGE/ REFUELING, RAILROAD RIGHT OF WAY, RECYCLING -

SCRAP METAL

Potential COC: Arsenic Benzene Lead Tetrachloroethylene (PCE TPH-gas Cadmium and

compounds Copper and compounds Ethylbenzene Molybdenum Nickel Toluene

Xylenes Zino

Confirmed COC: Toluene Tetrachloroethylene (PCE TPH-gas Cadmium and compounds

Chromium III Chromium VI Copper and compounds Ethylbenzene Molybdenum

Nickel Arsenic Benzene Lead Xylenes Zinc

Potential Description: IA, OTH, SOIL, SV

Alias Name: Diego Rivera Learning Complex

Alias Type: Alternate Name

Alias Name: LAUSD-PRPSD SOUTH REGION HS #2 SITE #8

Alias Type: Alternate Name
Alias Name: SRHS 2
Alias Type: Alternate Name

Alias Name: SRHS#2-Public Services Community School

Alias Type: Alternate Name Alias Name: 6008-013-003 Alias Type: APN Alias Name: 6008-013-004 Alias Type: APN Alias Name: 6008-013-005 Alias Type: APN Alias Name: 6008-013-006

Alias Type: APN

Alias Name: 6008-013-007

Alias Type: APN

Alias Name: 6008-013-008

Alias Type: APN

Direction Distance Elevation

**EDR ID Number** Site Database(s) **EPA ID Number** 

#### SOUTH REGION HS #2, SITE #8 (Continued)

S107735776

Alias Name: 6008-013-009

Alias Type: APN

Alias Name: 6008-013-010

APN Alias Type:

Alias Name: 6008-013-011

Alias Type: APN

Alias Name: 6008-013-012

Alias Type: APN

Alias Name: 6008-013-013

Alias Type: APN

Alias Name: 6008-013-014

Alias Type: APN

Alias Name: 6008-013-015

Alias Type: APN

Alias Name: 6008-013-016

Alias Type: APN

Alias Name: 6008-013-017

Alias Type: APN

Alias Name: 6008-013-020

Alias Type: APN

Alias Name: 6008-013-021

Alias Type: APN

Alias Name: 6008-013-022

Alias Type: APN

Alias Name: 6008-013-023

Alias Type: APN

Alias Name: 6008-013-024

Alias Type: APN

Alias Name: 6008-013-025

Alias Type: APN

Alias Name: 6008-013-026

Alias Type: APN

Alias Name: 6008-013-027

Alias Type: APN

Alias Name: 6008-013-028

Alias Type: APN

Alias Name: 6008-013-029

Alias Type: APN

Alias Name: 6008-013-030

Alias Type: APN

Alias Name: 6008-013-031

Alias Type: APN

Alias Name: 6008-013-032

Alias Type: APN

Alias Name: 6008-013-033

Alias Type: APN

Alias Name: 6008-013-034 Alias Type: APN

Alias Name: 6008-013-035

Alias Type: APN

Alias Name: 6008-013-036

Alias Type: APN

Alias Name: 6008-013-800

Alias Type: APN Alias Name: 6008-014-038

APN Alias Type:

Alias Name: 6008-014-043

Direction Distance Elevation

**EDR ID Number** Site Database(s) **EPA ID Number** 

#### SOUTH REGION HS #2, SITE #8 (Continued)

S107735776

Alias Type: APN

Alias Name: 6008-014-045

Alias Type: APN

Alias Name: 6008-014-046

Alias Type: APN

Alias Name: 6008-014-047

Alias Type: APN

Alias Name: 6008-014-048

Alias Type: APN

Alias Name: 6008-015-001

Alias Type: APN

Alias Name: 6008-015-002

Alias Type: APN

Alias Name: 6008-015-003

Alias Type: APN

Alias Name: 6008-015-004

Alias Type: APN

Alias Name: 6008-015-005

Alias Type: APN

6008-015-006 Alias Name:

Alias Type: APN

Alias Name: 6008-015-007

Alias Type: APN

Alias Name: 6008-015-008

Alias Type: APN

Alias Name: 6008-015-009

Alias Type: APN

Alias Name: 6008-015-010

Alias Type: APN

Alias Name: 6008-015-011

Alias Type: APN

Alias Name: 6008-015-013

Alias Type: APN

Alias Name: 6008-015-017

Alias Type: APN

Alias Name: 6008-015-018 Alias Type: APN

Alias Name: 6008-015-019

Alias Type: APN

Alias Name: 6008-015-020

Alias Type: APN

Alias Name: 6008-015-021

Alias Type: APN

Alias Name: 6008-015-022 Alias Type: APN

Alias Name: 6008-015-023

Alias Type: APN

Alias Name:

6008-015-024 Alias Type: APN

Alias Name: 6008-015-025

Alias Type: APN

Alias Name: 6008-015-026

Alias Type: APN 6008-015-027

Alias Name: Alias Type: APN

Alias Name: 6008-015-028

Alias Type: APN

Direction Distance

**EDR ID Number** Elevation Site Database(s) **EPA ID Number** 

# SOUTH REGION HS #2, SITE #8 (Continued)

S107735776

Alias Name: 6008-015-029

Alias Type: APN

Alias Name: 6008-015-030

Alias Type: APN

Alias Name: 6008-015-031

Alias Type: APN

Alias Name: 6008-015-032

Alias Type: APN

Alias Name: 6008-015-033

Alias Type: APN

Alias Name: 6008-015-034

Alias Type: APN

Alias Name: 6008-015-035

Alias Type: APN

Alias Name: 6008-015-036

Alias Type: APN

Alias Name: 6008-015-038

Alias Type: APN

Alias Name: 6008-016-900

Alias Type: APN

Alias Name: 110033612936 Alias Type: EPA (FRS#)

Alias Name: 304491

Alias Type: Project Code (Site Code)

Alias Name: 60000076

**Envirostor ID Number** Alias Type:

Completed Info:

Completed Area Name: **PROJECT WIDE** Completed Sub Area Name: Not reported Certification Completed Document Type: Completed Date: 12/28/2010

Comments: DTSC certified that the response action according to the

DTSC-approved RAP is complete. Operation and Maintenance in the form

of Land Use Restrictions is required.

PROJECT WIDE Completed Area Name: Completed Sub Area Name: Not reported

Completed Document Type: Annual Oversight Cost Estimate

Completed Date: 09/15/2016

Comments: Annual Cost Estimates Letter, dated 9/15/16, sent to LAUSD.

Completed Area Name: PROJECT WIDE Completed Sub Area Name: Not reported

Completed Document Type: Annual Oversight Cost Estimate

Completed Date: 09/08/2014 Comments: Not reported

Completed Area Name: PROJECT WIDE Completed Sub Area Name: Not reported

Completed Document Type: Site Inspections/Visit (Non LUR)

Completed Date: 03/28/2005 Comments: Not reported

PROJECT WIDE Completed Area Name: Completed Sub Area Name: Not reported

Completed Document Type: Annual Oversight Cost Estimate

Completed Date: 09/22/2015 Map ID MAP FINDINGS
Direction

Distance

Elevation Site Database(s) EPA ID Number

#### SOUTH REGION HS #2, SITE #8 (Continued)

S107735776

**EDR ID Number** 

Comments: Annual Cost Estimate emailed and mailed to LAUSD.

Completed Area Name: PROJECT WIDE Completed Sub Area Name: Not reported

Completed Document Type: School Cleanup Agreement

Completed Date: 09/18/2007

Comments: Master SCA Amended.

Completed Area Name: PROJECT WIDE Completed Sub Area Name: Not reported

Completed Document Type: Site Inspections/Visit (Non LUR)

Completed Date: 03/14/2007

Comments: During the site visit, the Geologist collected soil samples around

the perimeter of the building to verify that PAHs were not present in

the soils from the building fire.

Completed Area Name: PROJECT WIDE Completed Sub Area Name: Not reported

Completed Document Type: Site Inspections/Visit (Non LUR)

Completed Date: 03/25/2005 Comments: Not reported

Completed Area Name: PROJECT WIDE Completed Sub Area Name: Not reported

Completed Document Type: Environmental Oversight Agreement

Completed Date: 02/10/2000 Comments: Not reported

Completed Area Name: PROJECT WIDE Completed Sub Area Name: Not reported

Completed Document Type: \* Land Use Restriction Monitoring Report

Completed Date: 02/22/2011 Comments: Not reported

Completed Area Name: PROJECT WIDE Completed Sub Area Name: Not reported

Completed Document Type: \* Land Use Restriction Monitoring Report

Completed Date: 01/30/2012

Comments: DTSC approved the annual inspection report with no comments

Completed Area Name: PROJECT WIDE Completed Sub Area Name: Not reported

Completed Document Type: \* Land Use Restriction Monitoring Report

Completed Date: 03/11/2013

Comments: DTSC approved the report as submitted.

Completed Area Name: PROJECT WIDE Completed Sub Area Name: Not reported

Completed Document Type: \* Land Use Restriction Monitoring Report

Completed Date: 04/14/2014

Comments: DTSC approved the annual LUC inspection report

Completed Area Name: PROJECT WIDE Completed Sub Area Name: Not reported

Completed Document Type: Preliminary Endangerment Assessment Report

Completed Date: 12/02/2005 Comments: Not reported Map ID MAP FINDINGS
Direction

Distance Elevation Site

Elevation Site Database(s) EPA ID Number

SOUTH REGION HS #2, SITE #8 (Continued)

S107735776

**EDR ID Number** 

Completed Area Name: PROJECT WIDE Completed Sub Area Name: Not reported

Completed Document Type: Supplemental Site Investigation Report

Completed Date: 05/09/2006

Comments: Issued Supplemental Site Investigation approval letter with Further

Action determination due to Lead-Based Paint.

Completed Area Name: PROJECT WIDE Completed Sub Area Name: Not reported

Completed Document Type: Supplemental Site Investigation Tech Memo

Completed Date: 05/15/2006

Comments: Issued the letter version of comments. The first set of comments were

issued via electronic e-mail due to Los Angeles Unified School

District expedited construction schedule.

Completed Area Name: PROJECT WIDE
Completed Sub Area Name: Not reported
Completed Document Type: Remedial Action Plan

Completed Date: 01/31/2008

Comments: Issued the Final Remedial Action Plan (RAP) approval letter. In order

to provide the public an opportunity to review and comment on the draft RAP, IS and Negative Declaration (ND), the documents were made available for public review. A 30-day public comment period for the RAP was held from September 14, 2007 through October 15, 2007 with a public meeting held on October 2, 2007. DTSC received comments from four parties during the first public comment period and prepared a response to comments. A second 30-day public comment period for the RAP, IS and ND was held from December 28, 2007 through January 28, 2008. DTSC did not receive comments during the extended comment

period.

Completed Area Name: PROJECT WIDE Completed Sub Area Name: Not reported

Completed Document Type: Supplemental Site Investigation Tech Memo

Completed Date: 08/16/2006

Comments: Approved the Technical Memorandum via electronic mail with comments

on the groundwater table depths in the area.

Completed Area Name: PROJECT WIDE Completed Sub Area Name: Not reported

Completed Document Type: Supplemental Site Investigation Tech Memo

Completed Date: 09/25/2006

Comments: Approved the revised Groundwater Monitoring Installation-Technical

Memorandum via electronic mail.

Completed Area Name: PROJECT WIDE Completed Sub Area Name: Not reported

Completed Document Type: Supplemental Site Investigation Report

Completed Date: 05/07/2007

Comments: Issued Supplemental Site Investigation approval letter for lead-based

paint.

Completed Area Name: PROJECT WIDE Completed Sub Area Name: Not reported

Completed Document Type: Remedial Investigation Report

Completed Date: 03/21/2007 Comments: Not reported

Direction Distance

Elevation Site Database(s) EPA ID Number

# SOUTH REGION HS #2, SITE #8 (Continued)

S107735776

**EDR ID Number** 

Completed Area Name: PROJECT WIDE
Completed Sub Area Name: Not reported
Completed Document Type: Monitoring Plan
Completed Date: 04/13/2007

Comments: Approved the Groundwater Monitoring Well Installation-Technical

Memorandum via electronic mail.

Completed Area Name: PROJECT WIDE
Completed Sub Area Name: Not reported
Completed Document Type: Other Report
Completed Date: 04/12/2007

Comments: Issued a letter that outlines the action items that DTSC and LAUSD

agreed upon during the RAP meeting.

Completed Area Name: PROJECT WIDE Completed Sub Area Name: Not reported

Completed Document Type: Design/Implementation Workplan

Completed Date: 11/09/2007

Comments: Issued Remedial Design Document(RDD)approval letter.

Completed Area Name: PROJECT WIDE Completed Sub Area Name: Not reported

Completed Document Type: \*Correspondence - Received

Completed Date: 09/17/2007

Comments: DTSC and LAUSD signed and approved Form 4.15 8/17/07

Completed Area Name: PROJECT WIDE
Completed Sub Area Name: Not reported
Completed Document Type: Fact Sheets
Completed Date: 09/14/2007

Comments: LAUSD submitted a Fact Sheet for the RAP proposed cleanup plan.

Completed Area Name: PROJECT WIDE
Completed Sub Area Name: Not reported
Completed Document Type: Monitoring Report
Completed Date: 11/09/2007

Comments: The team reviewed the Ground Water Monitoring Report and concurs

additional groundwater sampling is not necessary.

Completed Area Name: PROJECT WIDE
Completed Sub Area Name: Not reported
Completed Document Type: Technical Workplan

Completed Date: 10/15/2007

Comments: Team has reviewed the pipeline removal workplan.

Completed Area Name: PROJECT WIDE
Completed Sub Area Name: Not reported
Completed Document Type: Public Notice
Completed Date: 12/20/2007

Comments: Approved the public comment extension post card. The public comment

period dates are from 12/27/07 - 1/27/08.

Completed Area Name: PROJECT WIDE
Completed Sub Area Name: Not reported
Completed Document Type: Public Notice
Completed Date: 12/20/2007

Comments: Approved the Public Notice. The public comment period starts 12/27/07

Map ID MAP FINDINGS
Direction

Distance

Elevation Site Database(s) EPA ID Number

# SOUTH REGION HS #2, SITE #8 (Continued)

S107735776

**EDR ID Number** 

and ends 1/28/08.

Completed Area Name: PROJECT WIDE Completed Sub Area Name: Not reported

Completed Document Type: Removal Action Completion Report

Completed Date: 05/19/2008

Comments: Approved the RACR for the residential and northern commercial areas.

Approximately 6,622 cubic yards of arsenic, lead and TPH impacted soil were excavated and transported as non-RCRA waste. In addition, 333 cubic yards were transported offsite as RCRA hazardous waste.

Completed Area Name: PROJECT WIDE Completed Sub Area Name: Not reported

Completed Document Type: Removal Action Completion Report

Completed Date: 06/19/2008

Comments: On June 19, 2008 approved the RACR for the Southern Commercial, H.C.

Lien Rubber, and Gage Parcel Areas. Approximately 43,165 cubic yards of impacted soil were excavated offsite as non-RCRA. In addition, 942

cubic yards of impacted soil was transported offsite as RCRA

hazardous waste.

Completed Area Name: PROJECT WIDE Completed Sub Area Name: Not reported

Completed Document Type: Removal Action Completion Report

Completed Date: 10/31/2008

Comments: Approved the RACR No. 3 for the pipeline assessment and Gage parcel

areas. RACR No. 3 is the third and final RACR for the site. RACR No. 3 documents the excavation and offsite disposal for 60,439 cubic yards of TPH and VOCs impacted soil as non-RCRA waste. As part of the

approved remedy an Operation Maintenance and Monitoring Plan (OMMP) was prepared for supplemental vapor monitoring necessary for evaluating potential VOCs and TPH migration from off-site sources. In

addition, LAUSD prepared a OMMP and Land Use Covenant (LUC) for the inspecting and monitoring arsenic impacted soil remaining on-site at

15 feet below ground surface on the Gage parcel.

Completed Area Name: PROJECT WIDE
Completed Sub Area Name: Not reported
Completed Document Type: Technical Report
Completed Date: 07/09/2008

Comments: The Vapor Barrier Application Technical Memorandum provides a

description for the proposed design and installation of the vapor barrier. The Technical Memorandum was submitted for the DTSC

administrative record.

Completed Area Name: PROJECT WIDE Completed Sub Area Name: Not reported

Completed Document Type: Removal Action Completion Report

Completed Date: 07/01/2008

Comments: Approved the Clarifier Removal Closure Report based on confirmation

soil sampling and soil gas conducted at Lot 196.

Completed Area Name: PROJECT WIDE
Completed Sub Area Name: Not reported
Completed Document Type: Other Report
Completed Date: 07/17/2008

Comments: Approved the UST Closure Report for the removal of six UST tanks.

Direction Distance

Elevation Site Database(s) EPA ID Number

## SOUTH REGION HS #2, SITE #8 (Continued)

S107735776

**EDR ID Number** 

Completed Area Name: PROJECT WIDE
Completed Sub Area Name: Not reported
Completed Document Type: Other Report
Completed Date: 07/17/2008

Comments: Approved the UST Closure Report for the removal of one 100-gallon

single wall UST tank.

Completed Area Name: PROJECT WIDE Completed Sub Area Name: Not reported

Completed Document Type: \*Correspondence - Received

Completed Date: 07/07/2008

Comments: Received a letter from LADPW requesting the DTSC take the lead agency

role for the underground storage tank investigation.

Completed Area Name: PROJECT WIDE
Completed Sub Area Name: Not reported
Completed Document Type: Other Report
Completed Date: 07/20/2008

Comments: Reviewed the Technical Memorandum for background information.

Completed Area Name: PROJECT WIDE Completed Sub Area Name: Not reported

Completed Document Type: Operations and Maintenance Report

Completed Date: 03/14/2011

Comments: DTSC approved the O&M report provided DTSC comments are incorporated

in future field work/reports

Completed Area Name: PROJECT WIDE Completed Sub Area Name: Not reported

Completed Document Type: Operations and Maintenance Report

Completed Date: 06/06/2011

Comments: DTSc concurred with the report provided the District addresses

attached comments during field work/next report

Completed Area Name: PROJECT WIDE Completed Sub Area Name: Not reported

Completed Document Type: Operations and Maintenance Report

Completed Date: 08/01/2011

Comments: DTSC reviewed the O&M report and had no comments.

Completed Area Name: PROJECT WIDE Completed Sub Area Name: Not reported

Completed Document Type: Operations and Maintenance Report

Completed Date: 10/03/2011

Comments: DTSC reviewed the O&M report and had no comments

Completed Area Name: PROJECT WIDE Completed Sub Area Name: Not reported

Completed Document Type: Operations and Maintenance Report

Completed Date: 01/25/2012

Comments: DTSC reviewed the O&M report with no comments

Completed Area Name: PROJECT WIDE Completed Sub Area Name: Not reported

Completed Document Type: Operations and Maintenance Report

Completed Date: 05/07/2012

Comments: DTSC approved the O&M report provided DTSC comments are incorporated

MAP FINDINGS Map ID

Direction Distance

Elevation Site **EPA ID Number** Database(s)

## SOUTH REGION HS #2, SITE #8 (Continued)

S107735776

**EDR ID Number** 

in future field work/reports.

PROJECT WIDE Completed Area Name: Completed Sub Area Name: Not reported

Completed Document Type: Operations and Maintenance Report

Completed Date: 07/24/2012

Comments: DTSC approved the O&M report without any comments

PROJECT WIDE Completed Area Name: Completed Sub Area Name: Not reported

Completed Document Type: Operations and Maintenance Report

Completed Date: 03/11/2013

Comments: DTSC requested continuation of the soil gas O&M program on a

semi-annual basis.

Completed Area Name: **PROJECT WIDE** Not reported Completed Sub Area Name:

Completed Document Type: Operations and Maintenance Report

Completed Date: 03/11/2013

Comments: DTSC requested continuation of soil gas O&M program on a semi-annual

basis.

PROJECT WIDE Completed Area Name: Completed Sub Area Name: Not reported

Completed Document Type: Operations and Maintenance Report

Completed Date: 10/31/2013

Comments: Additional sampling will be conducted to verify the VOCs are not

onsite

Completed Area Name: PROJECT WIDE Completed Sub Area Name: Not reported Completed Document Type: Monitoring Report Completed Date: 02/12/2014

Comments: DTSC approved the vapor probe installation and sampling report

PROJECT WIDE Completed Area Name: Completed Sub Area Name: Not reported

Completed Document Type: Operations and Maintenance Report

Completed Date: 05/07/2014

Comments: DTSC approved the monitoring report with a NFA determination

Completed Area Name: **PROJECT WIDE** Completed Sub Area Name: Not reported Completed Document Type:

5 Year Review Reports

Completed Date: 02/23/2015

Comments: DTSC reviewed the combined annual inspection report and 5-year review

report and finds the remedy to be protective of human health and the

environment.

PROJECT WIDE Completed Area Name: Completed Sub Area Name: Not reported

Completed Document Type: Land Use Restriction Monitoring Report

Completed Date: 05/04/2016

Comments: DTSC approved the annual land use covenant inspection report

PROJECT WIDE Completed Area Name: Completed Sub Area Name: Not reported

MAP FINDINGS Map ID

Direction Distance

**EDR ID Number** Elevation Site Database(s) **EPA ID Number** 

### SOUTH REGION HS #2, SITE #8 (Continued)

S107735776

Land Use Restriction Monitoring Report Completed Document Type:

Completed Date: 04/09/2015

Comments: DTSC approved the combined 2014 LUC annual inspection and 5-year

review report

PROJECT WIDE Completed Area Name: Completed Sub Area Name: Not reported Completed Document Type: Correspondence Completed Date: 10/14/2009

Comments: DSTC referred the offsite pipelines to the RWQCB for followup

Completed Area Name: PROJECT WIDE Completed Sub Area Name: Not reported

Completed Document Type: Site Inspections/Visit (Non LUR)

Completed Date: 02/18/2005 Comments: Not reported

PROJECT WIDE Completed Area Name: Completed Sub Area Name: Not reported

CEQA - Initial Study/ Environmental Impact Report Completed Document Type:

Completed Date: 11/09/2007

Comments: Negative Declaration and Notice of Determination approved. Final RAP

approved also for implementation.

PROJECT WIDE Completed Area Name: Completed Sub Area Name: Not reported Land Use Restriction Completed Document Type:

Completed Date: 08/02/2010

Comments: DTSC recorded a land use covenant with the County of Los Angeles

Future Area Name: PROJECT WIDE Future Sub Area Name: Not reported

Future Document Type: 5 Year Review Reports

Future Due Date: 2020 Schedule Area Name: Not reported Not reported Schedule Sub Area Name: Schedule Document Type: Not reported Schedule Due Date: Not reported Schedule Revised Date: Not reported

### SCH:

Facility ID: 60000076 Site Type: School Cleanup

Site Type Detail: School

NONE SPECIFIED Site Mgmt. Req.:

Acres: 15.91 National Priorities List: NO **SMBRP** Cleanup Oversight Agencies: Lead Agency: **SMBRP** 

Lead Agency Description: DTSC - Site Cleanup Program

Project Manager: Ivy Osornio Shahir Haddad Supervisor:

Division Branch: Southern California Schools & Brownfields Outreach

Site Code: 304491 Assembly: 59 Senate: 33

Direction Distance

Elevation **EPA ID Number** Site Database(s)

## SOUTH REGION HS #2, SITE #8 (Continued)

S107735776

**EDR ID Number** 

Special Program Status: Not reported

Certified O&M - Land Use Restrictions Only Status:

Status Date: 05/07/2014 Restricted Use: YES

Funding: School District Latitude: 33.9833 Longitude: -118.2545

APN: 6008-013-003, 6008-013-004, 6008-013-005, 6008-013-006, 6008-013-007,

> 6008-013-008, 6008-013-009, 6008-013-010, 6008-013-011, 6008-013-012, 6008-013-013, 6008-013-014, 6008-013-015, 6008-013-016, 6008-013-017, 6008-013-020, 6008-013-021, 6008-013-022, 6008-013-023, 6008-013-024, 6008-013-025, 6008-013-026, 6008-013-027, 6008-013-028, 6008-013-029, 6008-013-030, 6008-013-031, 6008-013-032, 6008-013-033, 6008-013-034, 6008-013-035, 6008-013-036, 6008-013-800, 6008-014-038, 6008-014-043, 6008-014-045, 6008-014-046, 6008-014-047, 6008-014-048, 6008-015-001, 6008-015-002, 6008-015-003, 6008-015-004, 6008-015-005, 6008-015-006, 6008-015-007, 6008-015-008, 6008-015-009, 6008-015-010, 6008-015-011, 6008-015-013, 6008-015-017, 6008-015-018, 6008-015-019, 6008-015-020, 6008-015-021, 6008-015-022, 6008-015-023, 6008-015-024, 6008-015-025, 6008-015-026, 6008-015-027, 6008-015-028, 6008-015-029, 6008-015-030, 6008-015-031, 6008-015-032, 6008-015-033, 6008-015-034, 6008-015-035,

6008-015-036, 6008-015-038, 6008-016-900

Past Use: FUEL - VEHICLE STORAGE/ REFUELING, RAILROAD RIGHT OF WAY, RECYCLING -

SCRAP METAL

Potential COC: Arsenic, Benzene, Lead, Tetrachloroethylene (PCE, TPH-gas, Cadmium

and compounds, Copper and compounds, Ethylbenzene, Molybdenum,

Nickel, Toluene, Xylenes, Zinc

Confirmed COC: Toluene, Tetrachloroethylene (PCE, TPH-gas, Cadmium and compounds,

Chromium III, Chromium VI, Copper and compounds, Ethylbenzene,

Molybdenum, Nickel, Arsenic, Benzene, Lead, Xylenes, Zinc

Potential Description: IA, OTH, SOIL, SV

Alias Name: Diego Rivera Learning Complex

Alias Type: Alternate Name

LAUSD-PRPSD SOUTH REGION HS #2 SITE #8 Alias Name:

Alias Type: Alternate Name Alias Name: SRHS 2 Alias Type: Alternate Name

Alias Name: SRHS#2-Public Services Community School

Alias Type: Alternate Name Alias Name: 6008-013-003

APN Alias Type:

Alias Name: 6008-013-004

Alias Type: APN

Alias Name: 6008-013-005

Alias Type: APN Alias Name: 6008-013-006

Alias Type: APN 6008-013-007

Alias Name: Alias Type: APN

Alias Name: 6008-013-008

Alias Type: APN

Alias Name: 6008-013-009

Alias Type: Alias Name: 6008-013-010

APN

Alias Type: APN

Alias Name: 6008-013-011

Alias Type: APN

MAP FINDINGS Map ID

Direction Distance Elevation

**EDR ID Number** Site Database(s) **EPA ID Number** 

### SOUTH REGION HS #2, SITE #8 (Continued)

S107735776

Alias Name: 6008-013-012

Alias Type: APN

Alias Name: 6008-013-013

Alias Type: APN

Alias Name: 6008-013-014

Alias Type: APN

Alias Name: 6008-013-015

Alias Type: APN

Alias Name: 6008-013-016

Alias Type: APN

Alias Name: 6008-013-017

Alias Type: APN

Alias Name: 6008-013-020

Alias Type: APN

Alias Name: 6008-013-021

Alias Type: APN

Alias Name: 6008-013-022

Alias Type: APN

6008-013-023

Alias Name:

Alias Type: APN

Alias Name: 6008-013-024 APN

Alias Type: 6008-013-025

Alias Name:

Alias Type: APN

Alias Name: 6008-013-026

Alias Type: APN Alias Name: 6008-013-027

Alias Type: APN

Alias Name: 6008-013-028

Alias Type: APN

Alias Name: 6008-013-029

Alias Type: APN

Alias Name: 6008-013-030

Alias Type: APN

Alias Name: 6008-013-031

Alias Type: APN

Alias Name: 6008-013-032

Alias Type: APN

Alias Name: 6008-013-033

Alias Type: APN

Alias Name: 6008-013-034

Alias Type: APN

Alias Name: 6008-013-035

Alias Type: APN

Alias Name: 6008-013-036

Alias Type: APN

Alias Name: 6008-013-800

Alias Type: APN

Alias Name: 6008-014-038

Alias Type: APN

Alias Name: 6008-014-043

Alias Type: APN

Alias Name: 6008-014-045

Alias Type: APN

Alias Name: 6008-014-046

APN Alias Type:

Alias Name: 6008-014-047

MAP FINDINGS Map ID

Direction Distance Elevation

Site Database(s) **EPA ID Number** 

### SOUTH REGION HS #2, SITE #8 (Continued)

S107735776

**EDR ID Number** 

Alias Type: APN

Alias Name: 6008-014-048

Alias Type: APN

Alias Name: 6008-015-001

Alias Type: APN

Alias Name: 6008-015-002

Alias Type: APN

Alias Name: 6008-015-003

Alias Type: APN

Alias Name: 6008-015-004

Alias Type: APN

Alias Name: 6008-015-005

Alias Type: APN

Alias Name: 6008-015-006

Alias Type: APN

Alias Name: 6008-015-007

Alias Type: APN

Alias Name: 6008-015-008

Alias Type: APN

6008-015-009

Alias Name:

Alias Type: APN 6008-015-010

Alias Name:

Alias Type: APN Alias Name: 6008-015-011

Alias Type: APN

Alias Name: 6008-015-013

Alias Type: APN

Alias Name: 6008-015-017

Alias Type: APN

Alias Name: 6008-015-018

Alias Type: APN

Alias Name: 6008-015-019

Alias Type: APN

Alias Name: 6008-015-020

Alias Type: APN

Alias Name: 6008-015-021 Alias Type: APN

Alias Name:

6008-015-022

Alias Type: APN

Alias Name: 6008-015-023

APN Alias Type:

Alias Name: 6008-015-024

Alias Type: APN

6008-015-025 Alias Name:

Alias Type: APN

Alias Name: 6008-015-026

Alias Type: APN

Alias Name: 6008-015-027

Alias Type: APN

6008-015-028 Alias Name:

Alias Type: APN Alias Name: 6008-015-029

Alias Type: APN

Alias Name: 6008-015-030

Alias Type: APN

Alias Name: 6008-015-031

Alias Type: APN

Direction Distance

Elevation Site Database(s) EPA ID Number

## SOUTH REGION HS #2, SITE #8 (Continued)

S107735776

**EDR ID Number** 

Alias Name: 6008-015-032

Alias Type: APN

Alias Name: 6008-015-033

Alias Type: APN

Alias Name: 6008-015-034

Alias Type: APN

Alias Name: 6008-015-035

Alias Type: APN

Alias Name: 6008-015-036

Alias Type: APN

Alias Name: 6008-015-038

Alias Type: APN

Alias Name: 6008-016-900

Alias Type: APN

Alias Name: 110033612936 Alias Type: EPA (FRS #)

Alias Name: 304491

Alias Type: Project Code (Site Code)

Alias Name: 60000076

Alias Type: Envirostor ID Number

Completed Info:

Completed Area Name: PROJECT WIDE
Completed Sub Area Name: Not reported
Completed Document Type: Certification
Completed Date: 12/28/2010

Comments: DTSC certified that the response action according to the

DTSC-approved RAP is complete. Operation and Maintenance in the form

of Land Use Restrictions is required.

Completed Area Name: PROJECT WIDE Completed Sub Area Name: Not reported

Completed Document Type: Annual Oversight Cost Estimate

Completed Date: 09/15/2016

Comments: Annual Cost Estimates Letter, dated 9/15/16, sent to LAUSD.

Completed Area Name: PROJECT WIDE Completed Sub Area Name: Not reported

Completed Document Type: Annual Oversight Cost Estimate

Completed Date: 09/08/2014 Comments: Not reported

Completed Area Name: PROJECT WIDE Completed Sub Area Name: Not reported

Completed Document Type: Site Inspections/Visit (Non LUR)

Completed Date: 03/28/2005 Comments: Not reported

Completed Area Name: PROJECT WIDE Completed Sub Area Name: Not reported

Completed Document Type: Annual Oversight Cost Estimate

Completed Date: 09/22/2015

Comments: Annual Cost Estimate emailed and mailed to LAUSD.

Completed Area Name: PROJECT WIDE Completed Sub Area Name: Not reported

Completed Document Type: School Cleanup Agreement

Completed Date: 09/18/2007

Direction

Elevation Site Database(s) EPA ID Number

## SOUTH REGION HS #2, SITE #8 (Continued)

S107735776

**EDR ID Number** 

Comments: Master SCA Amended.

Completed Area Name: PROJECT WIDE Completed Sub Area Name: Not reported

Completed Document Type: Site Inspections/Visit (Non LUR)

Completed Date: 03/14/2007

Comments: During the site visit, the Geologist collected soil samples around

the perimeter of the building to verify that PAHs were not present in

the soils from the building fire.

Completed Area Name: PROJECT WIDE Completed Sub Area Name: Not reported

Completed Document Type: Site Inspections/Visit (Non LUR)

Completed Date: 03/25/2005 Comments: Not reported

Completed Area Name: PROJECT WIDE Completed Sub Area Name: Not reported

Completed Document Type: Environmental Oversight Agreement

Completed Date: 02/10/2000 Comments: Not reported

Completed Area Name: PROJECT WIDE Completed Sub Area Name: Not reported

Completed Document Type: \* Land Use Restriction Monitoring Report

Completed Date: 02/22/2011 Comments: Not reported

Completed Area Name: PROJECT WIDE Completed Sub Area Name: Not reported

Completed Document Type: \* Land Use Restriction Monitoring Report

Completed Date: 01/30/2012

Comments: DTSC approved the annual inspection report with no comments

Completed Area Name: PROJECT WIDE Completed Sub Area Name: Not reported

Completed Document Type: \* Land Use Restriction Monitoring Report

Completed Date: 03/11/2013

Comments: DTSC approved the report as submitted.

Completed Area Name: PROJECT WIDE Completed Sub Area Name: Not reported

Completed Document Type: \* Land Use Restriction Monitoring Report

Completed Date: 04/14/2014

Comments: DTSC approved the annual LUC inspection report

Completed Area Name: PROJECT WIDE Completed Sub Area Name: Not reported

Completed Document Type: Preliminary Endangerment Assessment Report

Completed Date: 12/02/2005 Comments: Not reported

Completed Area Name: PROJECT WIDE Completed Sub Area Name: Not reported

Completed Document Type: Supplemental Site Investigation Report

Completed Date: 05/09/2006

Comments: Issued Supplemental Site Investigation approval letter with Further

Map ID MAP FINDINGS
Direction

Distance

Elevation Site Database(s) EPA ID Number

## SOUTH REGION HS #2, SITE #8 (Continued)

S107735776

**EDR ID Number** 

Action determination due to Lead-Based Paint.

Completed Area Name: PROJECT WIDE Completed Sub Area Name: Not reported

Completed Document Type: Supplemental Site Investigation Tech Memo

Completed Date: 05/15/2006

Comments: Issued the letter version of comments. The first set of comments were

issued via electronic e-mail due to Los Angeles Unified School

District expedited construction schedule.

Completed Area Name: PROJECT WIDE
Completed Sub Area Name: Not reported
Completed Document Type: Remedial Action Plan

Completed Date: 01/31/2008

Comments: Issued the Final Remedial Action Plan (RAP) approval letter. In order

to provide the public an opportunity to review and comment on the draft RAP, IS and Negative Declaration (ND), the documents were made available for public review. A 30-day public comment period for the RAP was held from September 14, 2007 through October 15, 2007 with a public meeting held on October 2, 2007. DTSC received comments from four parties during the first public comment period and prepared a response to comments. A second 30-day public comment period for the RAP, IS and ND was held from December 28, 2007 through January 28, 2008. DTSC did not receive comments during the extended comment

period.

Completed Area Name: PROJECT WIDE Completed Sub Area Name: Not reported

Completed Document Type: Supplemental Site Investigation Tech Memo

Completed Date: 08/16/2006

Comments: Approved the Technical Memorandum via electronic mail with comments

on the groundwater table depths in the area.

Completed Area Name: PROJECT WIDE Completed Sub Area Name: Not reported

Completed Document Type: Supplemental Site Investigation Tech Memo

Completed Date: 09/25/2006

Comments: Approved the revised Groundwater Monitoring Installation-Technical

Memorandum via electronic mail.

Completed Area Name: PROJECT WIDE Completed Sub Area Name: Not reported

Completed Document Type: Supplemental Site Investigation Report

Completed Date: 05/07/2007

Comments: Issued Supplemental Site Investigation approval letter for lead-based

paint.

Completed Area Name: PROJECT WIDE Completed Sub Area Name: Not reported

Completed Document Type: Remedial Investigation Report

Completed Date: 03/21/2007 Comments: Not reported

Completed Area Name: PROJECT WIDE
Completed Sub Area Name: Not reported
Completed Document Type: Monitoring Plan
Completed Date: 04/13/2007

Map ID MAP FINDINGS
Direction

Direction Distance

Elevation Site Database(s) EPA ID Number

## SOUTH REGION HS #2, SITE #8 (Continued)

S107735776

**EDR ID Number** 

Comments: Approved the Groundwater Monitoring Well Installation-Technical

Memorandum via electronic mail.

Completed Area Name: PROJECT WIDE
Completed Sub Area Name: Not reported
Completed Document Type: Other Report
Completed Date: 04/12/2007

Comments: Issued a letter that outlines the action items that DTSC and LAUSD

agreed upon during the RAP meeting.

Completed Area Name: PROJECT WIDE Completed Sub Area Name: Not reported

Completed Document Type: Design/Implementation Workplan

Completed Date: 11/09/2007

Comments: Issued Remedial Design Document(RDD)approval letter.

Completed Area Name: PROJECT WIDE Completed Sub Area Name: Not reported

Completed Document Type: \*Correspondence - Received

Completed Date: 09/17/2007

Comments: DTSC and LAUSD signed and approved Form 4.15 8/17/07

Completed Area Name: PROJECT WIDE
Completed Sub Area Name: Not reported
Completed Document Type: Fact Sheets
Completed Date: 09/14/2007

Comments: LAUSD submitted a Fact Sheet for the RAP proposed cleanup plan.

Completed Area Name: PROJECT WIDE
Completed Sub Area Name: Not reported
Completed Document Type: Monitoring Report
Completed Date: 11/09/2007

Comments: The team reviewed the Ground Water Monitoring Report and concurs

additional groundwater sampling is not necessary.

Completed Area Name: PROJECT WIDE
Completed Sub Area Name: Not reported
Completed Document Type: Technical Workplan

Completed Date: 10/15/2007

Comments: Team has reviewed the pipeline removal workplan.

Completed Area Name: PROJECT WIDE
Completed Sub Area Name: Not reported
Completed Document Type: Public Notice
Completed Date: 12/20/2007

Comments: Approved the public comment extension post card. The public comment

period dates are from 12/27/07 - 1/27/08.

Completed Area Name: PROJECT WIDE
Completed Sub Area Name: Not reported
Completed Document Type: Public Notice
Completed Date: 12/20/2007

Comments: Approved the Public Notice. The public comment period starts 12/27/07

and ends 1/28/08.

Completed Area Name: PROJECT WIDE Completed Sub Area Name: Not reported

Map ID MAP FINDINGS Direction

Distance Elevation

**EDR ID Number EPA ID Number** Site Database(s)

## SOUTH REGION HS #2, SITE #8 (Continued)

S107735776

Removal Action Completion Report Completed Document Type:

Completed Date: 05/19/2008

Comments: Approved the RACR for the residential and northern commercial areas. Approximately 6,622 cubic yards of arsenic, lead and TPH impacted

soil were excavated and transported as non-RCRA waste. In addition, 333 cubic yards were transported offsite as RCRA hazardous waste.

PROJECT WIDE Completed Area Name: Completed Sub Area Name: Not reported

Completed Document Type: Removal Action Completion Report

Completed Date: 06/19/2008

On June 19, 2008 approved the RACR for the Southern Commercial, H.C. Comments:

> Lien Rubber, and Gage Parcel Areas. Approximately 43,165 cubic yards of impacted soil were excavated offsite as non-RCRA. In addition, 942

cubic yards of impacted soil was transported offsite as RCRA

hazardous waste.

Completed Area Name: **PROJECT WIDE** Completed Sub Area Name: Not reported

Removal Action Completion Report Completed Document Type:

Completed Date: 10/31/2008

Comments: Approved the RACR No. 3 for the pipeline assessment and Gage parcel

areas, RACR No. 3 is the third and final RACR for the site, RACR No. 3 documents the excavation and offsite disposal for 60,439 cubic

yards of TPH and VOCs impacted soil as non-RCRA waste. As part of the approved remedy an Operation Maintenance and Monitoring Plan (OMMP)

was prepared for supplemental vapor monitoring necessary for evaluating potential VOCs and TPH migration from off-site sources. In addition, LAUSD prepared a OMMP and Land Use Covenant (LUC) for the inspecting and monitoring arsenic impacted soil remaining on-site at

15 feet below ground surface on the Gage parcel.

Completed Area Name: PROJECT WIDE Completed Sub Area Name: Not reported Completed Document Type: Technical Report Completed Date: 07/09/2008

Comments: The Vapor Barrier Application Technical Memorandum provides a

> description for the proposed design and installation of the vapor barrier. The Technical Memorandum was submitted for the DTSC

administrative record.

Completed Area Name: PROJECT WIDE Completed Sub Area Name: Not reported

Completed Document Type: Removal Action Completion Report

Completed Date: 07/01/2008

Comments: Approved the Clarifier Removal Closure Report based on confirmation

soil sampling and soil gas conducted at Lot 196.

Completed Area Name: PROJECT WIDE Completed Sub Area Name: Not reported Completed Document Type: Other Report Completed Date: 07/17/2008

Comments: Approved the UST Closure Report for the removal of six UST tanks.

Completed Area Name: PROJECT WIDE Completed Sub Area Name: Not reported Completed Document Type: Other Report

Direction Distance

**EDR ID Number** Elevation Site **EPA ID Number** Database(s)

## SOUTH REGION HS #2, SITE #8 (Continued)

S107735776

Completed Date: 07/17/2008

Comments: Approved the UST Closure Report for the removal of one 100-gallon

single wall UST tank.

Completed Area Name: PROJECT WIDE Completed Sub Area Name: Not reported

Completed Document Type: \*Correspondence - Received

Completed Date: 07/07/2008

Received a letter from LADPW requesting the DTSC take the lead agency Comments:

role for the underground storage tank investigation.

Completed Area Name: PROJECT WIDE Completed Sub Area Name: Not reported Completed Document Type: Other Report Completed Date: 07/20/2008

Comments: Reviewed the Technical Memorandum for background information.

PROJECT WIDE Completed Area Name: Completed Sub Area Name: Not reported

Completed Document Type: Operations and Maintenance Report

Completed Date: 03/14/2011

Comments: DTSC approved the O&M report provided DTSC comments are incorporated

in future field work/reports

Completed Area Name: PROJECT WIDE Completed Sub Area Name: Not reported

Completed Document Type: Operations and Maintenance Report

Completed Date: 06/06/2011

Comments: DTSc concurred with the report provided the District addresses

attached comments during field work/next report

Completed Area Name: PROJECT WIDE Completed Sub Area Name: Not reported

Completed Document Type: Operations and Maintenance Report

Completed Date: 08/01/2011

Comments: DTSC reviewed the O&M report and had no comments.

Completed Area Name: PROJECT WIDE Completed Sub Area Name: Not reported

Completed Document Type: Operations and Maintenance Report

Completed Date: 10/03/2011

Comments: DTSC reviewed the O&M report and had no comments

Completed Area Name: PROJECT WIDE Completed Sub Area Name: Not reported

Completed Document Type: Operations and Maintenance Report

Completed Date: 01/25/2012

Comments: DTSC reviewed the O&M report with no comments

PROJECT WIDE Completed Area Name: Not reported Completed Sub Area Name:

Completed Document Type: Operations and Maintenance Report

Completed Date: 05/07/2012

Comments: DTSC approved the O&M report provided DTSC comments are incorporated

in future field work/reports.

Completed Area Name: PROJECT WIDE

Direction Distance

Elevation Site Database(s) EPA ID Number

## SOUTH REGION HS #2, SITE #8 (Continued)

S107735776

**EDR ID Number** 

Completed Sub Area Name: Not reported

Completed Document Type: Operations and Maintenance Report

Completed Date: 07/24/2012

Comments: DTSC approved the O&M report without any comments

Completed Area Name: PROJECT WIDE Completed Sub Area Name: Not reported

Completed Document Type: Operations and Maintenance Report

Completed Date: 03/11/2013

Comments: DTSC requested continuation of the soil gas O&M program on a

semi-annual basis.

Completed Area Name: PROJECT WIDE Completed Sub Area Name: Not reported

Completed Document Type: Operations and Maintenance Report

Completed Date: 03/11/2013

Comments: DTSC requested continuation of soil gas O&M program on a semi-annual

basis.

Completed Area Name: PROJECT WIDE Completed Sub Area Name: Not reported

Completed Document Type: Operations and Maintenance Report

Completed Date: 10/31/2013

Comments: Additional sampling will be conducted to verify the VOCs are not

onsite

Completed Area Name: PROJECT WIDE
Completed Sub Area Name: Not reported
Completed Document Type: Monitoring Report
Completed Date: 02/12/2014

Comments: DTSC approved the vapor probe installation and sampling report

Completed Area Name: PROJECT WIDE Completed Sub Area Name: Not reported

Completed Document Type: Operations and Maintenance Report

Completed Date: 05/07/2014

Comments: DTSC approved the monitoring report with a NFA determination

Completed Area Name: PROJECT WIDE
Completed Sub Area Name: Not reported
Completed Designant Types

E. Voer Region Re-

Completed Document Type: 5 Year Review Reports

Completed Date: 02/23/2015

Comments: DTSC reviewed the combined annual inspection report and 5-year review

report and finds the remedy to be protective of human health and the

environment.

Completed Area Name: PROJECT WIDE Completed Sub Area Name: Not reported

Completed Document Type: Land Use Restriction Monitoring Report

Completed Date: 05/04/2016

Comments: DTSC approved the annual land use covenant inspection report

Completed Area Name: PROJECT WIDE Completed Sub Area Name: Not reported

Completed Document Type: Land Use Restriction Monitoring Report

Completed Date: 04/09/2015

Comments: DTSC approved the combined 2014 LUC annual inspection and 5-year

Direction Distance

Elevation Site Database(s) EPA ID Number

## SOUTH REGION HS #2, SITE #8 (Continued)

S107735776

**EDR ID Number** 

review report

Completed Area Name: PROJECT WIDE
Completed Sub Area Name: Not reported
Completed Document Type: Correspondence
Completed Date: 10/14/2009

Comments: DSTC referred the offsite pipelines to the RWQCB for followup

Completed Area Name: PROJECT WIDE Completed Sub Area Name: Not reported

Completed Document Type: Site Inspections/Visit (Non LUR)

Completed Date: 02/18/2005 Comments: Not reported

Completed Area Name: PROJECT WIDE Completed Sub Area Name: Not reported

Completed Document Type: CEQA - Initial Study/ Environmental Impact Report

Completed Date: 11/09/2007

Comments: Negative Declaration and Notice of Determination approved. Final RAP

approved also for implementation.

Completed Area Name: PROJECT WIDE
Completed Sub Area Name: Not reported
Completed Document Type: Land Use Restriction
Completed Date: 08/02/2010

Comments: DTSC recorded a land use covenant with the County of Los Angeles

Future Area Name: PROJECT WIDE Future Sub Area Name: Not reported

Future Document Type: 5 Year Review Reports

Future Due Date: 2020
Schedule Area Name: Not reported
Schedule Sub Area Name: Not reported
Schedule Document Type: Not reported
Schedule Due Date: Not reported
Schedule Revised Date: Not reported

DEED:

Envirostor ID: 60000076
Area: PROJECT WIDE
Sub Area: Not reported
Site Type: SCHOOL CLEANUP

Status: CERTIFIED O&M - LAND USE RESTRICTIONS ONLY

Agency: Not reported
Covenant Uploaded: Not reported
Deed Date(s): 08/02/2010

TROJAN METAL PRODUCTS INC RCRA-SQG 1000265388
735 E GAGE AVE ENVIROSTOR CAD076223619

1/2-1 LOS ANGELES, CA 90001 FINDS 0.954 mi. ECHO 5038 ft. EMI HAZNET

Relative:

40

North

Higher RCRA-SQG:

Date form received by agency: 09/01/1996

Actual: Facility name: TROJAN METAL PRODUCTS INC

161 ft.

MAP FINDINGS Map ID

Direction Distance

**EDR ID Number** Elevation Site Database(s) **EPA ID Number** 

### TROJAN METAL PRODUCTS INC (Continued)

1000265388

Facility address: 735 E GAGE AVE

LOS ANGELES, CA 90001

CAD076223619 EPA ID: Mailing address: E GAGE AVE

LOS ANGELES, CA 90001

Contact: Not reported Contact address: Not reported Not reported

US Contact country:

Contact telephone: Not reported Not reported Contact email:

EPA Region: 09

Classification: Small Small Quantity Generator

Description: Handler: generates more than 100 and less than 1000 kg of hazardous

> waste during any calendar month and accumulates less than 6000 kg of hazardous waste at any time; or generates 100 kg or less of hazardous waste during any calendar month, and accumulates more than 1000 kg of

hazardous waste at any time

Owner/Operator Summary:

TROJAN METAL PRODUCTS Owner/operator name:

Owner/operator address: NOT REQUIRED

NOT REQUIRED, ME 99999

Owner/operator country: Not reported Owner/operator telephone: (415) 555-1212 Legal status: Private Owner/Operator Type: Owner

Owner/Op start date: Not reported Owner/Op end date: Not reported

NOT REQUIRED Owner/operator name: Owner/operator address: **NOT REQUIRED** 

NOT REQUIRED, ME 99999

Owner/operator country: Not reported (415) 555-1212 Owner/operator telephone: Legal status: Private Owner/Operator Type: Operator Owner/Op start date: Not reported Owner/Op end date: Not reported

Handler Activities Summary:

U.S. importer of hazardous waste: No Mixed waste (haz. and radioactive): No Recycler of hazardous waste: No Transporter of hazardous waste: No Treater, storer or disposer of HW: No Underground injection activity: No On-site burner exemption: No Furnace exemption: No Used oil fuel burner: No Used oil processor: No User oil refiner: No Used oil fuel marketer to burner: No Used oil Specification marketer: No Used oil transfer facility: No Used oil transporter: No

Direction Distance Elevation

on Site Database(s) EPA ID Number

### TROJAN METAL PRODUCTS INC (Continued)

1000265388

**EDR ID Number** 

Violation Status: No violations found

**ENVIROSTOR:** 

Lead Agency:

Facility ID: 60002328 Status: Active Status Date: 03/15/2016 Site Code: 301751 Evaluation Site Type: Site Type Detailed: Evaluation Acres: NPL: NO **SMBRP** Regulatory Agencies:

Program Manager: Narine Aghakiant Supervisor: Javier Hinojosa Division Branch: Cleanup Chatsworth

**SMBRP** 

Assembly: , 59
Senate: , 30
Special Program: EPA - PASI
Restricted Use: NO

Site Mgmt Req: NONE SPECIFIED Funding: EPA Grant Latitude: 33.98231 Longitude: -118.2617

APN: NONE SPECIFIED
Past Use: NONE SPECIFIED
Potential COC: NONE SPECIFIED
Confirmed COC: NONE SPECIFIED
Potential Description: NONE SPECIFIED
Alias Name: 301751

Alias Type: Project Code (Site Code)

Alias Name: 60002328

Alias Type: Envirostor ID Number

Completed Info:

Completed Area Name: PROJECT WIDE Completed Sub Area Name: Not reported

Completed Document Type: PA/SI Site Screening

Completed Date: 06/17/2016
Comments: Not reported

Future Area Name: Not reported Future Sub Area Name: Not reported Future Document Type: Not reported Future Due Date: Not reported Not reported Schedule Area Name: Not reported Schedule Sub Area Name: Schedule Document Type: Not reported Schedule Due Date: Not reported Schedule Revised Date: Not reported

FINDS:

Registry ID: 110002658357

Environmental Interest/Information System
HAZARDOUS AIR POLLUTANT MAJOR

Direction Distance Elevation

on Site Database(s) EPA ID Number

## TROJAN METAL PRODUCTS INC (Continued)

1000265388

**EDR ID Number** 

RCRAInfo is a national information system that supports the Resource Conservation and Recovery Act (RCRA) program through the tracking of events and activities related to facilities that generate, transport, and treat, store, or dispose of hazardous waste. RCRAInfo allows RCRA program staff to track the notification, permit, compliance, and corrective action activities required under RCRA.

<u>Click this hyperlink</u> while viewing on your computer to access additional FINDS: detail in the EDR Site Report.

ECHO:

Envid: 1000265388 Registry ID: 110002658357

DFR URL: http://echo.epa.gov/detailed-facility-report?fid=110002658357

EMI:

 Year:
 1987

 County Code:
 19

 Air Basin:
 SC

 Facility ID:
 10366

 Air District Name:
 SC

 SIC Code:
 3444

Air District Name: SOUTH COAST AQMD

Community Health Air Pollution Info System: Not reported Consolidated Emission Reporting Rule: Not reported

Total Organic Hydrocarbon Gases Tons/Yr: 19
Reactive Organic Gases Tons/Yr: 8
Carbon Monoxide Emissions Tons/Yr: 0
NOX - Oxides of Nitrogen Tons/Yr: 0
SOX - Oxides of Sulphur Tons/Yr: 0
Particulate Matter Tons/Yr: 0
Part. Matter 10 Micrometers and Smllr Tons/Yr:0

 Year:
 1990

 County Code:
 19

 Air Basin:
 SC

 Facility ID:
 10366

 Air District Name:
 SC

 SIC Code:
 3444

Air District Name: SOUTH COAST AQMD

Community Health Air Pollution Info System: Not reported Consolidated Emission Reporting Rule: Not reported

Total Organic Hydrocarbon Gases Tons/Yr: 10
Reactive Organic Gases Tons/Yr: 3
Carbon Monoxide Emissions Tons/Yr: 0
NOX - Oxides of Nitrogen Tons/Yr: 0
SOX - Oxides of Sulphur Tons/Yr: 0
Particulate Matter Tons/Yr: 0
Part. Matter 10 Micrometers and Smllr Tons/Yr:0

 Year:
 1995

 County Code:
 19

 Air Basin:
 SC

 Facility ID:
 10366

 Air District Name:
 SC

Direction Distance

Elevation Site Database(s) EPA ID Number

### TROJAN METAL PRODUCTS INC (Continued)

1000265388

**EDR ID Number** 

SIC Code: 3444

Air District Name: SOUTH COAST AQMD

Community Health Air Pollution Info System: Not reported Consolidated Emission Reporting Rule: Not reported

Total Organic Hydrocarbon Gases Tons/Yr: 6
Reactive Organic Gases Tons/Yr: 2
Carbon Monoxide Emissions Tons/Yr: 0
NOX - Oxides of Nitrogen Tons/Yr: 0
SOX - Oxides of Sulphur Tons/Yr: 0
Particulate Matter Tons/Yr: 0
Part. Matter 10 Micrometers and Smllr Tons/Yr:0

HAZNET:

envid: 1000265388 Year: 1995

GEPAID: CAD076223619

Contact: TROJAN METAL PRODUCTS

Telephone: 0000000000
Mailing Name: Not reported
Mailing Address: 735 E GAGE AVE

Mailing City, St, Zip: LOS ANGELES, CA 900010000

Gen County: Not reported
TSD EPA ID: CAD000088252
TSD County: Not reported

Waste Category: Other inorganic solid waste

Disposal Method: Transfer Station

Tons: .1500
Cat Decode: Not reported
Method Decode: Not reported
Facility County: Los Angeles

envid: 1000265388

Year: 1995

GEPAID: CAD076223619

Contact: TROJAN METAL PRODUCTS

Telephone: 0000000000
Mailing Name: Not reported
Mailing Address: 735 E GAGE AVE

Mailing City,St,Zip: LOS ANGELES, CA 900010000

Gen County: Not reported
TSD EPA ID: CAD000088252
TSD County: Not reported

Waste Category: Off-specification, aged or surplus organics

Disposal Method: Transfer Station

Tons: .1251

Cat Decode: Not reported Method Decode: Not reported Facility County: Los Angeles

envid: 1000265388 Year: 1995

GEPAID: CAD076223619

Contact: TROJAN METAL PRODUCTS

Telephone: 0000000000
Mailing Name: Not reported
Mailing Address: 735 E GAGE AVE

Mailing City, St, Zip: LOS ANGELES, CA 900010000

Direction Distance

**EDR ID Number** Elevation Site Database(s) **EPA ID Number** 

## TROJAN METAL PRODUCTS INC (Continued)

1000265388

Gen County: Not reported CAD000088252 TSD EPA ID: TSD County: Not reported

Alkaline solution without metals pH >= 12.5 Waste Category:

Disposal Method: **Transfer Station** 

Tons: .2293 Cat Decode: Not reported Method Decode: Not reported Facility County: Los Angeles

envid: 1000265388 Year: 1994

CAD076223619 GEPAID:

Contact: TROJAN METAL PRODUCTS

Telephone: 000000000 Mailing Name: Not reported Mailing Address: 735 E GAGE AVE

Mailing City, St, Zip: LOS ANGELES, CA 900010000

Gen County: Not reported TSD EPA ID: CAD008364432 TSD County: Not reported

Waste Category: Halogenated solvents (chloroforms, methyl chloride, perchloroethylene,

etc)

Disposal Method: Recycler Tons: 4.8789 Cat Decode: Not reported Method Decode: Not reported Facility County: Los Angeles

PRPSD CHARTER SCHOOL AT 8145 & 8205 BEACH ST.

**ENVIROSTOR** S112205491 **SCH** N/A

1/2-1 LOS ANGELES, CA 90001

0.972 mi. 5133 ft.

41

**ESE** 

**ENVIROSTOR:** Relative:

Facility ID: 60001832 Lower Status: No Further Action Actual: 05/06/2013 Status Date: 137 ft. Site Code: 404882

8145 AND 8205 BEACH STREET

Site Type: School Investigation

Site Type Detailed: School Acres: 3 NPL: NO **SMBRP** Regulatory Agencies: Lead Agency: **SMBRP** 

Program Manager: Johnson Abraham Supervisor: Shahir Haddad

Division Branch: Southern California Schools & Brownfields Outreach

Assembly: 52 Senate: 33

Special Program: Not reported

Restricted Use: NO

Site Mgmt Req: NONE SPECIFIED Funding: Responsible Party Latitude: 33.96468

Longitude: -118.2420

APN: 6027-015-003, 6027-015-004

MAP FINDINGS Map ID

Direction Distance

**EDR ID Number** Elevation Site Database(s) **EPA ID Number** 

## PRPSD CHARTER SCHOOL AT 8145 & 8205 BEACH ST. (Continued)

S112205491

Past Use: MANUFACTURING - LUMBER/WOOD PRODUCTS, RETAIL, UNDERGROUND STORAGE

**TANKS** 

Potential COC: Under Investigation Confirmed COC: 31001-NO

Potential Description: UE

Green Dot Charter School Alias Name:

Alias Type: Alternate Name

Alias Name: **Proposed Charter School** 

Alias Type: Alternate Name Alias Name: 6027-015-003

Alias Type: APN

Alias Name: 6027-015-004

Alias Type: APN Alias Name: 404882

Alias Type: Project Code (Site Code)

Alias Name: 60001832

Alias Type: **Envirostor ID Number** 

Completed Info:

PROJECT WIDE Completed Area Name: Completed Sub Area Name: Not reported

Preliminary Endangerment Assessment Workplan Completed Document Type:

Completed Date: 01/02/2013 Comments: Not reported

PROJECT WIDE Completed Area Name: Completed Sub Area Name: Not reported

Preliminary Endangerment Assessment Report Completed Document Type:

Completed Date: 05/06/2013 Comments: Not reported

Completed Area Name: PROJECT WIDE Completed Sub Area Name: Not reported

Completed Document Type: Cost Recovery Closeout Memo

Completed Date: 05/16/2013 Comments: Not reported

Completed Area Name: **PROJECT WIDE** Completed Sub Area Name: Not reported

Completed Document Type: **Environmental Oversight Agreement** 

Completed Date: 11/27/2012

Fully executed EOA send (FedEx) to Green Dot. Comments:

Future Area Name: Not reported Future Sub Area Name: Not reported Not reported Future Document Type: Future Due Date: Not reported Schedule Area Name: Not reported Schedule Sub Area Name: Not reported Not reported Schedule Document Type: Schedule Due Date: Not reported Schedule Revised Date: Not reported

SCH:

Facility ID: 60001832

Site Type: School Investigation

MAP FINDINGS Map ID

Direction Distance

Elevation Site Database(s) **EPA ID Number** 

### PRPSD CHARTER SCHOOL AT 8145 & 8205 BEACH ST. (Continued)

S112205491

**EDR ID Number** 

Site Type Detail: School

NONE SPECIFIED Site Mgmt. Req.:

Acres: 3 National Priorities List: NO Cleanup Oversight Agencies: **SMBRP** Lead Agency: **SMBRP** 

Lead Agency Description: DTSC - Site Cleanup Program

Project Manager: Johnson Abraham Supervisor: Shahir Haddad

Division Branch: Southern California Schools & Brownfields Outreach

404882 Site Code: Assembly: 52 Senate: 33

Special Program Status: Not reported Status: No Further Action Status Date: 05/06/2013

Restricted Use: NO

Funding: Responsible Party

Latitude: 33.96468 Longitude: -118.2420

APN: 6027-015-003, 6027-015-004

Past Use: MANUFACTURING - LUMBER/WOOD PRODUCTS, RETAIL, UNDERGROUND STORAGE

**TANKS** 

Potential COC: Under Investigation

31001-NO Confirmed COC:

Potential Description: UE

Alias Name: Green Dot Charter School

Alias Type: Alternate Name Alias Name:

**Proposed Charter School** 

Alias Type: Alternate Name 6027-015-003 Alias Name:

Alias Type: APN

Alias Name: 6027-015-004

Alias Type: APN 404882 Alias Name:

Project Code (Site Code) Alias Type:

Alias Name: 60001832

Alias Type: **Envirostor ID Number** 

Completed Info:

PROJECT WIDE Completed Area Name: Completed Sub Area Name: Not reported

Completed Document Type: Preliminary Endangerment Assessment Workplan

Completed Date: 01/02/2013 Comments: Not reported

PROJECT WIDE Completed Area Name: Completed Sub Area Name: Not reported

Completed Document Type: Preliminary Endangerment Assessment Report

Completed Date: 05/06/2013 Comments: Not reported

Completed Area Name: PROJECT WIDE Completed Sub Area Name: Not reported

Cost Recovery Closeout Memo Completed Document Type:

Completed Date: 05/16/2013 Comments: Not reported

Direction Distance

Distance Elevation Site EDR ID Number

EDR ID Number

EPA ID Number

### PRPSD CHARTER SCHOOL AT 8145 & 8205 BEACH ST. (Continued)

S112205491

S117038731

N/A

**ENVIROSTOR** 

Completed Area Name: PROJECT WIDE Completed Sub Area Name: Not reported

Completed Document Type: Environmental Oversight Agreement

Completed Date: 11/27/2012

Comments: Fully executed EOA send (FedEx) to Green Dot.

Future Area Name: Not reported Not reported Future Sub Area Name: Future Document Type: Not reported Future Due Date: Not reported Schedule Area Name: Not reported Not reported Schedule Sub Area Name: Schedule Document Type: Not reported Schedule Due Date: Not reported Schedule Revised Date: Not reported

\_\_\_\_\_

I42 MODINE WESTERN INC.North 6309 SOUTH CENTRAL AVENUEI/2-1 LOS ANGLES, CA 90001

0.989 mi.

5221 ft. Site 2 of 3 in cluster I

Relative ENVIROSTOR:

Relative: ENVIROSTOR:
Higher Facility ID: 60002092

Status: Inactive - Needs Evaluation

 Actual:
 Status Date:
 09/09/2014

 163 ft.
 Site Code:
 301088

 Site Type:
 Evaluation

Site Type Detailed: Evaluation
Acres: 1
NPL: NO
Regulatory Agencies: SMBRP
Lead Agency: SMBRP

Program Manager: Folashade Simpson
Supervisor: Sayareh Amirebrahimi
Division Branch: Cleanup Chatsworth
Assembly: Not reported
Senate: Not reported
Special Program: EPA - PASI

Restricted Use: NO

Site Mgmt Req: NONE SPECIFIED Funding: EPA Grant

Latitude: 0 Longitude: 0

APN: NONE SPECIFIED
Past Use: NONE SPECIFIED
Potential COC: NONE SPECIFIED
Confirmed COC: NONE SPECIFIED
Potential Description: NONE SPECIFIED
Alias Name: 301088

Alias Name. 501000

Alias Type: Project Code (Site Code)

Alias Name: 60002092

Alias Type: Envirostor ID Number

Completed Info:

Completed Area Name: Not reported Completed Sub Area Name: Not reported Completed Document Type: Not reported

Direction Distance

**EDR ID Number** Elevation Site **EPA ID Number** Database(s)

**MODINE WESTERN INC. (Continued)** 

S117038731

S100833379

N/A

Completed Date: Not reported Not reported Comments:

Future Area Name: Not reported Future Sub Area Name: Not reported Not reported Future Document Type: Not reported Future Due Date: Schedule Area Name: Not reported Schedule Sub Area Name: Not reported Schedule Document Type: Not reported Schedule Due Date: Not reported Schedule Revised Date: Not reported

143 **ESKIMO RADIATOR** 

North **6309 SOUTH CENTRAL AVENUE** 1/2-1 LOS ANGELES, CA 90001

0.989 mi.

Site 3 of 3 in cluster I 5221 ft.

CA BOND EXP. PLAN: Relative:

Reponsible Party: DETAILED SITE EXPENDITURE PLAN Higher

Project Revenue Source Company: Not reported Actual: Project Revenue Source Addr: Not reported 163 ft. Project Revenue Source City, St, Zip: Not reported

> Project Revenue Source Desc: The RPs have been found to be in noncompliance with an order issued by the

> > Department, Therefore, it will be necessary to utilize Bond funds to remediate this site. DHS will undertake appropriate cost recovery actions. This site has not been identified as a National Priorities List (NPL) site, nor does it appear to be a likely NPL Candidate in the future. Therefore, it appears unlikely that federal funds are a viable source of revenue for this site. Eskimo Radiator is a manufacturer of radiators, primarily for automobiles.

CA BOND EXP. PLAN

Site Description: Hazardous Waste Desc: Three successive interim status inspections noted poor waste handling practices

associated with the treatment/storage area of the facility. Hydrobromic acid flux from the soldering operation had been neutralized with lime in open steel tanks prior to transportation for offsite disposal. Miscellaneous materials were also stored in this area. Levels of zinc and lead, significantly above

background, have been detected in soil samples.

Not reported Not reported

Not reported Not reported

Threat To Public Health & Env:

The area of contamination is relatively small and may be underlain by concrete

and/or asphalt paving. There is some potential for direct contact exposure by

migration of airborne particulates or ingestion of site soils.

Site Activity Status: The contaminated area was excavated in November, 1984; the soil was disposed of

at a Class 1 landfill. Post excavation sampling revealed residual

contamination. The Department found the RP in noncompliance with the RAO in July, 1988. The Department has finalized the RAP and will conduct the remaining

excavation work. The RP has filed a Writ of Mandate, challenging the

recommended remediation. Therefore, the RAP implementation may be delayed.

Count: 5 records. ORPHAN SUMMARY

City	EDR ID	Site Name	Site Address	Zip	Database(s)
LOS ANGELES	S108195973	SOUTH REGION HIGH SCHOOL #12, SITE	E. 87TH STREET/S. AVALON BOULE	90003	ENVIROSTOR, SCH, DEED
LOS ANGELES	S107737378	SOUTH REGION ES #1 SITE 5 5640014	WEST 90TH STREET/SOUTH MAIN ST	90003	ENVIROSTOR, SCH
LOS ANGELES	S110711857	SOUTH CENTRAL DISCOVERY PROJECT	SOUTH CENTRAL LOS ANGELES AREA	90001	RESPONSE, ENVIROSTOR
LOS ANGELES	S107737379	SOUTH REGION ES #2, SITE 6A 564001	S. CENTRAL/EAST FLORENCE	90001	ENVIROSTOR, SCH
LOS ANGELES	S108723965		VACANT LOT BEHIND 6515 S MCKIN	90001	CDL

To maintain currency of the following federal and state databases, EDR contacts the appropriate governmental agency on a monthly or quarterly basis, as required.

**Number of Days to Update:** Provides confirmation that EDR is reporting records that have been updated within 90 days from the date the government agency made the information available to the public.

### STANDARD ENVIRONMENTAL RECORDS

#### Federal NPL site list

NPL: National Priority List

National Priorities List (Superfund). The NPL is a subset of CERCLIS and identifies over 1,200 sites for priority cleanup under the Superfund Program. NPL sites may encompass relatively large areas. As such, EDR provides polygon coverage for over 1,000 NPL site boundaries produced by EPA's Environmental Photographic Interpretation Center (EPIC) and regional EPA offices.

Date of Government Version: 04/05/2017 Source
Date Data Arrived at EDR: 04/21/2017 Teleph

Date Made Active in Reports: 05/12/2017

Number of Days to Update: 21

Source: EPA Telephone: N/A

Last EDR Contact: 04/21/2017

Next Scheduled EDR Contact: 07/17/2017 Data Release Frequency: Quarterly

**NPL Site Boundaries** 

Sources:

EPA's Environmental Photographic Interpretation Center (EPIC)

Telephone: 202-564-7333

EPA Region 1 EPA Region 6

Telephone 617-918-1143 Telephone: 214-655-6659

EPA Region 3 EPA Region 7

Telephone 215-814-5418 Telephone: 913-551-7247

EPA Region 4 EPA Region 8

Telephone 404-562-8033 Telephone: 303-312-6774

EPA Region 5 EPA Region 9

Telephone 312-886-6686 Telephone: 415-947-4246

EPA Region 10

Telephone 206-553-8665

Proposed NPL: Proposed National Priority List Sites

A site that has been proposed for listing on the National Priorities List through the issuance of a proposed rule in the Federal Register. EPA then accepts public comments on the site, responds to the comments, and places on the NPL those sites that continue to meet the requirements for listing.

Date of Government Version: 04/05/2017
Date Data Arrived at EDR: 04/21/2017

Date Made Active in Reports: 05/12/2017

Number of Days to Update: 21

Source: EPA Telephone: N/A

Last EDR Contact: 04/21/2017

Next Scheduled EDR Contact: 07/17/2017 Data Release Frequency: Quarterly

NPL LIENS: Federal Superfund Liens

Federal Superfund Liens. Under the authority granted the USEPA by CERCLA of 1980, the USEPA has the authority to file liens against real property in order to recover remedial action expenditures or when the property owner received notification of potential liability. USEPA compiles a listing of filed notices of Superfund Liens.

Date of Government Version: 10/15/1991 Date Data Arrived at EDR: 02/02/1994 Date Made Active in Reports: 03/30/1994

Number of Days to Update: 56

Source: EPA

Telephone: 202-564-4267 Last EDR Contact: 08/15/2011

Next Scheduled EDR Contact: 11/28/2011 Data Release Frequency: No Update Planned

#### Federal Delisted NPL site list

Delisted NPL: National Priority List Deletions

The National Oil and Hazardous Substances Pollution Contingency Plan (NCP) establishes the criteria that the EPA uses to delete sites from the NPL. In accordance with 40 CFR 300.425.(e), sites may be deleted from the NPL where no further response is appropriate.

Date of Government Version: 04/05/2017 Date Data Arrived at EDR: 04/21/2017 Date Made Active in Reports: 05/12/2017

Number of Days to Update: 21

Source: EPA Telephone: N/A

Last EDR Contact: 04/21/2017

Next Scheduled EDR Contact: 07/17/2017 Data Release Frequency: Quarterly

#### Federal CERCLIS list

FEDERAL FACILITY: Federal Facility Site Information listing

A listing of National Priority List (NPL) and Base Realignment and Closure (BRAC) sites found in the Comprehensive Environmental Response, Compensation and Liability Information System (CERCLIS) Database where EPA Federal Facilities Restoration and Reuse Office is involved in cleanup activities.

Date of Government Version: 11/07/2016
Date Data Arrived at EDR: 01/05/2017
Date Made Active in Reports: 04/07/2017

Number of Days to Update: 92

Source: Environmental Protection Agency

Telephone: 703-603-8704 Last EDR Contact: 04/07/2017

Next Scheduled EDR Contact: 07/17/2017 Data Release Frequency: Varies

### SEMS: Superfund Enterprise Management System

SEMS (Superfund Enterprise Management System) tracks hazardous waste sites, potentially hazardous waste sites, and remedial activities performed in support of EPA's Superfund Program across the United States. The list was formerly know as CERCLIS, renamed to SEMS by the EPA in 2015. The list contains data on potentially hazardous waste sites that have been reported to the USEPA by states, municipalities, private companies and private persons, pursuant to Section 103 of the Comprehensive Environmental Response, Compensation, and Liability Act (CERCLA). This dataset also contains sites which are either proposed to or on the National Priorities List (NPL) and the sites which are in the screening and assessment phase for possible inclusion on the NPL.

Date of Government Version: 02/07/2017 Date Data Arrived at EDR: 04/19/2017 Date Made Active in Reports: 05/05/2017

Number of Days to Update: 16

Source: EPA

Telephone: 800-424-9346 Last EDR Contact: 04/21/2017

Next Scheduled EDR Contact: 07/31/2017 Data Release Frequency: Quarterly

### Federal CERCLIS NFRAP site list

SEMS-ARCHIVE: Superfund Enterprise Management System Archive

SEMS-ARCHIVE (Superfund Enterprise Management System Archive) tracks sites that have no further interest under the Federal Superfund Program based on available information. The list was formerly known as the CERCLIS-NFRAP, renamed to SEMS ARCHIVE by the EPA in 2015. EPA may perform a minimal level of assessment work at a site while it is archived if site conditions change and/or new information becomes available. Archived sites have been removed and archived from the inventory of SEMS sites. Archived status indicates that, to the best of EPA's knowledge, assessment at a site has been completed and that EPA has determined no further steps will be taken to list the site on the National Priorities List (NPL), unless information indicates this decision was not appropriate or other considerations require a recommendation for listing at a later time. The decision does not necessarily mean that there is no hazard associated with a given site; it only means that based upon available information, the location is not judged to be potential NPL site.

Date of Government Version: 02/07/2017 Date Data Arrived at EDR: 04/19/2017 Date Made Active in Reports: 05/05/2017

Number of Days to Update: 16

Source: EPA

Telephone: 800-424-9346 Last EDR Contact: 04/25/2017

Next Scheduled EDR Contact: 07/31/2017 Data Release Frequency: Quarterly

### Federal RCRA CORRACTS facilities list

CORRACTS: Corrective Action Report

CORRACTS identifies hazardous waste handlers with RCRA corrective action activity.

Date of Government Version: 12/12/2016 Date Data Arrived at EDR: 12/28/2016 Date Made Active in Reports: 02/10/2017

Number of Days to Update: 44

Source: EPA

Telephone: 800-424-9346 Last EDR Contact: 05/02/2017

Next Scheduled EDR Contact: 04/10/2017 Data Release Frequency: Quarterly

#### Federal RCRA non-CORRACTS TSD facilities list

RCRA-TSDF: RCRA - Treatment, Storage and Disposal

RCRAInfo is EPA's comprehensive information system, providing access to data supporting the Resource Conservation and Recovery Act (RCRA) of 1976 and the Hazardous and Solid Waste Amendments (HSWA) of 1984. The database includes selective information on sites which generate, transport, store, treat and/or dispose of hazardous waste as defined by the Resource Conservation and Recovery Act (RCRA). Transporters are individuals or entities that move hazardous waste from the generator offsite to a facility that can recycle, treat, store, or dispose of the waste. TSDFs treat, store, or dispose of the waste.

Date of Government Version: 12/12/2016 Date Data Arrived at EDR: 12/28/2016 Date Made Active in Reports: 02/10/2017

Number of Days to Update: 44

Source: Environmental Protection Agency

Telephone: (415) 495-8895 Last EDR Contact: 05/02/2017

Next Scheduled EDR Contact: 04/10/2017 Data Release Frequency: Quarterly

## Federal RCRA generators list

RCRA-LQG: RCRA - Large Quantity Generators

RCRAInfo is EPA's comprehensive information system, providing access to data supporting the Resource Conservation and Recovery Act (RCRA) of 1976 and the Hazardous and Solid Waste Amendments (HSWA) of 1984. The database includes selective information on sites which generate, transport, store, treat and/or dispose of hazardous waste as defined by the Resource Conservation and Recovery Act (RCRA). Large quantity generators (LQGs) generate over 1,000 kilograms (kg) of hazardous waste, or over 1 kg of acutely hazardous waste per month.

Date of Government Version: 12/12/2016 Date Data Arrived at EDR: 12/28/2016 Date Made Active in Reports: 02/10/2017

Number of Days to Update: 44

Source: Environmental Protection Agency

Telephone: (415) 495-8895 Last EDR Contact: 05/02/2017

Next Scheduled EDR Contact: 04/10/2017 Data Release Frequency: Quarterly

### RCRA-SQG: RCRA - Small Quantity Generators

RCRAInfo is EPA's comprehensive information system, providing access to data supporting the Resource Conservation and Recovery Act (RCRA) of 1976 and the Hazardous and Solid Waste Amendments (HSWA) of 1984. The database includes selective information on sites which generate, transport, store, treat and/or dispose of hazardous waste as defined by the Resource Conservation and Recovery Act (RCRA). Small quantity generators (SQGs) generate between 100 kg and 1,000 kg of hazardous waste per month.

Date of Government Version: 12/12/2016 Date Data Arrived at EDR: 12/28/2016 Date Made Active in Reports: 02/10/2017

Number of Days to Update: 44

Source: Environmental Protection Agency

Telephone: (415) 495-8895 Last EDR Contact: 05/02/2017

Next Scheduled EDR Contact: 04/10/2017 Data Release Frequency: Quarterly

### RCRA-CESQG: RCRA - Conditionally Exempt Small Quantity Generators

RCRAInfo is EPA's comprehensive information system, providing access to data supporting the Resource Conservation and Recovery Act (RCRA) of 1976 and the Hazardous and Solid Waste Amendments (HSWA) of 1984. The database includes selective information on sites which generate, transport, store, treat and/or dispose of hazardous waste as defined by the Resource Conservation and Recovery Act (RCRA). Conditionally exempt small quantity generators (CESQGs) generate less than 100 kg of hazardous waste, or less than 1 kg of acutely hazardous waste per month.

Date of Government Version: 12/12/2016 Date Data Arrived at EDR: 12/28/2016 Date Made Active in Reports: 02/10/2017

Number of Days to Update: 44

Source: Environmental Protection Agency

Telephone: (415) 495-8895 Last EDR Contact: 05/02/2017

Next Scheduled EDR Contact: 04/10/2017 Data Release Frequency: Varies

### Federal institutional controls / engineering controls registries

### LUCIS: Land Use Control Information System

LUCIS contains records of land use control information pertaining to the former Navy Base Realignment and Closure properties.

Date of Government Version: 12/28/2016 Date Data Arrived at EDR: 01/04/2017 Date Made Active in Reports: 04/07/2017

Number of Days to Update: 93

Source: Department of the Navy Telephone: 843-820-7326 Last EDR Contact: 05/15/2017

Next Scheduled EDR Contact: 08/28/2017 Data Release Frequency: Varies

### US ENG CONTROLS: Engineering Controls Sites List

A listing of sites with engineering controls in place. Engineering controls include various forms of caps, building foundations, liners, and treatment methods to create pathway elimination for regulated substances to enter environmental media or effect human health.

Date of Government Version: 11/15/2016 Date Data Arrived at EDR: 11/29/2016 Date Made Active in Reports: 02/03/2017

Number of Days to Update: 66

Source: Environmental Protection Agency

Telephone: 703-603-0695 Last EDR Contact: 05/31/2017

Next Scheduled EDR Contact: 09/11/2017 Data Release Frequency: Varies

### US INST CONTROL: Sites with Institutional Controls

A listing of sites with institutional controls in place. Institutional controls include administrative measures, such as groundwater use restrictions, construction restrictions, property use restrictions, and post remediation care requirements intended to prevent exposure to contaminants remaining on site. Deed restrictions are generally required as part of the institutional controls.

Date of Government Version: 11/15/2016 Date Data Arrived at EDR: 11/29/2016 Date Made Active in Reports: 02/03/2017

Number of Days to Update: 66

Source: Environmental Protection Agency

Telephone: 703-603-0695 Last EDR Contact: 05/31/2017

Next Scheduled EDR Contact: 09/11/2017 Data Release Frequency: Varies

#### Federal ERNS list

ERNS: Emergency Response Notification System

Emergency Response Notification System. ERNS records and stores information on reported releases of oil and hazardous substances.

Date of Government Version: 09/26/2016 Date Data Arrived at EDR: 09/29/2016 Date Made Active in Reports: 11/11/2016

Number of Days to Update: 43

Source: National Response Center, United States Coast Guard

Telephone: 202-267-2180 Last EDR Contact: 03/29/2017

Next Scheduled EDR Contact: 07/10/2017 Data Release Frequency: Annually

### State- and tribal - equivalent NPL

RESPONSE: State Response Sites

Identifies confirmed release sites where DTSC is involved in remediation, either in a lead or oversight capacity. These confirmed release sites are generally high-priority and high potential risk.

Date of Government Version: 01/30/2017 Date Data Arrived at EDR: 01/31/2017 Date Made Active in Reports: 05/23/2017 Number of Days to Update: 112 Source: Department of Toxic Substances Control Telephone: 916-323-3400

Last EDR Contact: 05/02/2017

Next Scheduled EDR Contact: 08/14/2017 Data Release Frequency: Quarterly

### State- and tribal - equivalent CERCLIS

**ENVIROSTOR:** EnviroStor Database

The Department of Toxic Substances Control's (DTSC's) Site Mitigation and Brownfields Reuse Program's (SMBRP's) EnviroStor database identifes sites that have known contamination or sites for which there may be reasons to investigate further. The database includes the following site types: Federal Superfund sites (National Priorities List (NPL)); State Response, including Military Facilities and State Superfund; Voluntary Cleanup; and School sites. EnviroStor provides similar information to the information that was available in CalSites, and provides additional site information, including, but not limited to, identification of formerly-contaminated properties that have been released for reuse, properties where environmental deed restrictions have been recorded to prevent inappropriate land uses, and risk characterization information that is used to assess potential impacts to public health and the environment at contaminated sites.

Date of Government Version: 01/30/2017 Date Data Arrived at EDR: 01/31/2017 Date Made Active in Reports: 05/23/2017

Number of Days to Update: 112

Source: Department of Toxic Substances Control

Telephone: 916-323-3400 Last EDR Contact: 05/02/2017

Next Scheduled EDR Contact: 08/14/2017 Data Release Frequency: Quarterly

### State and tribal landfill and/or solid waste disposal site lists

SWF/LF (SWIS): Solid Waste Information System

Active, Closed and Inactive Landfills. SWF/LF records typically contain an inventory of solid waste disposal facilities or landfills. These may be active or inactive facilities or open dumps that failed to meet RCRA Section 4004 criteria for solid waste landfills or disposal sites.

Date of Government Version: 02/13/2017 Date Data Arrived at EDR: 02/15/2017 Date Made Active in Reports: 05/02/2017

Number of Days to Update: 76

Source: Department of Resources Recycling and Recovery

Telephone: 916-341-6320 Last EDR Contact: 05/17/2017

Next Scheduled EDR Contact: 08/28/2017 Data Release Frequency: Quarterly

### State and tribal leaking storage tank lists

LUST: Leaking Underground Fuel Tank Report (GEOTRACKER)

Leaking Underground Storage Tank (LUST) Sites included in GeoTracker. GeoTracker is the Water Boards data management system for sites that impact, or have the potential to impact, water quality in California, with emphasis on groundwater.

Date of Government Version: 03/13/2017 Date Data Arrived at EDR: 03/14/2017 Date Made Active in Reports: 05/02/2017

Number of Days to Update: 49

Source: State Water Resources Control Board

Telephone: see region list Last EDR Contact: 03/14/2017

Next Scheduled EDR Contact: 06/26/2017 Data Release Frequency: Quarterly

LUST REG 6V: Leaking Underground Storage Tank Case Listing

Leaking Underground Storage Tank locations. Inyo, Kern, Los Angeles, Mono, San Bernardino counties.

Date of Government Version: 06/07/2005 Date Data Arrived at EDR: 06/07/2005 Date Made Active in Reports: 06/29/2005

Number of Days to Update: 22

Source: California Regional Water Quality Control Board Victorville Branch Office (6)

Telephone: 760-241-7365 Last EDR Contact: 09/12/2011

Next Scheduled EDR Contact: 12/26/2011 Data Release Frequency: No Update Planned

LUST REG 4: Underground Storage Tank Leak List

Los Angeles, Ventura counties. For more current information, please refer to the State Water Resources Control

Board's LUST database.

Date of Government Version: 09/07/2004 Date Data Arrived at EDR: 09/07/2004 Date Made Active in Reports: 10/12/2004

Number of Days to Update: 35

Source: California Regional Water Quality Control Board Los Angeles Region (4)

Telephone: 213-576-6710 Last EDR Contact: 09/06/2011

Next Scheduled EDR Contact: 12/19/2011 Data Release Frequency: No Update Planned

LUST REG 3: Leaking Underground Storage Tank Database

Leaking Underground Storage Tank locations. Monterey, San Benito, San Luis Obispo, Santa Barbara, Santa Cruz counties.

Date of Government Version: 05/19/2003 Date Data Arrived at EDR: 05/19/2003 Date Made Active in Reports: 06/02/2003

Number of Days to Update: 14

Source: California Regional Water Quality Control Board Central Coast Region (3)

Telephone: 805-542-4786 Last EDR Contact: 07/18/2011

Next Scheduled EDR Contact: 10/31/2011 Data Release Frequency: No Update Planned

LUST REG 2: Fuel Leak List

Leaking Underground Storage Tank locations. Alameda, Contra Costa, Marin, Napa, San Francisco, San Mateo, Santa

Clara, Solano, Sonoma counties.

Date of Government Version: 09/30/2004 Date Data Arrived at EDR: 10/20/2004 Date Made Active in Reports: 11/19/2004

Number of Days to Update: 30

Source: California Regional Water Quality Control Board San Francisco Bay Region (2)

Telephone: 510-622-2433 Last EDR Contact: 09/19/2011

Next Scheduled EDR Contact: 01/02/2012 Data Release Frequency: Quarterly

LUST REG 1: Active Toxic Site Investigation

Del Norte, Humboldt, Lake, Mendocino, Modoc, Siskiyou, Sonoma, Trinity counties. For more current information,

please refer to the State Water Resources Control Board's LUST database.

Date of Government Version: 02/01/2001 Date Data Arrived at EDR: 02/28/2001 Date Made Active in Reports: 03/29/2001

Number of Days to Update: 29

Source: California Regional Water Quality Control Board North Coast (1)

Telephone: 707-570-3769 Last EDR Contact: 08/01/2011

Next Scheduled EDR Contact: 11/14/2011
Data Release Frequency: No Update Planned

LUST REG 6L: Leaking Underground Storage Tank Case Listing

For more current information, please refer to the State Water Resources Control Board's LUST database.

Date of Government Version: 09/09/2003 Date Data Arrived at EDR: 09/10/2003 Date Made Active in Reports: 10/07/2003

Number of Days to Update: 27

Source: California Regional Water Quality Control Board Lahontan Region (6)

Telephone: 530-542-5572 Last EDR Contact: 09/12/2011

Next Scheduled EDR Contact: 12/26/2011 Data Release Frequency: No Update Planned

LUST REG 5: Leaking Underground Storage Tank Database

Leaking Underground Storage Tank locations. Alameda, Alpine, Amador, Butte, Colusa, Contra Costa, Calveras, El Dorado, Fresno, Glenn, Kern, Kings, Lake, Lassen, Madera, Mariposa, Merced, Modoc, Napa, Nevada, Placer, Plumas, Sacramento, San Joaquin, Shasta, Solano, Stanislaus, Sutter, Tehama, Tulare, Tuolumne, Yolo, Yuba counties.

Date of Government Version: 07/01/2008 Date Data Arrived at EDR: 07/22/2008 Date Made Active in Reports: 07/31/2008

Number of Days to Update: 9

Source: California Regional Water Quality Control Board Central Valley Region (5)

Telephone: 916-464-4834 Last EDR Contact: 07/01/2011

Next Scheduled EDR Contact: 10/17/2011
Data Release Frequency: No Update Planned

LUST REG 7: Leaking Underground Storage Tank Case Listing

Leaking Underground Storage Tank locations. Imperial, Riverside, San Diego, Santa Barbara counties.

Date of Government Version: 02/26/2004 Date Data Arrived at EDR: 02/26/2004 Date Made Active in Reports: 03/24/2004

Number of Days to Update: 27

Source: California Regional Water Quality Control Board Colorado River Basin Region (7)

Telephone: 760-776-8943 Last EDR Contact: 08/01/2011

Next Scheduled EDR Contact: 11/14/2011 Data Release Frequency: No Update Planned

LUST REG 8: Leaking Underground Storage Tanks

California Regional Water Quality Control Board Santa Ana Region (8). For more current information, please refer to the State Water Resources Control Board's LUST database.

Date of Government Version: 02/14/2005 Date Data Arrived at EDR: 02/15/2005 Date Made Active in Reports: 03/28/2005

Number of Days to Update: 41

Source: California Regional Water Quality Control Board Santa Ana Region (8)

Telephone: 909-782-4496 Last EDR Contact: 08/15/2011

Next Scheduled EDR Contact: 11/28/2011 Data Release Frequency: Varies

LUST REG 9: Leaking Underground Storage Tank Report

Orange, Riverside, San Diego counties. For more current information, please refer to the State Water Resources Control Board's LUST database.

Date of Government Version: 03/01/2001 Date Data Arrived at EDR: 04/23/2001 Date Made Active in Reports: 05/21/2001

Number of Days to Update: 28

Source: California Regional Water Quality Control Board San Diego Region (9)

Telephone: 858-637-5595 Last EDR Contact: 09/26/2011

Next Scheduled EDR Contact: 01/09/2012 Data Release Frequency: No Update Planned

INDIAN LUST R1: Leaking Underground Storage Tanks on Indian Land
A listing of leaking underground storage tank locations on Indian Land.

Date of Government Version: 11/14/2016 Date Data Arrived at EDR: 01/26/2017 Date Made Active in Reports: 05/05/2017

Number of Days to Update: 99

Source: EPA Region 1 Telephone: 617-918-1313 Last EDR Contact: 04/28/2017

Next Scheduled EDR Contact: 08/07/2017 Data Release Frequency: Varies

INDIAN LUST R4: Leaking Underground Storage Tanks on Indian Land LUSTs on Indian land in Florida, Mississippi and North Carolina.

Date of Government Version: 10/14/2016 Date Data Arrived at EDR: 01/27/2017 Date Made Active in Reports: 05/05/2017

Number of Days to Update: 98

Source: EPA Region 4 Telephone: 404-562-8677 Last EDR Contact: 04/28/2017

Next Scheduled EDR Contact: 08/07/2017 Data Release Frequency: Semi-Annually

INDIAN LUST R10: Leaking Underground Storage Tanks on Indian Land LUSTs on Indian land in Alaska, Idaho, Oregon and Washington.

Date of Government Version: 10/07/2016 Date Data Arrived at EDR: 01/26/2017 Date Made Active in Reports: 05/05/2017

Number of Days to Update: 99

Source: EPA Region 10 Telephone: 206-553-2857 Last EDR Contact: 04/28/2017

Next Scheduled EDR Contact: 08/07/2017 Data Release Frequency: Quarterly

INDIAN LUST R9: Leaking Underground Storage Tanks on Indian Land LUSTs on Indian land in Arizona, California, New Mexico and Nevada

Date of Government Version: 10/06/2016 Date Data Arrived at EDR: 01/26/2017 Date Made Active in Reports: 05/05/2017

Number of Days to Update: 99

Source: Environmental Protection Agency

Telephone: 415-972-3372 Last EDR Contact: 04/28/2017

Next Scheduled EDR Contact: 08/07/2017 Data Release Frequency: Quarterly

INDIAN LUST R6: Leaking Underground Storage Tanks on Indian Land

LUSTs on Indian land in New Mexico and Oklahoma.

Date of Government Version: 10/01/2016 Date Data Arrived at EDR: 01/26/2017 Date Made Active in Reports: 05/05/2017

Number of Days to Update: 99

Source: EPA Region 6 Telephone: 214-665-6597 Last EDR Contact: 04/28/2017

Next Scheduled EDR Contact: 08/07/2017 Data Release Frequency: Varies

INDIAN LUST R5: Leaking Underground Storage Tanks on Indian Land

Leaking underground storage tanks located on Indian Land in Michigan, Minnesota and Wisconsin.

Date of Government Version: 11/14/2016 Date Data Arrived at EDR: 01/26/2017 Date Made Active in Reports: 05/05/2017

Number of Days to Update: 99

Source: EPA, Region 5 Telephone: 312-886-7439 Last EDR Contact: 04/28/2017

Next Scheduled EDR Contact: 08/07/2017 Data Release Frequency: Varies

INDIAN LUST R8: Leaking Underground Storage Tanks on Indian Land

LUSTs on Indian land in Colorado, Montana, North Dakota, South Dakota, Utah and Wyoming.

Date of Government Version: 10/17/2016 Date Data Arrived at EDR: 01/26/2017 Date Made Active in Reports: 05/05/2017

Number of Days to Update: 99

Source: EPA Region 8 Telephone: 303-312-6271 Last EDR Contact: 04/28/2017

Next Scheduled EDR Contact: 08/07/2017 Data Release Frequency: Quarterly

INDIAN LUST R7: Leaking Underground Storage Tanks on Indian Land

LUSTs on Indian land in Iowa, Kansas, and Nebraska

Date of Government Version: 09/01/2016 Date Data Arrived at EDR: 01/26/2017 Date Made Active in Reports: 05/05/2017

Number of Days to Update: 99

Source: EPA Region 7 Telephone: 913-551-7003 Last EDR Contact: 04/28/2017

Next Scheduled EDR Contact: 08/07/2017 Data Release Frequency: Varies

SLIC: Statewide SLIC Cases (GEOTRACKER)

Cleanup Program Sites (CPS; also known as Site Cleanups [SC] and formerly known as Spills, Leaks, Investigations, and Cleanups [SLIC] sites) included in GeoTracker. GeoTracker is the Water Boards data management system for sites that impact, or have the potential to impact, water quality in California, with emphasis on groundwater.

Date of Government Version: 03/13/2017 Date Data Arrived at EDR: 03/14/2017 Date Made Active in Reports: 05/02/2017

Number of Days to Update: 49

Source: State Water Resources Control Board Telephone: 866-480-1028

Last EDR Contact: 03/14/2017

Next Scheduled EDR Contact: 06/26/2017

Data Release Frequency: Varies

SLIC REG 1: Active Toxic Site Investigations

The SLIC (Spills, Leaks, Investigations and Cleanup) program is designed to protect and restore water quality

from spills, leaks, and similar discharges.

Date of Government Version: 04/03/2003 Date Data Arrived at EDR: 04/07/2003 Date Made Active in Reports: 04/25/2003

Number of Days to Update: 18

Source: California Regional Water Quality Control Board, North Coast Region (1)

Telephone: 707-576-2220 Last EDR Contact: 08/01/2011

Next Scheduled EDR Contact: 11/14/2011 Data Release Frequency: No Update Planned

SLIC REG 2: Spills, Leaks, Investigation & Cleanup Cost Recovery Listing

The SLIC (Spills, Leaks, Investigations and Cleanup) program is designed to protect and restore water quality

from spills, leaks, and similar discharges.

Date of Government Version: 09/30/2004 Date Data Arrived at EDR: 10/20/2004 Date Made Active in Reports: 11/19/2004

Number of Days to Update: 30

Source: Regional Water Quality Control Board San Francisco Bay Region (2)

Telephone: 510-286-0457 Last EDR Contact: 09/19/2011

Next Scheduled EDR Contact: 01/02/2012 Data Release Frequency: Quarterly

SLIC REG 3: Spills, Leaks, Investigation & Cleanup Cost Recovery Listing

The SLIC (Spills, Leaks, Investigations and Cleanup) program is designed to protect and restore water quality

from spills, leaks, and similar discharges.

Date of Government Version: 05/18/2006 Date Data Arrived at EDR: 05/18/2006 Date Made Active in Reports: 06/15/2006

Number of Days to Update: 28

Source: California Regional Water Quality Control Board Central Coast Region (3)

Telephone: 805-549-3147 Last EDR Contact: 07/18/2011

Next Scheduled EDR Contact: 10/31/2011 Data Release Frequency: Semi-Annually

SLIC REG 4: Spills, Leaks, Investigation & Cleanup Cost Recovery Listing

The SLIC (Spills, Leaks, Investigations and Cleanup) program is designed to protect and restore water quality

from spills, leaks, and similar discharges.

Date of Government Version: 11/17/2004 Date Data Arrived at EDR: 11/18/2004 Date Made Active in Reports: 01/04/2005

Number of Days to Update: 47

Source: Region Water Quality Control Board Los Angeles Region (4)

Telephone: 213-576-6600 Last EDR Contact: 07/01/2011

Next Scheduled EDR Contact: 10/17/2011

Data Release Frequency: Varies

SLIC REG 5: Spills, Leaks, Investigation & Cleanup Cost Recovery Listing

The SLIC (Spills, Leaks, Investigations and Cleanup) program is designed to protect and restore water quality

from spills, leaks, and similar discharges.

Date of Government Version: 04/01/2005 Date Data Arrived at EDR: 04/05/2005 Date Made Active in Reports: 04/21/2005

Number of Days to Update: 16

Source: Regional Water Quality Control Board Central Valley Region (5)

Telephone: 916-464-3291 Last EDR Contact: 09/12/2011

Next Scheduled EDR Contact: 12/26/2011 Data Release Frequency: Semi-Annually

SLIC REG 6V: Spills, Leaks, Investigation & Cleanup Cost Recovery Listing

The SLIC (Spills, Leaks, Investigations and Cleanup) program is designed to protect and restore water quality

from spills, leaks, and similar discharges.

Date of Government Version: 05/24/2005 Date Data Arrived at EDR: 05/25/2005 Date Made Active in Reports: 06/16/2005

Number of Days to Update: 22

Source: Regional Water Quality Control Board, Victorville Branch

Telephone: 619-241-6583 Last EDR Contact: 08/15/2011

Next Scheduled EDR Contact: 11/28/2011 Data Release Frequency: Semi-Annually

SLIC REG 6L: SLIC Sites

The SLIC (Spills, Leaks, Investigations and Cleanup) program is designed to protect and restore water quality

from spills, leaks, and similar discharges.

Date of Government Version: 09/07/2004 Date Data Arrived at EDR: 09/07/2004 Date Made Active in Reports: 10/12/2004

Number of Days to Update: 35

Source: California Regional Water Quality Control Board, Lahontan Region

Telephone: 530-542-5574 Last EDR Contact: 08/15/2011

Next Scheduled EDR Contact: 11/28/2011 Data Release Frequency: No Update Planned

SLIC REG 7: SLIC List

The SLIC (Spills, Leaks, Investigations and Cleanup) program is designed to protect and restore water quality

from spills, leaks, and similar discharges.

Date of Government Version: 11/24/2004 Date Data Arrived at EDR: 11/29/2004 Date Made Active in Reports: 01/04/2005

Number of Days to Update: 36

Source: California Regional Quality Control Board, Colorado River Basin Region

Telephone: 760-346-7491 Last EDR Contact: 08/01/2011

Next Scheduled EDR Contact: 11/14/2011 Data Release Frequency: No Update Planned

SLIC REG 8: Spills, Leaks, Investigation & Cleanup Cost Recovery Listing

The SLIC (Spills, Leaks, Investigations and Cleanup) program is designed to protect and restore water quality

from spills, leaks, and similar discharges.

Date of Government Version: 04/03/2008 Date Data Arrived at EDR: 04/03/2008 Date Made Active in Reports: 04/14/2008

Number of Days to Update: 11

Source: California Region Water Quality Control Board Santa Ana Region (8)

Telephone: 951-782-3298 Last EDR Contact: 09/12/2011

Next Scheduled EDR Contact: 12/26/2011 Data Release Frequency: Semi-Annually

SLIC REG 9: Spills, Leaks, Investigation & Cleanup Cost Recovery Listing

The SLIC (Spills, Leaks, Investigations and Cleanup) program is designed to protect and restore water quality

from spills, leaks, and similar discharges.

Date of Government Version: 09/10/2007 Date Data Arrived at EDR: 09/11/2007 Date Made Active in Reports: 09/28/2007

Number of Days to Update: 17

Source: California Regional Water Quality Control Board San Diego Region (9)

Telephone: 858-467-2980 Last EDR Contact: 08/08/2011

Next Scheduled EDR Contact: 11/21/2011 Data Release Frequency: Annually

### State and tribal registered storage tank lists

FEMA UST: Underground Storage Tank Listing

A listing of all FEMA owned underground storage tanks.

Date of Government Version: 01/01/2010 Date Data Arrived at EDR: 02/16/2010 Date Made Active in Reports: 04/12/2010

Number of Days to Update: 55

Source: FEMA

Telephone: 202-646-5797 Last EDR Contact: 04/11/2017

Next Scheduled EDR Contact: 07/24/2017 Data Release Frequency: Varies

UST: Active UST Facilities

Active UST facilities gathered from the local regulatory agencies

Date of Government Version: 03/12/2017 Date Data Arrived at EDR: 03/16/2017 Date Made Active in Reports: 05/12/2017

Number of Days to Update: 57

Source: SWRCB Telephone: 916-341-5851 Last EDR Contact: 03/16/2017

Next Scheduled EDR Contact: 06/26/2017 Data Release Frequency: Semi-Annually

AST: Aboveground Petroleum Storage Tank Facilities

A listing of aboveground storage tank petroleum storage tank locations.

Date of Government Version: 07/06/2016 Date Data Arrived at EDR: 07/12/2016 Date Made Active in Reports: 09/19/2016

Number of Days to Update: 69

Source: California Environmental Protection Agency

Telephone: 916-327-5092 Last EDR Contact: 03/24/2017

Next Scheduled EDR Contact: 07/10/2017 Data Release Frequency: Quarterly

INDIAN UST R5: Underground Storage Tanks on Indian Land

The Indian Underground Storage Tank (UST) database provides information about underground storage tanks on Indian land in EPA Region 5 (Michigan, Minnesota and Wisconsin and Tribal Nations).

Date of Government Version: 01/14/2017 Date Data Arrived at EDR: 01/26/2017 Date Made Active in Reports: 05/05/2017

Number of Days to Update: 99

Source: EPA Region 5 Telephone: 312-886-6136 Last EDR Contact: 04/28/2017

Next Scheduled EDR Contact: 08/07/2017 Data Release Frequency: Varies

INDIAN UST R6: Underground Storage Tanks on Indian Land

The Indian Underground Storage Tank (UST) database provides information about underground storage tanks on Indian land in EPA Region 6 (Louisiana, Arkansas, Oklahoma, New Mexico, Texas and 65 Tribes).

Date of Government Version: 10/01/2016 Date Data Arrived at EDR: 01/26/2017 Date Made Active in Reports: 05/05/2017

Number of Days to Update: 99

Source: EPA Region 6 Telephone: 214-665-7591 Last EDR Contact: 04/28/2017

Next Scheduled EDR Contact: 08/07/2017 Data Release Frequency: Semi-Annually

INDIAN UST R7: Underground Storage Tanks on Indian Land

The Indian Underground Storage Tank (UST) database provides information about underground storage tanks on Indian land in EPA Region 7 (Iowa, Kansas, Missouri, Nebraska, and 9 Tribal Nations).

Date of Government Version: 09/01/2016 Date Data Arrived at EDR: 01/26/2017 Date Made Active in Reports: 05/05/2017

Number of Days to Update: 99

Source: EPA Region 7 Telephone: 913-551-7003 Last EDR Contact: 04/28/2017

Next Scheduled EDR Contact: 08/07/2017 Data Release Frequency: Varies

INDIAN UST R8: Underground Storage Tanks on Indian Land

The Indian Underground Storage Tank (UST) database provides information about underground storage tanks on Indian land in EPA Region 8 (Colorado, Montana, North Dakota, South Dakota, Utah, Wyoming and 27 Tribal Nations).

Date of Government Version: 10/17/2016 Date Data Arrived at EDR: 01/26/2017 Date Made Active in Reports: 05/05/2017

Number of Days to Update: 99

Source: EPA Region 8 Telephone: 303-312-6137 Last EDR Contact: 04/28/2017

Next Scheduled EDR Contact: 08/07/2017 Data Release Frequency: Quarterly

INDIAN UST R9: Underground Storage Tanks on Indian Land

The Indian Underground Storage Tank (UST) database provides information about underground storage tanks on Indian land in EPA Region 9 (Arizona, California, Hawaii, Nevada, the Pacific Islands, and Tribal Nations).

Date of Government Version: 10/06/2016 Date Data Arrived at EDR: 01/26/2017 Date Made Active in Reports: 05/05/2017

Number of Days to Update: 99

Source: EPA Region 9 Telephone: 415-972-3368 Last EDR Contact: 04/28/2017

Next Scheduled EDR Contact: 08/07/2017 Data Release Frequency: Quarterly

INDIAN UST R1: Underground Storage Tanks on Indian Land

The Indian Underground Storage Tank (UST) database provides information about underground storage tanks on Indian land in EPA Region 1 (Connecticut, Maine, Massachusetts, New Hampshire, Rhode Island, Vermont and ten Tribal Nations).

Date of Government Version: 11/14/2016 Date Data Arrived at EDR: 01/26/2017 Date Made Active in Reports: 05/05/2017

Number of Days to Update: 99

Source: EPA, Region 1 Telephone: 617-918-1313 Last EDR Contact: 04/28/2017

Next Scheduled EDR Contact: 08/07/2017 Data Release Frequency: Varies

INDIAN UST R4: Underground Storage Tanks on Indian Land

The Indian Underground Storage Tank (UST) database provides information about underground storage tanks on Indian land in EPA Region 4 (Alabama, Florida, Georgia, Kentucky, Mississippi, North Carolina, South Carolina, Tennessee and Tribal Nations)

Date of Government Version: 10/14/2016 Date Data Arrived at EDR: 01/27/2017 Date Made Active in Reports: 05/05/2017

Number of Days to Update: 98

Source: EPA Region 4 Telephone: 404-562-9424 Last EDR Contact: 04/28/2017

Next Scheduled EDR Contact: 08/07/2017 Data Release Frequency: Semi-Annually

INDIAN UST R10: Underground Storage Tanks on Indian Land

The Indian Underground Storage Tank (UST) database provides information about underground storage tanks on Indian land in EPA Region 10 (Alaska, Idaho, Oregon, Washington, and Tribal Nations).

Date of Government Version: 10/07/2016 Date Data Arrived at EDR: 01/26/2017 Date Made Active in Reports: 05/05/2017

Number of Days to Update: 99

Source: EPA Region 10 Telephone: 206-553-2857 Last EDR Contact: 04/28/2017

Next Scheduled EDR Contact: 08/07/2017 Data Release Frequency: Quarterly

## State and tribal voluntary cleanup sites

INDIAN VCP R1: Voluntary Cleanup Priority Listing

A listing of voluntary cleanup priority sites located on Indian Land located in Region 1.

Date of Government Version: 07/27/2015 Date Data Arrived at EDR: 09/29/2015 Date Made Active in Reports: 02/18/2016

Number of Days to Update: 142

Source: EPA, Region 1 Telephone: 617-918-1102 Last EDR Contact: 03/27/2017

Next Scheduled EDR Contact: 07/10/2017 Data Release Frequency: Varies

INDIAN VCP R7: Voluntary Cleanup Priority Lisitng

A listing of voluntary cleanup priority sites located on Indian Land located in Region 7.

Date of Government Version: 03/20/2008 Date Data Arrived at EDR: 04/22/2008 Date Made Active in Reports: 05/19/2008

Number of Days to Update: 27

Source: EPA, Region 7 Telephone: 913-551-7365 Last EDR Contact: 04/20/2009

Next Scheduled EDR Contact: 07/20/2009

Data Release Frequency: Varies

VCP: Voluntary Cleanup Program Properties

Contains low threat level properties with either confirmed or unconfirmed releases and the project proponents have request that DTSC oversee investigation and/or cleanup activities and have agreed to provide coverage for DTSC's costs.

Date of Government Version: 01/30/2017 Date Data Arrived at EDR: 01/31/2017 Date Made Active in Reports: 05/23/2017

Number of Days to Update: 112

Source: Department of Toxic Substances Control

Telephone: 916-323-3400 Last EDR Contact: 05/02/2017

Next Scheduled EDR Contact: 08/14/2017 Data Release Frequency: Quarterly

#### State and tribal Brownfields sites

BROWNFIELDS: Considered Brownfieds Sites Listing

A listing of sites the SWRCB considers to be Brownfields since these are sites have come to them through the MOA

Date of Government Version: 01/03/2017 Date Data Arrived at EDR: 01/04/2017 Date Made Active in Reports: 03/02/2017

Number of Days to Update: 57

Source: State Water Resources Control Board

Telephone: 916-323-7905 Last EDR Contact: 03/29/2017

Next Scheduled EDR Contact: 07/10/2017 Data Release Frequency: Varies

#### ADDITIONAL ENVIRONMENTAL RECORDS

#### Local Brownfield lists

US BROWNFIELDS: A Listing of Brownfields Sites

Brownfields are real property, the expansion, redevelopment, or reuse of which may be complicated by the presence or potential presence of a hazardous substance, pollutant, or contaminant. Cleaning up and reinvesting in these properties takes development pressures off of undeveloped, open land, and both improves and protects the environment. Assessment, Cleanup and Redevelopment Exchange System (ACRES) stores information reported by EPA Brownfields grant recipients on brownfields properties assessed or cleaned up with grant funding as well as information on Targeted Brownfields Assessments performed by EPA Regions. A listing of ACRES Brownfield sites is obtained from Cleanups in My Community. Cleanups in My Community provides information on Brownfields properties for which information is reported back to EPA, as well as areas served by Brownfields grant programs.

Date of Government Version: 03/02/2017 Date Data Arrived at EDR: 03/02/2017 Date Made Active in Reports: 04/07/2017

Number of Days to Update: 36

Source: Environmental Protection Agency Telephone: 202-566-2777

Last EDR Contact: 03/02/2017

Next Scheduled EDR Contact: 07/03/2017 Data Release Frequency: Semi-Annually

## Local Lists of Landfill / Solid Waste Disposal Sites

WMUDS/SWAT: Waste Management Unit Database

Waste Management Unit Database System. WMUDS is used by the State Water Resources Control Board staff and the Regional Water Quality Control Boards for program tracking and inventory of waste management units. WMUDS is composed of the following databases: Facility Information, Scheduled Inspections Information, Waste Management Unit Information, SWAT Program Information, SWAT Report Summary Information, SWAT Report Summary Data, Chapter 15 (formerly Subchapter 15) Information, Chapter 15 Monitoring Parameters, TPCA Program Information, RCRA Program Information, Closure Information, and Interested Parties Information.

Date of Government Version: 04/01/2000 Date Data Arrived at EDR: 04/10/2000 Date Made Active in Reports: 05/10/2000

Number of Days to Update: 30

Source: State Water Resources Control Board

Telephone: 916-227-4448 Last EDR Contact: 05/05/2017

Next Scheduled EDR Contact: 08/21/2017 Data Release Frequency: No Update Planned

SWRCY: Recycler Database

A listing of recycling facilities in California.

Date of Government Version: 03/13/2017 Date Data Arrived at EDR: 03/14/2017 Date Made Active in Reports: 05/03/2017

Number of Days to Update: 50

Source: Department of Conservation Telephone: 916-323-3836 Last EDR Contact: 03/14/2017

Next Scheduled EDR Contact: 06/26/2017 Data Release Frequency: Quarterly

HAULERS: Registered Waste Tire Haulers Listing A listing of registered waste tire haulers.

Date of Government Version: 01/13/2017 Date Data Arrived at EDR: 01/17/2017 Date Made Active in Reports: 05/31/2017

Number of Days to Update: 134

Source: Integrated Waste Management Board

Telephone: 916-341-6422 Last EDR Contact: 05/15/2017

Next Scheduled EDR Contact: 08/28/2017 Data Release Frequency: Varies

INDIAN ODI: Report on the Status of Open Dumps on Indian Lands

Location of open dumps on Indian land.

Date of Government Version: 12/31/1998 Date Data Arrived at EDR: 12/03/2007 Date Made Active in Reports: 01/24/2008

Number of Days to Update: 52

Source: Environmental Protection Agency

Telephone: 703-308-8245 Last EDR Contact: 05/01/2017

Next Scheduled EDR Contact: 08/14/2017 Data Release Frequency: Varies

ODI: Open Dump Inventory

An open dump is defined as a disposal facility that does not comply with one or more of the Part 257 or Part 258

Subtitle D Criteria.

Date of Government Version: 06/30/1985 Date Data Arrived at EDR: 08/09/2004 Date Made Active in Reports: 09/17/2004

Number of Days to Update: 39

Source: Environmental Protection Agency

Telephone: 800-424-9346 Last EDR Contact: 06/09/2004 Next Scheduled EDR Contact: N/A

Data Release Frequency: No Update Planned

DEBRIS REGION 9: Torres Martinez Reservation Illegal Dump Site Locations

A listing of illegal dump sites location on the Torres Martinez Indian Reservation located in eastern Riverside

County and northern Imperial County, California.

Date of Government Version: 01/12/2009 Date Data Arrived at EDR: 05/07/2009 Date Made Active in Reports: 09/21/2009

Number of Days to Update: 137

Source: EPA, Region 9 Telephone: 415-947-4219 Last EDR Contact: 04/24/2017

Next Scheduled EDR Contact: 08/07/2017 Data Release Frequency: No Update Planned

IHS OPEN DUMPS: Open Dumps on Indian Land

A listing of all open dumps located on Indian Land in the United States.

Date of Government Version: 04/01/2014 Date Data Arrived at EDR: 08/06/2014 Date Made Active in Reports: 01/29/2015

Number of Days to Update: 176

Source: Department of Health & Human Serivces, Indian Health Service

Telephone: 301-443-1452 Last EDR Contact: 05/05/2017

Next Scheduled EDR Contact: 08/14/2017 Data Release Frequency: Varies

Local Lists of Hazardous waste / Contaminated Sites

US HIST CDL: National Clandestine Laboratory Register

A listing of clandestine drug lab locations that have been removed from the DEAs National Clandestine Laboratory Register.

Date of Government Version: 09/30/2016 Date Data Arrived at EDR: 01/05/2017 Date Made Active in Reports: 02/10/2017

Number of Days to Update: 36

Source: Drug Enforcement Administration

Telephone: 202-307-1000 Last EDR Contact: 02/28/2017

Next Scheduled EDR Contact: 06/12/2017 Data Release Frequency: No Update Planned

HIST CAL-SITES: Calsites Database

The Calsites database contains potential or confirmed hazardous substance release properties. In 1996, California EPA reevaluated and significantly reduced the number of sites in the Calsites database. No longer updated by the state agency. It has been replaced by ENVIROSTOR.

Date of Government Version: 08/08/2005 Date Data Arrived at EDR: 08/03/2006 Date Made Active in Reports: 08/24/2006

Number of Days to Update: 21

Source: Department of Toxic Substance Control

Telephone: 916-323-3400 Last EDR Contact: 02/23/2009

Next Scheduled EDR Contact: 05/25/2009 Data Release Frequency: No Update Planned

## SCH: School Property Evaluation Program

This category contains proposed and existing school sites that are being evaluated by DTSC for possible hazardous materials contamination. In some cases, these properties may be listed in the CalSites category depending on the level of threat to public health and safety or the environment they pose.

Date of Government Version: 01/30/2017 Date Data Arrived at EDR: 01/31/2017 Date Made Active in Reports: 05/23/2017

Number of Days to Update: 112

Source: Department of Toxic Substances Control

Telephone: 916-323-3400 Last EDR Contact: 05/02/2017

Next Scheduled EDR Contact: 08/14/2017 Data Release Frequency: Quarterly

## CDL: Clandestine Drug Labs

A listing of drug lab locations. Listing of a location in this database does not indicate that any illegal drug lab materials were or were not present there, and does not constitute a determination that the location either requires or does not require additional cleanup work.

Date of Government Version: 12/31/2016 Date Data Arrived at EDR: 03/17/2017 Date Made Active in Reports: 05/10/2017

Number of Days to Update: 54

Source: Department of Toxic Substances Control

Telephone: 916-255-6504 Last EDR Contact: 04/10/2017

Next Scheduled EDR Contact: 07/24/2017 Data Release Frequency: Varies

## TOXIC PITS: Toxic Pits Cleanup Act Sites

Toxic PITS Cleanup Act Sites. TOXIC PITS identifies sites suspected of containing hazardous substances where cleanup has not yet been completed.

Date of Government Version: 07/01/1995 Date Data Arrived at EDR: 08/30/1995 Date Made Active in Reports: 09/26/1995

Number of Days to Update: 27

Source: State Water Resources Control Board

Telephone: 916-227-4364 Last EDR Contact: 01/26/2009

Next Scheduled EDR Contact: 04/27/2009 Data Release Frequency: No Update Planned

### US CDL: Clandestine Drug Labs

A listing of clandestine drug lab locations. The U.S. Department of Justice ("the Department") provides this web site as a public service. It contains addresses of some locations where law enforcement agencies reported they found chemicals or other items that indicated the presence of either clandestine drug laboratories or dumpsites. In most cases, the source of the entries is not the Department, and the Department has not verified the entry and does not guarantee its accuracy. Members of the public must verify the accuracy of all entries by, for example, contacting local law enforcement and local health departments.

Date of Government Version: 09/30/2016 Date Data Arrived at EDR: 12/05/2016 Date Made Active in Reports: 02/10/2017

Number of Days to Update: 67

Source: Drug Enforcement Administration

Telephone: 202-307-1000 Last EDR Contact: 05/31/2017

Next Scheduled EDR Contact: 09/11/2017
Data Release Frequency: Quarterly

# Local Lists of Registered Storage Tanks

#### SWEEPS UST: SWEEPS UST Listing

Statewide Environmental Evaluation and Planning System. This underground storage tank listing was updated and maintained by a company contacted by the SWRCB in the early 1990's. The listing is no longer updated or maintained. The local agency is the contact for more information on a site on the SWEEPS list.

Date of Government Version: 06/01/1994 Date Data Arrived at EDR: 07/07/2005 Date Made Active in Reports: 08/11/2005

Number of Days to Update: 35

Source: State Water Resources Control Board

Telephone: N/A

Last EDR Contact: 06/03/2005 Next Scheduled EDR Contact: N/A

Data Release Frequency: No Update Planned

UST MENDOCINO: Mendocino County UST Database

A listing of underground storage tank locations in Mendocino County.

Date of Government Version: 03/09/2017 Date Data Arrived at EDR: 03/17/2017 Date Made Active in Reports: 05/23/2017

Number of Days to Update: 67

Source: Department of Public Health

Telephone: 707-463-4466 Last EDR Contact: 05/24/2017

Next Scheduled EDR Contact: 09/11/2017 Data Release Frequency: Annually

HIST UST: Hazardous Substance Storage Container Database

The Hazardous Substance Storage Container Database is a historical listing of UST sites. Refer to local/county source for current data.

Date of Government Version: 10/15/1990 Date Data Arrived at EDR: 01/25/1991 Date Made Active in Reports: 02/12/1991

Number of Days to Update: 18

Source: State Water Resources Control Board

Telephone: 916-341-5851 Last EDR Contact: 07/26/2001 Next Scheduled EDR Contact: N/A

Data Release Frequency: No Update Planned

CA FID UST: Facility Inventory Database

The Facility Inventory Database (FID) contains a historical listing of active and inactive underground storage tank locations from the State Water Resource Control Board. Refer to local/county source for current data.

Date of Government Version: 10/31/1994 Date Data Arrived at EDR: 09/05/1995 Date Made Active in Reports: 09/29/1995

Number of Days to Update: 24

Source: California Environmental Protection Agency

Telephone: 916-341-5851 Last EDR Contact: 12/28/1998 Next Scheduled EDR Contact: N/A

Data Release Frequency: No Update Planned

# Local Land Records

LIENS: Environmental Liens Listing

A listing of property locations with environmental liens for California where DTSC is a lien holder.

Date of Government Version: 03/06/2017 Date Data Arrived at EDR: 03/07/2017 Date Made Active in Reports: 04/21/2017

Number of Days to Update: 45

Source: Department of Toxic Substances Control

Telephone: 916-323-3400 Last EDR Contact: 06/02/2017

Next Scheduled EDR Contact: 09/18/2017 Data Release Frequency: Varies

LIENS 2: CERCLA Lien Information

A Federal CERCLA ('Superfund') lien can exist by operation of law at any site or property at which EPA has spent Superfund monies. These monies are spent to investigate and address releases and threatened releases of contamination. CERCLIS provides information as to the identity of these sites and properties.

Date of Government Version: 02/18/2014 Date Data Arrived at EDR: 03/18/2014 Date Made Active in Reports: 04/24/2014

Number of Days to Update: 37

Source: Environmental Protection Agency

Telephone: 202-564-6023 Last EDR Contact: 04/21/2017

Next Scheduled EDR Contact: 08/07/2017

Data Release Frequency: Varies

**DEED: Deed Restriction Listing** 

Site Mitigation and Brownfields Reuse Program Facility Sites with Deed Restrictions & Hazardous Waste Management Program Facility Sites with Deed / Land Use Restriction. The DTSC Site Mitigation and Brownfields Reuse Program (SMBRP) list includes sites cleaned up under the program's oversight and generally does not include current or former hazardous waste facilities that required a hazardous waste facility permit. The list represents deed restrictions that are active. Some sites have multiple deed restrictions. The DTSC Hazardous Waste Management Program (HWMP) has developed a list of current or former hazardous waste facilities that have a recorded land use restriction at the local county recorder's office. The land use restrictions on this list were required by the DTSC HWMP as a result of the presence of hazardous substances that remain on site after the facility (or part of the facility) has been closed or cleaned up. The types of land use restriction include deed notice, deed restriction, or a land use restriction that binds current and future owners.

Date of Government Version: 03/06/2017 Date Data Arrived at EDR: 03/07/2017 Date Made Active in Reports: 05/23/2017

Number of Days to Update: 77

Source: DTSC and SWRCB Telephone: 916-323-3400 Last EDR Contact: 06/06/2017

Next Scheduled EDR Contact: 09/18/2017 Data Release Frequency: Semi-Annually

## Records of Emergency Release Reports

HMIRS: Hazardous Materials Information Reporting System

Hazardous Materials Incident Report System. HMIRS contains hazardous material spill incidents reported to DOT.

Date of Government Version: 12/28/2016 Date Data Arrived at EDR: 12/28/2016 Date Made Active in Reports: 02/03/2017

Number of Days to Update: 37

Source: U.S. Department of Transportation

Telephone: 202-366-4555 Last EDR Contact: 03/29/2017

Next Scheduled EDR Contact: 07/10/2017 Data Release Frequency: Annually

CHMIRS: California Hazardous Material Incident Report System

California Hazardous Material Incident Reporting System. CHMIRS contains information on reported hazardous material incidents (accidental releases or spills).

Date of Government Version: 12/06/2016 Date Data Arrived at EDR: 01/25/2017 Date Made Active in Reports: 05/10/2017

Number of Days to Update: 105

Source: Office of Emergency Services

Telephone: 916-845-8400 Last EDR Contact: 04/28/2017

Next Scheduled EDR Contact: 08/07/2017 Data Release Frequency: Varies

LDS: Land Disposal Sites Listing (GEOTRACKER)

Land Disposal sites (Landfills) included in GeoTracker. GeoTracker is the Water Boards data management system for sites that impact, or have the potential to impact, water quality in California, with emphasis on groundwater.

Date of Government Version: 03/13/2017 Date Data Arrived at EDR: 03/14/2017 Date Made Active in Reports: 05/02/2017

Number of Days to Update: 49

Source: State Water Qualilty Control Board

Telephone: 866-480-1028 Last EDR Contact: 03/14/2017

Next Scheduled EDR Contact: 06/26/2017 Data Release Frequency: Quarterly

MCS: Military Cleanup Sites Listing (GEOTRACKER)

Military sites (consisting of: Military UST sites; Military Privatized sites; and Military Cleanup sites [formerly known as DoD non UST]) included in GeoTracker. GeoTracker is the Water Boards data management system for sites that impact, or have the potential to impact, water quality in California, with emphasis on groundwater.

Date of Government Version: 03/13/2017 Date Data Arrived at EDR: 03/14/2017 Date Made Active in Reports: 05/02/2017

Number of Days to Update: 49

Source: State Water Resources Control Board

Telephone: 866-480-1028 Last EDR Contact: 03/14/2017

Next Scheduled EDR Contact: 06/26/2017 Data Release Frequency: Quarterly

### SPILLS 90: SPILLS90 data from FirstSearch

Spills 90 includes those spill and release records available exclusively from FirstSearch databases. Typically, they may include chemical, oil and/or hazardous substance spills recorded after 1990. Duplicate records that are already included in EDR incident and release records are not included in Spills 90.

Date of Government Version: 06/06/2012 Date Data Arrived at EDR: 01/03/2013 Date Made Active in Reports: 02/22/2013

Number of Days to Update: 50

Source: FirstSearch Telephone: N/A

Last EDR Contact: 01/03/2013 Next Scheduled EDR Contact: N/A

Data Release Frequency: No Update Planned

#### Other Ascertainable Records

## RCRA NonGen / NLR: RCRA - Non Generators / No Longer Regulated

RCRAInfo is EPA's comprehensive information system, providing access to data supporting the Resource Conservation and Recovery Act (RCRA) of 1976 and the Hazardous and Solid Waste Amendments (HSWA) of 1984. The database includes selective information on sites which generate, transport, store, treat and/or dispose of hazardous waste as defined by the Resource Conservation and Recovery Act (RCRA). Non-Generators do not presently generate hazardous waste.

Date of Government Version: 12/12/2016 Date Data Arrived at EDR: 12/28/2016 Date Made Active in Reports: 02/10/2017

Number of Days to Update: 44

Source: Environmental Protection Agency

Telephone: (415) 495-8895 Last EDR Contact: 05/02/2017

Next Scheduled EDR Contact: 04/10/2017 Data Release Frequency: Varies

## FUDS: Formerly Used Defense Sites

The listing includes locations of Formerly Used Defense Sites properties where the US Army Corps of Engineers is actively working or will take necessary cleanup actions.

Date of Government Version: 01/31/2015 Date Data Arrived at EDR: 07/08/2015 Date Made Active in Reports: 10/13/2015

Number of Days to Update: 97

Source: U.S. Army Corps of Engineers

Telephone: 202-528-4285 Last EDR Contact: 02/24/2017

Next Scheduled EDR Contact: 06/05/2017 Data Release Frequency: Varies

# DOD: Department of Defense Sites

This data set consists of federally owned or administered lands, administered by the Department of Defense, that have any area equal to or greater than 640 acres of the United States, Puerto Rico, and the U.S. Virgin Islands.

Date of Government Version: 12/31/2005 Date Data Arrived at EDR: 11/10/2006 Date Made Active in Reports: 01/11/2007

Number of Days to Update: 62

Source: USGS

Telephone: 888-275-8747 Last EDR Contact: 04/14/2017

Next Scheduled EDR Contact: 07/24/2017 Data Release Frequency: Semi-Annually

## FEDLAND: Federal and Indian Lands

Federally and Indian administrated lands of the United States. Lands included are administrated by: Army Corps of Engineers, Bureau of Reclamation, National Wild and Scenic River, National Wildlife Refuge, Public Domain Land, Wilderness, Wilderness Study Area, Wildlife Management Area, Bureau of Indian Affairs, Bureau of Land Management, Department of Justice, Forest Service, Fish and Wildlife Service, National Park Service.

Date of Government Version: 12/31/2005 Date Data Arrived at EDR: 02/06/2006 Date Made Active in Reports: 01/11/2007

Number of Days to Update: 339

Source: U.S. Geological Survey Telephone: 888-275-8747 Last EDR Contact: 04/14/2017

Next Scheduled EDR Contact: 07/24/2017

Data Release Frequency: N/A

## SCRD DRYCLEANERS: State Coalition for Remediation of Drycleaners Listing

The State Coalition for Remediation of Drycleaners was established in 1998, with support from the U.S. EPA Office of Superfund Remediation and Technology Innovation. It is comprised of representatives of states with established drycleaner remediation programs. Currently the member states are Alabama, Connecticut, Florida, Illinois, Kansas, Minnesota, Missouri, North Carolina, Oregon, South Carolina, Tennessee, Texas, and Wisconsin.

Date of Government Version: 01/01/2017 Date Data Arrived at EDR: 02/03/2017 Date Made Active in Reports: 04/07/2017

Number of Days to Update: 63

Source: Environmental Protection Agency

Telephone: 615-532-8599 Last EDR Contact: 05/19/2017

Next Scheduled EDR Contact: 08/28/2017 Data Release Frequency: Varies

## US FIN ASSUR: Financial Assurance Information

All owners and operators of facilities that treat, store, or dispose of hazardous waste are required to provide proof that they will have sufficient funds to pay for the clean up, closure, and post-closure care of their facilities.

Date of Government Version: 02/13/2017 Date Data Arrived at EDR: 02/15/2017 Date Made Active in Reports: 05/12/2017

Number of Days to Update: 86

Source: Environmental Protection Agency

Telephone: 202-566-1917 Last EDR Contact: 05/17/2017

Next Scheduled EDR Contact: 08/28/2017 Data Release Frequency: Quarterly

#### EPA WATCH LIST: EPA WATCH LIST

EPA maintains a "Watch List" to facilitate dialogue between EPA, state and local environmental agencies on enforcement matters relating to facilities with alleged violations identified as either significant or high priority. Being on the Watch List does not mean that the facility has actually violated the law only that an investigation by EPA or a state or local environmental agency has led those organizations to allege that an unproven violation has in fact occurred. Being on the Watch List does not represent a higher level of concern regarding the alleged violations that were detected, but instead indicates cases requiring additional dialogue between EPA, state and local agencies - primarily because of the length of time the alleged violation has gone unaddressed or unresolved.

Date of Government Version: 08/30/2013 Date Data Arrived at EDR: 03/21/2014 Date Made Active in Reports: 06/17/2014

Number of Days to Update: 88

Source: Environmental Protection Agency

Telephone: 617-520-3000 Last EDR Contact: 05/08/2017

Next Scheduled EDR Contact: 08/21/2017 Data Release Frequency: Quarterly

# 2020 COR ACTION: 2020 Corrective Action Program List

The EPA has set ambitious goals for the RCRA Corrective Action program by creating the 2020 Corrective Action Universe. This RCRA cleanup baseline includes facilities expected to need corrective action. The 2020 universe contains a wide variety of sites. Some properties are heavily contaminated while others were contaminated but have since been cleaned up. Still others have not been fully investigated yet, and may require little or no remediation. Inclusion in the 2020 Universe does not necessarily imply failure on the part of a facility to meet its RCRA obligations.

Date of Government Version: 04/22/2013 Date Data Arrived at EDR: 03/03/2015 Date Made Active in Reports: 03/09/2015

Number of Days to Update: 6

Source: Environmental Protection Agency

Telephone: 703-308-4044 Last EDR Contact: 05/05/2017

Next Scheduled EDR Contact: 08/21/2017

Data Release Frequency: Varies

## TSCA: Toxic Substances Control Act

Toxic Substances Control Act. TSCA identifies manufacturers and importers of chemical substances included on the TSCA Chemical Substance Inventory list. It includes data on the production volume of these substances by plant site.

Date of Government Version: 12/31/2012 Date Data Arrived at EDR: 01/15/2015 Date Made Active in Reports: 01/29/2015

Number of Days to Update: 14

Source: EPA

Telephone: 202-260-5521 Last EDR Contact: 03/24/2017

Next Scheduled EDR Contact: 07/03/2017 Data Release Frequency: Every 4 Years

# TRIS: Toxic Chemical Release Inventory System

Toxic Release Inventory System. TRIS identifies facilities which release toxic chemicals to the air, water and land in reportable quantities under SARA Title III Section 313.

Date of Government Version: 12/31/2014 Date Data Arrived at EDR: 11/24/2015 Date Made Active in Reports: 04/05/2016

Number of Days to Update: 133

Source: EPA

Telephone: 202-566-0250 Last EDR Contact: 05/26/2017

Next Scheduled EDR Contact: 09/04/2017 Data Release Frequency: Annually

SSTS: Section 7 Tracking Systems

Section 7 of the Federal Insecticide, Fungicide and Rodenticide Act, as amended (92 Stat. 829) requires all registered pesticide-producing establishments to submit a report to the Environmental Protection Agency by March 1st each year. Each establishment must report the types and amounts of pesticides, active ingredients and devices being produced, and those having been produced and sold or distributed in the past year.

Date of Government Version: 12/31/2009 Date Data Arrived at EDR: 12/10/2010 Date Made Active in Reports: 02/25/2011

Number of Days to Update: 77

Source: EPA

Telephone: 202-564-4203 Last EDR Contact: 04/26/2017

Next Scheduled EDR Contact: 08/07/2017 Data Release Frequency: Annually

ROD: Records Of Decision

Record of Decision. ROD documents mandate a permanent remedy at an NPL (Superfund) site containing technical

and health information to aid in the cleanup.

Date of Government Version: 11/25/2013 Date Data Arrived at EDR: 12/12/2013 Date Made Active in Reports: 02/24/2014

Number of Days to Update: 74

Source: EPA

Telephone: 703-416-0223 Last EDR Contact: 03/06/2017

Next Scheduled EDR Contact: 06/19/2017 Data Release Frequency: Annually

#### RMP: Risk Management Plans

When Congress passed the Clean Air Act Amendments of 1990, it required EPA to publish regulations and guidance for chemical accident prevention at facilities using extremely hazardous substances. The Risk Management Program Rule (RMP Rule) was written to implement Section 112(r) of these amendments. The rule, which built upon existing industry codes and standards, requires companies of all sizes that use certain flammable and toxic substances to develop a Risk Management Program, which includes a(n): Hazard assessment that details the potential effects of an accidental release, an accident history of the last five years, and an evaluation of worst-case and alternative accidental releases; Prevention program that includes safety precautions and maintenance, monitoring, and employee training measures; and Emergency response program that spells out emergency health care, employee training measures and procedures for informing the public and response agencies (e.g the fire department) should an accident occur.

Date of Government Version: 02/01/2017 Date Data Arrived at EDR: 02/09/2017 Date Made Active in Reports: 04/07/2017

Number of Days to Update: 57

Source: Environmental Protection Agency

Telephone: 202-564-8600 Last EDR Contact: 04/21/2017

Next Scheduled EDR Contact: 08/07/2017 Data Release Frequency: Varies

## RAATS: RCRA Administrative Action Tracking System

RCRA Administration Action Tracking System. RAATS contains records based on enforcement actions issued under RCRA pertaining to major violators and includes administrative and civil actions brought by the EPA. For administration actions after September 30, 1995, data entry in the RAATS database was discontinued. EPA will retain a copy of the database for historical records. It was necessary to terminate RAATS because a decrease in agency resources made it impossible to continue to update the information contained in the database.

Date of Government Version: 04/17/1995 Date Data Arrived at EDR: 07/03/1995 Date Made Active in Reports: 08/07/1995

Number of Days to Update: 35

Source: EPA

Telephone: 202-564-4104 Last EDR Contact: 06/02/2008

Next Scheduled EDR Contact: 09/01/2008 Data Release Frequency: No Update Planned

PRP: Potentially Responsible Parties

A listing of verified Potentially Responsible Parties

Date of Government Version: 10/25/2013 Date Data Arrived at EDR: 10/17/2014 Date Made Active in Reports: 10/20/2014

Number of Days to Update: 3

Source: EPA

Telephone: 202-564-6023 Last EDR Contact: 06/06/2017

Next Scheduled EDR Contact: 08/21/2017 Data Release Frequency: Quarterly

PADS: PCB Activity Database System

PCB Activity Database. PADS Identifies generators, transporters, commercial storers and/or brokers and disposers of PCB's who are required to notify the EPA of such activities.

Date of Government Version: 01/20/2016 Date Data Arrived at EDR: 04/28/2016 Date Made Active in Reports: 09/02/2016

Number of Days to Update: 127

Source: EPA

Telephone: 202-566-0500 Last EDR Contact: 04/10/2017

Next Scheduled EDR Contact: 07/24/2017 Data Release Frequency: Annually

ICIS: Integrated Compliance Information System

The Integrated Compliance Information System (ICIS) supports the information needs of the national enforcement and compliance program as well as the unique needs of the National Pollutant Discharge Elimination System (NPDES) program.

Date of Government Version: 11/18/2016 Date Data Arrived at EDR: 11/23/2016 Date Made Active in Reports: 02/10/2017

Number of Days to Update: 79

Source: Environmental Protection Agency

Telephone: 202-564-2501 Last EDR Contact: 04/10/2017

Next Scheduled EDR Contact: 07/24/2017 Data Release Frequency: Quarterly

FTTS: FIFRA/ TSCA Tracking System - FIFRA (Federal Insecticide, Fungicide, & Rodenticide Act)/TSCA (Toxic Substances Control Act)

FTTS tracks administrative cases and pesticide enforcement actions and compliance activities related to FIFRA, TSCA and EPCRA (Emergency Planning and Community Right-to-Know Act). To maintain currency, EDR contacts the Agency on a quarterly basis.

Date of Government Version: 04/09/2009 Date Data Arrived at EDR: 04/16/2009 Date Made Active in Reports: 05/11/2009

Number of Days to Update: 25

Source: EPA/Office of Prevention, Pesticides and Toxic Substances

Telephone: 202-566-1667 Last EDR Contact: 05/19/2017

Next Scheduled EDR Contact: 09/04/2017 Data Release Frequency: Quarterly

FTTS INSP: FIFRA/ TSCA Tracking System - FIFRA (Federal Insecticide, Fungicide, & Rodenticide Act)/TSCA (Toxic Substances Control Act) A listing of FIFRA/TSCA Tracking System (FTTS) inspections and enforcements.

Date of Government Version: 04/09/2009 Date Data Arrived at EDR: 04/16/2009 Date Made Active in Reports: 05/11/2009

Number of Days to Update: 25

Source: EPA

Telephone: 202-566-1667 Last EDR Contact: 05/19/2017

Next Scheduled EDR Contact: 09/04/2017 Data Release Frequency: Quarterly

MLTS: Material Licensing Tracking System

MLTS is maintained by the Nuclear Regulatory Commission and contains a list of approximately 8,100 sites which possess or use radioactive materials and which are subject to NRC licensing requirements. To maintain currency, EDR contacts the Agency on a quarterly basis.

Date of Government Version: 08/30/2016 Date Data Arrived at EDR: 09/08/2016 Date Made Active in Reports: 10/21/2016

Number of Days to Update: 43

Source: Nuclear Regulatory Commission Telephone: 301-415-7169

Last EDR Contact: 05/08/2017 Next Scheduled EDR Contact: 08/21/2017 Data Release Frequency: Quarterly

COAL ASH DOE: Steam-Electric Plant Operation Data A listing of power plants that store ash in surface ponds.

Date of Government Version: 12/31/2005 Date Data Arrived at EDR: 08/07/2009 Date Made Active in Reports: 10/22/2009

Number of Days to Update: 76

Source: Department of Energy Telephone: 202-586-8719 Last EDR Contact: 06/05/2017

Next Scheduled EDR Contact: 09/18/2017 Data Release Frequency: Varies

COAL ASH EPA: Coal Combustion Residues Surface Impoundments List

A listing of coal combustion residues surface impoundments with high hazard potential ratings.

Date of Government Version: 07/01/2014 Date Data Arrived at EDR: 09/10/2014 Date Made Active in Reports: 10/20/2014

Number of Days to Update: 40

Source: Environmental Protection Agency

Telephone: N/A

Last EDR Contact: 06/05/2017

Next Scheduled EDR Contact: 09/18/2017 Data Release Frequency: Varies

PCB TRANSFORMER: PCB Transformer Registration Database

The database of PCB transformer registrations that includes all PCB registration submittals.

Date of Government Version: 02/01/2011 Date Data Arrived at EDR: 10/19/2011 Date Made Active in Reports: 01/10/2012

Number of Days to Update: 83

Source: Environmental Protection Agency

Telephone: 202-566-0517 Last EDR Contact: 04/28/2017

Next Scheduled EDR Contact: 08/07/2017

Data Release Frequency: Varies

RADINFO: Radiation Information Database

The Radiation Information Database (RADINFO) contains information about facilities that are regulated by U.S. Environmental Protection Agency (EPA) regulations for radiation and radioactivity.

Date of Government Version: 01/04/2017 Date Data Arrived at EDR: 01/06/2017 Date Made Active in Reports: 02/10/2017

Number of Days to Update: 35

Source: Environmental Protection Agency

Telephone: 202-343-9775 Last EDR Contact: 04/06/2017

Next Scheduled EDR Contact: 07/17/2017 Data Release Frequency: Quarterly

HIST FTTS: FIFRA/TSCA Tracking System Administrative Case Listing

A complete administrative case listing from the FIFRA/TSCA Tracking System (FTTS) for all ten EPA regions. The information was obtained from the National Compliance Database (NCDB). NCDB supports the implementation of FIFRA (Federal Insecticide, Fungicide, and Rodenticide Act) and TSCA (Toxic Substances Control Act). Some EPA regions are now closing out records. Because of that, and the fact that some EPA regions are not providing EPA Headquarters with updated records, it was decided to create a HIST FTTS database. It included records that may not be included in the newer FTTS database updates. This database is no longer updated.

Date of Government Version: 10/19/2006 Date Data Arrived at EDR: 03/01/2007 Date Made Active in Reports: 04/10/2007

Number of Days to Update: 40

Source: Environmental Protection Agency

Telephone: 202-564-2501 Last EDR Contact: 12/17/2007

Next Scheduled EDR Contact: 03/17/2008 Data Release Frequency: No Update Planned

HIST FTTS INSP: FIFRA/TSCA Tracking System Inspection & Enforcement Case Listing

A complete inspection and enforcement case listing from the FIFRA/TSCA Tracking System (FTTS) for all ten EPA regions. The information was obtained from the National Compliance Database (NCDB). NCDB supports the implementation of FIFRA (Federal Insecticide, Fungicide, and Rodenticide Act) and TSCA (Toxic Substances Control Act). Some EPA regions are now closing out records. Because of that, and the fact that some EPA regions are not providing EPA Headquarters with updated records, it was decided to create a HIST FTTS database. It included records that may not be included in the newer FTTS database updates. This database is no longer updated.

Date of Government Version: 10/19/2006 Date Data Arrived at EDR: 03/01/2007 Date Made Active in Reports: 04/10/2007

Number of Days to Update: 40

Source: Environmental Protection Agency

Telephone: 202-564-2501 Last EDR Contact: 12/17/2008

Next Scheduled EDR Contact: 03/17/2008 Data Release Frequency: No Update Planned

DOT OPS: Incident and Accident Data

Department of Transporation, Office of Pipeline Safety Incident and Accident data.

Date of Government Version: 07/31/2012 Date Data Arrived at EDR: 08/07/2012 Date Made Active in Reports: 09/18/2012

Number of Days to Update: 42

Source: Department of Transporation, Office of Pipeline Safety

Telephone: 202-366-4595 Last EDR Contact: 05/02/2017

Next Scheduled EDR Contact: 08/14/2017 Data Release Frequency: Varies

CONSENT: Superfund (CERCLA) Consent Decrees

Major legal settlements that establish responsibility and standards for cleanup at NPL (Superfund) sites. Released periodically by United States District Courts after settlement by parties to litigation matters.

Date of Government Version: 09/30/2016 Date Data Arrived at EDR: 11/18/2016 Date Made Active in Reports: 02/03/2017

Number of Days to Update: 77

Source: Department of Justice, Consent Decree Library

Telephone: Varies

Last EDR Contact: 03/27/2017

Next Scheduled EDR Contact: 07/10/2017

Data Release Frequency: Varies

BRS: Biennial Reporting System

The Biennial Reporting System is a national system administered by the EPA that collects data on the generation and management of hazardous waste. BRS captures detailed data from two groups: Large Quantity Generators (LQG) and Treatment, Storage, and Disposal Facilities.

Date of Government Version: 12/31/2013 Date Data Arrived at EDR: 02/24/2015 Date Made Active in Reports: 09/30/2015

Number of Days to Update: 218

Source: EPA/NTIS Telephone: 800-424-9346 Last EDR Contact: 05/26/2017

Next Scheduled EDR Contact: 09/04/2017 Data Release Frequency: Biennially

INDIAN RESERV: Indian Reservations

This map layer portrays Indian administered lands of the United States that have any area equal to or greater than 640 acres.

Date of Government Version: 12/31/2014 Date Data Arrived at EDR: 07/14/2015 Date Made Active in Reports: 01/10/2017

Number of Days to Update: 546

Source: USGS

Telephone: 202-208-3710 Last EDR Contact: 04/14/2017

Next Scheduled EDR Contact: 07/24/2017 Data Release Frequency: Semi-Annually

FUSRAP: Formerly Utilized Sites Remedial Action Program

DOE established the Formerly Utilized Sites Remedial Action Program (FUSRAP) in 1974 to remediate sites where radioactive contamination remained from Manhattan Project and early U.S. Atomic Energy Commission (AEC) operations.

Date of Government Version: 12/23/2016 Date Data Arrived at EDR: 12/27/2016 Date Made Active in Reports: 02/17/2017

Number of Days to Update: 52

Source: Department of Energy Telephone: 202-586-3559 Last EDR Contact: 05/05/2017

Next Scheduled EDR Contact: 08/21/2017 Data Release Frequency: Varies

UMTRA: Uranium Mill Tailings Sites

Uranium ore was mined by private companies for federal government use in national defense programs. When the mills shut down, large piles of the sand-like material (mill tailings) remain after uranium has been extracted from the ore. Levels of human exposure to radioactive materials from the piles are low; however, in some cases tailings were used as construction materials before the potential health hazards of the tailings were recognized.

Date of Government Version: 09/14/2010 Date Data Arrived at EDR: 10/07/2011 Date Made Active in Reports: 03/01/2012

Number of Days to Update: 146

Source: Department of Energy Telephone: 505-845-0011 Last EDR Contact: 05/22/2017

Next Scheduled EDR Contact: 09/04/2017 Data Release Frequency: Varies

LEAD SMELTER 1: Lead Smelter Sites

A listing of former lead smelter site locations.

Date of Government Version: 12/05/2016 Date Data Arrived at EDR: 01/05/2017 Date Made Active in Reports: 02/10/2017

Number of Days to Update: 36

Source: Environmental Protection Agency

Telephone: 703-603-8787 Last EDR Contact: 04/21/2017

Next Scheduled EDR Contact: 07/17/2017 Data Release Frequency: Varies

LEAD SMELTER 2: Lead Smelter Sites

A list of several hundred sites in the U.S. where secondary lead smelting was done from 1931and 1964. These sites

may pose a threat to public health through ingestion or inhalation of contaminated soil or dust

Date of Government Version: 04/05/2001 Date Data Arrived at EDR: 10/27/2010 Date Made Active in Reports: 12/02/2010

Number of Days to Update: 36

Source: American Journal of Public Health

Telephone: 703-305-6451 Last EDR Contact: 12/02/2009 Next Scheduled EDR Contact: N/A

Data Release Frequency: No Update Planned

US AIRS (AFS): Aerometric Information Retrieval System Facility Subsystem (AFS)

The database is a sub-system of Aerometric Information Retrieval System (AIRS). AFS contains compliance data on air pollution point sources regulated by the U.S. EPA and/or state and local air regulatory agencies. This information comes from source reports by various stationary sources of air pollution, such as electric power plants, steel mills, factories, and universities, and provides information about the air pollutants they produce. Action, air program, air program pollutant, and general level plant data. It is used to track emissions and compliance data from industrial plants.

Date of Government Version: 10/12/2016 Date Data Arrived at EDR: 10/26/2016 Date Made Active in Reports: 02/03/2017

Number of Days to Update: 100

Source: EPA

Telephone: 202-564-2496 Last EDR Contact: 03/07/2017

Next Scheduled EDR Contact: 07/10/2017 Data Release Frequency: Annually

US AIRS MINOR: Air Facility System Data A listing of minor source facilities.

Date of Government Version: 10/12/2016 Date Data Arrived at EDR: 10/26/2016 Date Made Active in Reports: 02/03/2017

Number of Days to Update: 100

Source: EPA

Telephone: 202-564-2496 Last EDR Contact: 03/07/2017

Next Scheduled EDR Contact: 04/10/2017 Data Release Frequency: Annually

US MINES: Mines Master Index File

Contains all mine identification numbers issued for mines active or opened since 1971. The data also includes violation information.

Date of Government Version: 02/08/2017 Date Data Arrived at EDR: 02/28/2017 Date Made Active in Reports: 04/07/2017

Number of Days to Update: 38

Source: Department of Labor, Mine Safety and Health Administration

Telephone: 303-231-5959 Last EDR Contact: 05/31/2017

Next Scheduled EDR Contact: 09/11/2017 Data Release Frequency: Semi-Annually

US MINES 2: Ferrous and Nonferrous Metal Mines Database Listing

This map layer includes ferrous (ferrous metal mines are facilities that extract ferrous metals, such as iron ore or molybdenum) and nonferrous (Nonferrous metal mines are facilities that extract nonferrous metals, such as gold, silver, copper, zinc, and lead) metal mines in the United States.

Date of Government Version: 12/05/2005 Date Data Arrived at EDR: 02/29/2008 Date Made Active in Reports: 04/18/2008

Number of Days to Update: 49

Source: USGS

Telephone: 703-648-7709 Last EDR Contact: 05/31/2017

Next Scheduled EDR Contact: 09/11/2017 Data Release Frequency: Varies

## US MINES 3: Active Mines & Mineral Plants Database Listing

Active Mines and Mineral Processing Plant operations for commodities monitored by the Minerals Information Team of the USGS.

Date of Government Version: 04/14/2011 Date Data Arrived at EDR: 06/08/2011 Date Made Active in Reports: 09/13/2011

Number of Days to Update: 97

Source: USGS

Telephone: 703-648-7709 Last EDR Contact: 06/02/2017

Next Scheduled EDR Contact: 09/11/2017

Data Release Frequency: Varies

#### ABANDONED MINES: Abandoned Mines

An inventory of land and water impacted by past mining (primarily coal mining) is maintained by OSMRE to provide information needed to implement the Surface Mining Control and Reclamation Act of 1977 (SMCRA). The inventory contains information on the location, type, and extent of AML impacts, as well as, information on the cost associated with the reclamation of those problems. The inventory is based upon field surveys by State, Tribal, and OSMRE program officials. It is dynamic to the extent that it is modified as new problems are identified and existing problems are reclaimed.

Date of Government Version: 03/14/2017 Date Data Arrived at EDR: 03/17/2017 Date Made Active in Reports: 04/07/2017

Number of Days to Update: 21

Source: Department of Interior Telephone: 202-208-2609 Last EDR Contact: 03/13/2017

Next Scheduled EDR Contact: 06/26/2017 Data Release Frequency: Quarterly

# FINDS: Facility Index System/Facility Registry System

Facility Index System. FINDS contains both facility information and 'pointers' to other sources that contain more detail. EDR includes the following FINDS databases in this report: PCS (Permit Compliance System), AIRS (Aerometric Information Retrieval System), DOCKET (Enforcement Docket used to manage and track information on civil judicial enforcement cases for all environmental statutes), FURS (Federal Underground Injection Control), C-DOCKET (Criminal Docket System used to track criminal enforcement actions for all environmental statutes), FFIS (Federal Facilities Information System), STATE (State Environmental Laws and Statutes), and PADS (PCB Activity Data System).

Date of Government Version: 04/04/2017 Date Data Arrived at EDR: 04/07/2017 Date Made Active in Reports: 05/12/2017

Number of Days to Update: 35

Source: EPA

Telephone: (415) 947-8000 Last EDR Contact: 04/07/2017

Next Scheduled EDR Contact: 06/19/2017 Data Release Frequency: Quarterly

# ECHO: Enforcement & Compliance History Information

ECHO provides integrated compliance and enforcement information for about 800,000 regulated facilities nationwide.

Date of Government Version: 03/19/2017 Date Data Arrived at EDR: 03/21/2017 Date Made Active in Reports: 05/12/2017

Number of Days to Update: 52

Source: Environmental Protection Agency

Telephone: 202-564-2280 Last EDR Contact: 03/21/2017

Next Scheduled EDR Contact: 07/03/2017 Data Release Frequency: Quarterly

## UXO: Unexploded Ordnance Sites

A listing of unexploded ordnance site locations

Date of Government Version: 10/25/2015 Date Data Arrived at EDR: 01/29/2016 Date Made Active in Reports: 04/05/2016

Number of Days to Update: 67

Source: Department of Defense Telephone: 571-373-0407 Last EDR Contact: 05/22/2017

Next Scheduled EDR Contact: 07/31/2017 Data Release Frequency: Varies

DOCKET HWC: Hazardous Waste Compliance Docket Listing

A complete list of the Federal Agency Hazardous Waste Compliance Docket Facilities.

Date of Government Version: 06/02/2016 Date Data Arrived at EDR: 06/03/2016 Date Made Active in Reports: 09/02/2016

Number of Days to Update: 91

Source: Environmental Protection Agency

Telephone: 202-564-0527 Last EDR Contact: 05/24/2017

Next Scheduled EDR Contact: 09/11/2017 Data Release Frequency: Varies

FUELS PROGRAM: EPA Fuels Program Registered Listing

This listing includes facilities that are registered under the Part 80 (Code of Federal Regulations) EPA Fuels

Programs. All companies now are required to submit new and updated registrations.

Date of Government Version: 02/22/2017 Date Data Arrived at EDR: 02/22/2017 Date Made Active in Reports: 05/12/2017

Number of Days to Update: 79

Source: EPA

Telephone: 800-385-6164 Last EDR Contact: 05/24/2017

Next Scheduled EDR Contact: 09/04/2017 Data Release Frequency: Quarterly

CA BOND EXP. PLAN: Bond Expenditure Plan

Department of Health Services developed a site-specific expenditure plan as the basis for an appropriation of

Hazardous Substance Cleanup Bond Act funds. It is not updated.

Date of Government Version: 01/01/1989 Date Data Arrived at EDR: 07/27/1994 Date Made Active in Reports: 08/02/1994

Number of Days to Update: 6

Source: Department of Health Services

Telephone: 916-255-2118 Last EDR Contact: 05/31/1994 Next Scheduled EDR Contact: N/A

Data Release Frequency: No Update Planned

CORTESE: "Cortese" Hazardous Waste & Substances Sites List

The sites for the list are designated by the State Water Resource Control Board (LUST), the Integrated Waste

Board (SWF/LS), and the Department of Toxic Substances Control (Cal-Sites).

Date of Government Version: 12/28/2016 Date Data Arrived at EDR: 12/28/2016 Date Made Active in Reports: 03/02/2017

Number of Days to Update: 64

Source: CAL EPA/Office of Emergency Information

Telephone: 916-323-3400 Last EDR Contact: 03/29/2017

Next Scheduled EDR Contact: 07/10/2017 Data Release Frequency: Quarterly

DRYCLEANERS: Cleaner Facilities

A list of drycleaner related facilities that have EPA ID numbers. These are facilities with certain SIC codes: power laundries, family and commercial; garment pressing and cleaner's agents; linen supply; coin-operated laundries and cleaning; drycleaning plants, except rugs; carpet and upholster cleaning; industrial launderers; laundry and garment services.

Date of Government Version: 03/09/2017 Date Data Arrived at EDR: 04/11/2017 Date Made Active in Reports: 05/23/2017

Number of Days to Update: 42

Source: Department of Toxic Substance Control

Telephone: 916-327-4498 Last EDR Contact: 06/02/2017

Next Scheduled EDR Contact: 09/18/2017 Data Release Frequency: Annually

EMI: Emissions Inventory Data

Toxics and criteria pollutant emissions data collected by the ARB and local air pollution agencies.

Date of Government Version: 12/31/2014 Date Data Arrived at EDR: 09/23/2016 Date Made Active in Reports: 10/24/2016

Number of Days to Update: 31

Source: California Air Resources Board

Telephone: 916-322-2990 Last EDR Contact: 03/21/2017

Next Scheduled EDR Contact: 07/03/2017

Data Release Frequency: Varies

ENF: Enforcement Action Listing

A listing of Water Board Enforcement Actions. Formal is everything except Oral/Verbal Communication, Notice of Violation, Expedited Payment Letter, and Staff Enforcement Letter.

Date of Government Version: 01/23/2017 Date Data Arrived at EDR: 01/27/2017 Date Made Active in Reports: 05/25/2017

Number of Days to Update: 118

Source: State Water Resoruces Control Board

Telephone: 916-445-9379 Last EDR Contact: 04/24/2017

Next Scheduled EDR Contact: 08/07/2017 Data Release Frequency: Varies

Financial Assurance 1: Financial Assurance Information Listing

Financial Assurance information

Date of Government Version: 04/25/2016 Date Data Arrived at EDR: 04/29/2016 Date Made Active in Reports: 06/21/2016

Number of Days to Update: 53

Source: Department of Toxic Substances Control

Telephone: 916-255-3628 Last EDR Contact: 06/02/2017

Next Scheduled EDR Contact: 08/07/2017 Data Release Frequency: Varies

Financial Assurance 2: Financial Assurance Information Listing

A listing of financial assurance information for solid waste facilities. Financial assurance is intended to ensure that resources are available to pay for the cost of closure, post-closure care, and corrective measures if the owner or operator of a regulated facility is unable or unwilling to pay.

Date of Government Version: 02/14/2017 Date Data Arrived at EDR: 02/17/2017 Date Made Active in Reports: 05/25/2017

Number of Days to Update: 97

Source: California Integrated Waste Management Board

Telephone: 916-341-6066 Last EDR Contact: 05/15/2017

Next Scheduled EDR Contact: 08/28/2017 Data Release Frequency: Varies

HAZNET: Facility and Manifest Data

Facility and Manifest Data. The data is extracted from the copies of hazardous waste manifests received each year by the DTSC. The annual volume of manifests is typically 700,000 - 1,000,000 annually, representing approximately 350,000 - 500,000 shipments. Data are from the manifests submitted without correction, and therefore many contain some invalid values for data elements such as generator ID, TSD ID, waste category, and disposal method. This database begins with calendar year 1993.

Date of Government Version: 12/31/2015 Date Data Arrived at EDR: 10/12/2016 Date Made Active in Reports: 12/15/2016

Number of Days to Update: 64

Source: California Environmental Protection Agency

Telephone: 916-255-1136 Last EDR Contact: 04/14/2017

Next Scheduled EDR Contact: 07/24/2017 Data Release Frequency: Annually

ICE: ICE

Contains data pertaining to the Permitted Facilities with Inspections / Enforcements sites tracked in Envirostor.

Date of Government Version: 11/21/2016 Date Data Arrived at EDR: 11/22/2016 Date Made Active in Reports: 01/23/2017

Number of Days to Update: 62

Source: Department of Toxic Subsances Control

Telephone: 877-786-9427 Last EDR Contact: 05/24/2017

Next Scheduled EDR Contact: 09/04/2017 Data Release Frequency: Quarterly

HIST CORTESE: Hazardous Waste & Substance Site List

The sites for the list are designated by the State Water Resource Control Board [LUST], the Integrated Waste Board [SWF/LS], and the Department of Toxic Substances Control [CALSITES]. This listing is no longer updated by the state agency.

Date of Government Version: 04/01/2001 Date Data Arrived at EDR: 01/22/2009 Date Made Active in Reports: 04/08/2009

Number of Days to Update: 76

Source: Department of Toxic Substances Control

Telephone: 916-323-3400 Last EDR Contact: 01/22/2009 Next Scheduled EDR Contact: N/A

Data Release Frequency: No Update Planned

HWP: EnviroStor Permitted Facilities Listing

Detailed information on permitted hazardous waste facilities and corrective action ("cleanups") tracked in EnviroStor.

Date of Government Version: 11/21/2016 Date Data Arrived at EDR: 11/22/2016 Date Made Active in Reports: 01/23/2017

Number of Days to Update: 62

Source: Department of Toxic Substances Control

Telephone: 916-323-3400 Last EDR Contact: 05/24/2017

Next Scheduled EDR Contact: 09/04/2017 Data Release Frequency: Quarterly

HWT: Registered Hazardous Waste Transporter Database

A listing of hazardous waste transporters. In California, unless specifically exempted, it is unlawful for any person to transport hazardous wastes unless the person holds a valid registration issued by DTSC. A hazardous waste transporter registration is valid for one year and is assigned a unique registration number.

Date of Government Version: 04/11/2017 Date Data Arrived at EDR: 04/13/2017 Date Made Active in Reports: 04/26/2017

Number of Days to Update: 13

Source: Department of Toxic Substances Control

Telephone: 916-440-7145 Last EDR Contact: 04/13/2017

Next Scheduled EDR Contact: 07/24/2017 Data Release Frequency: Quarterly

MINES: Mines Site Location Listing

A listing of mine site locations from the Office of Mine Reclamation.

Date of Government Version: 09/12/2016 Date Data Arrived at EDR: 09/14/2016 Date Made Active in Reports: 10/14/2016

Number of Days to Update: 30

Source: Department of Conservation Telephone: 916-322-1080

Last EDR Contact: 03/13/2017 Next Scheduled EDR Contact: 06/26/2017

Data Release Frequency: Varies

MWMP: Medical Waste Management Program Listing

The Medical Waste Management Program (MWMP) ensures the proper handling and disposal of medical waste by permitting and inspecting medical waste Offsite Treatment Facilities (PDF) and Transfer Stations (PDF) throughout the state. MWMP also oversees all Medical Waste Transporters.

Date of Government Version: 12/02/2016 Date Data Arrived at EDR: 12/06/2016 Date Made Active in Reports: 03/02/2017

Number of Days to Update: 86

Source: Department of Public Health Telephone: 916-558-1784

Last EDR Contact: 06/06/2017 Next Scheduled EDR Contact: 09/18/2017 Data Release Frequency: Varies

NPDES: NPDES Permits Listing

A listing of NPDES permits, including stormwater.

Date of Government Version: 11/14/2016 Date Data Arrived at EDR: 11/15/2016 Date Made Active in Reports: 03/02/2017

Number of Days to Update: 107

Source: State Water Resources Control Board

Telephone: 916-445-9379 Last EDR Contact: 05/17/2017

Next Scheduled EDR Contact: 08/28/2017 Data Release Frequency: Quarterly

PEST LIC: Pesticide Regulation Licenses Listing

A listing of licenses and certificates issued by the Department of Pesticide Regulation. The DPR issues licenses and/or certificates to: Persons and businesses that apply or sell pesticides; Pest control dealers and brokers; Persons who advise on agricultural pesticide applications.

Date of Government Version: 12/06/2016 Date Data Arrived at EDR: 12/06/2016 Date Made Active in Reports: 03/03/2017

Number of Days to Update: 87

Source: Department of Pesticide Regulation

Telephone: 916-445-4038 Last EDR Contact: 03/07/2017

Next Scheduled EDR Contact: 06/19/2017 Data Release Frequency: Quarterly

PROC: Certified Processors Database A listing of certified processors.

> Date of Government Version: 03/13/2017 Date Data Arrived at EDR: 03/14/2017 Date Made Active in Reports: 05/03/2017

Number of Days to Update: 50

Source: Department of Conservation

Telephone: 916-323-3836 Last EDR Contact: 03/14/2017

Next Scheduled EDR Contact: 06/26/2017 Data Release Frequency: Quarterly

NOTIFY 65: Proposition 65 Records

Listings of all Proposition 65 incidents reported to counties by the State Water Resources Control Board and the Regional Water Quality Control Board. This database is no longer updated by the reporting agency.

Date of Government Version: 12/16/2016 Date Data Arrived at EDR: 12/22/2016 Date Made Active in Reports: 03/02/2017

Number of Days to Update: 70

Telephone: 916-445-3846

Last EDR Contact: 04/03/2017

Next Scheduled EDR Contact: 07/03/2017 Data Release Frequency: No Update Planned

Source: State Water Resources Control Board

UIC: UIC Listing

A listing of wells identified as underground injection wells, in the California Oil and Gas Wells database.

Date of Government Version: 01/20/2017 Date Data Arrived at EDR: 03/14/2017 Date Made Active in Reports: 05/03/2017

Number of Days to Update: 50

Source: Deaprtment of Conservation Telephone: 916-445-2408 Last EDR Contact: 03/14/2017

Next Scheduled EDR Contact: 06/26/2017 Data Release Frequency: Varies

WASTEWATER PITS: Oil Wastewater Pits Listing

Water officials discovered that oil producers have been dumping chemical-laden wastewater into hundreds of unlined pits that are operating without proper permits. Inspections completed by the Central Valley Regional Water Quality Control Board revealed the existence of previously unidentified waste sites. The water board?s review found that more than one-third of the region?s active disposal pits are operating without permission.

Date of Government Version: 04/15/2015 Date Data Arrived at EDR: 04/17/2015 Date Made Active in Reports: 06/23/2015

Number of Days to Update: 67

Source: RWQCB, Central Valley Region

Telephone: 559-445-5577 Last EDR Contact: 04/14/2017

Next Scheduled EDR Contact: 07/24/2017 Data Release Frequency: Varies

WDS: Waste Discharge System

Sites which have been issued waste discharge requirements.

Date of Government Version: 06/19/2007 Date Data Arrived at EDR: 06/20/2007 Date Made Active in Reports: 06/29/2007

Number of Days to Update: 9

Source: State Water Resources Control Board

Telephone: 916-341-5227 Last EDR Contact: 05/22/2017

Next Scheduled EDR Contact: 09/04/2017 Data Release Frequency: Quarterly

WIP: Well Investigation Program Case List

Well Investigation Program case in the San Gabriel and San Fernando Valley area.

Date of Government Version: 07/03/2009 Date Data Arrived at EDR: 07/21/2009 Date Made Active in Reports: 08/03/2009

Number of Days to Update: 13

Source: Los Angeles Water Quality Control Board

Telephone: 213-576-6726 Last EDR Contact: 03/24/2017

Next Scheduled EDR Contact: 07/10/2017

Data Release Frequency: Varies

#### **EDR HIGH RISK HISTORICAL RECORDS**

## **EDR Exclusive Records**

EDR MGP: EDR Proprietary Manufactured Gas Plants

The EDR Proprietary Manufactured Gas Plant Database includes records of coal gas plants (manufactured gas plants) compiled by EDR's researchers. Manufactured gas sites were used in the United States from the 1800's to 1950's to produce a gas that could be distributed and used as fuel. These plants used whale oil, rosin, coal, or a mixture of coal, oil, and water that also produced a significant amount of waste. Many of the byproducts of the gas production, such as coal tar (oily waste containing volatile and non-volatile chemicals), sludges, oils and other compounds are potentially hazardous to human health and the environment. The byproduct from this process was frequently disposed of directly at the plant site and can remain or spread slowly, serving as a continuous source of soil and groundwater contamination.

Date of Government Version: N/A Source: EDR, Inc.
Date Data Arrived at EDR: N/A Telephone: N/A
Date Made Active in Reports: N/A Last EDR Contact: N/A

Number of Days to Update: N/A Next Scheduled EDR Contact: N/A

Data Release Frequency: No Update Planned

## EDR Hist Auto: EDR Exclusive Historic Gas Stations

EDR has searched selected national collections of business directories and has collected listings of potential gas station/filling station/service station sites that were available to EDR researchers. EDR's review was limited to those categories of sources that might, in EDR's opinion, include gas station/filling station/service station establishments. The categories reviewed included, but were not limited to gas, gas station, gasoline station, filling station, auto, automobile repair, auto service station, service station, etc. This database falls within a category of information EDR classifies as "High Risk Historical Records", or HRHR. EDR's HRHR effort presents unique and sometimes proprietary data about past sites and operations that typically create environmental concerns, but may not show up in current government records searches.

Date of Government Version: N/A Source: EDR, Inc.
Date Data Arrived at EDR: N/A Telephone: N/A
Date Made Active in Reports: N/A Last EDR Contact: N/A

Number of Days to Update: N/A

Next Scheduled EDR Contact: N/A

Data Release Frequency: Varies

## EDR Hist Cleaner: EDR Exclusive Historic Dry Cleaners

EDR has searched selected national collections of business directories and has collected listings of potential dry cleaner sites that were available to EDR researchers. EDR's review was limited to those categories of sources that might, in EDR's opinion, include dry cleaning establishments. The categories reviewed included, but were not limited to dry cleaners, cleaners, laundry, laundromat, cleaning/laundry, wash & dry etc. This database falls within a category of information EDR classifies as "High Risk Historical Records", or HRHR. EDR's HRHR effort presents unique and sometimes proprietary data about past sites and operations that typically create environmental concerns, but may not show up in current government records searches.

Date of Government Version: N/A Source: EDR, Inc.
Date Data Arrived at EDR: N/A Telephone: N/A
Date Made Active in Reports: N/A Last EDR Contact: N/A

Number of Days to Update: N/A Next Scheduled EDR Contact: N/A Data Release Frequency: Varies

# **EDR RECOVERED GOVERNMENT ARCHIVES**

## Exclusive Recovered Govt. Archives

RGA LF: Recovered Government Archive Solid Waste Facilities List

The EDR Recovered Government Archive Landfill database provides a list of landfills derived from historical databases and includes many records that no longer appear in current government lists. Compiled from Records formerly available from the Department of Resources Recycling and Recovery in California.

Date of Government Version: N/A Date Data Arrived at EDR: 07/01/2013 Date Made Active in Reports: 01/13/2014 Number of Days to Update: 196

Source: Department of Resources Recycling and Recovery Telephone: N/A Last EDR Contact: 06/01/2012 Next Scheduled EDR Contact: N/A Data Release Frequency: Varies

RGA LUST: Recovered Government Archive Leaking Underground Storage Tank

The EDR Recovered Government Archive Leaking Underground Storage Tank database provides a list of LUST incidents derived from historical databases and includes many records that no longer appear in current government lists. Compiled from Records formerly available from the State Water Resources Control Board in California.

Date of Government Version: N/A Date Data Arrived at EDR: 07/01/2013

Date Made Active in Reports: 12/30/2013 Number of Days to Update: 182

Source: State Water Resources Control Board Telephone: N/A

Last EDR Contact: 06/01/2012 Next Scheduled EDR Contact: N/A Data Release Frequency: Varies

## **COUNTY RECORDS**

## ALAMEDA COUNTY:

#### Contaminated Sites

A listing of contaminated sites overseen by the Toxic Release Program (oil and groundwater contamination from chemical releases and spills) and the Leaking Underground Storage Tank Program (soil and ground water contamination from leaking petroleum USTs).

Date of Government Version: 04/10/2017 Date Data Arrived at EDR: 04/11/2017 Date Made Active in Reports: 05/12/2017

Number of Days to Update: 31

Source: Alameda County Environmental Health Services

Telephone: 510-567-6700 Last EDR Contact: 04/10/2017

Next Scheduled EDR Contact: 07/24/2017 Data Release Frequency: Semi-Annually

## **Underground Tanks**

Underground storage tank sites located in Alameda county.

Date of Government Version: 04/10/2017 Date Data Arrived at EDR: 04/11/2017 Date Made Active in Reports: 05/02/2017

Number of Days to Update: 21

Source: Alameda County Environmental Health Services

Telephone: 510-567-6700 Last EDR Contact: 04/10/2017

Next Scheduled EDR Contact: 04/24/2047 Data Release Frequency: Semi-Annually

## AMADOR COUNTY:

**CUPA Facility List** Cupa Facility List

> Date of Government Version: 03/06/2017 Date Data Arrived at EDR: 03/08/2017 Date Made Active in Reports: 04/14/2017

Number of Days to Update: 37

Source: Amador County Environmental Health

Telephone: 209-223-6439 Last EDR Contact: 06/02/2017

Next Scheduled EDR Contact: 09/18/2017 Data Release Frequency: Varies

# **BUTTE COUNTY:**

**CUPA Facility Listing** Cupa facility list.

Date of Government Version: 01/31/2017 Date Data Arrived at EDR: 02/07/2017 Date Made Active in Reports: 05/12/2017

Number of Days to Update: 94

Source: Public Health Department Telephone: 530-538-7149 Last EDR Contact: 04/10/2017

Next Scheduled EDR Contact: 07/24/2017 Data Release Frequency: No Update Planned

## CALVERAS COUNTY:

CUPA Facility Listing
Cupa Facility Listing

Date of Government Version: 01/09/2017 Date Data Arrived at EDR: 01/11/2017 Date Made Active in Reports: 03/02/2017

Number of Days to Update: 50

Source: Calveras County Environmental Health

Telephone: 209-754-6399 Last EDR Contact: 03/27/2017

Next Scheduled EDR Contact: 07/10/2017 Data Release Frequency: Quarterly

## COLUSA COUNTY:

CUPA Facility List

Cupa facility list.

Date of Government Version: 02/23/2017 Date Data Arrived at EDR: 02/24/2017 Date Made Active in Reports: 05/12/2017

Number of Days to Update: 77

Source: Health & Human Services Telephone: 530-458-0396 Last EDR Contact: 06/02/2017

Next Scheduled EDR Contact: 08/21/2017 Data Release Frequency: Varies

### CONTRA COSTA COUNTY:

## Site List

List includes sites from the underground tank, hazardous waste generator and business plan/2185 programs.

Date of Government Version: 11/17/2016 Date Data Arrived at EDR: 11/22/2016 Date Made Active in Reports: 01/26/2017

Number of Days to Update: 65

Source: Contra Costa Health Services Department

Telephone: 925-646-2286 Last EDR Contact: 05/01/2017

Next Scheduled EDR Contact: 08/14/2017 Data Release Frequency: Semi-Annually

### **DEL NORTE COUNTY:**

CUPA Facility List Cupa Facility list

> Date of Government Version: 01/31/2017 Date Data Arrived at EDR: 02/03/2017 Date Made Active in Reports: 04/14/2017

Number of Days to Update: 70

Source: Del Norte County Environmental Health Division

Telephone: 707-465-0426 Last EDR Contact: 05/01/2017

Next Scheduled EDR Contact: 08/14/2017

Data Release Frequency: Varies

## EL DORADO COUNTY:

CUPA Facility List CUPA facility list.

Date of Government Version: 02/24/2017 Date Data Arrived at EDR: 02/28/2017 Date Made Active in Reports: 05/12/2017

Number of Days to Update: 73

Source: El Dorado County Environmental Management Department

Telephone: 530-621-6623 Last EDR Contact: 05/01/2017

Next Scheduled EDR Contact: 08/14/2017 Data Release Frequency: Varies

## FRESNO COUNTY:

#### **CUPA Resources List**

Certified Unified Program Agency. CUPA's are responsible for implementing a unified hazardous materials and hazardous waste management regulatory program. The agency provides oversight of businesses that deal with hazardous materials, operate underground storage tanks or aboveground storage tanks.

Date of Government Version: 04/06/2017 Date Data Arrived at EDR: 04/07/2017 Date Made Active in Reports: 05/17/2017

Number of Days to Update: 40

Source: Dept. of Community Health Telephone: 559-445-3271 Last EDR Contact: 03/31/2017

Next Scheduled EDR Contact: 07/17/2017 Data Release Frequency: Semi-Annually

## GLENN COUNTY:

CUPA Facility List Cupa facility list

> Date of Government Version: 12/02/2016 Date Data Arrived at EDR: 02/03/2017 Date Made Active in Reports: 05/25/2017

Number of Days to Update: 111

Source: Glenn County Air Pollution Control District

Telephone: 830-934-6500 Last EDR Contact: 04/24/2017

Next Scheduled EDR Contact: 08/07/2017 Data Release Frequency: Varies

## **HUMBOLDT COUNTY:**

CUPA Facility List CUPA facility list.

> Date of Government Version: 03/20/2017 Date Data Arrived at EDR: 03/21/2017 Date Made Active in Reports: 05/17/2017

Number of Days to Update: 57

Source: Humboldt County Environmental Health

Telephone: N/A

Last EDR Contact: 05/22/2017

Next Scheduled EDR Contact: 09/04/2017 Data Release Frequency: Varies

# IMPERIAL COUNTY:

CUPA Facility List Cupa facility list.

> Date of Government Version: 01/23/2017 Date Data Arrived at EDR: 01/25/2017 Date Made Active in Reports: 03/02/2017

Number of Days to Update: 36

Source: San Diego Border Field Office Telephone: 760-339-2777 Last EDR Contact: 04/24/2017

Next Scheduled EDR Contact: 08/07/2017 Data Release Frequency: Varies

INYO COUNTY:

**CUPA Facility List** 

Cupa facility list.

Date of Government Version: 03/09/2017 Date Data Arrived at EDR: 03/09/2017 Date Made Active in Reports: 05/25/2017

Number of Days to Update: 77

Source: Inyo County Environmental Health Services

Telephone: 760-878-0238 Last EDR Contact: 06/02/2017

Next Scheduled EDR Contact: 09/04/2017 Data Release Frequency: Varies

KERN COUNTY:

Underground Storage Tank Sites & Tank Listing Kern County Sites and Tanks Listing.

Date of Government Version: 02/07/2017 Date Data Arrived at EDR: 02/10/2017 Date Made Active in Reports: 05/02/2017

Number of Days to Update: 81

Source: Kern County Environment Health Services Department

Telephone: 661-862-8700 Last EDR Contact: 05/05/2017

Next Scheduled EDR Contact: 08/21/2017 Data Release Frequency: Quarterly

KINGS COUNTY:

**CUPA Facility List** 

A listing of sites included in the county's Certified Unified Program Agency database. California's Secretary for Environmental Protection established the unified hazardous materials and hazardous waste regulatory program as required by chapter 6.11 of the California Health and Safety Code. The Unified Program consolidates the administration, permits, inspections, and enforcement activities.

Date of Government Version: 03/06/2017 Date Data Arrived at EDR: 03/07/2017 Date Made Active in Reports: 05/17/2017

Number of Days to Update: 71

Source: Kings County Department of Public Health

Telephone: 559-584-1411 Last EDR Contact: 05/22/2017

Next Scheduled EDR Contact: 09/04/2017 Data Release Frequency: Varies

LAKE COUNTY:

CUPA Facility List Cupa facility list

> Date of Government Version: 01/18/2017 Date Data Arrived at EDR: 01/20/2017 Date Made Active in Reports: 03/02/2017

Number of Days to Update: 41

Source: Lake County Environmental Health

Telephone: 707-263-1164 Last EDR Contact: 04/17/2017

Next Scheduled EDR Contact: 07/31/2017 Data Release Frequency: Varies

LASSEN COUNTY:

CUPA Facility List Cupa facility list

> Date of Government Version: 11/30/2016 Date Data Arrived at EDR: 02/03/2017 Date Made Active in Reports: 05/25/2017

Number of Days to Update: 111

Source: Lassen County Environmental Health

Telephone: 530-251-8528 Last EDR Contact: 11/30/2017

Next Scheduled EDR Contact: 08/07/2017

Data Release Frequency: Varies

LOS ANGELES COUNTY:

San Gabriel Valley Areas of Concern

San Gabriel Valley areas where VOC contamination is at or above the MCL as designated by region 9 EPA office.

Date of Government Version: 03/30/2009 Date Data Arrived at EDR: 03/31/2009 Date Made Active in Reports: 10/23/2009

Number of Days to Update: 206

Source: EPA Region 9 Telephone: 415-972-3178 Last EDR Contact: 03/20/2017

Next Scheduled EDR Contact: 07/03/2017 Data Release Frequency: No Update Planned

HMS: Street Number List

Industrial Waste and Underground Storage Tank Sites.

Date of Government Version: 11/14/2016 Date Data Arrived at EDR: 11/18/2016 Date Made Active in Reports: 01/23/2017

Number of Days to Update: 66

Source: Department of Public Works

Telephone: 626-458-3517 Last EDR Contact: 04/10/2017

Next Scheduled EDR Contact: 07/24/2017 Data Release Frequency: Semi-Annually

List of Solid Waste Facilities

Solid Waste Facilities in Los Angeles County.

Date of Government Version: 04/17/2017 Date Data Arrived at EDR: 04/18/2017 Date Made Active in Reports: 05/02/2017

Number of Days to Update: 14

Source: La County Department of Public Works

Telephone: 818-458-5185 Last EDR Contact: 04/18/2017

Next Scheduled EDR Contact: 07/31/2017 Data Release Frequency: Varies

City of Los Angeles Landfills

Landfills owned and maintained by the City of Los Angeles.

Date of Government Version: 01/01/2016 Date Data Arrived at EDR: 01/26/2016 Date Made Active in Reports: 03/22/2016

Number of Days to Update: 56

Source: Engineering & Construction Division

Telephone: 213-473-7869 Last EDR Contact: 04/17/2017

Next Scheduled EDR Contact: 07/31/2017 Data Release Frequency: Varies

Site Mitigation List

Industrial sites that have had some sort of spill or complaint.

Date of Government Version: 03/29/2016 Date Data Arrived at EDR: 04/06/2016 Date Made Active in Reports: 06/13/2016

Number of Days to Update: 68

Source: Community Health Services Telephone: 323-890-7806 Last EDR Contact: 04/17/2017

Next Scheduled EDR Contact: 07/31/2017 Data Release Frequency: Annually

City of El Segundo Underground Storage Tank

Underground storage tank sites located in El Segundo city.

Date of Government Version: 01/17/2017 Date Data Arrived at EDR: 01/18/2017 Date Made Active in Reports: 05/10/2017

Number of Days to Update: 112

Source: City of El Segundo Fire Department

Telephone: 310-524-2236 Last EDR Contact: 04/17/2017

Next Scheduled EDR Contact: 07/31/2017 Data Release Frequency: Semi-Annually

City of Long Beach Underground Storage Tank

Underground storage tank sites located in the city of Long Beach.

Date of Government Version: 03/09/2017 Date Data Arrived at EDR: 03/10/2017 Date Made Active in Reports: 05/03/2017

Number of Days to Update: 54

Source: City of Long Beach Fire Department

Telephone: 562-570-2563 Last EDR Contact: 04/24/2017

Next Scheduled EDR Contact: 08/07/2017 Data Release Frequency: Annually

City of Torrance Underground Storage Tank

Underground storage tank sites located in the city of Torrance.

Date of Government Version: 01/10/2017 Date Data Arrived at EDR: 01/13/2017 Date Made Active in Reports: 05/03/2017

Number of Days to Update: 110

Source: City of Torrance Fire Department

Telephone: 310-618-2973 Last EDR Contact: 04/10/2017

Next Scheduled EDR Contact: 07/24/2017 Data Release Frequency: Semi-Annually

#### MADERA COUNTY:

## **CUPA Facility List**

A listing of sites included in the county's Certified Unified Program Agency database. California's Secretary for Environmental Protection established the unified hazardous materials and hazardous waste regulatory program as required by chapter 6.11 of the California Health and Safety Code. The Unified Program consolidates the administration, permits, inspections, and enforcement activities.

Date of Government Version: 03/03/2017 Date Data Arrived at EDR: 03/07/2017 Date Made Active in Reports: 05/17/2017

Number of Days to Update: 71

Source: Madera County Environmental Health

Telephone: 559-675-7823 Last EDR Contact: 05/22/2017

Next Scheduled EDR Contact: 09/04/2017 Data Release Frequency: Varies

## MARIN COUNTY:

Underground Storage Tank Sites

Currently permitted USTs in Marin County.

Date of Government Version: 03/31/2017 Date Data Arrived at EDR: 04/06/2017 Date Made Active in Reports: 05/03/2017

Number of Days to Update: 27

Source: Public Works Department Waste Management

Telephone: 415-499-6647 Last EDR Contact: 03/31/2017

Next Scheduled EDR Contact: 07/17/2017 Data Release Frequency: Semi-Annually

# MERCED COUNTY:

CUPA Facility List CUPA facility list.

> Date of Government Version: 02/22/2017 Date Data Arrived at EDR: 02/23/2017 Date Made Active in Reports: 05/17/2017

Number of Days to Update: 83

Source: Merced County Environmental Health

Telephone: 209-381-1094 Last EDR Contact: 06/02/2017

Next Scheduled EDR Contact: 09/04/2017 Data Release Frequency: Varies

## MONO COUNTY:

CUPA Facility List CUPA Facility List

> Date of Government Version: 02/21/2017 Date Data Arrived at EDR: 03/02/2017 Date Made Active in Reports: 05/17/2017

Number of Days to Update: 76

Source: Mono County Health Department

Telephone: 760-932-5580 Last EDR Contact: 05/24/2017

Next Scheduled EDR Contact: 09/11/2017 Data Release Frequency: Varies

### MONTEREY COUNTY:

**CUPA Facility Listing** 

CUPA Program listing from the Environmental Health Division.

Date of Government Version: 06/24/2016 Date Data Arrived at EDR: 06/27/2016 Date Made Active in Reports: 08/09/2016

Number of Days to Update: 43

Source: Monterey County Health Department

Telephone: 831-796-1297 Last EDR Contact: 05/22/2017

Next Scheduled EDR Contact: 09/04/2017 Data Release Frequency: Varies

#### NAPA COUNTY:

Sites With Reported Contamination

A listing of leaking underground storage tank sites located in Napa county.

Date of Government Version: 01/09/2017 Date Data Arrived at EDR: 01/11/2017 Date Made Active in Reports: 03/02/2017

Number of Days to Update: 50

Telephone: 707-253-4269

Last EDR Contact: 05/24/2017

Next Scheduled EDR Contact: 09/11/2017 Data Release Frequency: No Update Planned

Closed and Operating Underground Storage Tank Sites

Underground storage tank sites located in Napa county.

Date of Government Version: 03/15/2017 Date Data Arrived at EDR: 03/16/2017 Date Made Active in Reports: 05/09/2017

Number of Days to Update: 54

Source: Napa County Department of Environmental Management

Source: Napa County Department of Environmental Management

Telephone: 707-253-4269 Last EDR Contact: 05/24/2017

Next Scheduled EDR Contact: 09/11/2017 Data Release Frequency: No Update Planned

## **NEVADA COUNTY:**

**CUPA Facility List** 

CUPA facility list.

Date of Government Version: 02/09/2017 Date Data Arrived at EDR: 02/10/2017 Date Made Active in Reports: 05/17/2017

Number of Days to Update: 96

Source: Community Development Agency

Telephone: 530-265-1467 Last EDR Contact: 05/01/2017

Next Scheduled EDR Contact: 08/14/2017 Data Release Frequency: Varies

## ORANGE COUNTY:

List of Industrial Site Cleanups

Petroleum and non-petroleum spills.

Date of Government Version: 02/06/2017 Date Data Arrived at EDR: 02/10/2017 Date Made Active in Reports: 04/21/2017

Number of Days to Update: 70

Source: Health Care Agency Telephone: 714-834-3446 Last EDR Contact: 05/08/2017

Next Scheduled EDR Contact: 08/21/2017 Data Release Frequency: Annually

List of Underground Storage Tank Cleanups

Orange County Underground Storage Tank Cleanups (LUST).

Date of Government Version: 11/04/2016 Date Data Arrived at EDR: 11/11/2016 Date Made Active in Reports: 01/23/2017

Number of Days to Update: 73

Source: Health Care Agency Telephone: 714-834-3446 Last EDR Contact: 05/08/2017

Next Scheduled EDR Contact: 08/21/2017 Data Release Frequency: Quarterly

List of Underground Storage Tank Facilities

Orange County Underground Storage Tank Facilities (UST).

Date of Government Version: 02/06/2017 Date Data Arrived at EDR: 02/07/2017 Date Made Active in Reports: 05/03/2017

Number of Days to Update: 85

Source: Health Care Agency Telephone: 714-834-3446 Last EDR Contact: 05/09/2017

Next Scheduled EDR Contact: 08/21/2017 Data Release Frequency: Quarterly

#### PLACER COUNTY:

Master List of Facilities

List includes aboveground tanks, underground tanks and cleanup sites.

Date of Government Version: 09/02/2016 Date Data Arrived at EDR: 09/06/2016 Date Made Active in Reports: 10/14/2016

Number of Days to Update: 38

Source: Placer County Health and Human Services

Telephone: 530-745-2363 Last EDR Contact: 06/02/2017

Next Scheduled EDR Contact: 09/18/2017 Data Release Frequency: Semi-Annually

#### PLUMAS COUNTY:

**CUPA Facility List** 

Plumas County CUPA Program facilities.

Date of Government Version: 01/31/2017 Date Data Arrived at EDR: 02/03/2017 Date Made Active in Reports: 05/25/2017

Number of Days to Update: 111

Source: Plumas County Environmental Health

Telephone: 530-283-6355 Last EDR Contact: 06/02/2017

Next Scheduled EDR Contact: 08/07/2017 Data Release Frequency: Varies

#### RIVERSIDE COUNTY:

Listing of Underground Tank Cleanup Sites

Riverside County Underground Storage Tank Cleanup Sites (LUST).

Date of Government Version: 04/18/2017 Date Data Arrived at EDR: 04/20/2017 Date Made Active in Reports: 04/21/2017

Number of Days to Update: 1

Source: Department of Environmental Health

Telephone: 951-358-5055 Last EDR Contact: 03/20/2017

Next Scheduled EDR Contact: 07/03/2017 Data Release Frequency: Quarterly

Underground Storage Tank Tank List

Underground storage tank sites located in Riverside county.

Date of Government Version: 01/19/2017 Date Data Arrived at EDR: 01/25/2017 Date Made Active in Reports: 05/03/2017

Number of Days to Update: 98

Source: Department of Environmental Health

Telephone: 951-358-5055 Last EDR Contact: 03/20/2017

Next Scheduled EDR Contact: 07/03/2017 Data Release Frequency: Quarterly

# SACRAMENTO COUNTY:

Toxic Site Clean-Up List

List of sites where unauthorized releases of potentially hazardous materials have occurred.

Date of Government Version: 11/07/2016 Date Data Arrived at EDR: 01/05/2017 Date Made Active in Reports: 03/02/2017

Number of Days to Update: 56

Source: Sacramento County Environmental Management

Telephone: 916-875-8406 Last EDR Contact: 04/04/2017

Next Scheduled EDR Contact: 07/17/2017 Data Release Frequency: Quarterly

## Master Hazardous Materials Facility List

Any business that has hazardous materials on site - hazardous material storage sites, underground storage tanks, waste generators.

Date of Government Version: 11/08/2016 Date Data Arrived at EDR: 01/05/2017 Date Made Active in Reports: 03/02/2017

Number of Days to Update: 56

Source: Sacramento County Environmental Management

Telephone: 916-875-8406 Last EDR Contact: 04/04/2017

Next Scheduled EDR Contact: 07/17/2017 Data Release Frequency: Quarterly

## SAN BENITO COUNTY:

CUPA Facility List Cupa facility list

> Date of Government Version: 11/30/2016 Date Data Arrived at EDR: 02/09/2017 Date Made Active in Reports: 05/25/2017

Number of Days to Update: 105

Source: San Benito County Environmental Health

Telephone: N/A

Last EDR Contact: 05/05/2017

Next Scheduled EDR Contact: 08/21/2017 Data Release Frequency: Varies

## SAN BERNARDINO COUNTY:

## **Hazardous Material Permits**

This listing includes underground storage tanks, medical waste handlers/generators, hazardous materials handlers, hazardous waste generators, and waste oil generators/handlers.

Date of Government Version: 12/09/2016 Date Data Arrived at EDR: 12/13/2016 Date Made Active in Reports: 03/03/2017

Number of Days to Update: 80

Source: San Bernardino County Fire Department Hazardous Materials Division

Telephone: 909-387-3041 Last EDR Contact: 05/08/2017

Next Scheduled EDR Contact: 08/21/2017 Data Release Frequency: Quarterly

## SAN DIEGO COUNTY:

# Hazardous Materials Management Division Database

The database includes: HE58 - This report contains the business name, site address, business phone number, establishment 'H' permit number, type of permit, and the business status. HE17 - In addition to providing the same information provided in the HE58 listing, HE17 provides inspection dates, violations received by the establishment, hazardous waste generated, the quantity, method of storage, treatment/disposal of waste and the hauler, and information on underground storage tanks. Unauthorized Release List - Includes a summary of environmental contamination cases in San Diego County (underground tank cases, non-tank cases, groundwater contamination, and soil contamination are included.)

Date of Government Version: 10/05/2016 Date Data Arrived at EDR: 12/06/2016 Date Made Active in Reports: 03/02/2017

Number of Days to Update: 86

Source: Hazardous Materials Management Division

Telephone: 619-338-2268 Last EDR Contact: 03/10/2017

Next Scheduled EDR Contact: 06/19/2017 Data Release Frequency: Quarterly

Solid Waste Facilities

San Diego County Solid Waste Facilities.

Date of Government Version: 10/31/2015 Date Data Arrived at EDR: 11/07/2015 Date Made Active in Reports: 01/04/2016

Number of Days to Update: 58

Source: Department of Health Services

Telephone: 619-338-2209 Last EDR Contact: 04/24/2017

Next Scheduled EDR Contact: 08/07/2017 Data Release Frequency: Varies

**Environmental Case Listing** 

The listing contains all underground tank release cases and projects pertaining to properties contaminated with hazardous substances that are actively under review by the Site Assessment and Mitigation Program.

Date of Government Version: 03/23/2010 Date Data Arrived at EDR: 06/15/2010 Date Made Active in Reports: 07/09/2010

Number of Days to Update: 24

Source: San Diego County Department of Environmental Health

Telephone: 619-338-2371 Last EDR Contact: 06/05/2017

Next Scheduled EDR Contact: 09/18/2017 Data Release Frequency: No Update Planned

SAN FRANCISCO COUNTY:

Local Oversite Facilities

A listing of leaking underground storage tank sites located in San Francisco county.

Date of Government Version: 09/19/2008 Date Data Arrived at EDR: 09/19/2008 Date Made Active in Reports: 09/29/2008

Number of Days to Update: 10

Source: Department Of Public Health San Francisco County

Telephone: 415-252-3920 Last EDR Contact: 05/05/2017

Next Scheduled EDR Contact: 08/21/2017
Data Release Frequency: Quarterly

Underground Storage Tank Information

Underground storage tank sites located in San Francisco county.

Date of Government Version: 02/28/2017 Date Data Arrived at EDR: 03/02/2017 Date Made Active in Reports: 05/03/2017

Number of Days to Update: 62

Source: Department of Public Health Telephone: 415-252-3920 Last EDR Contact: 05/05/2017

Next Scheduled EDR Contact: 08/21/2017
Data Release Frequency: Quarterly

SAN JOAQUIN COUNTY:

San Joaquin Co. UST

A listing of underground storage tank locations in San Joaquin county.

Date of Government Version: 03/21/2017 Date Data Arrived at EDR: 03/23/2017 Date Made Active in Reports: 05/09/2017

Number of Days to Update: 47

Source: Environmental Health Department

Telephone: N/A

Last EDR Contact: 03/20/2017

Next Scheduled EDR Contact: 07/03/2017 Data Release Frequency: Semi-Annually

SAN LUIS OBISPO COUNTY:

**CUPA Facility List** 

Cupa Facility List.

Date of Government Version: 02/21/2017 Date Data Arrived at EDR: 02/21/2017 Date Made Active in Reports: 05/23/2017

Number of Days to Update: 91

Source: San Luis Obispo County Public Health Department

Telephone: 805-781-5596 Last EDR Contact: 06/02/2017

Next Scheduled EDR Contact: 09/04/2017 Data Release Frequency: Varies

SAN MATEO COUNTY:

### **Business Inventory**

List includes Hazardous Materials Business Plan, hazardous waste generators, and underground storage tanks.

Date of Government Version: 03/15/2017 Date Data Arrived at EDR: 04/07/2017 Date Made Active in Reports: 05/10/2017

Number of Days to Update: 33

Source: San Mateo County Environmental Health Services Division

Telephone: 650-363-1921 Last EDR Contact: 03/09/2017

Next Scheduled EDR Contact: 06/26/2017 Data Release Frequency: Annually

#### Fuel Leak List

A listing of leaking underground storage tank sites located in San Mateo county.

Date of Government Version: 03/15/2017 Date Data Arrived at EDR: 04/07/2017 Date Made Active in Reports: 04/21/2017

Number of Days to Update: 14

Source: San Mateo County Environmental Health Services Division

Telephone: 650-363-1921 Last EDR Contact: 03/27/2017

Next Scheduled EDR Contact: 06/26/2017 Data Release Frequency: Semi-Annually

## SANTA BARBARA COUNTY:

### **CUPA Facility Listing**

CUPA Program Listing from the Environmental Health Services division.

Date of Government Version: 09/08/2011 Date Data Arrived at EDR: 09/09/2011 Date Made Active in Reports: 10/07/2011

Number of Days to Update: 28

Source: Santa Barbara County Public Health Department

Telephone: 805-686-8167 Last EDR Contact: 05/22/2017

Next Scheduled EDR Contact: 09/04/2017 Data Release Frequency: Varies

## SANTA CLARA COUNTY:

### Cupa Facility List

Cupa facility list

Date of Government Version: 02/22/2017 Date Data Arrived at EDR: 02/23/2017 Date Made Active in Reports: 05/23/2017

Number of Days to Update: 89

Source: Department of Environmental Health

Telephone: 408-918-1973 Last EDR Contact: 05/22/2017

Next Scheduled EDR Contact: 09/04/2017 Data Release Frequency: Varies

# HIST LUST - Fuel Leak Site Activity Report

A listing of open and closed leaking underground storage tanks. This listing is no longer updated by the county. Leaking underground storage tanks are now handled by the Department of Environmental Health.

Date of Government Version: 03/29/2005 Date Data Arrived at EDR: 03/30/2005 Date Made Active in Reports: 04/21/2005

Number of Days to Update: 22

Source: Santa Clara Valley Water District

Telephone: 408-265-2600 Last EDR Contact: 03/23/2009

Next Scheduled EDR Contact: 06/22/2009 Data Release Frequency: No Update Planned

## LOP Listing

A listing of leaking underground storage tanks located in Santa Clara county.

Date of Government Version: 03/03/2014 Date Data Arrived at EDR: 03/05/2014 Date Made Active in Reports: 03/18/2014

Number of Days to Update: 13

Source: Department of Environmental Health

Telephone: 408-918-3417 Last EDR Contact: 05/24/2017

Next Scheduled EDR Contact: 09/11/2017 Data Release Frequency: Annually

### Hazardous Material Facilities

Hazardous material facilities, including underground storage tank sites.

Date of Government Version: 11/07/2016 Date Data Arrived at EDR: 11/10/2016 Date Made Active in Reports: 01/24/2017

Number of Days to Update: 75

Source: City of San Jose Fire Department

Telephone: 408-535-7694 Last EDR Contact: 05/05/2017

Next Scheduled EDR Contact: 08/21/2017 Data Release Frequency: Annually

#### SANTA CRUZ COUNTY:

## **CUPA Facility List**

CUPA facility listing.

Date of Government Version: 01/21/2017 Date Data Arrived at EDR: 02/22/2017 Date Made Active in Reports: 05/23/2017

Number of Days to Update: 90

Source: Santa Cruz County Environmental Health

Telephone: 831-464-2761 Last EDR Contact: 05/22/2017

Next Scheduled EDR Contact: 09/04/2017 Data Release Frequency: Varies

## SHASTA COUNTY:

## **CUPA Facility List**

Cupa Facility List.

Date of Government Version: 03/14/2017 Date Data Arrived at EDR: 03/17/2017 Date Made Active in Reports: 05/23/2017

Number of Days to Update: 67

Source: Shasta County Department of Resource Management

Telephone: 530-225-5789 Last EDR Contact: 05/22/2017

Next Scheduled EDR Contact: 09/04/2017 Data Release Frequency: Varies

#### SOLANO COUNTY:

# Leaking Underground Storage Tanks

A listing of leaking underground storage tank sites located in Solano county.

Date of Government Version: 11/29/2016 Date Data Arrived at EDR: 12/21/2016 Date Made Active in Reports: 12/22/2016

Number of Days to Update: 1

Source: Solano County Department of Environmental Management

Telephone: 707-784-6770 Last EDR Contact: 03/09/2017

Next Scheduled EDR Contact: 06/26/2017 Data Release Frequency: Quarterly

## **Underground Storage Tanks**

Underground storage tank sites located in Solano county.

Date of Government Version: 03/15/2017 Date Data Arrived at EDR: 03/17/2017 Date Made Active in Reports: 05/03/2017

Number of Days to Update: 47

Source: Solano County Department of Environmental Management

Telephone: 707-784-6770 Last EDR Contact: 03/09/2017

Next Scheduled EDR Contact: 06/26/2017 Data Release Frequency: Quarterly

# SONOMA COUNTY:

Cupa Facility List Cupa Facility list

Date of Government Version: 03/01/2017 Date Data Arrived at EDR: 03/30/2017 Date Made Active in Reports: 05/23/2017

Number of Days to Update: 54

Source: County of Sonoma Fire & Emergency Services Department

Telephone: 707-565-1174 Last EDR Contact: 03/27/2017

Next Scheduled EDR Contact: 07/10/2017 Data Release Frequency: Varies

Leaking Underground Storage Tank Sites

A listing of leaking underground storage tank sites located in Sonoma county.

Date of Government Version: 01/04/2017 Date Data Arrived at EDR: 01/06/2017 Date Made Active in Reports: 03/02/2017

Number of Days to Update: 55

Source: Department of Health Services

Telephone: 707-565-6565 Last EDR Contact: 03/27/2017

Next Scheduled EDR Contact: 07/10/2017 Data Release Frequency: Quarterly

STANISLAUS COUNTY:

CUPA Facility List Cupa facility list

> Date of Government Version: 01/20/2017 Date Data Arrived at EDR: 01/24/2017 Date Made Active in Reports: 05/18/2017

Number of Days to Update: 114

Source: Stanislaus County Department of Ennvironmental Protection

Telephone: 209-525-6751 Last EDR Contact: 11/30/2017

Next Scheduled EDR Contact: 07/31/2017 Data Release Frequency: Varies

SUTTER COUNTY:

**Underground Storage Tanks** 

Underground storage tank sites located in Sutter county.

Date of Government Version: 12/02/2016 Date Data Arrived at EDR: 12/06/2016 Date Made Active in Reports: 01/10/2017

Number of Days to Update: 35

Source: Sutter County Department of Agriculture

Telephone: 530-822-7500 Last EDR Contact: 06/02/2017

Next Scheduled EDR Contact: 09/18/2017 Data Release Frequency: Semi-Annually

TEHAMA COUNTY:

CUPA Facility List Cupa facilities

> Date of Government Version: 01/05/2017 Date Data Arrived at EDR: 02/10/2017 Date Made Active in Reports: 05/25/2017

Number of Days to Update: 104

Source: Tehama County Department of Environmental Health

Telephone: 530-527-8020 Last EDR Contact: 05/05/2017

Next Scheduled EDR Contact: 08/21/2017 Data Release Frequency: Varies

TRINITY COUNTY:

CUPA Facility List Cupa facility list

> Date of Government Version: 01/23/2017 Date Data Arrived at EDR: 01/25/2017 Date Made Active in Reports: 05/18/2017

Number of Days to Update: 113

Source: Department of Toxic Substances Control

Telephone: 760-352-0381 Last EDR Contact: 04/24/2017

Next Scheduled EDR Contact: 08/07/2017

Data Release Frequency: Varies

TULARE COUNTY:

**CUPA Facility List** 

Cupa program facilities

Date of Government Version: 01/05/2017 Date Data Arrived at EDR: 02/10/2017 Date Made Active in Reports: 05/25/2017

Number of Days to Update: 104

Source: Tulare County Environmental Health Services Division

Telephone: 559-624-7400 Last EDR Contact: 06/02/2017

Next Scheduled EDR Contact: 08/21/2017 Data Release Frequency: Varies

TUOLUMNE COUNTY:

CUPA Facility List Cupa facility list

> Date of Government Version: 01/25/2017 Date Data Arrived at EDR: 01/27/2017 Date Made Active in Reports: 03/02/2017

Number of Days to Update: 34

Source: Divison of Environmental Health

Telephone: 209-533-5633 Last EDR Contact: 04/24/2017

Next Scheduled EDR Contact: 08/07/2017 Data Release Frequency: Varies

**VENTURA COUNTY:** 

Business Plan, Hazardous Waste Producers, and Operating Underground Tanks

The BWT list indicates by site address whether the Environmental Health Division has Business Plan (B), Waste Producer (W), and/or Underground Tank (T) information.

Date of Government Version: 12/27/2016 Date Data Arrived at EDR: 01/27/2017 Date Made Active in Reports: 05/10/2017

Number of Days to Update: 103

Source: Ventura County Environmental Health Division

Telephone: 805-654-2813 Last EDR Contact: 04/24/2017

Next Scheduled EDR Contact: 08/07/2017 Data Release Frequency: Quarterly

Inventory of Illegal Abandoned and Inactive Sites

Ventura County Inventory of Closed, Illegal Abandoned, and Inactive Sites.

Date of Government Version: 12/01/2011 Date Data Arrived at EDR: 12/01/2011 Date Made Active in Reports: 01/19/2012

Number of Days to Update: 49

Source: Environmental Health Division

Telephone: 805-654-2813 Last EDR Contact: 03/31/2017

Next Scheduled EDR Contact: 07/17/2017 Data Release Frequency: Annually

Listing of Underground Tank Cleanup Sites

Ventura County Underground Storage Tank Cleanup Sites (LUST).

Date of Government Version: 05/29/2008 Date Data Arrived at EDR: 06/24/2008 Date Made Active in Reports: 07/31/2008

Number of Days to Update: 37

Source: Environmental Health Division

Telephone: 805-654-2813 Last EDR Contact: 05/15/2017

Next Scheduled EDR Contact: 08/28/2017 Data Release Frequency: Quarterly

Medical Waste Program List

To protect public health and safety and the environment from potential exposure to disease causing agents, the Environmental Health Division Medical Waste Program regulates the generation, handling, storage, treatment and disposal of medical waste throughout the County.

Date of Government Version: 09/26/2016 Date Data Arrived at EDR: 10/27/2016 Date Made Active in Reports: 01/24/2017

Number of Days to Update: 89

Source: Ventura County Resource Management Agency

Telephone: 805-654-2813 Last EDR Contact: 04/24/2017

Next Scheduled EDR Contact: 08/07/2017 Data Release Frequency: Quarterly

Underground Tank Closed Sites List

Ventura County Operating Underground Storage Tank Sites (UST)/Underground Tank Closed Sites List.

Date of Government Version: 02/27/2017 Date Data Arrived at EDR: 03/15/2017 Date Made Active in Reports: 05/03/2017

Number of Days to Update: 49

Source: Environmental Health Division

Telephone: 805-654-2813 Last EDR Contact: 03/15/2017

Next Scheduled EDR Contact: 06/26/2017 Data Release Frequency: Quarterly

#### YOLO COUNTY:

Underground Storage Tank Comprehensive Facility Report Underground storage tank sites located in Yolo county.

Date of Government Version: 03/31/2017 Date Data Arrived at EDR: 04/06/2017 Date Made Active in Reports: 05/03/2017

Number of Days to Update: 27

Source: Yolo County Department of Health

Telephone: 530-666-8646 Last EDR Contact: 03/31/2017

Next Scheduled EDR Contact: 07/17/2017 Data Release Frequency: Annually

#### YUBA COUNTY:

**CUPA Facility List** 

CUPA facility listing for Yuba County.

Date of Government Version: 01/30/2017 Date Data Arrived at EDR: 01/31/2017 Date Made Active in Reports: 05/23/2017

Number of Days to Update: 112

Source: Yuba County Environmental Health Department

Telephone: 530-749-7523 Last EDR Contact: 05/01/2017

Next Scheduled EDR Contact: 08/14/2017

Data Release Frequency: Varies

## OTHER DATABASE(S)

Depending on the geographic area covered by this report, the data provided in these specialty databases may or may not be complete. For example, the existence of wetlands information data in a specific report does not mean that all wetlands in the area covered by the report are included. Moreover, the absence of any reported wetlands information does not necessarily mean that wetlands do not exist in the area covered by the report.

CT MANIFEST: Hazardous Waste Manifest Data

Facility and manifest data. Manifest is a document that lists and tracks hazardous waste from the generator through transporters to a tsd facility.

Date of Government Version: 07/30/2013 Date Data Arrived at EDR: 08/19/2013 Date Made Active in Reports: 10/03/2013

Number of Days to Update: 45

Source: Department of Energy & Environmental Protection

Telephone: 860-424-3375 Last EDR Contact: 05/15/2017

Next Scheduled EDR Contact: 08/28/2017 Data Release Frequency: No Update Planned

NJ MANIFEST: Manifest Information

Hazardous waste manifest information.

Date of Government Version: 12/31/2015 Date Data Arrived at EDR: 09/29/2016 Date Made Active in Reports: 01/03/2017

Number of Days to Update: 96

Source: Department of Environmental Protection

Telephone: N/A

Last EDR Contact: 04/11/2017

Next Scheduled EDR Contact: 07/24/2017 Data Release Frequency: Annually

NY MANIFEST: Facility and Manifest Data

Manifest is a document that lists and tracks hazardous waste from the generator through transporters to a TSD

acility.

Date of Government Version: 01/30/2017 Date Data Arrived at EDR: 02/01/2017 Date Made Active in Reports: 02/13/2017

Number of Days to Update: 12

Source: Department of Environmental Conservation

Telephone: 518-402-8651 Last EDR Contact: 05/03/2017

Next Scheduled EDR Contact: 08/14/2017 Data Release Frequency: Annually

PA MANIFEST: Manifest Information
Hazardous waste manifest information.

Date of Government Version: 12/31/2015 Date Data Arrived at EDR: 07/22/2016 Date Made Active in Reports: 11/22/2016

Number of Days to Update: 123

Source: Department of Environmental Protection

Telephone: 717-783-8990 Last EDR Contact: 04/18/2017

Next Scheduled EDR Contact: 07/31/2017 Data Release Frequency: Annually

RI MANIFEST: Manifest information
Hazardous waste manifest information

Date of Government Version: 12/31/2013 Date Data Arrived at EDR: 06/19/2015 Date Made Active in Reports: 07/15/2015

Number of Days to Update: 26

Source: Department of Environmental Management

Telephone: 401-222-2797 Last EDR Contact: 05/22/2017

Next Scheduled EDR Contact: 09/04/2017 Data Release Frequency: Annually

WI MANIFEST: Manifest Information
Hazardous waste manifest information.

Date of Government Version: 12/31/2015 Date Data Arrived at EDR: 04/14/2016 Date Made Active in Reports: 06/03/2016

Number of Days to Update: 50

Source: Department of Natural Resources

Telephone: N/A

Last EDR Contact: 03/13/2017

Next Scheduled EDR Contact: 06/26/2017 Data Release Frequency: Annually

## Oil/Gas Pipelines

Source: PennWell Corporation

Petroleum Bundle (Crude Oil, Refined Products, Petrochemicals, Gas Liquids (LPG/NGL), and Specialty Gases (Miscellaneous)) N = Natural Gas Bundle (Natural Gas, Gas Liquids (LPG/NGL), and Specialty Gases (Miscellaneous)). This map includes information copyrighted by PennWell Corporation. This information is provided on a best effort basis and PennWell Corporation does not guarantee its accuracy nor warrant its fitness for any particular purpose. Such information has been reprinted with the permission of PennWell.

# Electric Power Transmission Line Data

Source: PennWell Corporation

This map includes information copyrighted by PennWell Corporation. This information is provided on a best effort basis and PennWell Corporation does not guarantee its accuracy nor warrant its fitness for any particular purpose. Such information has been reprinted with the permission of PennWell.

Sensitive Receptors: There are individuals deemed sensitive receptors due to their fragile immune systems and special sensitivity to environmental discharges. These sensitive receptors typically include the elderly, the sick, and children. While the location of all sensitive receptors cannot be determined, EDR indicates those buildings and facilities - schools, daycares, hospitals, medical centers, and nursing homes - where individuals who are sensitive receptors are likely to be located.

## AHA Hospitals:

Source: American Hospital Association, Inc.

Telephone: 312-280-5991

The database includes a listing of hospitals based on the American Hospital Association's annual survey of hospitals.

Medical Centers: Provider of Services Listing

Source: Centers for Medicare & Medicaid Services

Telephone: 410-786-3000

A listing of hospitals with Medicare provider number, produced by Centers of Medicare & Medicaid Services,

a federal agency within the U.S. Department of Health and Human Services.

**Nursing Homes** 

Source: National Institutes of Health

Telephone: 301-594-6248

Information on Medicare and Medicaid certified nursing homes in the United States.

**Public Schools** 

Source: National Center for Education Statistics

Telephone: 202-502-7300

The National Center for Education Statistics' primary database on elementary

and secondary public education in the United States. It is a comprehensive, annual, national statistical database of all public elementary and secondary schools and school districts, which contains data that are

comparable across all states.

Private Schools

Source: National Center for Education Statistics

Telephone: 202-502-7300

The National Center for Education Statistics' primary database on private school locations in the United States.

Daycare Centers: Licensed Facilities Source: Department of Social Services

Telephone: 916-657-4041

Flood Zone Data: This data was obtained from the Federal Emergency Management Agency (FEMA). It depicts 100-year and 500-year flood zones as defined by FEMA. It includes the National Flood Hazard Layer (NFHL) which incorporates Flood Insurance Rate Map (FIRM) data and Q3 data from FEMA in areas not covered by NFHL.

Source: FEMA

Telephone: 877-336-2627

Date of Government Version: 2003, 2015

NWI: National Wetlands Inventory. This data, available in select counties across the country, was obtained by EDR in 2002, 2005 and 2010 from the U.S. Fish and Wildlife Service.

State Wetlands Data: Wetland Inventory Source: Department of Fish & Game

Telephone: 916-445-0411

Current USGS 7.5 Minute Topographic Map Source: U.S. Geological Survey

# STREET AND ADDRESS INFORMATION

© 2015 TomTom North America, Inc. All rights reserved. This material is proprietary and the subject of copyright protection and other intellectual property rights owned by or licensed to Tele Atlas North America, Inc. The use of this material is subject to the terms of a license agreement. You will be held liable for any unauthorized copying or disclosure of this material.

# **GEOCHECK®-PHYSICAL SETTING SOURCE ADDENDUM**

#### **TARGET PROPERTY ADDRESS**

MCKINLEY AVENUE ELEMENTARY SCHOOL 7812 MCKINLEY AVE LOS ANGELES, CA 90001

## **TARGET PROPERTY COORDINATES**

Latitude (North): 33.96796 - 33° 58' 4.66" Longitude (West): 118.259675 - 118° 15' 34.83"

Universal Tranverse Mercator: Zone 11 UTM X (Meters): 383621.9 UTM Y (Meters): 3759124.0

Elevation: 140 ft. above sea level

## **USGS TOPOGRAPHIC MAP**

Target Property Map: 5640440 INGLEWOOD, CA

Version Date: 2012

Southeast Map: 5633765 SOUTH GATE, CA

Version Date: 2012

EDR's GeoCheck Physical Setting Source Addendum is provided to assist the environmental professional in forming an opinion about the impact of potential contaminant migration.

Assessment of the impact of contaminant migration generally has two principal investigative components:

- 1. Groundwater flow direction, and
- 2. Groundwater flow velocity.

Groundwater flow direction may be impacted by surface topography, hydrology, hydrogeology, characteristics of the soil, and nearby wells. Groundwater flow velocity is generally impacted by the nature of the geologic strata.

## **GROUNDWATER FLOW DIRECTION INFORMATION**

Groundwater flow direction for a particular site is best determined by a qualified environmental professional using site-specific well data. If such data is not reasonably ascertainable, it may be necessary to rely on other sources of information, such as surface topographic information, hydrologic information, hydrogeologic data collected on nearby properties, and regional groundwater flow information (from deep aquifers).

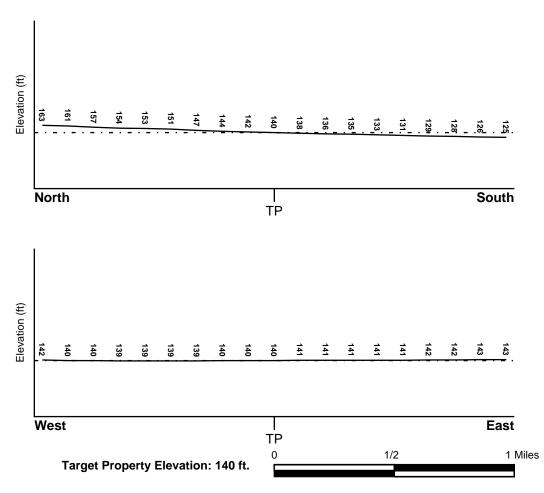
#### **TOPOGRAPHIC INFORMATION**

Surface topography may be indicative of the direction of surficial groundwater flow. This information can be used to assist the environmental professional in forming an opinion about the impact of nearby contaminated properties or, should contamination exist on the target property, what downgradient sites might be impacted.

#### TARGET PROPERTY TOPOGRAPHY

General Topographic Gradient: General South

#### **SURROUNDING TOPOGRAPHY: ELEVATION PROFILES**



Source: Topography has been determined from the USGS 7.5' Digital Elevation Model and should be evaluated on a relative (not an absolute) basis. Relative elevation information between sites of close proximity should be field verified.

#### HYDROLOGIC INFORMATION

Surface water can act as a hydrologic barrier to groundwater flow. Such hydrologic information can be used to assist the environmental professional in forming an opinion about the impact of nearby contaminated properties or, should contamination exist on the target property, what downgradient sites might be impacted.

Refer to the Physical Setting Source Map following this summary for hydrologic information (major waterways and bodies of water).

#### **FEMA FLOOD ZONE**

Flood Plain Panel at Target Property FEMA Source Type

06037C1785F FEMA FIRM Flood data

Additional Panels in search area: FEMA Source Type

06037C1805F FEMA FIRM Flood data

NATIONAL WETLAND INVENTORY

NWI Quad at Target Property Data Coverage

INGLEWOOD YES - refer to the Overview Map and Detail Map

#### HYDROGEOLOGIC INFORMATION

Hydrogeologic information obtained by installation of wells on a specific site can often be an indicator of groundwater flow direction in the immediate area. Such hydrogeologic information can be used to assist the environmental professional in forming an opinion about the impact of nearby contaminated properties or, should contamination exist on the target property, what downgradient sites might be impacted.

#### Site-Specific Hydrogeological Data\*:

Search Radius: 1.25 miles Status: Not found

#### **AQUIFLOW®**

Search Radius: 1.000 Mile.

EDR has developed the AQUIFLOW Information System to provide data on the general direction of groundwater flow at specific points. EDR has reviewed reports submitted by environmental professionals to regulatory authorities at select sites and has extracted the date of the report, groundwater flow direction as determined hydrogeologically, and the depth to water table.

	LOCATION	GENERAL DIRECTION
MAP ID	FROM TP	GROUNDWATER FLOW
3	1/2 - 1 Mile SW	Not Reported
4	1/2 - 1 Mile WNW	NW

For additional site information, refer to Physical Setting Source Map Findings.

## GROUNDWATER FLOW VELOCITY INFORMATION

Groundwater flow velocity information for a particular site is best determined by a qualified environmental professional using site specific geologic and soil strata data. If such data are not reasonably ascertainable, it may be necessary to rely on other sources of information, including geologic age identification, rock stratigraphic unit and soil characteristics data collected on nearby properties and regional soil information. In general, contaminant plumes move more quickly through sandy-gravelly types of soils than silty-clayey types of soils.

#### **GEOLOGIC INFORMATION IN GENERAL AREA OF TARGET PROPERTY**

Geologic information can be used by the environmental professional in forming an opinion about the relative speed at which contaminant migration may be occurring.

#### **ROCK STRATIGRAPHIC UNIT**

#### **GEOLOGIC AGE IDENTIFICATION**

Era: Cenozoic Category: Stratifed Sequence

System: Quaternary Series: Quaternary

Code: Q (decoded above as Era, System & Series)

Geologic Age and Rock Stratigraphic Unit Source: P.G. Schruben, R.E. Arndt and W.J. Bawiec, Geology of the Conterminous U.S. at 1:2,500,000 Scale - a digital representation of the 1974 P.B. King and H.M. Beikman Map, USGS Digital Data Series DDS - 11 (1994).

#### DOMINANT SOIL COMPOSITION IN GENERAL AREA OF TARGET PROPERTY

The U.S. Department of Agriculture's (USDA) Soil Conservation Service (SCS) leads the National Cooperative Soil Survey (NCSS) and is responsible for collecting, storing, maintaining and distributing soil survey information for privately owned lands in the United States. A soil map in a soil survey is a representation of soil patterns in a landscape. Soil maps for STATSGO are compiled by generalizing more detailed (SSURGO) soil survey maps. The following information is based on Soil Conservation Service STATSGO data.

Soil Component Name: URBAN LAND

Soil Surface Texture: variable

Hydrologic Group: Not reported

Soil Drainage Class: Not reported

Hydric Status: Soil does not meet the requirements for a hydric soil.

Corrosion Potential - Uncoated Steel: Not Reported

Depth to Bedrock Min: > 10 inches

Depth to Bedrock Max: > 10 inches

Soil Layer Information							
	Bou	ndary		Classif	ication		
Layer	Upper	Lower	Soil Texture Class	AASHTO Group	Unified Soil	Permeability Rate (in/hr)	Soil Reaction (pH)
1	0 inches	6 inches	variable	Not reported	Not reported	Max: 0.00 Min: 0.00	Max: 0.00 Min: 0.00

#### OTHER SOIL TYPES IN AREA

Based on Soil Conservation Service STATSGO data, the following additional subordinant soil types may appear within the general area of target property.

Soil Surface Textures: loam

clay silt loam loamy sand sandy loam fine sand clay loam

gravelly - sandy loam

coarse sand gravelly - sand

sand

Surficial Soil Types: loam

clay silt loam loamy sand sandy loam fine sand clay loam

gravelly - sandy loam coarse sand

gravelly - sand

sand

Shallow Soil Types: fine sandy loam

gravelly - loam

sand silty clay

Deeper Soil Types: stratified

clay loam silty clay loam gravelly - sandy loam

coarse sand

sand

weathered bedrock very fine sandy loam

## **LOCAL / REGIONAL WATER AGENCY RECORDS**

EDR Local/Regional Water Agency records provide water well information to assist the environmental professional in assessing sources that may impact ground water flow direction, and in forming an opinion about the impact of contaminant migration on nearby drinking water wells.

#### WELL SEARCH DISTANCE INFORMATION

DATABASE SEARCH DISTANCE (miles)

Federal USGS 1.000

Federal FRDS PWS Nearest PWS within 0.001 miles

State Database 1.000

#### FEDERAL USGS WELL INFORMATION

LOCATION WELL ID FROM TP

 1
 USGS40000139496
 1/2 - 1 Mile North

 2
 USGS40000139354
 1/2 - 1 Mile East

#### FEDERAL FRDS PUBLIC WATER SUPPLY SYSTEM INFORMATION

MAP ID WELL ID FROM TP

No PWS System Found

MAP ID

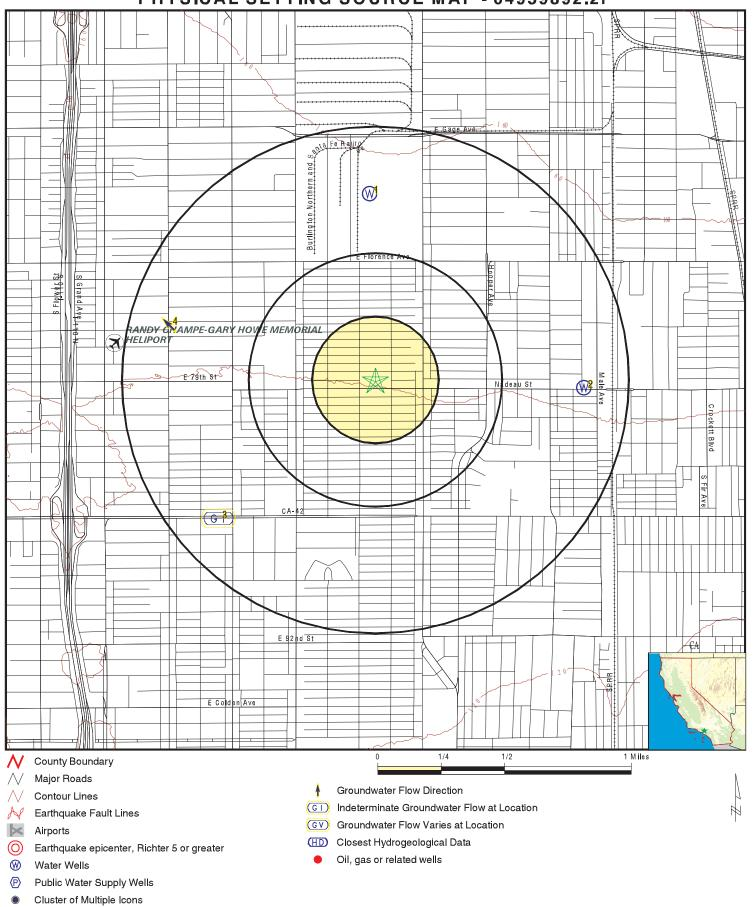
Note: PWS System location is not always the same as well location.

## STATE DATABASE WELL INFORMATION

MAP ID WELL ID FROM TP

No Wells Found

# PHYSICAL SETTING SOURCE MAP - 04959892.2r



SITE NAME: McKinley Avenue Elementary School

ADDRESS:

7812 McKinley Ave Los Angeles CA 90001 33.96796 / 118.259675 LAT/LONG:

CLIENT: Rincon

CONTACT: Meghan Hearne INQUIRY #: 04959892.2r

DATE: June 07, 2017 8:30 pm

#### **GEOCHECK®-PHYSICAL SETTING SOURCE MAP FINDINGS**

Map ID Direction Distance

Elevation Database EDR ID Number

North FED USGS USGS40000139496 1/2 - 1 Mile

Higher

Org. Identifier: USGS-CA

Formal name: USGS California Water Science Center

Monloc Identifier: USGS-335843118153301 Monloc name: 002S013W20R004S

Monloc type: Well

Monloc desc: Not Reported

18070105 Drainagearea value: Not Reported Huc code: Contrib drainagearea: Not Reported Drainagearea Units: Not Reported 33.9786258 Contrib drainagearea units: Not Reported Latitude: Longitude: -118.2600735 Sourcemap scale: 24000 Horiz Acc measure: Horiz Acc measure units: seconds

Horiz Collection method: Interpolated from map

Horiz coord refsys: NAD83 Vert measure val: Not Reported Vert measure units: Not Reported Vertacc measure val: Not Reported

Vert accmeasure units: Not Reported Vertcollection method: Not Reported

Vert coord refsys: Not Reported Countrycode: US

Aquifername: California Coastal Basin aquifers

Formation type: Not Reported Aquifer type: Not Reported

Construction date: Not Reported Welldepth: 584 Welldepth units: ft Wellholedepth: 700

Wellholedepth units: ft

Ground-water levels, Number of Measurements: 0

1/2 - 1 Mile Higher

Org. Identifier: USGS-CA

Formal name: USGS California Water Science Center

Monloc Identifier: USGS-335803118144001 Monloc name: 002S013W28G002S

Monloc type: Well

Monloc desc: Not Reported

Huc code: 18070105 Drainagearea value: Not Reported Drainagearea Units: Not Reported Contrib drainagearea: Not Reported Contrib drainagearea units: Not Reported 33.9675149 Latitude: -118.2453507 24000 Longitude: Sourcemap scale: Horiz Acc measure: Horiz Acc measure units: seconds

Horiz Collection method: Interpolated from map

Horiz coord refsys: NAD83 Vert measure val: Not Reported Vert measure units: Not Reported Vertacc measure val: Not Reported

Vert accmeasure units: Not Reported Vertcollection method: Not Reported

Vert coord refsys: Not Reported Countrycode: US

Aquifername: California Coastal Basin aquifers

Formation type: Not Reported

## **GEOCHECK®-PHYSICAL SETTING SOURCE MAP FINDINGS**

Aquifer type: Not Reported

Construction date: Not Reported Welldepth: 1567 Welldepth units: Wellholedepth: ft 1585

Wellholedepth units: ft

Ground-water levels, Number of Measurements: 0

3 SW 1/2 - 1 Mile Site ID: 900570061 Groundwater Flow: Not Reported

Shallow Water Depth: 8.37 Lower Deep Water Depth: 12

Not Reported Average Water Depth: Date: 08/07/1996

Site ID: 083002363T Groundwater Flow:  $\mathsf{N}\mathsf{W}$ 

WNW 1/2 - 1 Mile Higher Shallow Water Depth: 6.23 Deep Water Depth: 7.75

Average Water Depth: Not Reported 03/31/1998 Date:

55180

68253

**AQUIFLOW** 

**AQUIFLOW** 

# GEOCHECK®- PHYSICAL SETTING SOURCE MAP FINDINGS RADON

## AREA RADON INFORMATION

State Database: CA Radon

Radon Test Results

Zipcode	Num Tests	ests > 4 pCi/L	
	<del></del>		
90001	45	1	

Federal EPA Radon Zone for LOS ANGELES County: 2

Note: Zone 1 indoor average level > 4 pCi/L.

: Zone 2 indoor average level >= 2 pCi/L and <= 4 pCi/L.

: Zone 3 indoor average level < 2 pCi/L.

Federal Area Radon Information for LOS ANGELES COUNTY, CA

Number of sites tested: 63

Area	Average Activity	% <4 pCi/L	% 4-20 pCi/L	% >20 pCi/L
Living Area - 1st Floor Living Area - 2nd Floor	0.711 pCi/L Not Reported	98% Not Reported	2% Not Reported	0% Not Reported
Basement	0.933 pCi/L	100%	0%	0%

## PHYSICAL SETTING SOURCE RECORDS SEARCHED

#### **TOPOGRAPHIC INFORMATION**

USGS 7.5' Digital Elevation Model (DEM)

Source: United States Geologic Survey

EDR acquired the USGS 7.5' Digital Elevation Model in 2002 and updated it in 2006. The 7.5 minute DEM corresponds to the USGS 1:24,000- and 1:25,000-scale topographic quadrangle maps. The DEM provides elevation data with consistent elevation units and projection.

Current USGS 7.5 Minute Topographic Map Source: U.S. Geological Survey

#### HYDROLOGIC INFORMATION

Flood Zone Data: This data was obtained from the Federal Emergency Management Agency (FEMA). It depicts 100-year and 500-year flood zones as defined by FEMA. It includes the National Flood Hazard Layer (NFHL) which incorporates Flood Insurance Rate Map (FIRM) data and Q3 data from FEMA in areas not covered by NFHL.

Source: FEMA

Telephone: 877-336-2627

Date of Government Version: 2003, 2015

NWI: National Wetlands Inventory. This data, available in select counties across the country, was obtained by EDR in 2002, 2005 and 2010 from the U.S. Fish and Wildlife Service.

State Wetlands Data: Wetland Inventory Source: Department of Fish & Game

Telephone: 916-445-0411

#### HYDROGEOLOGIC INFORMATION

AQUIFLOW<sup>R</sup> Information System

Source: EDR proprietary database of groundwater flow information

EDR has developed the AQUIFLOW Information System (AIS) to provide data on the general direction of groundwater flow at specific points. EDR has reviewed reports submitted to regulatory authorities at select sites and has extracted the date of the report, hydrogeologically determined groundwater flow direction and depth to water table information.

#### **GEOLOGIC INFORMATION**

Geologic Age and Rock Stratigraphic Unit

Source: P.G. Schruben, R.E. Arndt and W.J. Bawiec, Geology of the Conterminous U.S. at 1:2,500,000 Scale - A digital representation of the 1974 P.B. King and H.M. Beikman Map, USGS Digital Data Series DDS - 11 (1994).

STATSGO: State Soil Geographic Database

Source: Department of Agriculture, Natural Resources Conservation Service (NRCS)

The U.S. Department of Agriculture's (USDA) Natural Resources Conservation Service (NRCS) leads the national Conservation Soil Survey (NCSS) and is responsible for collecting, storing, maintaining and distributing soil survey information for privately owned lands in the United States. A soil map in a soil survey is a representation of soil patterns in a landscape. Soil maps for STATSGO are compiled by generalizing more detailed (SSURGO) soil survey maps.

SSURGO: Soil Survey Geographic Database

Source: Department of Agriculture, Natural Resources Conservation Service (NRCS)

Telephone: 800-672-5559

SSURGO is the most detailed level of mapping done by the Natural Resources Conservation Service, mapping scales generally range from 1:12,000 to 1:63,360. Field mapping methods using national standards are used to construct the soil maps in the Soil Survey Geographic (SSURGO) database. SSURGO digitizing duplicates the original soil survey maps. This level of mapping is designed for use by landowners, townships and county natural resource planning and management.

## PHYSICAL SETTING SOURCE RECORDS SEARCHED

#### **LOCAL / REGIONAL WATER AGENCY RECORDS**

#### FEDERAL WATER WELLS

PWS: Public Water Systems

Source: EPA/Office of Drinking Water

Telephone: 202-564-3750

Public Water System data from the Federal Reporting Data System. A PWS is any water system which provides water to at least 25 people for at least 60 days annually. PWSs provide water from wells, rivers and other sources.

PWS ENF: Public Water Systems Violation and Enforcement Data

Source: EPA/Office of Drinking Water

Telephone: 202-564-3750

Violation and Enforcement data for Public Water Systems from the Safe Drinking Water Information System (SDWIS) after August 1995. Prior to August 1995, the data came from the Federal Reporting Data System (FRDS).

USGS Water Wells: USGS National Water Inventory System (NWIS)

This database contains descriptive information on sites where the USGS collects or has collected data on surface water and/or groundwater. The groundwater data includes information on wells, springs, and other sources of groundwater.

#### STATE RECORDS

Water Well Database

Source: Department of Water Resources

Telephone: 916-651-9648

California Drinking Water Quality Database Source: Department of Public Health

Telephone: 916-324-2319

The database includes all drinking water compliance and special studies monitoring for the state of California since 1984. It consists of over 3,200,000 individual analyses along with well and water system information.

## OTHER STATE DATABASE INFORMATION

California Oil and Gas Well Locations Source: Department of Conservation

Telephone: 916-323-1779

Oil and Gas well locations in the state.

#### RADON

State Database: CA Radon

Source: Department of Health Services

Telephone: 916-324-2208 Radon Database for California

Area Radon Information

Source: USGS

Telephone: 703-356-4020

The National Radon Database has been developed by the U.S. Environmental Protection Agency

(USEPA) and is a compilation of the EPA/State Residential Radon Survey and the National Residential Radon Survey. The study covers the years 1986 - 1992. Where necessary data has been supplemented by information collected at

private sources such as universities and research institutions.

EPA Radon Zones Source: EPA

Telephone: 703-356-4020

Sections 307 & 309 of IRAA directed EPA to list and identify areas of U.S. with the potential for elevated indoor

radon levels.

## PHYSICAL SETTING SOURCE RECORDS SEARCHED

#### OTHER

Airport Landing Facilities: Private and public use landing facilities

Source: Federal Aviation Administration, 800-457-6656


Epicenters: World earthquake epicenters, Richter 5 or greater

Source: Department of Commerce, National Oceanic and Atmospheric Administration

California Earthquake Fault Lines: The fault lines displayed on EDR's Topographic map are digitized quaternary fault lines, prepared in 1975 by the United State Geological Survey. Additional information (also from 1975) regarding activity at specific fault lines comes from California's Preliminary Fault Activity Map prepared by the California Division of Mines and Geology.

#### STREET AND ADDRESS INFORMATION

© 2015 TomTom North America, Inc. All rights reserved. This material is proprietary and the subject of copyright protection and other intellectual property rights owned by or licensed to Tele Atlas North America, Inc. The use of this material is subject to the terms of a license agreement. You will be held liable for any unauthorized copying or disclosure of this material.



McKinley Avenue Elementary School 7812 McKinley Ave Los Angeles, CA 90001

Inquiry Number: 4959892.9

June 08, 2017

# The EDR Aerial Photo Decade Package



6 Armstrong Road, 4th floor Shelton, CT 06484 Toll Free: 800.352.0050 www.edrnet.com

# **EDR Aerial Photo Decade Package**

06/08/17

Site Name: Client Name:

McKinley Avenue Elementary §

7812 McKinley Ave Los Angeles, CA 90001 EDR Inquiry # 4959892.9 Rincon

180 North Ashwood Avenue Ventura, CA 93003-0000 Contact: Meghan Hearne



Environmental Data Resources, Inc. (EDR) Aerial Photo Decade Package is a screening tool designed to assist environmental professionals in evaluating potential liability on a target property resulting from past activities. EDR's professional researchers provide digitally reproduced historical aerial photographs, and when available, provide one photo per decade.

## Search Results:

<u>Year</u>	<u>Scale</u>	<b>Details</b>	Source
2012	1"=500'	Flight Year: 2012	USDA/NAIP
2010	1"=500'	Flight Year: 2010	USDA/NAIP
2009	1"=500'	Flight Year: 2009	USDA/NAIP
2005	1"=500'	Flight Year: 2005	USDA/NAIP
2002	1"=500'	Flight Date: June 10, 2002	USDA
1994	1"=500'	Acquisition Date: May 31, 1994	USGS/DOQQ
1989	1"=500'	Flight Date: August 22, 1989	USDA
1981	1"=500'	Flight Date: February 21, 1981	EDR Proprietary Brewster Pacific
1977	1"=500'	Flight Date: May 29, 1977	EDR Proprietary Brewster Pacific
1972	1"=500'	Flight Date: November 24, 1972	EDR Proprietary Brewster Pacific
1963	1"=500'	Flight Date: February 28, 1963	USGS
1952	1"=500'	Flight Date: April 12, 1952	USDA
1938	1"=500'	Flight Date: May 22, 1938	USDA
1928	1"=500'	Flight Date: January 01, 1928	USGS
1923	1"=500'	Flight Date: January 01, 1923	FAIR

When delivered electronically by EDR, the aerial photo images included with this report are for ONE TIME USE ONLY. Further reproduction of these aerial photo images is prohibited without permission from EDR. For more information contact your EDR Account Executive.

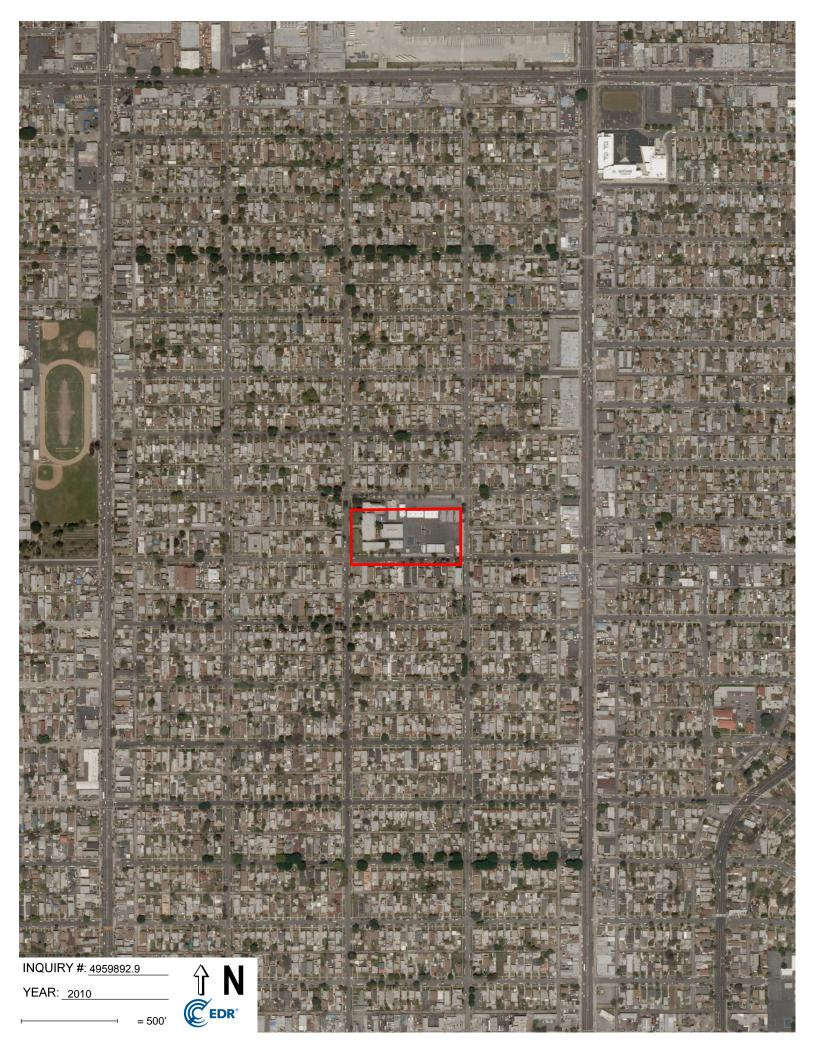
#### **Disclaimer - Copyright and Trademark Notice**

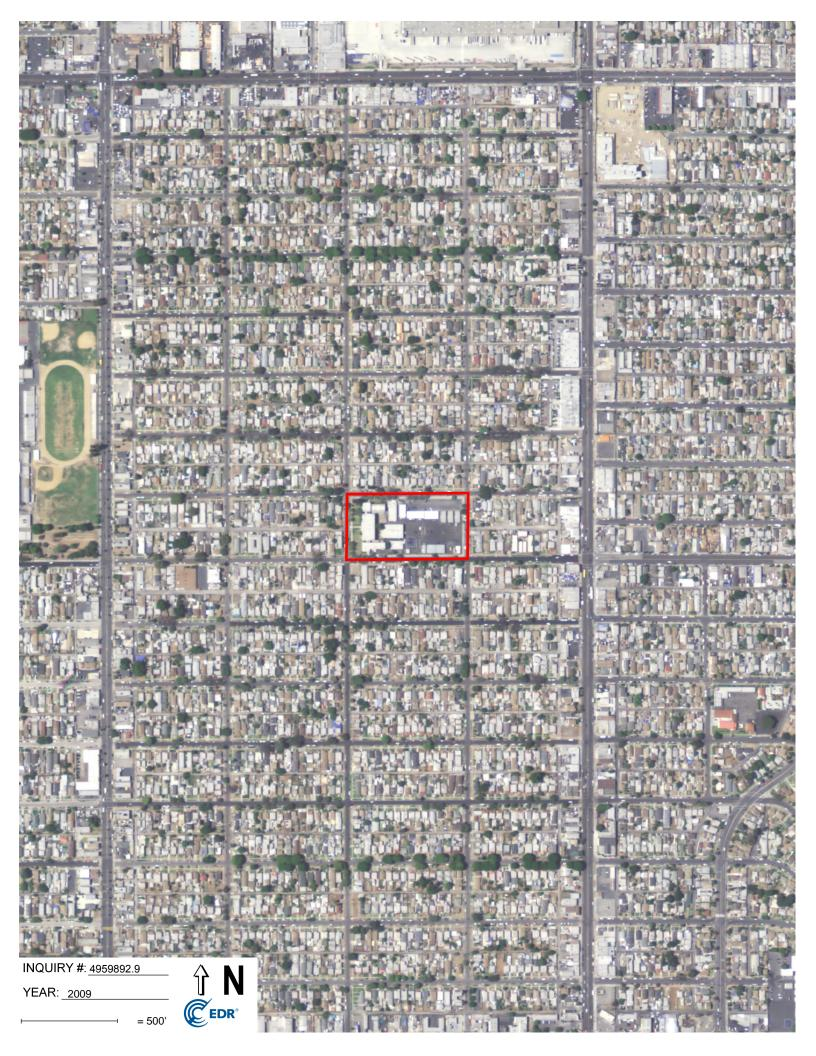
This Report contains certain information obtained from a variety of public and other sources reasonably available to Environmental Data Resources, Inc. It cannot be concluded from this Report that coverage information for the target and surrounding properties does not exist from other sources. NO WARRANTY EXPRESSED OR IMPLIED, IS MADE WHATSOEVER IN CONNECTION WITH THIS REPORT. ENVIRONMENTAL DATA RESOURCES, INC. SPECIFICALLY DISCLAIMS THE MAKING OF ANY SUCH WARRANTIES, INCLUDING WITHOUT LIMITATION, MERCHANTABILITY OR FITNESS FOR A PARTICULAR USE OR PURPOSE. ALL RISK IS ASSUMED BY THE USER. IN NO EVENT SHALL ENVIRONMENTAL DATA RESOURCES, INC. BE LIABLE TO ANYONE, WHETHER ARISING OUT OF ERRORS OR OMISSIONS, NEGLIGENCE, ACCIDENT OR ANY OTHER CAUSE, FOR ANY LOSS OF DAMAGE, INCLUDING, WITHOUT LIMITATION, SPECIAL, INCIDENTAL, CONSEQUENTIAL, OR EXEMPLARY DAMAGES. ANY LIABILITY ON THE PART OF ENVIRONMENTAL DATA RESOURCES, INC. IS STRICTLY LIMITED TO A REFUND OF THE AMOUNT PAID FOR THIS REPORT. Purchaser accepts this Report "AS IS". Any analyses, estimates, ratings, environmental risk levels or risk codes provided in this Report are provided for illustrative purposes only, and are not intended to provide, nor should they be interpreted as providing any facts regarding, or prediction or forecast of, any environmental risk for any property. Only a Phase I Environmental Site Assessment performed by an environmental professional can provide information regarding the environmental risk for any property. Additionally, the information provided in this Report is not to be construed as legal advice.

Copyright 2017 by Environmental Data Resources, Inc. All rights reserved. Reproduction in any media or format, in whole or in part, of any report or map of Environmental Data Resources, Inc., or its affiliates, is prohibited without prior written permission.

EDR and its logos (including Sanborn and Sanborn Map) are trademarks of Environmental Data Resources, Inc. or its affiliates. All other trademarks used herein are the property of their respective owners.































McKinley Avenue Elementary School 7812 McKinley Ave Los Angeles, CA 90001

Inquiry Number: 4959892.4

June 07, 2017

# **EDR Historical Topo Map Report**

with QuadMatch™



# **EDR Historical Topo Map Report**

06/07/17

Site Name: Client Name:

McKinley Avenue Elementary §

7812 McKinley Ave Los Angeles, CA 90001 EDR Inquiry # 4959892.4 Rincon

180 North Ashwood Avenue Ventura, CA 93003-0000 Contact: Meghan Hearne



EDR Topographic Map Library has been searched by EDR and maps covering the target property location as provided by Rincon were identified for the years listed below. EDR's Historical Topo Map Report is designed to assist professionals in evaluating potential liability on a target property resulting from past activities. EDRs Historical Topo Map Report includes a search of a collection of public and private color historical topographic maps, dating back to the late 1800s.

P.O.#	17-04432	Latitude:	33.96796 33° 58' 5" North
Project:	McKinley Avenue Elementary	Longitude:	-118.259675 -118° 15' 35" West

Coordinates:

 UTM Zone:
 Zone 11 North

 UTM X Meters:
 383624.54

 UTM Y Meters:
 3759318.30

**Elevation:** 140.00' above sea level

### Maps Provided:

Search Results:

2012 1924 1981 1923 1972 1896 1964 1952 1950 1947, 1948 1937

## Disclaimer - Copyright and Trademark Notice

This Report contains certain information obtained from a variety of public and other sources reasonably available to Environmental Data Resources, Inc. It cannot be concluded from this Report that coverage information for the target and surrounding properties does not exist from other sources. NO WARRANTY EXPRESSED OR IMPLIED, IS MADE WHATSOEVER IN CONNECTION WITH THIS REPORT. ENVIRONMENTAL DATA RESOURCES, INC. SPECIFICALLY DISCLAIMS THE MAKING OF ANY SUCH WARRANTIES, INCLUDING WITHOUT LIMITATION, MERCHANTABILITY OR FITNESS FOR A PARTICULAR USE OR PURPOSE. ALL RISK IS ASSUMED BY THE USER. IN NO EVENT SHALL ENVIRONMENTAL DATA RESOURCES, INC. BE LIABLE TO ANYONE, WHETHER ARISING OUT OF ERRORS OR OMISSIONS, NEGLIGENCE, ACCIDENT OR ANY OTHER CAUSE, FOR ANY LOSS OF DAMAGE, INCLUDING, WITHOUT LIMITATION, SPECIAL, INCIDENTAL, CONSEQUENTIAL, OR EXEMPLARY DAMAGES. ANY LIABILITY ON THE PART OF ENVIRONMENTAL DATA RESOURCES, INC. IS STRICTLY LIMITED TO A REFUND OF THE AMOUNT PAID FOR THIS REPORT. Purchaser accepts this Report "AS IS". Any analyses, estimates, ratings, environmental risk levels or risk codes provided in this Report are provided for illustrative purposes only, and are not intended to provide, nor should they be interpreted as providing any facts regarding, or prediction or forecast of, any environmental risk for any property. Only a Phase I Environmental Site Assessment performed by an environmental professional can provide information regarding the environmental risk for any property. Additionally, the information provided in this Report is not to be construed as legal advice.

Copyright 2017 by Environmental Data Resources, Inc. All rights reserved. Reproduction in any media or format, in whole or in part, of any report or map of Environmental Data Resources, Inc., or its affiliates, is prohibited without prior written permission.

EDR and its logos (including Sanborn and Sanborn Map) are trademarks of Environmental Data Resources, Inc. or its affiliates. All other trademarks used herein are the property of their respective owners.

## Topo Sheet Key

This EDR Topo Map Report is based upon the following USGS topographic map sheets.

## 2012 Source Sheets



South Gate 2012 7.5-minute, 24000



Inglewood 2012 7.5-minute, 24000

## 1981 Source Sheets



South Gate 1981 7.5-minute, 24000 Aerial Photo Revised 1978



Inglewood 1981 7.5-minute, 24000 Aerial Photo Revised 1978

## 1972 Source Sheets



South Gate 1972 7.5-minute, 24000 Aerial Photo Revised 1972



Inglewood 1972 7.5-minute, 24000 Aerial Photo Revised 1972

## 1964 Source Sheets



South Gate 1964 7.5-minute, 24000 Aerial Photo Revised 1963



Inglewood 1964 7.5-minute, 24000 Aerial Photo Revised 1963

# Topo Sheet Key

This EDR Topo Map Report is based upon the following USGS topographic map sheets.

## 1952 Source Sheets



SOUTH GATE 1952 7.5-minute, 24000



Inglewood 1952 7.5-minute, 24000 Aerial Photo Revised 1947

## 1950 Source Sheets



Inglewood 1950 7.5-minute, 24000 Aerial Photo Revised 1947

# 1947, 1948 Source Sheets



DOWNEY 1947 15-minute, 50000



REDONDO 1948 15-minute, 50000

## 1937 Source Sheets



Watts 1937 7.5-minute, 24000

# Topo Sheet Key

This EDR Topo Map Report is based upon the following USGS topographic map sheets.

## 1924 Source Sheets



Watts 1924 7.5-minute, 24000

## 1923 Source Sheets

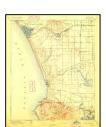


Watts 1923 7.5-minute, 24000

## 1896 Source Sheets

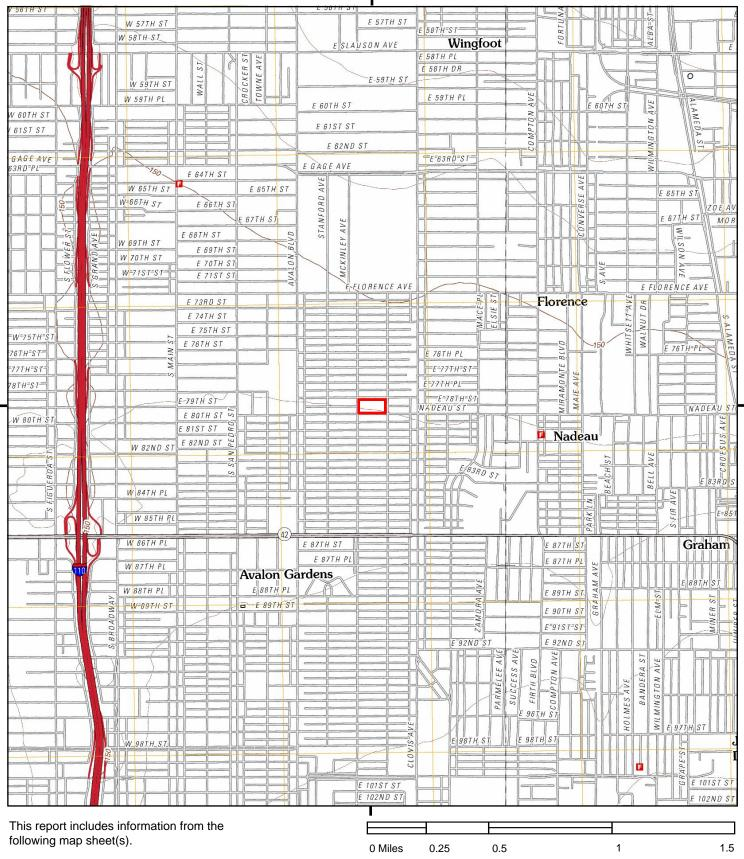


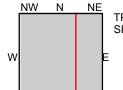
Downey 1896 15-minute, 62500



Redondo 1896 15-minute, 62500







S

SE

SW

TP, Inglewood, 2012, 7.5-minute SE, South Gate, 2012, 7.5-minute

SITE NAME: McKinley Avenue Elementary School

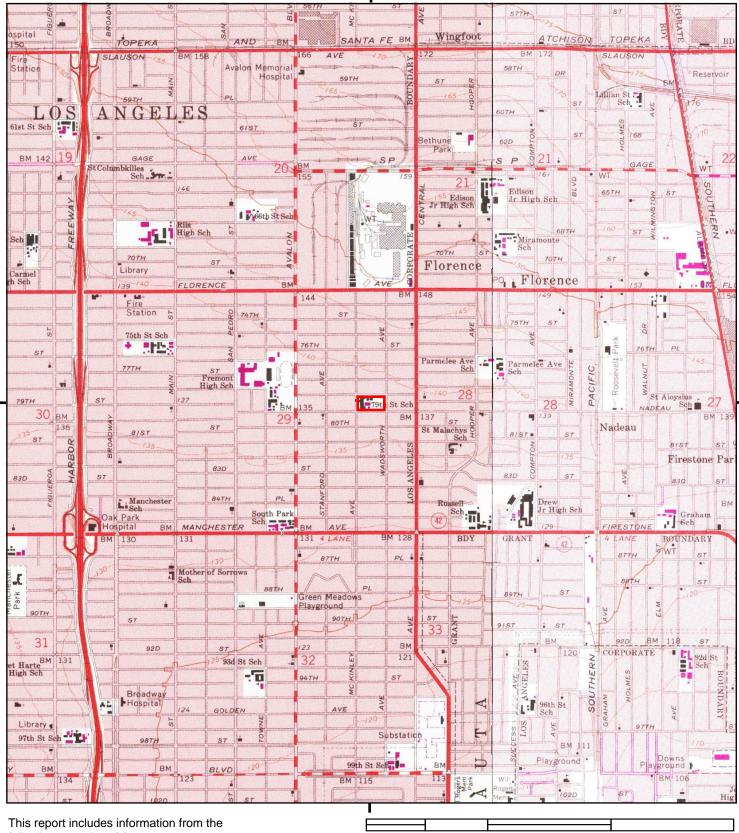
ADDRESS: 7812 McKinley Ave

Los Angeles, CA 90001

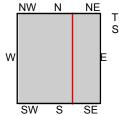




# **Historical Topo Map**



following map sheet(s).



TP, Inglewood, 1981, 7.5-minute SE, South Gate, 1981, 7.5-minute

SITE NAME: McKinley Avenue Elementary School

ADDRESS: 7812 McKinley Ave

0.5

Los Angeles, CA 90001

Rincon CLIENT:

0.25

0 Miles

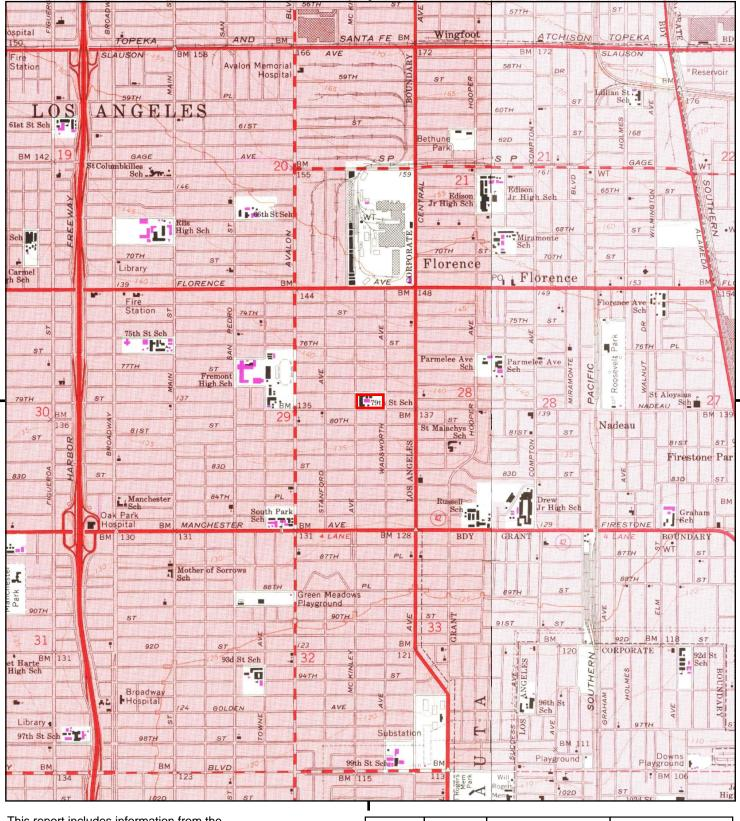


1

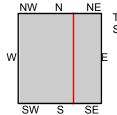
1.5



# **Historical Topo Map**



This report includes information from the following map sheet(s).



TP, Inglewood, 1972, 7.5-minute SE, South Gate, 1972, 7.5-minute

SITE NAME: McKinley Avenue Elementary School

ADDRESS: 7812 McKinley Ave

0.5

Los Angeles, CA 90001

CLIENT: Rincon

0.25

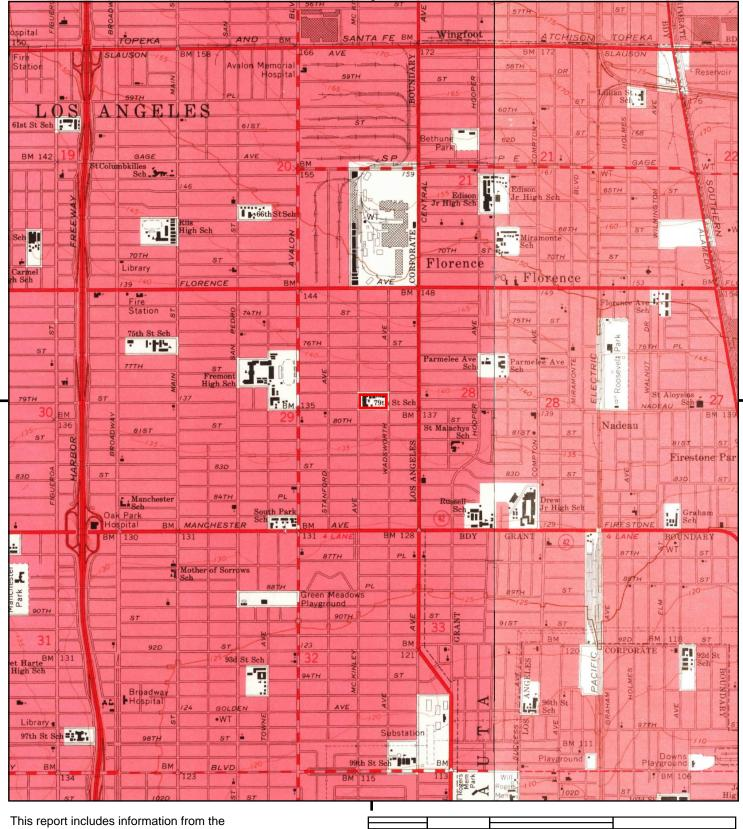
0 Miles



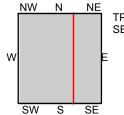
1

1.5





following map sheet(s).



TP, Inglewood, 1964, 7.5-minute

SE, South Gate, 1964, 7.5-minute

SITE NAME: McKinley Avenue Elementary School

ADDRESS: 7812 McKinley Ave

0.5

Los Angeles, CA 90001

CLIENT: Rincon

0.25

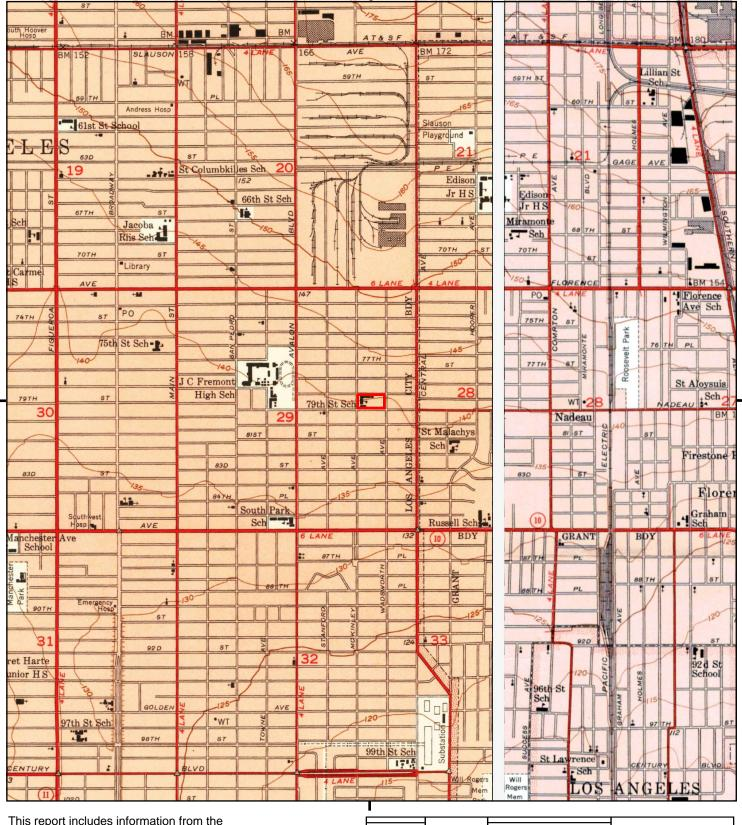
0 Miles



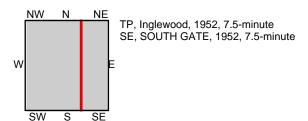
1

1.5





This report includes information from the following map sheet(s).



0 Miles 0.25 0.5 1 1.5

SITE NAME: McKinley Avenue Elementary School

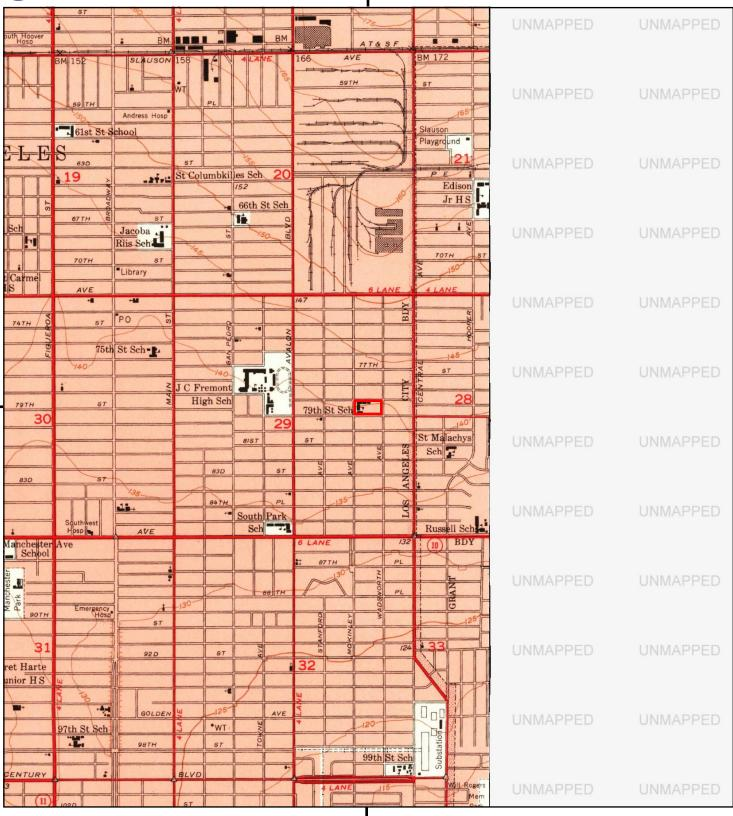
ADDRESS: 7812 McKinley Ave

Los Angeles, CA 90001

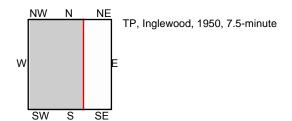




# **Historical Topo Map**



This report includes information from the following map sheet(s).



0 Miles 0.25 0.5 1 1.5

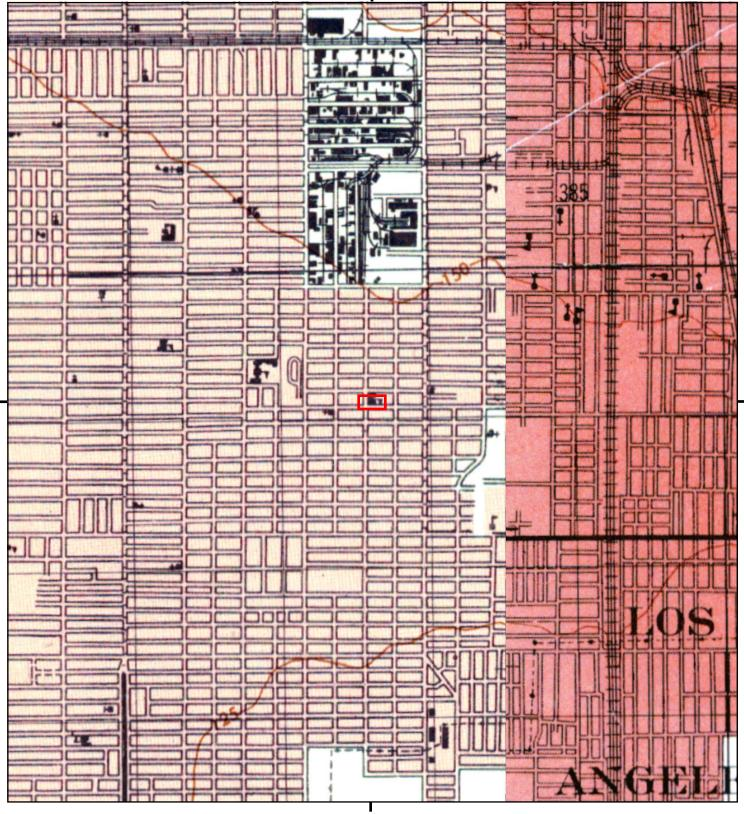
SITE NAME: McKinley Avenue Elementary School

ADDRESS: 7812 McKinley Ave

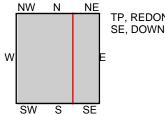
Los Angeles, CA 90001







This report includes information from the following map sheet(s).



TP, REDONDO, 1948, 15-minute SE, DOWNEY, 1947, 15-minute

0 Miles 0.25 0.5 1 1.5

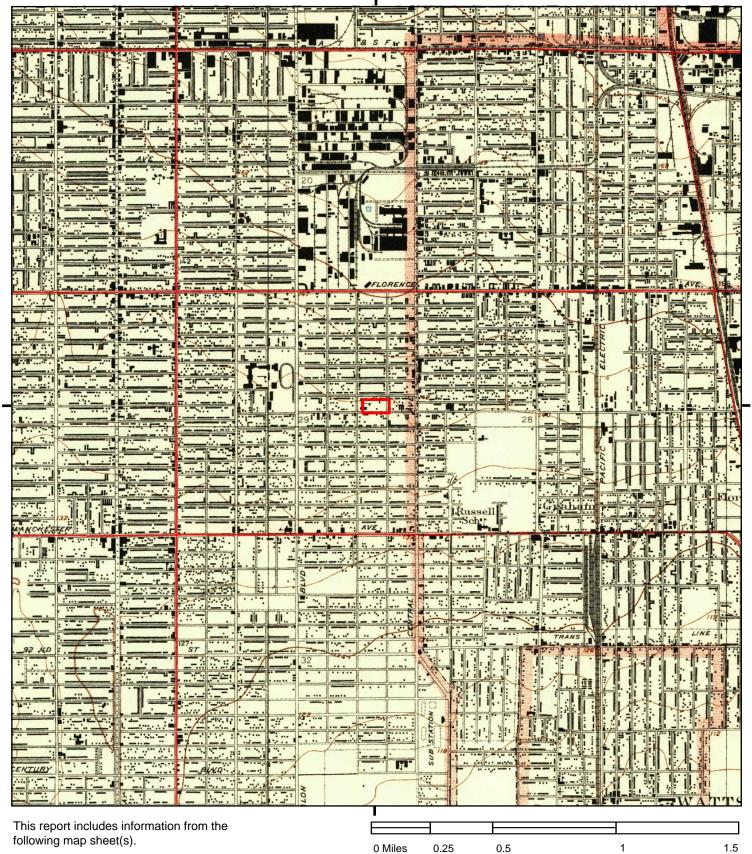
SITE NAME: McKinley Avenue Elementary School

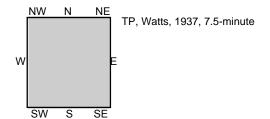
ADDRESS: 7812 McKinley Ave

Los Angeles, CA 90001









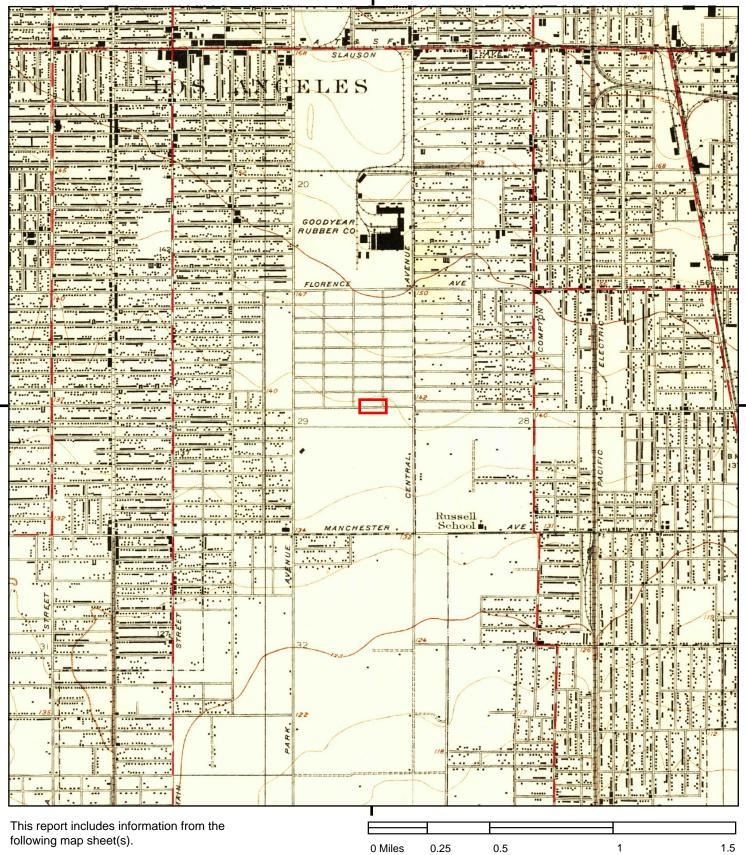
SITE NAME: McKinley Avenue Elementary School

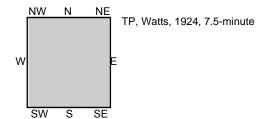
ADDRESS: 7812 McKinley Ave

Los Angeles, CA 90001







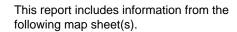


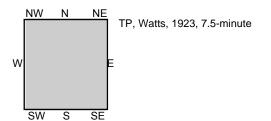
SITE NAME: McKinley Avenue Elementary School

ADDRESS: 7812 McKinley Ave

Los Angeles, CA 90001





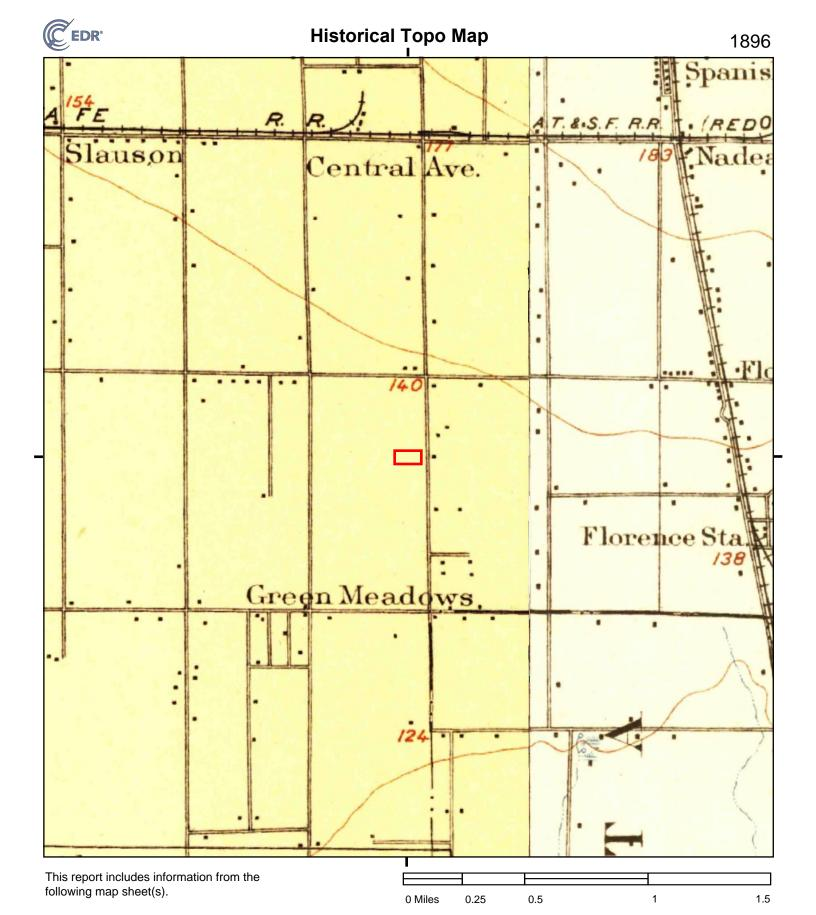


0 Miles 0.25 0.5 1 1.5

SITE NAME: McKinley Avenue Elementary School

ADDRESS: 7812 McKinley Ave

Los Angeles, CA 90001



NW N NE TP, Redondo, 1896, 15-minute SE, Downey, 1896, 15-minute

SITE NAME: McKinley Avenue Elementary School

ADDRESS: 7812 McKinley Ave

Los Angeles, CA 90001

McKinley Avenue Elementary School 7812 McKinley Ave Los Angeles, CA 90001

Inquiry Number: 4959892.3

June 07, 2017

# **Certified Sanborn® Map Report**



6 Armstrong Road, 4th floor Shelton, CT 06484 Toll Free: 800.352.0050 www.edrnet.com

# **Certified Sanborn® Map Report**

06/07/17

Site Name: Client Name:

McKinley Avenue Elementary § Rincon

7812 McKinley Ave 180 North Ashwood Avenue Los Angeles, CA 90001 Ventura, CA 93003-0000 EDR Inquiry # 4959892.3 Contact: Meghan Hearne



The Sanborn Library has been searched by EDR and maps covering the target property location as provided by Rincon were identified for the years listed below. The Sanborn Library is the largest, most complete collection of fire insurance maps. The collection includes maps from Sanborn, Bromley, Perris & Browne, Hopkins, Barlow, and others. Only Environmental Data Resources Inc. (EDR) is authorized to grant rights for commercial reproduction of maps by the Sanborn Library LLC, the copyright holder for the collection. Results can be authenticated by visiting www.edrnet.com/sanborn.

The Sanborn Library is continually enhanced with newly identified map archives. This report accesses all maps in the collection as of the day this report was generated.

#### Certified Sanborn Results:

Certification # 20D8-43A2-9CEE

**PO #** 17-04432

Project McKinley Avenue Elementary

Maps Provided:

1969

1950

1923



Sanborn® Library search results

Certification #: 20D8-43A2-9CEE

The Sanborn Library includes more than 1.2 million fire insurance maps from Sanborn, Bromley, Perris & Browne, Hopkins, Barlow and others which track historical property usage in approximately 12,000 American cities and towns. Collections searched:

Library of Congress

University Publications of America

▼ EDR Private Collection

The Sanborn Library LLC Since 1866™

#### **Limited Permission To Make Copies**

Rincon (the client) is permitted to make up to FIVE photocopies of this Sanborn Map transmittal and each fire insurance map accompanying this report solely for the limited use of its customer. No one other than the client is authorized to make copies. Upon request made directly to an EDR Account Executive, the client may be permitted to make a limited number of additional photocopies. This permission is conditioned upon compliance by the client, its customer and their agents with EDR's copyright policy; a copy of which is available upon request.

#### **Disclaimer - Copyright and Trademark Notice**

This Report contains certain information obtained from a variety of public and other sources reasonably available to Environmental Data Resources, Inc. It cannot be concluded from this Report that coverage information for the target and surrounding properties does not exist from other sources. NO WARRANTY EXPRESSED OR IMPLIED, IS MADE WHATSOEVER IN CONNECTION WITH THIS REPORT. ENVIRONMENTAL DATA RESOURCES, INC. SPECIFICALLY DISCLAIMS THE MAKING OF ANY SUCH WARRANTIES, INCLUDING WITHOUT LIMITATION, MERCHANTABILITY OR FITNESS FOR A PARTICULAR USE OR PURPOSE. ALL RISK IS ASSUMED BY THE USER. IN NO EVENT SHALL ENVIRONMENTAL DATA RESOURCES, INC. BE LIABLE TO ANYONE, WHETHER ARISING OUT OF ERRORS OR OMISSIONS, NEGLIGENCE, ACCIDENT OR ANY OTHER CAUSE, FOR ANY LOSS OF DAMAGE, INCLUDING, WITHOUT LIMITATION, SPECIAL, INCIDENTAL, CONSEQUENTIAL, OR EXEMPLARY DAMAGES. ANY LIABILITY ON THE PART OF ENVIRONMENTAL DATA RESOURCES, INC. IS STRICTLY LIMITED TO A REFUND OF THE AMOUNT PAID FOR THIS REPORT. Purchaser accepts this Report "AS IS". Any analyses, estimates, ratings, environmental risk levels or risk codes provided in this Report are provided for illustrative purposes only, and are not intended to provide, nor should they be interpreted as providing any facts regarding, or prediction or forecast of, any environmental risk for any property. Only a Phase I Environmental Site Assessment performed by an environmental professional can provide information regarding the environmental risk for any property.

Copyright 2017 by Environmental Data Resources, Inc. All rights reserved. Reproduction in any media or format, in whole or in part, of any report or map of Environmental Data Resources, Inc., or its affiliates, is prohibited without prior written permission.

EDR and its logos (including Sanborn and Sanborn Map) are trademarks of Environmental Data Resources, Inc. or its affiliates. All other trademarks used herein are the property of their respective owners.

#### Sanborn Sheet Key

This Certified Sanborn Map Report is based upon the following Sanborn Fire Insurance map sheets.




#### 1969 Source Sheets



Volume 17, Sheet 1753 1969



Volume 17, Sheet 1738 1969



Volume 17, Sheet 1739 1969


#### 1950 Source Sheets



Volume 17, Sheet 1738 1950



Volume 17, Sheet 1739 1950




Volume 17, Sheet 1753 1950

## 1923 Source Sheets



Volume 17, Sheet 1738 1923



Volume 17, Sheet 1739 1923



Volume 17, Sheet 1753 1923

4959892 - 3

page 4





1753 1739



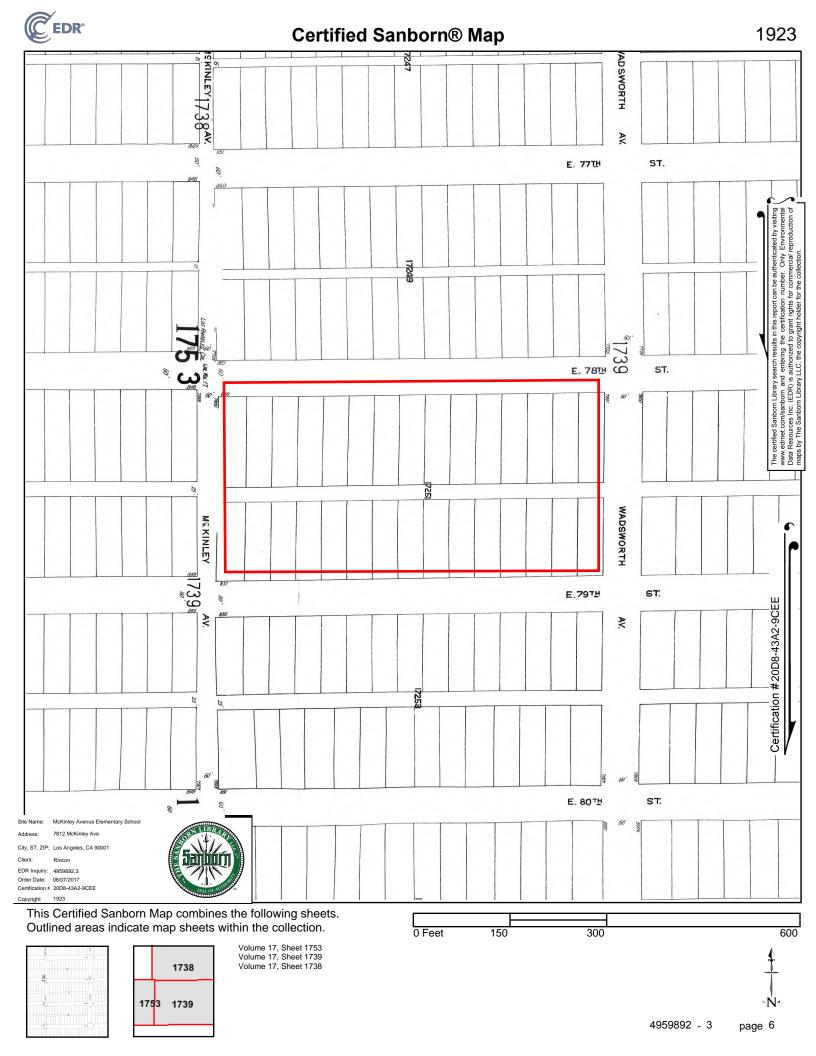
4959892 - 3

page 5









# **McKinley Avenue Elementary School**

7812 McKinley Ave Los Angeles, CA 90001

Inquiry Number: 4959892.5

June 08, 2017

# **The EDR-City Directory Abstract**



#### **TABLE OF CONTENTS**

#### **SECTION**

**Executive Summary** 

**Findings** 

**City Directory Images** 

**Thank you for your business.**Please contact EDR at 1-800-352-0050 with any questions or comments.

#### **Disclaimer - Copyright and Trademark Notice**

This Report contains certain information obtained from a variety of public and other sources reasonably available to Environmental Data Resources, Inc. It cannot be concluded from this Report that coverage information for the target and surrounding properties does not exist from other sources. NO WARRANTY EXPRESSED OR IMPLIED, IS MADE WHATSOEVER IN CONNECTION WITH THIS REPORT. ENVIRONMENTAL DATA RESOURCES, INC. SPECIFICALLY DISCLAIMS THE MAKING OF ANY SUCH WARRANTIES, INCLUDING WITHOUT LIMITATION, MERCHANTABILITY OR FITNESS FOR A PARTICULAR USE OR PURPOSE. ALL RISK IS ASSUMED BY THE USER. IN NO EVENT SHALL ENVIRONMENTAL DATA RESOURCES, INC. BE LIABLE TO ANYONE, WHETHER ARISING OUT OF ERRORS OR OMISSIONS, NEGLIGENCE, ACCIDENT OR ANY OTHER CAUSE, FOR ANY LOSS OR DAMAGE, INCLUDING. WITHOUT LIMITATION, SPECIAL, INCIDENTAL, CONSEQUENTIAL, OR EXEMPLARY DAMAGES. ANY LIABILITY ON THE PART OF ENVIRONMENTAL DATA RESOURCES, INC. IS STRICTLY LIMITED TO A REFUND OF THE AMOUNT PAID FOR THIS REPORT. Purchaser accepts this Report "AS IS". Any analyses, estimates, ratings, environmental risk levels or risk codes provided in this Report are provided for illustrative purposes only, and are not intended to provide, nor should they be interpreted as providing any facts regarding, or prediction orforecast of, any environmental risk for any property. Only a Phase I Environmental Site Assessment performed by an environmental professional can provide information regarding the environmental risk for any property. Additionally, the information provided in this Report is not to be construed as legal advice.

Copyright 2017 by Environmental Data Resources, Inc. All rights reserved. Reproduction in any media or format, in whole or in part, of any report or map of Environmental Data Resources, Inc. or its affiliates is prohibited without prior written permission.

EDR and its logos (including Sanborn and Sanborn Map) are trademarks of Environmental Data Resources, Inc. or its affiliates. All other trademarks used herein are the property of their respective owners.

#### **EXECUTIVE SUMMARY**

#### **DESCRIPTION**

Environmental Data Resources, Inc.'s (EDR) City Directory Abstract is a screening tool designed to assist environmental professionals in evaluating potential liability on a target property resulting from past activities. EDR's City Directory Abstract includes a search and abstract of available city directory data. For each address, the directory lists the name of the corresponding occupant at five year intervals.

Business directories including city, cross reference and telephone directories were reviewed, if available, at approximately five year intervals for the years spanning 1920 through 2014. This report compiles information gathered in this review by geocoding the latitude and longitude of properties identified and gathering information about properties within 660 feet of the target property.

A summary of the information obtained is provided in the text of this report.

#### **RECORD SOURCES**

EDR's Digital Archive combines historical directory listings from sources such as Cole Information and Dun & Bradstreet. These standard sources of property information complement and enhance each other to provide a more comprehensive report.

EDR is licensed to reproduce certain City Directory works by the copyright holders of those works. The purchaser of this EDR City Directory Report may include it in report(s) delivered to a customer. Reproduction of City Directories without permission of the publisher or licensed vendor may be a violation of copyright.



#### **RESEARCH SUMMARY**

The following research sources were consulted in the preparation of this report. An "X" indicates where information was identified in the source and provided in this report.

<u>Year</u>	<u>Source</u>	<u>TP</u>	<u>Adjoining</u>	Text Abstract	Source Image
2014	EDR Digital Archive	-	Χ	X	-
	EDR Digital Archive	Χ	X	X	-
2010	EDR Digital Archive	-	X	X	-
	EDR Digital Archive	Χ	X	X	-
2006	Haines Company, Inc	Χ	X	X	-
2004	Haines Company	-	-	-	-
2003	Haines & Company	-	-	-	-
2001	Haines Company, Inc.	-	-	-	-
2000	Haines & Company	-	X	X	-
1999	Haines Company	-	-	-	-
1996	GTE	-	-	-	-
1995	Pacific Bell	-	X	X	-

# **EXECUTIVE SUMMARY**

<u>Year</u>	<u>Source</u>	<u>TP</u>	<u>Adjoining</u>	Text Abstract	Source Image
1992	PACIFIC BELL WHITE PAGES	-	-	-	-
1991	Pacific Bell	-	-	-	-
1990	Pacific Bell	-	X	X	-
	Pacific Bell	Χ	X	X	-
1986	Pacific Bell	Χ	X	X	-
1985	Pacific Bell	-	-	-	-
1981	Pacific Telephone	Χ	X	X	-
1980	Pacific Telephone	-	-	-	-
1976	Pacific Telephone	Χ	X	X	-
1975	Pacific Telephone	-	-	-	-
1972	R. L. Polk & Co.	-	-	-	-
1971	Pacific Telephone	-	X	X	-
1970	Pacific Telephone	-	-	-	-
1969	Pacific Telephone	-	-	-	-
1967	Pacific Telephone	-	X	X	-
1966	Pacific Telephone	-	-	-	-
1965	GTE	-	-	-	-
1964	Pacific Telephone	-	-	-	-
1963	Pacific Telephone	-	-	-	-
1962	Pacific Telephone	-	X	X	-
1961	R. L. Polk & Co.	-	-	-	-
1960	Pacific Telephone	-	-	-	-
1958	Pacific Telephone	-	X	Χ	-
1957	Pacific Telephone	-	-	-	-
1956	Pacific Telephone	-	-	-	-
1955	R. L. Polk & Co.	-	-	-	-
1954	R. L. Polk & Co.	-	-	-	-
1952	Los Angeles Directory Co.	-	-	-	-
1951	Pacific Telephone & Telegraph Co.	-	X	Χ	-
	Pacific Telephone & Telegraph Co.	Χ	Χ	Χ	-
1950	Pacific Telephone	-	-	-	-
1949	Los Angeles Directory Co.	-	-	-	-
1948	Associated Telephone Company, Ltd.	-	-	-	-
1947	Pacific Directory Co.	-	-	-	-
1946	Southern California Telephone Co	-	-	-	-
1945	R. L. Polk & Co.	-	-	-	-
1944	R. L. Polk & Co.	-	-	-	-
1942	Los Angeles Directory Co.	-	X	X	-
1940	Los Angeles Directory Co.	-	-	-	-
1939	Los Angeles Directory Co.	-	-	-	-
1938	Los Angeles Directory Company Publishers	-	-	-	-
1937	Los Angeles Directory Co.	-	X	X	-

# **EXECUTIVE SUMMARY**

<u>Year</u>	Source	<u>TP</u>	<u>Adjoining</u>	Text Abstract	Source Image
1936	Los Angeles Directory Co.	-	-	-	-
1935	Los Angeles Directory Co.	-	-	-	-
1934	Los Angeles Directory Co.	-	-	-	-
1933	Los Angeles Directory Co.	-	X	X	-
1932	Los Angeles Directory Co.	-	-	-	-
1931	TRIBUNE-NEWS PUBLISHING CO.	-	-	-	-
1930	Los Angeles Directory Co.	-	-	-	-
1929	Los Angeles Directory Co.	-	X	Χ	-
1928	Los Angeles Directory Co.	-	-	-	-
1927	Los Angeles Directory Co.	-	-	-	-
1926	Los Angeles Directory Co.	-	-	-	-
1925	Los Angeles Directory Co.	-	-	-	-
1924	Los Angeles Directory Co.	-	X	Χ	-
1923	Los Angeles Directory Co.	-	-	-	-
1921	Los Angeles Directory Co.	-	-	-	-
1920	Los Angeles Directory Co.	-	-	-	-

## TARGET PROPERTY INFORMATION

#### **ADDRESS**

7812 McKinley Ave Los Angeles, CA 90001

## **FINDINGS DETAIL**

Target Property research detail.

## **MC KINLEY AVE**

#### 7812 MC KINLEY AVE

<u>Year</u>	<u>Uses</u>	<u>Source</u>
1990	MCKINLEY AVE ELEMENTARY SCHOOL	Pacific Bell
1951	McKinly Av Los Angeles City Board of Education elementary schools Seventy Ninth St	Pacific Telephone & Telegraph Co.

#### **McKinley Ave**

#### 7812 McKinley Ave

<u>Year</u>	<u>Uses</u>	<u>Source</u>
2014	LOS ANGELES UNIFIED SCHOOL DST	EDR Digital Archive
2010	LOS ANGELES UNIFIED SCHL DIST	<b>EDR Digital Archive</b>

# **MCKINLEY AVE**

#### **7812 MCKINLEY AVE**

<u>Year</u>	<u>Uses</u>	<u>Source</u>
2006	OCKINLEYAV ELM	Haines Company, Inc
1986	MCKINLEY AVE ELEMENTARY SCHOOL	Pacific Bell
1981	MCKINLEY AVE ELEMENTARY SCHOOL	Pacific Telephone
1976	Mc Kinley Ave Elementary School	Pacific Telephone

#### **ADJOINING PROPERTY DETAIL**

The following Adjoining Property addresses were researched for this report. Detailed findings are provided for each address.

#### **77TH ST E**

703 77TH ST E

<u>Year</u> <u>Uses</u> <u>Source</u>

1951 E 77th Matthews Lucille r Pacific Telephone & Telegraph Co.

705 77TH ST E

<u>Year</u> <u>Uses</u> <u>Source</u>

1951 E 77th Cozier Leslie r Pacific Telephone & Telegraph Co.

706 77TH ST E

<u>Year</u> <u>Uses</u> <u>Source</u>

1951 E 77th Simonetti Joe r Pacific Telephone & Telegraph Co.

710 77TH ST E

<u>Year</u> <u>Uses</u> <u>Source</u>

1951 E 77th Foster C W r Pacific Telephone & Telegraph Co.

713 77TH ST E

<u>Year</u> <u>Uses</u> <u>Source</u>

1951 E 77th Smith Christy F r Pacific Telephone & Telegraph Co.

714 77TH ST E

<u>Year</u> <u>Uses</u> <u>Source</u>

1951 E 77th Takas Louis A r Pacific Telephone & Telegraph Co.

717 77TH ST E

<u>Year</u> <u>Uses</u> <u>Source</u>

1951 E 77th Noland Golden Mrs r Pacific Telephone & Telegraph Co.

718 77TH ST E

<u>Year</u> <u>Uses</u> <u>Source</u>

1951 E 77th Estrada C r Pacific Telephone & Telegraph Co.

722 77TH ST E

<u>Year</u> <u>Uses</u> <u>Source</u>

1951 E 77th Drago Peter r Pacific Telephone & Telegraph Co.

723 77TH ST E

<u>Year</u> <u>Uses</u> <u>Source</u>

1951 E 77th Bean I O r Pacific Telephone & Telegraph Co.

725 77TH ST E

<u>Year</u> <u>Uses</u> <u>Source</u>

1951 E 77th Soto Patrick r Pacific Telephone & Telegraph Co.

726 77TH ST E

<u>Year</u> <u>Uses</u> <u>Source</u>

1951 E 77th Coston Frederick r Pacific Telephone & Telegraph Co.

730 77TH ST E

<u>Year</u> <u>Uses</u> <u>Source</u>

1951 E 77th Vargas Sally r Pacific Telephone & Telegraph Co.

731 77TH ST E

<u>Year</u> <u>Uses</u> <u>Source</u>

1951 E 77th Elliott Lee r Pacific Telephone & Telegraph Co.

E 77th Turner E r Pacific Telephone & Telegraph Co.

733 77TH ST E

<u>Year</u> <u>Uses</u> <u>Source</u>

1951 E 77th Titmus Fred J r Pacific Telephone & Telegraph Co.

734 77TH ST E

<u>Year Uses</u> <u>Source</u>

1951 E 77th Hendershott A W r Pacific Telephone & Telegraph Co.

737 77TH ST E

<u>Year</u> <u>Uses</u> <u>Source</u>

1951 E 77th Kocourek Geo L r Pacific Telephone & Telegraph Co.

738 77TH ST E

<u>Year</u> <u>Uses</u> <u>Source</u>

1951 E 77th Gilbert Sarah r Pacific Telephone & Telegraph Co.

743 77TH ST E

<u>Year</u> <u>Uses</u> <u>Source</u>

1951 E 77th Smith B J r Pacific Telephone & Telegraph Co.

746 77TH ST E

<u>Year</u> <u>Uses</u> <u>Source</u>

1951 E 77th Holloway Richard r Pacific Telephone & Telegraph Co.

748 77TH ST E

<u>Year</u> <u>Uses</u> <u>Source</u>

1951 E 77th Jones Alvin r Pacific Telephone & Telegraph Co.

751 77TH ST E

<u>Year</u> <u>Uses</u> <u>Source</u>

1951 E 77th Lulli Mary r Pacific Telephone & Telegraph Co.

754 77TH ST E

<u>Year</u> <u>Uses</u> <u>Source</u>

1951 E 77th Rodriguez Geronimo Pacific Telephone & Telegraph Co.

755 77TH ST E

<u>Year</u> <u>Uses</u> <u>Source</u>

1951 E 77th Lopez Chas r Pacific Telephone & Telegraph Co.

758 77TH ST E

<u>Year</u> <u>Uses</u> <u>Source</u>

1951 E 77th Nusinow Ben r Pacific Telephone & Telegraph Co.

803 77TH ST E

Year Uses Source

1951 E 77th Hubbard Vermelle r Pacific Telephone & Telegraph Co.

806 77TH ST E

<u>Year</u> <u>Uses</u> <u>Source</u>

1951 E 77th Thompson Comer r Pacific Telephone & Telegraph Co.

807 77TH ST E

<u>Year</u> <u>Uses</u> <u>Source</u>

1951 E 77th Golub Nathan r Pacific Telephone & Telegraph Co.

814 77TH ST E

<u>Year</u> <u>Uses</u> <u>Source</u>

1951 E 77th Soffarelli Louie r Pacific Telephone & Telegraph Co.

815 77TH ST E

<u>Year</u> <u>Uses</u> <u>Source</u>

1951 E 77th De Maria Angie r Pacific Telephone & Telegraph Co.

818 77TH ST E

<u>Year</u> <u>Uses</u> <u>Source</u>

1951 E 77th Perrine W W r Pacific Telephone & Telegraph Co.

819 77TH ST E

<u>Year</u> <u>Uses</u> <u>Source</u>

1951 E 77th Nigro Angelo r Pacific Telephone & Telegraph Co.

822 77TH ST E

<u>Year</u> <u>Uses</u> <u>Source</u>

1951 E 77th Goughnor Si S r Pacific Telephone & Telegraph Co.

826 77TH ST E

<u>Year</u> <u>Uses</u> <u>Source</u>

1951 E 77th Kern Chas L r Pacific Telephone & Telegraph Co.

827 77TH ST E

<u>Year</u> <u>Uses</u> <u>Source</u>

1951 E 77th De Maria Anthony r Pacific Telephone & Telegraph Co.

830 77TH ST E

<u>Year</u> <u>Uses</u> <u>Source</u>

1951 E 77th Haley Ed Pacific Telephone & Telegraph Co.

833 77TH ST E

Year Uses Source

1951 E 77th Yaffe Lena r Pacific Telephone & Telegraph Co.

834 77TH ST E

<u>Year</u> <u>Uses</u> <u>Source</u>

1951 E 77th Rader W E r Pacific Telephone & Telegraph Co.

835 77TH ST E

<u>Year</u> <u>Uses</u> <u>Source</u>

1951 E 77th Sandusky Anthony J r Pacific Telephone & Telegraph Co.

837 77TH ST E

<u>Year</u> <u>Uses</u> <u>Source</u>

1951 E 77th McDonald Audrey R r Pacific Telephone & Telegraph Co.

838 77TH ST E

<u>Year</u> <u>Uses</u> <u>Source</u>

1951 E 77th Carter Will r Pacific Telephone & Telegraph Co.

#### 839 77TH ST E

<u>Year</u> <u>Uses</u> <u>Source</u>

1951 E 77th Diven Clara Mrs r Pacific Telephone & Telegraph Co.

E 77th Long Marie r Pacific Telephone & Telegraph Co.

841 77TH ST E

<u>Year</u> <u>Uses</u> <u>Source</u>

1951 E 77th Zahniser Karl W Pacific Telephone & Telegraph Co.

846 77TH ST E

<u>Year</u> <u>Uses</u> <u>Source</u>

1951 E 77th Glavin B L r Pacific Telephone & Telegraph Co.

849 77TH ST E

<u>Year</u> <u>Uses</u> <u>Source</u>

1951 E 77th Yennie Blanche L r Pacific Telephone & Telegraph Co.

E 77th Casslo Frances r Pacific Telephone & Telegraph Co.

854 77TH ST E

<u>Year</u> <u>Uses</u> <u>Source</u>

1951 E 77th Malone Hal Mrs r Pacific Telephone & Telegraph Co.

855 77TH ST E

<u>Year</u> <u>Uses</u> <u>Source</u>

1951 E 77th Brookins Erma r Pacific Telephone & Telegraph Co.

856 77TH ST E

<u>Year</u> <u>Uses</u> <u>Source</u>

1951 E 77th Hicks Robt L r Pacific Telephone & Telegraph Co.

859 77TH ST E

<u>Year</u> <u>Uses</u> <u>Source</u>

1951 E 77th Till Henry J r Pacific Telephone & Telegraph Co.

**78TH ST E** 

703 78TH ST E

<u>Year</u> <u>Uses</u> <u>Source</u>

1951 E 78th Suessbrich Leona Mrs r Pacific Telephone & Telegraph Co.

706 78TH ST E

<u>Year</u> <u>Uses</u> <u>Source</u>

1951 E 78th Mercado Frank r Pacific Telephone & Telegraph Co.

707 78TH ST E

<u>Year</u> <u>Uses</u> <u>Source</u>

1951 E 78th Franklin Lonnie D r Pacific Telephone & Telegraph Co.

710 78TH ST E

<u>Year</u> <u>Uses</u> <u>Source</u>

1951 E 78th Keith W C r Pacific Telephone & Telegraph Co.

711 78TH ST E

<u>Year</u> <u>Uses</u> <u>Source</u>

1951 E 78th Livingston Dorsey Jr r Pacific Telephone & Telegraph Co.

719 78TH ST E

<u>Year</u> <u>Uses</u> <u>Source</u>

1951 E 78th King Thos R r Pacific Telephone & Telegraph Co.

720 78TH ST E

<u>Year</u> <u>Uses</u> <u>Source</u>

1951 E 78th Juarez Candelario r Pacific Telephone & Telegraph Co.

723 78TH ST E

Year Uses Source

1951 E 78th Zuniga Juanita r Pacific Telephone & Telegraph Co.

726 78TH ST E

<u>Year</u> <u>Uses</u> <u>Source</u>

1951 E 78th Olivas Evaristo r Pacific Telephone & Telegraph Co.

730 78TH ST E

<u>Year</u> <u>Uses</u> <u>Source</u>

1951 E 78th Ford Lydia r Pacific Telephone & Telegraph Co.

731 78TH ST E

<u>Year</u> <u>Uses</u> <u>Source</u>

1951 E 78th Fleming Edw r Pacific Telephone & Telegraph Co.

734 78TH ST E

<u>Year</u> <u>Uses</u> <u>Source</u>

1951 E 78th Allen Homer W r Pacific Telephone & Telegraph Co.

735 78TH ST E

<u>Year</u> <u>Uses</u> <u>Source</u>

1951 E 78th Angelo Jos r Pacific Telephone & Telegraph Co.

738 78TH ST E

<u>Year</u> <u>Uses</u> <u>Source</u>

1951 E 78th Whipple Harold B r Pacific Telephone & Telegraph Co.

739 78TH ST E

<u>Year</u> <u>Uses</u> <u>Source</u>

1951 E 78th Forman Tony r Pacific Telephone & Telegraph Co.

742 78TH ST E

<u>Year</u> <u>Uses</u> <u>Source</u>

1951 E 78th Oilando Louis r Pacific Telephone & Telegraph Co.

743 78TH ST E

<u>Year</u> <u>Uses</u> <u>Source</u>

1951 E 78th Bayard S A r Pacific Telephone & Telegraph Co.

746 78TH ST E

<u>Year</u> <u>Uses</u> <u>Source</u>

1951 E 78th Banks Griff B r Pacific Telephone & Telegraph Co.

751 78TH ST E

Year Uses Source

1951 E 78th Skannion Warren W r Pacific Telephone & Telegraph Co.

754 78TH ST E

<u>Year</u> <u>Uses</u> <u>Source</u>

1951 E 78th Hapes Ervin r Pacific Telephone & Telegraph Co.

755 78TH ST E

<u>Year</u> <u>Uses</u> <u>Source</u>

1951 E 78th Warkentin Jake B r Pacific Telephone & Telegraph Co.

758 78TH ST E

<u>Year</u> <u>Uses</u> <u>Source</u>

1951 E 78th Crofoot Vernon J r Pacific Telephone & Telegraph Co.

759 78TH ST E

<u>Year</u> <u>Uses</u> <u>Source</u>

1951 E 78th Gurasich Steve r Pacific Telephone & Telegraph Co.

803 78TH ST E

<u>Year</u> <u>Uses</u> <u>Source</u>

1951 E 78th Brown Odessa Pacific Telephone & Telegraph Co.

807 78TH ST E

<u>Year</u> <u>Uses</u> <u>Source</u>

1951 E 78th Kertesz Julia Pacific Telephone & Telegraph Co.

E 78th Mizrahi La Verne r Pacific Telephone & Telegraph Co.

811 78TH ST E

<u>Year</u> <u>Uses</u> <u>Source</u>

1951 E 78th Edwards Alice E r Pacific Telephone & Telegraph Co.

815 78TH ST E

<u>Year</u> <u>Uses</u> <u>Source</u>

1951 E 78th Viramontes Joe Pacific Telephone & Telegraph Co.

819 78TH ST E

<u>Year Uses</u> <u>Source</u>

1951 E 78th Cussia Josephine r Pacific Telephone & Telegraph Co.

823 78TH ST E

<u>Year</u> <u>Uses</u> <u>Source</u>

1951 E 78th Harris Mitch W r Pacific Telephone & Telegraph Co.

825 78TH ST E

<u>Year Uses</u> <u>Source</u>

1951 E 78th Burns Luther r Pacific Telephone & Telegraph Co.

827 78TH ST E

<u>Year</u> <u>Uses</u> <u>Source</u>

1951 E 78th Rand Fred L r Pacific Telephone & Telegraph Co.

835 78TH ST E

<u>Year</u> <u>Uses</u> <u>Source</u>

1951 E 78th Osborne John M r Pacific Telephone & Telegraph Co.

842 78TH ST E

<u>Year</u> <u>Uses</u> <u>Source</u>

1951 E 78th Durling Ray L r Pacific Telephone & Telegraph Co.

#### 843 78TH ST E

<u>Year</u> <u>Uses</u> <u>Source</u>

1951 E 78th Dial F L Pacific Telephone & Telegraph Co.

E 78th McCann Susie Lee r Pacific Telephone & Telegraph Co.

844 78TH ST E

<u>Year</u> <u>Uses</u> <u>Source</u>

1951 E 78th Dooley Kay r Pacific Telephone & Telegraph Co.

847 78TH ST E

<u>Year</u> <u>Uses</u> <u>Source</u>

1951 E 78th Brassett Walton J r Pacific Telephone & Telegraph Co.

E 78th Schiro Anthony r Pacific Telephone & Telegraph Co.

849 78TH ST E

<u>Year</u> <u>Uses</u> <u>Source</u>

1951 E 78th Knight Frank E r Pacific Telephone & Telegraph Co.

850 78TH ST E

<u>Year</u> <u>Uses</u> <u>Source</u>

1951 E 78th Keil Nicholas Sr r Pacific Telephone & Telegraph Co.

851 78TH ST E

<u>Year</u> <u>Uses</u> <u>Source</u>

1951 E 78th Wolverton G E Mrs r Pacific Telephone & Telegraph Co.

852 78TH ST E

<u>Year</u> <u>Uses</u> <u>Source</u>

1951 E 78th Drake Florice r Pacific Telephone & Telegraph Co.

E 78th Keil Nicholas Jr r Pacific Telephone & Telegraph Co.

853 78TH ST E

<u>Year</u> <u>Uses</u> <u>Source</u>

1951 E 78th Orr Marvin G r Pacific Telephone & Telegraph Co.

854 78TH ST E

<u>Year</u> <u>Uses</u> <u>Source</u>

1951 E 78th Frickberg John E r Pacific Telephone & Telegraph Co.

855 78TH ST E

<u>Year</u> <u>Uses</u> <u>Source</u>

1951 E 78th Roundtree Harrison Pacific Telephone & Telegraph Co.

858 78TH ST E

<u>Year</u> <u>Uses</u> <u>Source</u>

1951 E 78th De Gruccio Vincent r Pacific Telephone & Telegraph Co.

859 78TH ST E

<u>Year</u> <u>Uses</u> <u>Source</u>

1951 E 78th Varela Simon M r Pacific Telephone & Telegraph Co.

902 78TH ST E

<u>Year</u> <u>Uses</u> <u>Source</u>

1951 E 78th Johnson Cecil H r Pacific Telephone & Telegraph Co.

906 78TH ST E

<u>Year</u> <u>Uses</u> <u>Source</u>

1951 E 78th Cousins Virginia r Pacific Telephone & Telegraph Co.

907 78TH ST E

<u>Year</u> <u>Uses</u> <u>Source</u>

1951 E 78th Grogan Fannie r Pacific Telephone & Telegraph Co.

**79TH ST E** 

705 79TH ST E

<u>Year</u> <u>Uses</u> <u>Source</u>

1951 E 79th Hughey Longino D r Pacific Telephone & Telegraph Co.

706 79TH ST E

<u>Year</u> <u>Uses</u> <u>Source</u>

1951 E 79th Oghigian Martin Pacific Telephone & Telegraph Co.

709 79TH ST E

<u>Year</u> <u>Uses</u> <u>Source</u>

1951 E 79th Silva Eligio T r Pacific Telephone & Telegraph Co.

E 79th Cuccia Geo r Pacific Telephone & Telegraph Co.

714 79TH ST E

<u>Year</u> <u>Uses</u> <u>Source</u>

1951 E 79th Vienna Gladys M r Pacific Telephone & Telegraph Co.

718 79TH ST E

<u>Year</u> <u>Uses</u> <u>Source</u>

1951 E 79th Hartley Mae Mrs r Pacific Telephone & Telegraph Co.

719 79TH ST E

<u>Year</u> <u>Uses</u> <u>Source</u>

1951 E 79th Ortega Robt M Pacific Telephone & Telegraph Co.

722 79TH ST E

<u>Year</u> <u>Uses</u> <u>Source</u>

1951 E 79th Rempel H H r Pacific Telephone & Telegraph Co.

723 79TH ST E

<u>Year</u> <u>Uses</u> <u>Source</u>

1951 E 79th Du Bois R W r Pacific Telephone & Telegraph Co.

726 79TH ST E

<u>Year</u> <u>Uses</u> <u>Source</u>

1951 E 79th Yurada Reno E r Pacific Telephone & Telegraph Co.

727 79TH ST E

<u>Year</u> <u>Uses</u> <u>Source</u>

1951 E 79th Humpres Frank r Pacific Telephone & Telegraph Co.

730 79TH ST E

<u>Year</u> <u>Uses</u> <u>Source</u>

1951 E 79th Magic 99 Products bleaches Pacific Telephone & Telegraph Co.

734 79TH ST E

Year Uses Source

1951 E 79th Jaimerena Dolores r Pacific Telephone & Telegraph Co.

735 79TH ST E

<u>Year</u> <u>Uses</u> <u>Source</u>

1951 E 79th Chulich S J r Pacific Telephone & Telegraph Co.

738 79TH ST E

<u>Year</u> <u>Uses</u> <u>Source</u>

1951 E 79th Martinez Alice Pacific Telephone & Telegraph Co.

739 79TH ST E

<u>Year</u> <u>Uses</u> <u>Source</u>

1951 E 79th Armour Janet Mrs r Pacific Telephone & Telegraph Co.

740 79TH ST E

<u>Year</u> <u>Uses</u> <u>Source</u>

1951 E 79th Coady Ruby Mrs r Pacific Telephone & Telegraph Co.

743 79TH ST E

<u>Year</u> <u>Uses</u> <u>Source</u>

1951 E 79th Mckenzie Edna E r Pacific Telephone & Telegraph Co.

746 79TH ST E

<u>Year</u> <u>Uses</u> <u>Source</u>

1951 E 79th Bryant Ed r Pacific Telephone & Telegraph Co.

747 79TH ST E

<u>Year</u> <u>Uses</u> <u>Source</u>

1951 E 79th Bescos B Mrs r Pacific Telephone & Telegraph Co.

750 79TH ST E

<u>Year</u> <u>Uses</u> <u>Source</u>

1951 E 79th Scoggins Cubie r Pacific Telephone & Telegraph Co.

E 79th Randolph Zona r Pacific Telephone & Telegraph Co.

751 79TH ST E

<u>Year</u> <u>Uses</u> <u>Source</u>

1951 E 79th Atkins Harry M r Pacific Telephone & Telegraph Co.

752 79TH ST E

<u>Year</u> <u>Uses</u> <u>Source</u>

1951 E 79th Lofton Ralph r Pacific Telephone & Telegraph Co.

E 79th Jordan Otis r Pacific Telephone & Telegraph Co.

754 79TH ST E

<u>Year</u> <u>Uses</u> <u>Source</u>

1951 E 79th Ruff Sweetie r Pacific Telephone & Telegraph Co.

756 79TH ST E

<u>Year</u> <u>Uses</u> <u>Source</u>

1951 E 79th Myrick Alvin r Pacific Telephone & Telegraph Co.

758 79TH ST E

<u>Year</u> <u>Uses</u> <u>Source</u>

1951 E 79th Dominguez Antonio r Pacific Telephone & Telegraph Co.

806 79TH ST E

<u>Year</u> <u>Uses</u> <u>Source</u>

1951 E 79th Hause Hazel M r Pacific Telephone & Telegraph Co.

E 79th Hubbard Wesley Mrs r Pacific Telephone & Telegraph Co.

808 79TH ST E

<u>Year</u> <u>Uses</u> <u>Source</u>

1951 E 79th Scott Anne Mrs r Pacific Telephone & Telegraph Co.

814 79TH ST E

<u>Year</u> <u>Uses</u> <u>Source</u>

1951 E 79th Simonet Ervin Pacific Telephone & Telegraph Co.

818 79TH ST E

<u>Year</u> <u>Uses</u> <u>Source</u>

1951 E 79th McCrimon Othal r Pacific Telephone & Telegraph Co.

822 79TH ST E

<u>Year</u> <u>Uses</u> <u>Source</u>

1951 E 79th Moore Geo G r Pacific Telephone & Telegraph Co.

826 79TH ST E

<u>Year</u> <u>Uses</u> <u>Source</u>

1951 E 79th Smith Joe M r Pacific Telephone & Telegraph Co.

E 79th Huddleston Jas P r Pacific Telephone & Telegraph Co.

840 79TH ST E

<u>Year</u> <u>Uses</u> <u>Source</u>

1951 E 79th Thacker E H r Pacific Telephone & Telegraph Co.

842 79TH ST E

<u>Year Uses</u> <u>Source</u>

1951 E 79th Prancevic Eva Mrs r Pacific Telephone & Telegraph Co.

843 79TH ST E

<u>Year</u> <u>Uses</u> <u>Source</u>

1951 E 79th Batterton Stanley r Pacific Telephone & Telegraph Co.

848 79TH ST E

<u>Year</u> <u>Uses</u> <u>Source</u>

1951 E 79th Cory Alda G r Pacific Telephone & Telegraph Co.

850 79TH ST E

<u>Year</u> <u>Uses</u> <u>Source</u>

1951 E 79th Shepherd Jemmie Lee r Pacific Telephone & Telegraph Co.

851 79TH ST E

<u>Year</u> <u>Uses</u> <u>Source</u>

1951 E 79th Williams Eddie r Pacific Telephone & Telegraph Co.

852 79TH ST E

<u>Year</u> <u>Uses</u> <u>Source</u>

1951 E 79th Davis Lee r Pacific Telephone & Telegraph Co.

855 79TH ST E

<u>Year</u> <u>Uses</u> <u>Source</u>

1951 E 79th Broomfield Leroy r Pacific Telephone & Telegraph Co.

E 79th Sweetwine Lawrence C r Pacific Telephone & Telegraph Co.

856 79TH ST E

<u>Year</u> <u>Uses</u> <u>Source</u>

1951 E 79th Bott John r Pacific Telephone & Telegraph Co.

857 79TH ST E

<u>Year</u> <u>Uses</u> <u>Source</u>

1951 E 79th White Lewis Mrs r Pacific Telephone & Telegraph Co.

903 79TH ST E

<u>Year</u> <u>Uses</u> <u>Source</u>

1951 E 79th Stine Raymond L r Pacific Telephone & Telegraph Co.

907 79TH ST E

<u>Year Uses</u> <u>Source</u>

1951 E 79th Duron T A r Pacific Telephone & Telegraph Co.

<u>80TH</u>

751 80TH

<u>Year</u> <u>Uses</u> <u>Source</u>

1981 STEWART LEWIS E Pacific Telephone

<u>80TH ST E</u>

746 80TH ST E

<u>Year</u> <u>Uses</u> <u>Source</u>

1951 E 80th Santamaria Gilbert r Pacific Telephone & Telegraph Co.

751 80TH ST E

<u>Year</u> <u>Uses</u> <u>Source</u>

1951 E 80th Kent Jesse J r Pacific Telephone & Telegraph Co.

752 80TH ST E

<u>Year</u> <u>Uses</u> <u>Source</u>

1951 E 80th Barnes Ruby r Pacific Telephone & Telegraph Co.

754 80TH ST E

<u>Year</u> <u>Uses</u> <u>Source</u>

1951 E 80th Williams Harriet r Pacific Telephone & Telegraph Co.

755 80TH ST E

<u>Year</u> <u>Uses</u> <u>Source</u>

1951 E 80th Linscheid Wm r Pacific Telephone & Telegraph Co.

759 80TH ST E

<u>Year</u> <u>Uses</u> <u>Source</u>

1951 E 80th Getzlaff Eric A r Pacific Telephone & Telegraph Co.

760 80TH ST E

<u>Year</u> <u>Uses</u> <u>Source</u>

1951 E 80th Black Howard H r Pacific Telephone & Telegraph Co.

802 80TH ST E

Year Uses Source

1951 E 80th Maupin Jas A r Pacific Telephone & Telegraph Co.

803 80TH ST E

<u>Year</u> <u>Uses</u> <u>Source</u>

1951 E 80th Soldano Jos P r Pacific Telephone & Telegraph Co.

806 80TH ST E

<u>Year</u> <u>Uses</u> <u>Source</u>

1951 E 80th Jones Leroy r Pacific Telephone & Telegraph Co.

810 80TH ST E

<u>Year</u> <u>Uses</u> <u>Source</u>

1951 E 80th Kimes Carl E r Pacific Telephone & Telegraph Co.

811 80TH ST E

<u>Year</u> <u>Uses</u> <u>Source</u>

1951 E 80th Craig Melba C r Pacific Telephone & Telegraph Co.

814 80TH ST E

<u>Year</u> <u>Uses</u> <u>Source</u>

1951 E 80th Greve Grace W r Pacific Telephone & Telegraph Co.

819 80TH ST E

<u>Year</u> <u>Uses</u> <u>Source</u>

1951 E 80th Daniels Floyd r Pacific Telephone & Telegraph Co.

822 80TH ST E

<u>Year</u> <u>Uses</u> <u>Source</u>

1951 E 80th Schmitt M R r Pacific Telephone & Telegraph Co.

823 80TH ST E

<u>Year</u> <u>Uses</u> <u>Source</u>

1951 E 80th Cohen Jean r Pacific Telephone & Telegraph Co.

826 80TH ST E

<u>Year</u> <u>Uses</u> <u>Source</u>

1951 E 80th Thompson Samuel r Pacific Telephone & Telegraph Co.

827 80TH ST E

<u>Year</u> <u>Uses</u> <u>Source</u>

1951 E 80th Watson Ida r Pacific Telephone & Telegraph Co.

831 80TH ST E

Year Uses Source

1951 E 80th Hutchins Ray r Pacific Telephone & Telegraph Co.

832 80TH ST E

<u>Year</u> <u>Uses</u> <u>Source</u>

1951 E 80th Gutierrez Frank r Pacific Telephone & Telegraph Co.

834 80TH ST E

<u>Year</u> <u>Uses</u> <u>Source</u>

1951 E 80th Zander Chas A Mrs r Pacific Telephone & Telegraph Co.

835 80TH ST E

<u>Year</u> <u>Uses</u> <u>Source</u>

1951 E 80th Manz Geo r Pacific Telephone & Telegraph Co.

838 80TH ST E

<u>Year</u> <u>Uses</u> <u>Source</u>

1951 E 80th Gosey Lula M r Pacific Telephone & Telegraph Co.

#### 839 80TH ST E

<u>Year</u> <u>Uses</u> <u>Source</u>

1951 E 80th Marmolejo Helen r Pacific Telephone & Telegraph Co.

842 80TH ST E

<u>Year</u> <u>Uses</u> <u>Source</u>

1951 E 80th Shaw John L r Pacific Telephone & Telegraph Co.

843 80TH ST E

<u>Year</u> <u>Uses</u> <u>Source</u>

1951 E 80th Heer Stephan Mrs r Pacific Telephone & Telegraph Co.

846 80TH ST E

<u>Year</u> <u>Uses</u> <u>Source</u>

1951 E 80th Jackson Ethel Lee Mrs r Pacific Telephone & Telegraph Co.

E 80th White Arlizzie r Pacific Telephone & Telegraph Co.

850 80TH ST E

<u>Year</u> <u>Uses</u> <u>Source</u>

1951 E 80th Rabone E G r Pacific Telephone & Telegraph Co.

851 80TH ST E

<u>Year</u> <u>Uses</u> <u>Source</u>

1951 E 80th Bazyouros Cleo r Pacific Telephone & Telegraph Co.

## <u>E 77TH</u>

## 703 E 77TH

<u>Year</u>	<u>Uses</u>	<u>Source</u>
1990	MCDUFFY R J	Pacific Bell
1981	RUSSELL JAS A	Pacific Telephone
1962	Hatchett N T	Pacific Telephone
1937	Crandall Gordon E Elena mgr Ure Pett & Morris	Los Angeles Directory Co.
1933	Lynn Lawrecnce R Viola gasftr	Los Angeles Directory Co.
	Durbin Jas V Thelma	Los Angeles Directory Co.
	Durbin Thelma garmtwkr	Los Angeles Directory Co.

#### 705 E 77TH

<u>Year</u>	<u>Uses</u>	<u>Source</u>
1990	COZIER ADDIE	Pacific Bell
1986	COZIER ADDIE	Pacific Bell

<u>Year</u>	<u>Uses</u>	<u>Source</u>
1981	COZIER ADDIE	Pacific Telephone
1971	Cozier Leslie	Pacific Telephone
1962	Cozier Leslie	Pacific Telephone
1942	PARKS Victor aircrftwkr	Los Angeles Directory Co.
	HUMPHREY Dean E ptrnmkr	Los Angeles Directory Co.
	COLE Milton A Hazel M slsmn	Los Angeles Directory Co.
1937	Ockel Arth H Helen acct	Los Angeles Directory Co.
	Ockel Wm R	Los Angeles Directory Co.
1933	Ockel Arth H Helen bkpr	Los Angeles Directory Co.
1929	Ockel Arth N Helen acct	Los Angeles Directory Co.

#### 706 E 77TH

<u>Year</u>	<u>Uses</u>	Source
1990	MCGINNIS PAULINE	Pacific Bell
1986	MCGINNIS PAULINE	Pacific Bell
1981	MCGINNIS PAULINE	Pacific Telephone
1971	Mc Ginnis Pauline	Pacific Telephone
	Mc Ginnis Eugenia	Pacific Telephone
1962	Mc Ginnis Pauline	Pacific Telephone
1942	Ranburg Nicholas Ebba carp	Los Angeles Directory Co.
1937	SMITH E Frank Frances baker	Los Angeles Directory Co.
1933	Sweet Lee Hannah typewriter mech	Los Angeles Directory Co.
1929	COOK Edna D Mrs sec First English Evangelical Lutheran Ch	Los Angeles Directory Co.
	COOK Raymond F Edna acct	Los Angeles Directory Co.

# 710 E 77TH

<u>Year</u>	<u>Uses</u>	<u>Source</u>
1986	CORRAL INOCENTE	Pacific Bell
1981	CALLAHAN H L	Pacific Telephone
1971	Callahan Henry L	Pacific Telephone
1937	Bricker Frank H Emma A clo clnr	Los Angeles Directory Co.
	Kocher Thruow wid J C	Los Angeles Directory Co.
1933	Bricker Fank H Emma valet	Los Angeles Directory Co.
1929	Bricker Frank H Emma tailor	Los Angeles Directory Co.

## 713 E 77TH

<u>Year</u>	<u>Uses</u>	<u>Source</u>
1990	HOWELL DONALD	Pacific Bell
1986	HOWELL HENRY & JOE PEARL	Pacific Bell

<u>Year</u>	<u>Uses</u>	Source
1981	HOWELL HENRY & JOE PEARL	Pacific Telephone
1971	Howell Joe Pearl	Pacific Telephone
1962	Howell Joe Pearl	Pacific Telephone
1942	SMITH Donald C dienmkr	Los Angeles Directory Co.
	SMITH Christy F Frances chf clk SFRy	Los Angeles Directory Co.
	Hurley Jerome V frt hndlr	Los Angeles Directory Co.
1937	WOLF Jacob W Doris rubberwkr	Los Angeles Directory Co.
1933	Andreasen Johannes Julia tailor	Los Angeles Directory Co.
1929	Andreasen Johannes V Julia tailor	Los Angeles Directory Co.

## 717 E 77TH

<u>Year</u>	<u>Uses</u>	<u>Source</u>
1990	TURNER WYNELL	Pacific Bell
1986	TURNER WYNELL	Pacific Bell
1981	WILLIAMS ANDY	Pacific Telephone
	TURNER WYNELL	Pacific Telephone
1962	Mc Glover Andrew	Pacific Telephone
1942	Bellomo Francisco Mary lab	Los Angeles Directory Co.

# 722 E 77TH

<u>Year</u>	<u>Uses</u>	<u>Source</u>
1990	THOMPSON WILLIE L	Pacific Bell
1986	THOMPSON WILLIE L	Pacific Bell
1981	THOMPSON WILLIE L	Pacific Telephone
1971	Thompson Willie L	Pacific Telephone
1962	Thompson Willie L	Pacific Telephone
1942	HOLMES Freda M	Los Angeles Directory Co.
	HOLMES Maurice J Ann pipe ftr	Los Angeles Directory Co.
	HOLMES Norma V	Los Angeles Directory Co.
1937	HOLMES Maurice J Anne pipeftr	Los Angeles Directory Co.
	Malmlund Gustave A clk	Los Angeles Directory Co.
1933	Gehl Anna wis Chris	Los Angeles Directory Co.
1929	Angermayer Magdalen wid Albt smstrs	Los Angeles Directory Co.
	Engermayer Magdaline musician	Los Angeles Directory Co.
	Gehl Anna wid Christian	Los Angeles Directory Co.

# 725 E 77TH

<u>Year</u>	<u>Uses</u>	<u>Source</u>
1990	ANNA S CAMEO BRAS	Pacific Bell

<u>Year</u>	<u>Uses</u>	<u>Source</u>
1990	STAFFORD ANNA MAE	Pacific Bell
1986	STAFFORD ANNA MAE	Pacific Bell
1981	STAFFORD ANNA MAE	Pacific Telephone
	MC CLINTON JOHN I	Pacific Telephone
1971	Stafford Anna Mae	Pacific Telephone
1962	Soto Patrick	Pacific Telephone
1942	HAMER Walter F Orpha mech	Los Angeles Directory Co.
1937	Casto Flavius carp	Los Angeles Directory Co.
	HAMMER Walter H Orpha auto mech	Los Angeles Directory Co.
1933	MARVIN Walter Pearl lab	Los Angeles Directory Co.
1929	Stricklen Walter W Dorothy auto mech h	Los Angeles Directory Co.
1924	Goldsberry Floyd A police r	Los Angeles Directory Co.

# 726 E 77TH

<u>Year</u>	<u>Uses</u>	<u>Source</u>
1990	COSTON FREDERICK	Pacific Bell
1986	COSTON FREDERICK	Pacific Bell
1981	COSTON FREDERICK	Pacific Telephone
1971	Coston Frederick	Pacific Telephone
1962	Coston Frederick	Pacific Telephone

# 731 E 77TH

<u>Year</u>	<u>Uses</u>	<u>Source</u>
1990	NOLAN MILDRED J	Pacific Bell
1986	NOLAN MILDRED J	Pacific Bell
1981	NOLAN MILDRED J	Pacific Telephone
1937	Nusinow Benj Jeannet br mgr Roths Creater Markets Co	Los Angeles Directory Co.
1933	Nusinow Benj Jenette clk	Los Angeles Directory Co.

## 738 E 77TH

<u>Year</u>	<u>Uses</u>	<u>Source</u>
1990	MCCORMICK SARAH	Pacific Bell
1986	MC CORMICK SARAH	Pacific Bell
1981	MCCORMICK SARAH	Pacific Telephone
1971	Mc Cormick Sarah	Pacific Telephone
1962	Mc Cormick Sarah	Pacific Telephone
1937	Goldberg Henry slsmn Louis Goldberg	Los Angeles Directory Co.
	Goldberg Harry slsmn Louis Goldberg	Los Angeles Directory Co.
	Goldberg Louis plmbr supps	Los Angeles Directory Co.

## 748 E 77TH

<u>Year</u>	<u>Uses</u>	<u>Source</u>
1981	JONES ALVIN	Pacific Telephone
1971	Jones Alvin	Pacific Telephone
1962	Jones Alvin	Pacific Telephone
1937	Sharkey Hattie Mrs	Los Angeles Directory Co.
1933	Gehl Heddie musician	Los Angeles Directory Co.
	Sharkey Hedwig Mrs musician	Los Angeles Directory Co.
1929	Sharkey Hedwig F Mrs h	Los Angeles Directory Co.
	Lalantonis Jas Smiro prod	Los Angeles Directory Co.
	Gehl Heddie musician	Los Angeles Directory Co.
	Cort W Grace lawyer TI & T Co	Los Angeles Directory Co.
1924	Sharkey Armond G Sharkey Chandler Service Co r	Los Angeles Directory Co.

# 751 E 77TH

<u>Year</u>	<u>Uses</u>	Source
1990	O HARA MABLE	Pacific Bell
1986	O HARA MABLE	Pacific Bell
1981	O HARA MABLE	Pacific Telephone
1971	OHara Mable	Pacific Telephone
1962	OHara Mable	Pacific Telephone
1942	Natala Anthony	Los Angeles Directory Co.
	Natala Francisco Carmelia	Los Angeles Directory Co.
1937	Natale Anthony G clo prsr	Los Angeles Directory Co.
	Natale Frank Carmela	Los Angeles Directory Co.
1933	Natala Antonio lab	Los Angeles Directory Co.
	Natale Frank carmel	Los Angeles Directory Co.
1929	Natalie Frank Carmen	Los Angeles Directory Co.
	Louli Mary	Los Angeles Directory Co.

# 754 E 77TH

<u>Year</u>	<u>Uses</u>	<u>Source</u>
1986	SWIFT BARBARA	Pacific Bell
1981	SWIFT BARBARA	Pacific Telephone
1942	Newcomer Ennis G Pearl	Los Angeles Directory Co.
1937	Krongaus Ruth	Los Angeles Directory Co.
	Krongaus Irving pharm	Los Angeles Directory Co.
	Krongaus Eva Mrs	Los Angeles Directory Co.
1933	DORRIS Margt	Los Angeles Directory Co.

## 758 E 77TH

<u>Year</u>	<u>Uses</u>	<u>Source</u>
1986	WILLIAMS F M	Pacific Bell
1981	JACOB	Pacific Telephone
1971	Chamblee Jacob	Pacific Telephone
1962	Chamblee Jacob	Pacific Telephone

## 759 E 77TH

<u>Year</u>	<u>Uses</u>	<u>Source</u>
1990	MCDANIEL CARRIE	Pacific Bell
1986	MC DANIEL CARRIE	Pacific Bell
1971	Sparks Naomi	Pacific Telephone
1962	Tatum Josephine	Pacific Telephone
1937	Kinion Everett A Mary K reprmn	Los Angeles Directory Co.
1933	Kinion Everett A Mary car repr	Los Angeles Directory Co.
	Kinion Clara clk	Los Angeles Directory Co.
1929	BELL Wm Ada	Los Angeles Directory Co.

## 807 E 77TH

<u>Year</u>	<u>Uses</u>	<u>Source</u>
1986	MORRIS MARRIETTA	Pacific Bell
1971	Jones C L	Pacific Telephone
1962	Jones C L	Pacific Telephone
1942	Lien Lloyd J Mildred D fctwkr	Los Angeles Directory Co.
1937	Budas Edw F Beatrice fctywkr	Los Angeles Directory Co.
1933	LYNN Ralph slsmn	Los Angeles Directory Co.
	BENNETT David F Mary M slsmn	Los Angeles Directory Co.
	Dermont Frank auto mech	Los Angeles Directory Co.
1929	Mc Nulty Hamilton	Los Angeles Directory Co.

## 809 E 77TH

<u>Year</u>	<u>Uses</u>	<u>Source</u>
1990	BURNS ALMOND	Pacific Bell
1986	BURNS ALMOND	Pacific Bell
1981	BURNS ALMOND	Pacific Telephone
1942	Leonheart Wesley Zada lab	Los Angeles Directory Co.
1937	PORTER Marguerite A librn Pub Library	Los Angeles Directory Co.
	JACOBS Geo W driver	Los Angeles Directory Co.
	PORTER Edith L Mrs	Los Angeles Directory Co.
1929	Mc KEE Fowler Cath casket trmr	Los Angeles Directory Co.

## 810 E 77TH

<u>Year</u>	<u>Uses</u>	Source
1990	MARTINEZ JOSE L	Pacific Bell
1986	AVILA LUIS	Pacific Bell
1971	Levy Leola	Pacific Telephone
1962	Salgado Mary C	Pacific Telephone
	Salgado Consuelo	Pacific Telephone
1942	BLACK Benj Ida genl mdse	Los Angeles Directory Co.
1937	Black Alex clk	Los Angeles Directory Co.
	Black Benj Ida shoes	Los Angeles Directory Co.
1933	SCHWARTZ Michl Sarah chauf	Los Angeles Directory Co.
	SCHWARTZ Jos M Pharm Economic Drug Co	Los Angeles Directory Co.
1929	SCHWARTZ Michl Sarah h	Los Angeles Directory Co.
	SCHWARTZ Jos r	Los Angeles Directory Co.

## 814 E 77TH

<u>Year</u>	<u>Uses</u>	<u>Source</u>
1990	MOBLEY FANNIE	Pacific Bell
1986	MOBLEY WILBERT	Pacific Bell
1981	MOBLEY WILBERT	Pacific Telephone
1971	Mobley Wilbert	Pacific Telephone
1962	Mobley Wilbert	Pacific Telephone
1942	Velasquez Ernest Itula jwlr	Los Angeles Directory Co.
1937	De Yoeger Andw J Frances firemn LAFD	Los Angeles Directory Co.
1933	EDWARDS Alpha E Emma slsmn	Los Angeles Directory Co.
1929	VALENCIA Leslie N Mrs real est h	Los Angeles Directory Co.

## 818 E 77TH

<u>Year</u>	<u>Uses</u>	<u>Source</u>
1990	POPE MYRTLE DAY	Pacific Bell
1986	POPE MYRTLE DAY	Pacific Bell
1981	POPE MYRTLE DAY	Pacific Telephone
1971	Pope Myrtle Day	Pacific Telephone
1942	Brim Leon L Gladys car ispr SP Co	Los Angeles Directory Co.
	SHAW Wm S ydmn Am Hardwood Co	Los Angeles Directory Co.
1937	SHAW Wm Della slsmn	Los Angeles Directory Co.
1933	SHAW Wm L Delia L lab	Los Angeles Directory Co.
1929	SHAW Wm S Della clk h	Los Angeles Directory Co.
	SHAW Delia L mach opr r	Los Angeles Directory Co.

<u>Year</u>	<u>Uses</u>	<u>Source</u>
1929	MALONE Lelda P clk	Los Angeles Directory Co.

# 819 E 77TH

<u>Year</u>	<u>Uses</u>	<u>Source</u>
1990	FULLER ADDIE M	Pacific Bell
1986	FULLER ADDIE M	Pacific Bell
1981	FULLER ADDIE M	Pacific Telephone
1971	Johnson Addie M	Pacific Telephone
1962	Nigro Angelo	Pacific Telephone
1937	DE MARIA Louis Marguerite tailor	Los Angeles Directory Co.
1933	HOFFMAN Irene	Los Angeles Directory Co.
	HOFFMAN John cbtmkr	Los Angeles Directory Co.
1929	BRINK Paul Effie garage	Los Angeles Directory Co.

## 826 E 77TH

<u>Year</u>	<u>Uses</u>	<u>Source</u>
1981	GREEN DERRICK	Pacific Telephone
1971	Haskins B	Pacific Telephone
	Hollins Otis	Pacific Telephone
1937	CROFT Neal acct	Los Angeles Directory Co.
	Hatch Clarence A Laura steelwkr	Los Angeles Directory Co.
1933	Mannick Harry Ruby clk	Los Angeles Directory Co.
1929	Hillis Clinton E Eliz real est	Los Angeles Directory Co.

## 830 E 77TH

<u>Year</u>	<u>Uses</u>	<u>Source</u>
1990	SHACKELFORD SAVANAH	Pacific Bell
1986	SHACKELFORD SAVANAH	Pacific Bell
1942	LOEHR Fred W Blanche shtmtlwkr	Los Angeles Directory Co.
	YOUNG Harold J aircrftwkr	Los Angeles Directory Co.
1937	Trilo Bernard Rose mldr	Los Angeles Directory Co.
1933	Mariolo Frank Jennie lab	Los Angeles Directory Co.
1929	ROWLAND Jas B Iva hdw	Los Angeles Directory Co.
	h	Los Angeles Directory Co.

# 837 E 77TH

<u>Year</u>	<u>Uses</u>	<u>Source</u>
1971	Belton Marion	Pacific Telephone
1962	Carraby Louis Jr	Pacific Telephone
1942	Tatelman Sylvia Mrs	Los Angeles Directory Co.

<u>Year</u>	<u>Uses</u>	<u>Source</u>
1942	Alstot Benson F Mary tel installer	Los Angeles Directory Co.
1937	Rosencranz Alf	Los Angeles Directory Co.
	Rosenkranz Rena M emp Moderncraft Lndy Co	Los Angeles Directory Co.
1933	Guymon Richd N Laurette motor winder	Los Angeles Directory Co.
1929	ALBRECHT J Edw Joanna slsmn	Los Angeles Directory Co.
	Tuchfarber Helen B clk r	Los Angeles Directory Co.

## 838 E 77TH

<u>Year</u>	<u>Uses</u>	<u>Source</u>
1986	HACKETT VIRGIE S	Pacific Bell
1981	HACKETT VIRGIE	Pacific Telephone
1971	Hackett Virgie	Pacific Telephone
1942	THOMAS Wm H Florence millwright	Los Angeles Directory Co.
	Bouten Frank D Ruth glassmkr	Los Angeles Directory Co.
1937	Quigley Wm chauf	Los Angeles Directory Co.
1933	Quigley Wm Sadie chauf	Los Angeles Directory Co.
1929	Quigley Wm Sarah chauf h	Los Angeles Directory Co.

## 839 E 77TH

<u>Year</u>	<u>Uses</u>	<u>Source</u>
1990	VILLALOBOS EVA	Pacific Bell
1981	WHITE MOSES	Pacific Telephone
1971	Diven Clara Mrs	Pacific Telephone
	Wilson Oliver	Pacific Telephone
1962	Diven Clara Mrs	Pacific Telephone
	Long Marie	Pacific Telephone
1942	Diven Jesse M Clara pntr	Los Angeles Directory Co.
	PATTEN Minnie Mrs	Los Angeles Directory Co.
1937	Melton Hubert E Verna baker	Los Angeles Directory Co.
1933	Carter C C	Los Angeles Directory Co.
1929	Margulies Harry Bessie slsmn	Los Angeles Directory Co.

# 841 E 77TH

<u>Year</u>	<u>Uses</u>	<u>Source</u>
1981	SMITH ALBERTHA	Pacific Telephone
1971	Smith Albertha	Pacific Telephone
1962	Willis Juanita B	Pacific Telephone
	Jackson Rachel	Pacific Telephone

<u>Year</u>	<u>Uses</u>	<u>Source</u>
1942	KELLEY John R Dorothy emp Star Radiator Co	Los Angeles Directory Co.
	Knight Arth G May clk	Los Angeles Directory Co.
1937	PEYTON Jos Nellie uphol	Los Angeles Directory Co.
	Diven Jesse D Clara pntr	Los Angeles Directory Co.
1933	GRIFFIN Frank S Vinetto clk	Los Angeles Directory Co.
	Etick Ralph Ethel garmt ctr	Los Angeles Directory Co.
	Etick Ethel clk	Los Angeles Directory Co.
	Diven Jess M Clara pntr	Los Angeles Directory Co.
1929	ROSE Maxwell L Helen drftsmn Hilgartner Marble Co h	Los Angeles Directory Co.

## 843 E 77TH

<u>Year</u>	<u>Uses</u>	<u>Source</u>
1990	MICHEL LETICIA M	Pacific Bell
1986	BONNER DIANE	Pacific Bell
1981	LAWSON HOSEA	Pacific Telephone
1971	Lawson Hosea	Pacific Telephone
1962	Lawson Hosea	Pacific Telephone
1942	Klausman Wm D jr Ivy F clk	Los Angeles Directory Co.
1937	Klausman Wm D Ivy clk	Los Angeles Directory Co.
1933	ROSE Dorothy clk	Los Angeles Directory Co.
	ROSE Leigh L Fay civ eng City Eng	Los Angeles Directory Co.
	ROSE Marie br mgr Van de Kamps	Los Angeles Directory Co.
	ROSE Maxwell L Helen slsmn W D Dunham	Los Angeles Directory Co.
1929	ROSE Leigh L Fay jr civ eng City Eng h	Los Angeles Directory Co.
	ROSE Marie E r	Los Angeles Directory Co.

## 844 E 77TH

<u>Year</u>	<u>Uses</u>	<u>Source</u>
1981	BECKER HAROLD E	Pacific Telephone
1971	Becker Harold E	Pacific Telephone
1937	SMITH Harold H Mildred mach	Los Angeles Directory Co.
1933	Tuttleton Malcolm clk	Los Angeles Directory Co.
	Tuttleton Jenniae V Mrs dresses	Los Angeles Directory Co.
	Tuttleton Alf Genevieve cbtmkr	Los Angeles Directory Co.
1929	Tuttleton Alf Jennie h	Los Angeles Directory Co.
	Tutbleton Jean V Carr & Tutbleton r	Los Angeles Directory Co.

#### 846 E 77TH

<u>Year</u>	<u>Uses</u>	<u>Source</u>
1990	CHAVIES WILLIE MAE	Pacific Bell
1986	CHAVIES WIILLIE MAE	Pacific Bell
1981	CHAVIES WILLIE MAE	Pacific Telephone
1971	Ford Osie	Pacific Telephone
1962	Ford Osle	Pacific Telephone
1942	Massion Jacob drugs	Los Angeles Directory Co.
	Glavin Harold P Louise	Los Angeles Directory Co.
	Glavin Barnard L Blanche clk	Los Angeles Directory Co.
	Chiechi Nich Mary grinder	Los Angeles Directory Co.
1937	Glavin Bernard L Blanche stockmn Barker Bros	Los Angeles Directory Co.
	Glavin Ralph lab	Los Angeles Directory Co.
1933	Glavin Bernard L Blanche stockmn Barker Bros	Los Angeles Directory Co.
1929	Glavin Bernard Blanch clk	Los Angeles Directory Co.
	Glavin Jos J sawyer	Los Angeles Directory Co.

## 847 E 77TH

<u>Year</u>	<u>Uses</u>	<u>Source</u>
1986	MOORE EDW	Pacific Bell
1942	Cito Ernest Minnie shoe fnshr	Los Angeles Directory Co.
	Scavocito Minnie Mrs mach opr	Los Angeles Directory Co.
1937	NISSON Ray J Bernice garage	Los Angeles Directory Co.
	Molina Albt Petra fctywkr	Los Angeles Directory Co.
1933	ANDERSON Morton C Violet slsmn pittsburgh Erie Saw Corp	Los Angeles Directory Co.
1929	PETERSEN Walter C technician	Los Angeles Directory Co.
	PETERSEN Theo H Dora pntr	Los Angeles Directory Co.

#### 848 E 77TH

<u>Year</u>	<u>Uses</u>	<u>Source</u>
1986	SLAUGHTER JUNLOUS	Pacific Bell
1962	Owens Millie	Pacific Telephone

## 850 E 77TH

<u>Year</u>	<u>Uses</u>	<u>Source</u>
1990	ROYAL KENNETH	Pacific Bell
1942	TAYLOR Frank R Dorothy clk	Los Angeles Directory Co.
1933	HARRISON Lewis clk	Los Angeles Directory Co.

<u>Year</u>	<u>Uses</u>	<u>Source</u>
1933	HARRISON Eliz drsmkr	Los Angeles Directory Co.
	TAYLOR Frank R Dorothy clk	Los Angeles Directory Co.
1929	HARRISON Lewis clk	Los Angeles Directory Co.
	TAYLOR Frank R Dorothy clk h	Los Angeles Directory Co.

## 851 E 77TH

<u>Year</u>	<u>Uses</u>	<u>Source</u>
1990	RAY DOROTHY	Pacific Bell
1986	RAY DOROTHY	Pacific Bell
1981	RAY DOROTHY	Pacific Telephone
1971	A & A Williams Jantrl serv	Pacific Telephone
1942	Iverson John C Mary	Los Angeles Directory Co.
1937	Berryman Claude E Ella driver	Los Angeles Directory Co.
	GRAVES John H Agnes	Los Angeles Directory Co.
1933	WEBER Anthony shtmtlwkr	Los Angeles Directory Co.
	Keough Elsie tel opr	Los Angeles Directory Co.
	IVERSON John C Cecelia J mach	Los Angeles Directory Co.
1929	HAYES John F Eula chauf	Los Angeles Directory Co.

## 852 E 77TH

<u>Year</u>	<u>Uses</u>	<u>Source</u>
1981	VAUGHNS L M	Pacific Telephone
1971	Hamilton Maurice	Pacific Telephone
1962	Rainey Ethel	Pacific Telephone
1942	Milam Essie garmtwkr	Los Angeles Directory Co.

## 855 E 77TH

<u>Year</u>	<u>Uses</u>	<u>Source</u>
1990	ESPINOSA LUCLLA	Pacific Bell
1986	JOHNSON HUGH J	Pacific Bell
1971	Johnson Hugh J	Pacific Telephone
	Byas Toby	Pacific Telephone
1962	Johnson Hugh J	Pacific Telephone
1942	MYER Theo A Marie	Los Angeles Directory Co.
1937	MEYER Theo A Marie C	Los Angeles Directory Co.
	Mullins Barney Evelyn rubberwkr	Los Angeles Directory Co.
1933	MEYER Theo A Marie	Los Angeles Directory Co.
1929	SUTTON Jos r	Los Angeles Directory Co.

#### 859 E 77TH

<u>Year</u>	<u>Uses</u>	<u>Source</u>
1990	LEXING IRA	Pacific Bell
1986	LEXING IRA	Pacific Bell
1981	LEXING IRA	Pacific Telephone
1962	Crutcher Eddie	Pacific Telephone
1942	Towner Edith E adv	Los Angeles Directory Co.
	Towner Harold L Edith weider	Los Angeles Directory Co.
1937	Towner Harold Edith bartndr	Los Angeles Directory Co.
1933	Daggi Chas Virginia	Los Angeles Directory Co.
1929	Daggi Carlo Virginia welder	Los Angeles Directory Co.

## 733 1/2 E 77TH

YearUsesSource1990CERRITOS ALEJANDRO IPacific Bell

#### 837 1/2 E 77TH

<u>Year</u> <u>Uses</u> <u>Source</u>

1981 LEE SARAH Pacific Telephone

## 839 1/2 E 77TH

YearUsesSource1986ARANDA MANUELPacific Bell

## 849 1/2 E 77TH

<u>Year</u> <u>Uses</u> <u>Source</u>

1981 RILEY HOWARD JR Pacific Telephone

## **E 77TH ST**

#### 700 E 77TH ST

<u>Year</u> <u>Uses</u> <u>Source</u>

2006 a STORMS Herbert Haines Company, Inc

## 703 E 77TH ST

<u>Year</u> <u>Uses</u> <u>Source</u>

2006 FERRELLR Haines Company, Inc

## 705 E 77TH ST

<u>Year</u> <u>Uses</u> <u>Source</u>

2006 a ROCHA Ella Haines Company, Inc
PARRA Uoana Haines Company, Inc

<u>Year</u>	<u>Uses</u>	<u>Source</u>
1967	Cozier Leslie	Pacific Telephone

1958 Cozier Leslie Pacific Telephone

706 E 77TH ST

YearUsesSource1967McGinnis PaulinePacific TelephoneMcGinnis EugeniaPacific Telephone1958Mc Ginnis PaulinePacific Telephone

709 E 77TH ST

<u>Year</u> <u>Uses</u> <u>Source</u>

2006 a SIMMONS Cornelia Haines Company, Inc

710 E 77TH ST

YearUsesSource2006VASQUEZ Francisco a<br/>CRUZ Christne<br/>VAZQUEZ FranclscoHaines Company, Inc<br/>Haines Company, Inc1967Callahan Henry LPacific Telephone

713 E 77TH ST

YearUsesSource2006FAUSTOEduardoHaines Company, Inc1967Howell Joe PearlPacific Telephone1958Howell Joe PearlPacific Telephone

714 E 77TH ST

YearUsesSource2006a SWAYNE VictorHaines Company, Inc1967Stokes Richard HPacific Telephone1958Stokes Richard HPacific Telephone

717 E 77TH ST

YearUsesSource2006VALENZUELAAbelHaines Company, Inc1958Mc Glover AndrewPacific Telephone

718 E 77TH ST

YearUsesSource2006PEREZMaraHaines Company, IncPONCE AndresHaines Company, Inc

<u>Source</u>

1958	Fotodo C	Pacific Telephone	
1936	Estrada C	racinc relephone	
721 E 771	TH ST		
<u>Year</u>	<u>Uses</u>	<u>Source</u>	
2006	a MADERO Javier	Haines Company, Inc	
1967	Tabb Rose Mrs	Pacific Telephone	
722 E 771	гн ѕт		
<u>Year</u>	<u>Uses</u>	<u>Source</u>	
2006	GLOVERTracy	Haines Company, Inc	
	a FERRELL Lorata	Haines Company, Inc	
1967	Thompson Willie L	Pacific Telephone	
1958	Thompson Percy	Pacific Telephone	
725 E 771	TH ST		
<u>Year</u>	<u>Uses</u>	<u>Source</u>	
2006	TAPLIN Edward	Haines Company, Inc	
	a NOLAN Ernest	Haines Company, Inc	
1967	Soto Patrick	Pacific Telephone	
1958	Soto Patrick	Pacific Telephone	
726 E 77TH ST			
<u>Year</u>	<u>Uses</u>	<u>Source</u>	
2006	a COSTON Mary	Haines Company, Inc	
1995	Coston Frederick	Pacific Bell	
1967	Coston Frederick	Pacific Telephone	
1958	Coston Frederick	Pacific Telephone	
729 E 771	гн ѕт		
<u>Year</u>	<u>Uses</u>	<u>Source</u>	
2006	NOLAND Mildred	Haines Company, Inc	
1967	Rhodes Clarence	Pacific Telephone	
1958	Rhodes Clarence	Pacific Telephone	
730 E 771	гн эт		
<u>Year</u>	<u>Uses</u>	<u>Source</u>	
2006	a TILLMAN Henry	Haines Company, Inc	
731 E 771	731 E 77TH ST		
<u>Year</u>	<u>Uses</u>	<u>Source</u>	

<u>Year</u>

2006

NOLAN Mildred J

<u>Uses</u>

4959892-5 Page 35

Haines Company, Inc

<u>Year</u>	<u>Uses</u>	<u>Source</u>
1995	Nolan Mildred J	Pacific Bell
1958	Turner E	Pacific Telephone

# 733 E 77TH ST

<u>Year</u>	<u>Uses</u>	<u>Source</u>
2006	VASQUEZ Rafael	Haines Company, Inc
1967	Garrett Lena Mae	Pacific Telephone
1958	Thompson Dave Leon	Pacific Telephone
	Thompson Frances	Pacific Telephone
	Titmus Cora A	Pacific Telephone

#### 734 E 77TH ST

<u>Year</u>	<u>Uses</u>	<u>Source</u>
2006	ROCHAJuan	Haines Company, Inc
	a GUZMANSixton	Haines Company, Inc
1967	Gray Willie Lee	Pacific Telephone
1958	Hendershott A W	Pacific Telephone

## 737 E 77TH ST

<u>Year</u>	<u>Uses</u>	<u>Source</u>
2006	TORRES Salvador	Haines Company, Inc
1958	Kocourek Geo L	Pacific Telephone

## 738 E 77TH ST

<u>Year</u>	<u>Uses</u>	<u>Source</u>
2006	MCCORMICKSarah	Haines Company, Inc
1967	McCormick Sarah	Pacific Telephone
1958	Mc Cormick Sarah	Pacific Telephone

## 740 E 77TH ST

<u>Year</u>	<u>Uses</u>	<u>Source</u>
2006	a OCAMPO Manuel a	Haines Company, Inc
1958	Natale Anthony G	Pacific Telephone

#### 742 E 77TH ST

<u>Year</u>	<u>Uses</u>	<u>Source</u>
2006	JUAREZ Silvia	Haines Company, Inc

## 743 E 77TH ST

<u>Year</u>	<u>Uses</u>	<u>Source</u>
2006	HERNANDEZ Felix	Haines Company, Inc

<u>Year</u>	<u>Uses</u>	Source
2006	a LOPEZJDsel Ino	Haines Company, Inc
1967	Smith B J	Pacific Telephone
1958	Smith B J	Pacific Telephone

# 746 E 77TH ST

<u>Year</u>	<u>Uses</u>	<u>Source</u>
2006	a MENDOZA Luls M	Haines Company, Inc
1958	Holloway Richard	Pacific Telephone

## 747 E 77TH ST

<u>Year</u>	<u>Uses</u>	<u>Source</u>
2006	BAEZAJose	Haines Company, Inc
	CERVANTES Jesus	Haines Company, Inc
1958	Sapp Mary	Pacific Telephone

## 748 E 77TH ST

<u>Year</u>	<u>Uses</u>	<u>Source</u>
2006	LOPEZJaime R	Haines Company, Inc
	a RODRIGUEZ Jaiee	Haines Company, Inc
	Alberto	Haines Company, Inc
	GARCIARODRIGUE	Haines Company, Inc
1967	Jones Alvin	Pacific Telephone
1958	Jones Alvin	Pacific Telephone

## 751 E 77TH ST

<u>Year</u>	<u>Uses</u>	<u>Source</u>
2006	VASQUEZAnieto a	Haines Company, Inc
1967	OHara Mable	Pacific Telephone
1958	OHara Mable	Pacific Telephone

# 754 E 77TH ST

<u>Year</u>	<u>Uses</u>	<u>Source</u>
2006	a SANDERS Shirey	Haines Company, Inc
1958	Rodriguez Geronimo	Pacific Telephone

#### 755 E 77TH ST

<u>Year</u>	<u>Uses</u>	<u>Source</u>
2006	a CROUCH Billy	Haines Company, Inc
1958	Shaffer Adron	Pacific Telephone

#### 757 E 77TH ST

<u>Year</u>	<u>Uses</u>	<u>Source</u>
2006	o CROUCH Kevin D	Haines Company, Inc

## 758 E 77TH ST

<u>Year</u>	<u>Uses</u>	<u>Source</u>
2006	a PUNCH Odell	Haines Company, Inc
1967	Chamblee Jacob	Pacific Telephone
1958	Nusinow Ben	Pacific Telephone

## 759 E 77TH ST

<u>Year</u>	<u>Uses</u>	<u>Source</u>
2006	OCHOA Garcia Jose L	Haines Company, Inc
	RAMIREZ Maurido	Haines Company, Inc
1967	Sparks Naomi	Pacific Telephone
	Sparks Naomi	Pacific Telephone

## 803 E 77TH ST

<u>Year</u>	<u>Uses</u>	<u>Source</u>
2006	No Current Listing	Haines Company, Inc
1967	Sims Henry A Mrs	Pacific Telephone
1958	Hubbard Vermelle	Pacific Telephone

#### 806 E 77TH ST

<u>Year</u>	<u>Uses</u>	<u>Source</u>
2006	a BARDLEY Jeanette	Haines Company, Inc
1967	Thompson Comer	Pacific Telephone
1958	Thompson Comer	Pacific Telephone

# 807 E 77TH ST

<u>Year</u>	<u>Uses</u>	<u>Source</u>
2006	a CARTER Helen	Haines Company, Inc
1967	Jones C L	Pacific Telephone
1958	Jones C L	Pacific Telephone

## 809 E 77TH ST

<u>Year</u>	<u>Uses</u>	<u>Source</u>
2006	a UTSEY Willie	Haines Company, Inc
1967	Jones Glenda	Pacific Telephone

#### 810 E 77TH ST

<u>Year</u>	<u>Uses</u>	<u>Source</u>
2006	NAVARRETE Manuel	Haines Company, Inc
1967	Davis Cornell	Pacific Telephone
	Levy Dave	Pacific Telephone
1958	Salgado Consuelo	Pacific Telephone

# **E** 77th St

## 811 E 77th St

<u>Year</u>	<u>Uses</u>	<u>Source</u>
2010	CAL VENDING	EDR Digital Archive

# **E 77TH ST**

## 811 E 77TH ST

<u>Year</u>	<u>Uses</u>	<u>Source</u>
1967	Jones Linda Faye	Pacific Telephone

## 814 E 77TH ST

<u>Year</u>	<u>Uses</u>	<u>Source</u>
2006	a CARRPLLOPedro	Haines Company, Inc
1967	Mobley Wilbart	Pacific Telephone
1958	Soffarelli Louie	Pacific Telephone

## 815 E 77TH ST

<u>Year</u>	<u>Uses</u>	<u>Source</u>
2006	a DAWKINS Henry	Haines Company, Inc
1958	Woods Elizabeth	Pacific Telephone

## 818 E 77TH ST

<u>Year</u>	<u>Uses</u>	<u>Source</u>
2006	a BORTHWELL Palrica	Haines Company, Inc
	LONDON Theresa	Haines Company, Inc

#### 819 E 77TH ST

<u>Year</u>	<u>Uses</u>	<u>Source</u>
2006	a FULLER Addle M	Haines Company, Inc
1967	Nigro Angelo	Pacific Telephone
1958	Nigro Angelo	Pacific Telephone

#### 822 E 77TH ST

<u>Year</u>	<u>Uses</u>	<u>Source</u>

2006 a FULLER Marshall Haines Company, Inc 1958 Garrett Edwin R Mrs Pacific Telephone

## 823 E 77TH ST

<u>Year Uses</u>	<u>Source</u>
------------------	---------------

2006 a ELVIRA Daniel Haines Company, Inc

#### 826 E 77TH ST

<u>Year</u>	<u>Uses</u>	<u>Source</u>
2006	MENDOZA Beatriz a RODRIGUEZ Rosa M	Haines Company, Inc
1958	Williams Loyless	Pacific Telephone

# **E** 77th St

## 827 E 77th St

<u>Year</u>	<u>Uses</u>	<u>Source</u>
2014	SEEDS OF HOPE	EDR Digital Archive
2010	SEEDS OF HOPE	EDR Digital Archive

## **E 77TH ST**

## 827 E 77TH ST

<u>Year</u>	<u>Uses</u>	<u>Source</u>
2006	a JOHNSON Wanda	Haines Company, Inc
1967	Stafford Helen	Pacific Telephone
1958	Harris Millie	Pacific Telephone

# 830 E 77TH ST

<u>Year</u>	<u>Uses</u>	<u>Source</u>
2006	Frederick	Haines Company, Inc
	SCHACKELFORD	Haines Company, Inc
1958	Haley Ed	Pacific Telephone

## 831 E 77TH ST

<u>Year</u>	<u>Uses</u>	<u>Source</u>
2006	a MANCIAJova	Haines Company, Inc
1967	Thomas Vernona	Pacific Telephone

#### 833 E 77TH ST

<u>Year</u> <u>Uses</u> <u>Source</u>

1958 Yaffe Lena Pacific Telephone

834 E 77TH ST

<u>Year</u> <u>Uses</u> <u>Source</u>

2006 JENKINS Thelma Haines Company, Inc a MCCRAW Vera Haines Company, Inc 1958 Rader W E Pacific Telephone

E 77th St

835 E 77th St

<u>Year</u> <u>Uses</u> <u>Source</u>

2010 DAY CARE FOR YOU EDR Digital Archive

**E 77TH ST** 

835 E 77TH ST

YearUsesSource2006RODRIGUEZRosaHaines Company, Inc1958Russell AnnaPacific Telephone

Fernandez Georgia M Mrs Pacific Telephone

837 E 77TH ST

YearUsesSource2006No Current ListingHaines Company, Inc

2006 No Current Listing Haines Company, Inc.

1967 Baker Beatrice Pacific Telephone

Belton Marion Pacific Telephone

1958 Berrien Eda Pacific Telephone

838 E 77TH ST

<u>Year</u> <u>Uses</u> <u>Source</u>

2006 No Current Listing Haines Company, Inc

839 E 77TH ST

1958

Diven Clara Mrs

<u>Year</u> <u>Uses</u> <u>Source</u>

2006 No Current Listing
 Haines Company, Inc
 1967 Wilson Oliver
 Diven Clara Mrs
 Pacific Telephone
 Pacific Telephone

4959892-5 Page 41

Pacific Telephone

<u>Year</u> <u>Uses</u> **Source** 

1958 Pacific Telephone Long Marle

841 E 77TH ST

<u>Year</u> Uses **Source** 

2006 LOPEZ Pahtdo Haines Company, Inc 1958 Pacific Telephone Jackson Rachel Pacific Telephone Willis Juanita B

842 E 77TH ST

**Source** <u>Year</u> <u>Uses</u>

2006 Haines Company, Inc SANCHEZ Domingo

843 E 77TH ST

<u>Uses</u> <u>Year</u> <u>Source</u>

2006 Haines Company, Inc a SANSON Joaquin 1967 Pacific Telephone Lawson Hosea 1958 Pacific Telephone Lawson Hosea

844 E 77TH ST

<u>Year</u> <u>Uses</u> **Source** 

2006 Haines Company, Inc **ROA Sandra** Va 2 PEREZ Glora I Haines Company, Inc

1958 Becker Harold E Pacific Telephone

846 E 77TH ST

2006

<u>Year</u> **Source** <u>Uses</u>

**CHAVIES Wille Mae** Haines Company, Inc Haines Company, Inc **FABYToya** Haines Company, Inc a SLAUGHTER Junious

1967 Pacific Telephone Ford Osle 1958 Pacific Telephone Owens Millie Pacific Telephone Ford Osie

847 E 77TH ST

**Source** <u>Year</u> <u>Uses</u>

2006 No Current Listing Haines Company, Inc

848 E 77TH ST

<u>Year</u> <u>Uses</u> **Source** 

2006 Haines Company, Inc No Current Listing

Page 42 4959892-5

#### 849 E 77TH ST

<u>Year</u> <u>Uses</u> **Source** 

2006 No Current Listing Haines Company, Inc

850 E 77TH ST

**Source** <u>Year</u> <u>Uses</u>

2006 RICHIE Willam Haines Company, Inc

851 E 77TH ST

<u>Year</u> <u>Uses</u> Source

2006 Haines Company, Inc **MONTES Jose** Haines Company, Inc SANTIAGO Gloria

1958 Pacific Telephone Harrell Mable

852 E 77TH ST

<u>Uses</u> **Source** <u>Year</u>

2006 Haines Company, Inc E 6 K J BALLOONS

**FLOWERS** Haines Company, Inc 1967 Pacific Telephone **Hamilton Maurice** 

1958 Rainey Ethel Pacific Telephone

853 E 77TH ST

**Source** <u>Year</u> <u>Uses</u>

2006 **EVANS** Kenya Haines Company, Inc

854 E 77TH ST

<u>Year</u> <u>Uses</u> **Source** 

2006 **HERNANDEZ** Haines Company, Inc Haines Company, Inc Armando

1967 Pacific Telephone Jackson Harold A Jr 1958 Malone Hal Mrs Pacific Telephone

855 E 77TH ST

<u>Year</u> <u>Uses</u> **Source** 

2006 Haines Company, Inc **ULLOA** Paula 1967 Pacific Telephone Johnson Hugh J Byas Toby Pacific Telephone

Johnson Hugh J

856 E 77TH ST

1958

<u>Year</u> <u>Uses</u> Source

2006 Haines Company, Inc No Current Listing

Page 43 4959892-5

Pacific Telephone

#### 857 E 77TH ST

<u>Year</u> <u>Uses</u> <u>Source</u>

2006 CHAVEZ Raymundo Haines Company, Inc

# **E** 77th St

## 859 E 77th St

<u>Year</u> <u>Uses</u> <u>Source</u>

2010 IRAS MUTLI SHOP EDR Digital Archive

# **E 77TH ST**

#### 859 E 77TH ST

<u>Year</u>	<u>Uses</u>	<u>Source</u>
2006	a LEXING Ira	Haines Company, Inc
1958	Crutcher Eddie	Pacific Telephone

## **E 77th St**

## 903 E 77th St

<u>Year</u>	<u>Uses</u>	<u>Source</u>
2010	77 STREET MDSNG	EDR Digital Archive
	INTELLINET HOSTING	EDR Digital Archive

# <u>E 78TH</u>

#### 703 E 78TH

<u>Year</u>	<u>Uses</u>	<u>Source</u>
1990	DORSEY S	Pacific Bell
1971	Smith Malcolm T	Pacific Telephone
1942	Suessbrink Richd G Leona weaver	Los Angeles Directory Co.
1937	Suessbrich Richd G Leona weaver	Los Angeles Directory Co.

## 710 E 78TH

<u>Year</u>	<u>Uses</u>	<u>Source</u>
1990	MARTINEZ JULIO A	Pacific Bell
1971	Harris Mary Jo	Pacific Telephone
	Thrifty Veteran Maintenance & Painting	Pacific Telephone
1962	Keith Ann Mrs	Pacific Telephone
1937	KEITH Mary	Los Angeles Directory Co.
	KEITH Wm C Rose mach	Los Angeles Directory Co.

<u>Year</u>	<u>Uses</u>	Source
1933	De Vy Walter	Los Angeles Directory Co.
	Ibbottson Jas A Jessie carp	Los Angeles Directory Co.
1929	Devy Walter Mildred linemn	Los Angeles Directory Co.

## 715 E 78TH

<u>Year</u>	<u>Uses</u>	<u>Source</u>
1990	LONON DELLA	Pacific Bell
1986	LONON DELLA	Pacific Bell
1981	LONON HERMAN J	Pacific Telephone
1942	ANDERSON Charlotte L tchr Pub Sch	Los Angeles Directory Co.
	ANDERSON Cecil H Charlotte millmn	Los Angeles Directory Co.
1937	Yaxel Al	Los Angeles Directory Co.
	Yeazell Albt caretkr Dept Playgrounds & Recreation	Los Angeles Directory Co.
1933	Yeazel Albt W Ida	Los Angeles Directory Co.

## 719 E 78TH

<u>Year</u>	<u>Uses</u>	Source
1990	COLEMAN EURIDEE	Pacific Bell
1986	COLEMAN EURIDEE	Pacific Bell
1981	COLEMAN EURIDEE	Pacific Telephone
1971	Coleman Euridec	Pacific Telephone
1962	Coleman Euridee	Pacific Telephone
1942	Graveline Cecil E Lottie brklyr	Los Angeles Directory Co.
1937	Graveline Cecil E Charlotte brklyr	Los Angeles Directory Co.
	Graveline Lottie Mrs clk	Los Angeles Directory Co.
1933	Mancino Jos J Rose printer	Los Angeles Directory Co.
1929	WYCKOFF Max E Mabel slsmn h	Los Angeles Directory Co.

# 723 E 78TH

<u>Year</u>	<u>Uses</u>	<u>Source</u>
1990	JONES DAVID R	Pacific Bell
1986	JONES DAVID R	Pacific Bell
1981	JONES DAVID R	Pacific Telephone
1962	Rinehart Viola	Pacific Telephone
1937	La Biane E O Peter car clnr	Los Angeles Directory Co.
	Gurr Edw A Eva garmt ctr	Los Angeles Directory Co.
1933	Linder Danl R Margt auto mech	Los Angeles Directory Co.
	Linder Carol sten	Los Angeles Directory Co.

## 731 E 78TH

<u>Year</u>	<u>Uses</u>	<u>Source</u>
1990	SANDERS MAY	Pacific Bell
1971	Cross Paul	Pacific Telephone
1942	HORTON King H Gladys mach	Los Angeles Directory Co.
	KING Harry H mach	Los Angeles Directory Co.
	Childers Evangeline L Mrs atdt Genl Hosp	Los Angeles Directory Co.
1937	Shirah Leonard May mach	Los Angeles Directory Co.
1933	THOMAS Geo Kath lab	Los Angeles Directory Co.
1929	MEREDITH Stanley R plmbr	Los Angeles Directory Co.
	Yankee Edw Amelia carp h	Los Angeles Directory Co.

## 734 E 78TH

<u>Year</u>	<u>Uses</u>	<u>Source</u>
1990	JONES FANNIE	Pacific Bell
1986	JONES FANNIE	Pacific Bell
1981	JONES SHEILA A	Pacific Telephone
	JONES FANNIE	Pacific Telephone
1971	Jones Fannie	Pacific Telephone
1962	Allen Homer W	Pacific Telephone
1942	ALLEN Homer W Dora	Los Angeles Directory Co.
1937	Govan Geo A Jean dftsmn Western Ornamental Iron Wks	Los Angeles Directory Co.
1933	JOHNSON Jas J Marie elec eng	Los Angeles Directory Co.

## 735 E 78TH

<u>Year</u>	<u>Uses</u>	<u>Source</u>
1990	WILLIAMS VICTORIA	Pacific Bell
1986	WILLIAMS VICTORIA	Pacific Bell
	WILLIAMS CLARENCE	Pacific Bell
1981	WILLIAMS CLARENCE	Pacific Telephone
	WILLIAMS VICTORIA	Pacific Telephone
1971	Williams Clarence	Pacific Telephone
	Williams Victoria	Pacific Telephone
1962	Angelo Jos	Pacific Telephone
1942	CUNNINGHAM Robt E Hjordes surv Co Surv	Los Angeles Directory Co.
	GARDNER Richd H lab Co Surv	Los Angeles Directory Co.
1937	Jarvis Walter F Pearl bkpr Golden Bear Cookie Co	Los Angeles Directory Co.
1933	Well Frances wid Frank	Los Angeles Directory Co.

<u>Year</u>	<u>Uses</u>	<u>Source</u>
1929	BLACKBURN Roy H Joanna Blackburn & Metzler	Los Angeles Directory Co.

## 738 E 78TH

<u>Year</u>	<u>Uses</u>	<u>Source</u>
1990	JOHNSON PEGGY	Pacific Bell
1986	JOHNSON PEGGY	Pacific Bell
1971	Walker Andrew W	Pacific Telephone
1962	Walker Addie N	Pacific Telephone
1942	POTTER Wm F Lida	Los Angeles Directory Co.
1937	Bartholome Richd R Heazel E	Los Angeles Directory Co.
1933	SIMMONS Lewis G Emma jan	Los Angeles Directory Co.
	Rempel Henry P Kath meat ctr	Los Angeles Directory Co.
1929	DOKE Thos W Olive welder	Los Angeles Directory Co.

## 742 E 78TH

<u>Year</u>	<u>Uses</u>	Source
1981	TUCKER DOROTHY M	Pacific Telephone
1971	West Frank	Pacific Telephone
1962	Pitts Deloris A	Pacific Telephone
1942	Eymann Eug C Lydia formn Pac Mut Bldg	Los Angeles Directory Co.
	Eynmann Eug C Lydia pasteurizer	Los Angeles Directory Co.
1937	Eymann Eug C Lydia formn Pac Mut Bldg	Los Angeles Directory Co.
1933	Eymann Eug C Lydia formn Pac Mut Bldg	Los Angeles Directory Co.
1929	Eymann Eug Lydia formn Pac Mut Bldg	Los Angeles Directory Co.

## 743 E 78TH

<u>Year</u>	<u>Uses</u>	<u>Source</u>
1990	SOTO ROBERTO	Pacific Bell
1986	RANKINS IMOGENE	Pacific Bell
1981	RANKINS IMOGENE	Pacific Telephone
1971	Rankins Imogene	Pacific Telephone
1942	Fite Jas O Georgia police	Los Angeles Directory Co.
	Fite Chas L musician	Los Angeles Directory Co.
1937	Fite Jas O Georgia police	Los Angeles Directory Co.
1933	Fite Jas O Georgia police	Los Angeles Directory Co.
1929	Fite Jas O Georgia police	Los Angeles Directory Co.
	BURTON Lawrence J steward S P Co	Los Angeles Directory Co.

## 745 E 78TH

<u>Year</u>	<u>Uses</u>	<u>Source</u>
1981	JOHNSON CLYDE	Pacific Telephone
1971	Johnson Clyde	Pacific Telephone
1942	MAPLE Claude A Stella fctywkr	Los Angeles Directory Co.
1929	WHITE Rubv checker r	Los Angeles Directory Co.

## 750 E 78TH

<u>Year</u>	<u>Uses</u>	<u>Source</u>
1990	PINSON GENEVA	Pacific Bell
1962	Garcia Lucy	Pacific Telephone
	Garcia Jose	Pacific Telephone
1937	Santley Robt J jan	Los Angeles Directory Co.
1933	STANLEY Robt trainmn	Los Angeles Directory Co.
1929	Santley Robt J mach r	Los Angeles Directory Co.

## 752 E 78TH

<u>Year</u>	<u>Uses</u>	<u>Source</u>
1981	COLLINS DELORES	Pacific Telephone

# 754 E 78TH

<u>Year</u>	<u>Uses</u>	<u>Source</u>
1986	REDWINE LETICIA	Pacific Bell
1971	Garcia Jose Q	Pacific Telephone
1962	Fuentes Conception	Pacific Telephone
	Fuentes Dolores	Pacific Telephone
1942	Hacker Edw	Los Angeles Directory Co.
1937	Hacker R Edw Rose carp	Los Angeles Directory Co.
1933	TEMPLE W Ray Nida lab	Los Angeles Directory Co.
	WATSON AI electn	Los Angeles Directory Co.
	WATSON Edna Indywkr	Los Angeles Directory Co.
	WATSON Elton C electn	Los Angeles Directory Co.
	WATSON Frank J Clara clk	Los Angeles Directory Co.
1929	WATSON Edna Indywkr r	Los Angeles Directory Co.
	WATSON Elton electn r	Los Angeles Directory Co.
	WATSON Frank J Clara clk h	Los Angeles Directory Co.

#### 759 E 78TH

<u>Year</u>	<u>Uses</u>	<u>Source</u>
1990	WHITE KARL	Pacific Bell
	HOLLEY EDDIE B	Pacific Bell

<u>Year</u>	<u>Uses</u>	<u>Source</u>
1986	WHITE KARL	Pacific Bell
	HOLLEY EDDIE B	Pacific Bell
1981	WHITE KARL	Pacific Telephone
	HOLLEY EDDIE B	Pacific Telephone
1971	Holley Eddie B	Pacific Telephone
1962	Bertrand Will	Pacific Telephone
1942	Moe Grant Ruth clk	Los Angeles Directory Co.
	HENRY Hilda Mrs cook	Los Angeles Directory Co.
1937	MOE John M Emma	Los Angeles Directory Co.
	HENRY Hilda Mrs cook	Los Angeles Directory Co.
1933	HENRY Saml E Hilda lawyer	Los Angeles Directory Co.

## 811 E 78TH

<u>Year</u>	<u>Uses</u>	<u>Source</u>
1990	VELA MARIA DEL CARMEN	Pacific Bell
1986	VELA MARIA DEL CARMEN	Pacific Bell
1962	Taylor Richard Mrs	Pacific Telephone
1942	Whipple Harold B Irene electn	Los Angeles Directory Co.
1937	SCHWARTZ Albt Mabel uphol	Los Angeles Directory Co.
	Ellis Grace M wid Albt	Los Angeles Directory Co.
	Ellis Beatrice	Los Angeles Directory Co.
1933	Munson Clyde Gladys roofer	Los Angeles Directory Co.
1929	Van Oss Clarence Rose plmbr h	Los Angeles Directory Co.

## 819 E 78TH

<u>Year</u>	<u>Uses</u>	<u>Source</u>
1986	RILEY SHANG	Pacific Bell
1981	RILEY SHANG	Pacific Telephone
1971	Riley Shang	Pacific Telephone
1962	Riley Shayne	Pacific Telephone
1942	Cuccia Josephine wid Michl	Los Angeles Directory Co.
	Cuccia Jas	Los Angeles Directory Co.
1937	Plumleigh Thos M slsmn E I Wallace Co	Los Angeles Directory Co.
1933	DYKES Edgar M Dorothy tirebldr	Los Angeles Directory Co.
1929	WRIGHT Nora Mrs Indywkr r	Los Angeles Directory Co.
	WRIGHT Clyde L Nora h	Los Angeles Directory Co.

## 823 E 78TH

<u>Year</u>	<u>Uses</u>	<u>Source</u>
1981	TOLLIVER ALBERT	Pacific Telephone
1971	Richardson Ervin	Pacific Telephone
1942	JONES Duran D mech	Los Angeles Directory Co.
1937	Orpin Robt M Eunice driver	Los Angeles Directory Co.
1933	Whiteside Avery J Mary rig bldr	Los Angeles Directory Co.
1929	Atwood Wallace Audrey chauf	Los Angeles Directory Co.
	Durham Martha J Mrs	Los Angeles Directory Co.
	HILL K F welder	Los Angeles Directory Co.

## 825 E 78TH

<u>Year</u>	<u>Uses</u>	<u>Source</u>
1986	HUGHES JOHN H	Pacific Bell
1981	HUGHES JOHN H	Pacific Telephone
1971	Lowe Wm J	Pacific Telephone
1962	Moore Vera	Pacific Telephone
1942	JONES Demps N Abbie carp	Los Angeles Directory Co.
1937	EARNEST Richd bkpr Gittleson Bros Inc	Los Angeles Directory Co.
1933	HELM Raymond J Lois carp	Los Angeles Directory Co.

## 827 E 78TH

<u>Year</u>	<u>Uses</u>	<u>Source</u>
1981	WARREN TRAVELLIL	Pacific Telephone
1971	Warren Travellil	Pacific Telephone
1962	Warren Traveilil	Pacific Telephone
1942	Rand Fred L Ellen A shoe repr	Los Angeles Directory Co.
1937	Rand Fred L Ellen A shoe repr	Los Angeles Directory Co.
	Rand Dorothy E typist S FN Bank	Los Angeles Directory Co.
1933	Rand Fred F Ellen A	Los Angeles Directory Co.
1929	ORR Jos H slsmn D S Bread Co	Los Angeles Directory Co.
	WALSH Jas Cath slsmn h	Los Angeles Directory Co.

## 831 E 78TH

<u>Year</u>	<u>Uses</u>	<u>Source</u>
1990	PARKER LUELLA	Pacific Bell
1986	PARKER LUELLA	Pacific Bell
1981	PARKER LUELLA	Pacific Telephone
1971	Parker Luella	Pacific Telephone
1962	Parker Luella	Pacific Telephone

<u>Year</u>	<u>Uses</u>	<u>Source</u>
1942	Gurasich Mary Mrs beauty opr	Los Angeles Directory Co.
1937	Caughhorn Harold Agnes fctywkr	Los Angeles Directory Co.
	Cauthorn Harold R driver	Los Angeles Directory Co.
1933	CUMMINGS Arth L mach	Los Angeles Directory Co.
	De Caro Donald J factywkr	Los Angeles Directory Co.
	De Caro Geo box mkr	Los Angeles Directory Co.
	De Caro Jennie wid Anthony	Los Angeles Directory Co.
	De Caro Laura factywkr	Los Angeles Directory Co.
	De Caro Laura factywkr	Los Angeles Directory Co.
1929	CHAPMAN Jos G barber	Los Angeles Directory Co.

#### 835 E 78TH

<u>Year</u>	<u>Uses</u>	<u>Source</u>
1981	JOHNSON SANDRA	Pacific Telephone
1962	Osborne John M	Pacific Telephone
1942	OSBORNE John M Gertrude oilwkr	Los Angeles Directory Co.
1937	OSBORNE John M Gertrude oilwkr	Los Angeles Directory Co.
	OSBORNE J Omar	Los Angeles Directory Co.
	OSBORNE Helen M	Los Angeles Directory Co.
1933	OSBORNE John M Gertrude oilwkr	Los Angeles Directory Co.
1929	Helfman Florine clk	Los Angeles Directory Co.
	Helfman Alf clk	Los Angeles Directory Co.

## 845 E 78TH

<u>Year</u>	<u>Uses</u>	<u>Source</u>
1990	DARDEN L	Pacific Bell
1986	DARDEN L	Pacific Bell
1942	BRADLEY Una L wid Jas smstrs	Los Angeles Directory Co.

## 847 E 78TH

<u>Year</u>	<u>Uses</u>	<u>Source</u>
1990	MAXWELL YOLANDA	Pacific Bell
	MAXWELL YOLANDA	Pacific Bell
1971	Jones Rosie Lee	Pacific Telephone
1942	Stathatos Mike S Dorthelia elctn	Los Angeles Directory Co.
1937	BRADLEY Una wid J T	Los Angeles Directory Co.
	BRADLEY Jesse J clk	Los Angeles Directory Co.
	BRADLEY Geo D clk	Los Angeles Directory Co.
1933	Nale Hezzie Gladys millmn	Los Angeles Directory Co.

<u>Year</u>	<u>Uses</u>	<u>Source</u>
1929	Linear Wm Bettie meat ctr	Los Angeles Directory Co.
	Linder Wm Bettie lab	Los Angeles Directory Co.

## 849 E 78TH

<u>Year</u>	<u>Uses</u>	<u>Source</u>
1990	PIERCE MILLIE MAE	Pacific Bell
1986	PIERCE MILLIE MAE	Pacific Bell
1981	PIERCE MILLIE MAE	Pacific Telephone
1971	Pierce Millie Mae	Pacific Telephone
1962	Johnson Henry	Pacific Telephone
1942	Barnett Chas L Lillian electn	Los Angeles Directory Co.
1937	MANN Jas R furn fnshr	Los Angeles Directory Co.
	MANN Ola Mrs	Los Angeles Directory Co.
1933	Linder Wm Betty carp	Los Angeles Directory Co.

## 851 E 78TH

<u>Year</u>	<u>Uses</u>	<u>Source</u>
1990	MUNSON JOANN	Pacific Bell
1986	MUNSON JOE ANN	Pacific Bell
1981	MUNSON JOE ANN	Pacific Telephone
1971	Munson Joe Ann	Pacific Telephone
1962	Munson Joe Ann	Pacific Telephone
1942	Mc GUFFIN Robt C Vivian slsmn	Los Angeles Directory Co.
1937	Merrick Jack E Ruth factywkr	Los Angeles Directory Co.
1933	MOORE John hlpr Pac Sign Co	Los Angeles Directory Co.

## 853 E 78TH

<u>Year</u>	<u>Uses</u>	<u>Source</u>
1981	JOHNSON NEAL SR MIN	Pacific Telephone
	FULTZ C L	Pacific Telephone
1942	Lindner Raymond W Annie cbtmkr	Los Angeles Directory Co.
1937	Everett Benj E Mary F driver	Los Angeles Directory Co.

#### 855 E 78TH

<u>Year</u>	<u>Uses</u>	<u>Source</u>
1990	JONES JAYNELL R	Pacific Bell
1986	JONES JAYNELL R	Pacific Bell
1942	ORR Wm G Marion clk	Los Angeles Directory Co.
1937	BENNETT Rupert driver	Los Angeles Directory Co.
	ORR Wm G Marvin M clk	Los Angeles Directory Co.

<u>Year</u>	<u>Uses</u>	<u>Source</u>
1933	Butcher Glenn Glessie chauf	Los Angeles Directory Co.
1929	BRIDGES Laurie uphol	Los Angeles Directory Co.

## 859 E 78TH

<u>Year</u>	<u>Uses</u>	<u>Source</u>
1986	DEWBERRY ANNIE	Pacific Bell
1981	DEWBERRY ANNIE	Pacific Telephone
1971	Jones Nat	Pacific Telephone
1962	Jones Sarah	Pacific Telephone
	Jones Roosevelt	Pacific Telephone
1937	Kent David P Evelyn E driver	Los Angeles Directory Co.
1933	Tisdale Donald C Hazel police	Los Angeles Directory Co.
1929	WALDEN Adolf Josephine cook h	Los Angeles Directory Co.
	PAUL Wm jan	Los Angeles Directory Co.
	PAUL Geo N Ethel chauf	Los Angeles Directory Co.

## 903 E 78TH

<u>Year</u>	<u>Uses</u>	<u>Source</u>
1990	WILKERSON MAGGIE	Pacific Bell
1986	WILKERSON MAGGIE	Pacific Bell
1971	Harden Chris	Pacific Telephone
	Watton Mary	Pacific Telephone
1962	Harden Chris	Pacific Telephone
	Watton Mary	Pacific Telephone
1942	OHern Clifford C Lena slsmn Crook Co	Los Angeles Directory Co.
1937	HOFFMAN Irvin J installer Natl Venetian Blind Co	Los Angeles Directory Co.
1933	Trantham Merle clk	Los Angeles Directory Co.
	Trantham Luther O Bernice bread slicer	Los Angeles Directory Co.
1929	FORREST Harrison D May clk	Los Angeles Directory Co.

## 742 1/2 E 78TH

<u>Year</u>	<u>Uses</u>	<u>Source</u>
1981	TUCKER DOROTHY M	Pacific Telephone

# 745 1/2 E 78TH

<u>Year</u>	<u>Uses</u>	<u>Source</u>
1981	SPARKS DORIS	Pacific Telephone

### 847 1/2 E 78TH

<u>Year</u> <u>Uses</u> <u>Source</u>

1981 JONES ROSIE LEE Pacific Telephone

# **E 78TH ST**

## 701 E 78TH ST

<u>Year</u>	<u>Uses</u>	<u>Source</u>
2006	OJOSEPHsnonne	Haines Company, Inc
1967	Clasper Gracie	Pacific Telephone
1958	Salsberry Jeannette O Mrs	Pacific Telephone

### 703 E 78TH ST

<u>Year</u>	<u>Uses</u>	<u>Source</u>
2006	No Current Listing	Haines Company, Inc
1958	Suessbrich Leona Mrs	Pacific Telephone

#### 706 E 78TH ST

<u>Year</u>	<u>Uses</u>	<u>Source</u>
2006	GARCIA Angel	Haines Company, Inc

## 707 E 78TH ST

<u>Year</u>	<u>Uses</u>	<u>Source</u>
2006	LOPEZ Hetor	Haines Company, Inc
1967	Rosebury John	Pacific Telephone
1958	Franklin Lonnie D	Pacific Telephone

## 710 E 78TH ST

<u>Year</u>	<u>Uses</u>	<u>Source</u>
2006	PEREZGilberto	Haines Company, Inc
	ANGELES Glibeto	Haines Company, Inc

# 711 E 78TH ST

<u>Uses</u>	<u>Source</u>
MORALES Pablo	Haines Company, Inc
Weeks Claude W	Pacific Telephone
	MORALES Pablo

## 714 E 78TH ST

<u>Year</u>	<u>Uses</u>	<u>Source</u>
2006	LORENSITOAansnds	Haines Company, Inc
1958	Stephens Irene Mrs	Pacific Telephone

#### 715 E 78TH ST

<u>Year</u>	<u>Uses</u>	<u>Source</u>

2006 RAMIREZ Salvador Haines Company, Inc

## 718 E 78TH ST

<u>Year</u>	<u>Uses</u>	<u>Source</u>
2006	2 ZUNIGAAlonao	Haines Company, Inc
1958	Banks Henry	Pacific Telephone

#### 719 E 78TH ST

<u>Year</u>	<u>Uses</u>	<u>Source</u>
2006	EURIDEEColeman	Haines Company, Inc
	a COLEMAN Euridee	Haines Company, Inc
1967	Coleman Euridee	Pacific Telephone
1958	Coleman Euridee	Pacific Telephone

### 720 E 78TH ST

<u>Year</u>	<u>Uses</u>	<u>Source</u>
2006	GARCA Elzabeth	Haines Company, Inc
1967	Bell G	Pacific Telephone
1958	Bell G	Pacific Telephone

#### 722 E 78TH ST

<u>Year</u>	<u>Uses</u>	<u>Source</u>
2006	CAMPOS Rosas	Haines Company, Inc
	FUENTESAdan	Haines Company, Inc

# 723 E 78TH ST

<u>Year</u>	<u>Uses</u>	<u>Source</u>
2006	a BENITEZ Fredi	Haines Company, Inc
1967	Jackson Haskell E	Pacific Telephone
1958	Zuniga Wm J	Pacific Telephone

## 724 E 78TH ST

<u> Year</u>	<u>Uses</u>	Source
1967	West Sylvester	Pacific Telephone

### 726 E 78TH ST

<u>Year</u>	<u>Uses</u>	<u>Source</u>
2006	MCDOWELL Dwight	Haines Company, Inc
	A FUENTES Rafael A	Haines Company, Inc
1967	Olivas Menuela	Pacific Telephone

<u>Year</u> <u>Uses</u> <u>Source</u>

1958 Olivas Evaristo Pacific Telephone

727 E 78TH ST

<u>Year</u> <u>Uses</u> <u>Source</u>

2006 TATE Margaret Haines Company, Inc 1967 Hudson L C Pacific Telephone

730 E 78TH ST

<u>Year</u> <u>Uses</u> <u>Source</u>

1967 Morris Donna Ray Pacific Telephone

731 E 78TH ST

<u>Year</u> <u>Uses</u> <u>Source</u>

2006 a SANDERS Ginnefte Haines Company, Inc 1958 Shealey Charlie P Pacific Telephone

734 E 78TH ST

<u>Year</u> <u>Uses</u> <u>Source</u>

2006 JONES Sheila a Haines Company, Inc

1995 Jones Fannie Pacific Bell

1967 Allen Dora A Pacific Telephone
 1958 Allen Homer W Pacific Telephone

735 E 78TH ST

<u>Year</u> <u>Uses</u> <u>Source</u>

2006 PERONA TOMBAR Haines Company, Inc
Phylls Haines Company, Inc
TOMBARHurdey Haines Company, Inc

1967 Adams Rosie Pacific Telephone
Perona Phyllis E Pacific Telephone
Williams Clarence Pacific Telephone

1958 Angelo Jos Pacific Telephone

738 E 78TH ST

1967

Williams Victoria

MEDINA Jse

<u>Year</u> <u>Uses</u> <u>Source</u>

2006 GUZMANJose Haines Company, Inc

Walker Andrew W Pacific Telephone

1958 Walker Addie N Pacific Telephone

4959892-5 Page 56

Pacific Telephone

Haines Company, Inc

#### 739 E 78TH ST

<u>Year</u>	<u>Uses</u>	<u>Source</u>
2006	MARTINEZJose	Haines Company, Inc
1958	Forman Mary	Pacific Telephone

## 742 E 78TH ST

<u>Year</u>	<u>Uses</u>	<u>Source</u>
2006	GAINES Shir	Haines Company, Inc
	GAINES Veronica	Haines Company, Inc
	MEDLOCK Dorothy	Haines Company, Inc
1967	Wooley Wm	Pacific Telephone
1958	Shakesnider Leola	Pacific Telephone
	Whitehead Frank	Pacific Telephone

#### 743 E 78TH ST

<u>Year</u>	<u>Uses</u>	<u>Source</u>
2006	FARJARDO Henry	Haines Company, Inc
	GARCIA Juan o	Haines Company, Inc
1967	Rankins Imogene	Pacific Telephone
1958	Bayard S A	Pacific Telephone

## 745 E 78TH ST

<u> year</u>	<u>Uses</u>	Source
2006	a LOPEZ Uboiio	Haines Company, Inc
1967	Johnson Clyde	Pacific Telephone

## 746 E 78TH ST

<u>Year</u>	<u>Uses</u>	<u>Source</u>
2006	WESTBROOK Robin	Haines Company, Inc
1958	Jacobs Verities	Pacific Telephone

#### 750 E 78TH ST

<u>Year</u>	<u>Uses</u>	<u>Source</u>
2006	MORGAN Seddc	Haines Company, Inc
1958	Garcia Jose	Pacific Telephone
	Garcia Lucy	Pacific Telephone

#### 751 E 78TH ST

<u>Year</u>	<u>Uses</u>	<u>Source</u>
1967	Daniels G J	Pacific Telephone

#### 754 E 78TH ST

<u>Ye</u>	<u>ar</u>	<u>Uses</u>	<u>Source</u>
200	06	GARCIA Guadalupe	Haines Company, Inc
196	67	Garcia Jose Q	Pacific Telephone
19	58	Fuentes Conception	Pacific Telephone
		Fuentes Dolores	Pacific Telephone

## 755 E 78TH ST

<u>Year</u>	<u>Uses</u>	<u>Source</u>
2006	a MITCHELL Herbert	Haines Company, Inc

## 758 E 78TH ST

<u>Year</u>	<u>Uses</u>	<u>Source</u>
2006	a SMITH W 19lam	Haines Company, Inc

#### 759 E 78TH ST

<u>Year</u>	<u>Uses</u>	<u>Source</u>
2006	Karina	Haines Company, Inc
	AMBRIZGuadalupe	Haines Company, Inc
1967	Bertrand Will	Pacific Telephone
1958	Bertrand Will	Pacific Telephone

#### 803 E 78TH ST

<u>Year</u>	<u>Uses</u>	<u>Source</u>
2006	B ROWN Audrey	Haines Company, Inc

# 807 E 78TH ST

<u>Year</u>	<u>Uses</u>	<u>Source</u>
2006	MONROE Anhony	Haines Company, Inc
1958	Kertesz Julia	Pacific Telephone

#### 811 E 78TH ST

<u>Year</u>	<u>Uses</u>	<u>Source</u>
2006	e MEZAJose C	Haines Company, Inc
1967	Davis Ray L	Pacific Telephone
1958	Taylor Richard Mrs	Pacific Telephone

#### 815 E 78TH ST

<u>Year</u>	<u>Uses</u>	<u>Source</u>
2006	GATES Elzabeth	Haines Company, Inc
1958	Perkins Ira	Pacific Telephone
	Gates Robt	Pacific Telephone

#### 819 E 78TH ST

<u>Year</u>	<u>Uses</u>	<u>Source</u>
2006	e LEWIS Bennie C	Haines Company, Inc
1967	Riley Shang	Pacific Telephone
1958	Riley Shayne	Pacific Telephone
000 F 70TH CT		

#### 823 E 78TH ST

<u>Year</u>	<u>Uses</u>	<u>Source</u>
1967	Richardson Ervin	Pacific Telephone
1958	Albritton Beulah	Pacific Telephone

## 825 E 78TH ST

<u>Year</u>	<u>Uses</u>	<u>Source</u>
1967	Lowe Wm J	Pacific Telephone
1958	Jenkins Ethel	Pacific Telephone

### 827 E 78TH ST

<u>Year</u>	<u>Uses</u>	<u>Source</u>
2006	SIMS SCLrfs C	Haines Company, Inc
1967	Warren Travellil	Pacific Telephone
	Warren Milton L	Pacific Telephone
1958	Rand Fred L	Pacific Telephone

### 831 E 78TH ST

<u>Year</u>	<u>Uses</u>	<u>Source</u>
2006	a CAMPOS Samuel	Haines Company, Inc
1967	Parker Luella	Pacific Telephone
1958	Parker Luella	Pacific Telephone

### 833 E 78TH ST

<u>Year</u>	<u>Uses</u>	<u>Source</u>
2006	PEREZ Reyna	Haines Company, Inc

## 835 E 78TH ST

<u>Year</u>	<u>Uses</u>	<u>Source</u>
2006	PEREZJose	Haines Company, Inc
1967	Osborne John M	Pacific Telephone
1958	Osborne John M	Pacific Telephone

# 839 E 78TH ST

<u>Year</u>	<u>Uses</u>	<u>Source</u>
2006	TORRES Jose C	Haines Company, Inc

<u>Year</u>	<u>Uses</u>	<u>Source</u>
1967	Drye Herbert	Pacific Telephone
1958	Porter Bina	Pacific Telephone

## 843 E 78TH ST

<u>Year</u>	<u>Uses</u>	<u>Source</u>
2006	JONES Wide C	Haines Company, Inc
1967	Dial Azalie	Pacific Telephone
1958	Dial F L	Pacific Telephone

## 847 E 78TH ST

<u>Year</u>	<u>Uses</u>	<u>Source</u>
2006	HARRIS Rodney	Haines Company, Inc
1967	Jones Rosie Lee	Pacific Telephone

## 849 E 78TH ST

<u>Year</u>	<u>Uses</u>	<u>Source</u>
1967	Pierce Millie Mae	Pacific Telephone
1958	Johnson Henry	Pacific Telephone

## 851 E 78TH ST

<u>Year</u>	<u>Uses</u>	<u>Source</u>
2006	a PINAOscar	Haines Company, Inc
1967	Munson Joe Ann	Pacific Telephone
1958	Munson Joe Ann	Pacific Telephone

## 852 E 78TH ST

<u>Year</u>	<u>Uses</u>	<u>Source</u>
1958	Ben Vassie Lee	Pacific Telephone

### 853 E 78TH ST

<u>Year</u>	<u>Uses</u>	<u>Source</u>
2006	JOHNSON Lewis	Haines Company, Inc
	QUINTANILIAMyra	Haines Company, Inc

#### 854 E 78TH ST

<u>Year</u>	<u>Uses</u>	<u>Source</u>
1958	Ellis Elma	Pacific Telephone

### 855 E 78TH ST

<u>Year</u>	<u>Uses</u>	<u>Source</u>
2006	RODRIGUEZ Genar	Haines Company, Inc

<u>Year</u> <u>Uses</u> <u>Source</u>

1958 Roundtree Bessie Pacific Telephone

858 E 78TH ST

<u>Year</u> <u>Uses</u> <u>Source</u>

1958 De Gruccio Vincent Pacific Telephone

859 E 78TH ST

<u>Year</u> <u>Uses</u> <u>Source</u>

2006 THOMASArthsr Haines Company, Inc
 1958 Zurita Luis Pacific Telephone

## <u>E 79TH</u>

#### 705 E 79TH

<u>Year</u>	<u>Uses</u>	<u>Source</u>
1990	HUGHEY HELEN J	Pacific Bell
	HUGHEY LONGINO D	Pacific Bell
1986	HUGHEY HELEN J	Pacific Bell
	HUGHEY LONGINO D	Pacific Bell
1981	HELEN J	Pacific Telephone
	LONGINO D	Pacific Telephone
	LONGINO D	Pacific Telephone
1971	Hughey Longino D	Pacific Telephone
1962	Hughey Longino D	Pacific Telephone

### 706 E 79TH

<u>Year</u>	<u>Uses</u>	<u>Source</u>
1990	79TH STREET MKT	Pacific Bell
	BRUMFIELD & SON CONSTRUCTION & BUILDERS	Pacific Bell
1986	79TH STREET MKT	Pacific Bell
1971	Delaneys Mkt	Pacific Telephone
1962	Family Mkt	Pacific Telephone
1942	Cuccia Philip Grace gro	Los Angeles Directory Co.

#### 709 E 79TH

<u>Year</u>	<u>Uses</u>	<u>Source</u>
1990	LOPEZ ROBERTO	Pacific Bell
1986	LOPEZ ROBERTO	Pacific Bell
1981	VAZQUEZ JESUS V	Pacific Telephone
	SMITH CAROL L	Pacific Telephone

<u>Year</u>	<u>Uses</u>	<u>Source</u>
1971	Mayo Del	Pacific Telephone
1962	Sayles Patsy Ruth	Pacific Telephone
1942	Cuccia Ciro Mary	Los Angeles Directory Co.
	Bagline Philip Grace meatctr	Los Angeles Directory Co.
1937	Pirrello Vincent Sarah meatctr	Los Angeles Directory Co.
	Cuccia Ciro gro	Los Angeles Directory Co.
	Baglione Phillip clk	Los Angeles Directory Co.
1933	Cuccia Michl meatctr	Los Angeles Directory Co.
	Cuccia Cerro Mary expmn	Los Angeles Directory Co.
	Cerro Geo clk	Los Angeles Directory Co.
1929	Cuccia Ciro Mary lab	Los Angeles Directory Co.

### 714 E 79TH

<u>Year</u>	<u>Uses</u>	Source
1990	NELSON JEWEL	Pacific Bell
1986	NELSON JEWEL	Pacific Bell
	MOSS LELA M MRS	Pacific Bell
1981	NELSON JEWEL	Pacific Telephone
	MOSS LELA M MRS	Pacific Telephone
1971	Nelson Jewel	Pacific Telephone
	Moss Lela M Mrs	Pacific Telephone
1962	Moss Lela M Mrs	Pacific Telephone
1942	Vienna Gladys mach opr	Los Angeles Directory Co.
	WILLIAMS Mary Mrs	Los Angeles Directory Co.
1937	Derrow Gladys M pkr	Los Angeles Directory Co.
	Vienna Gladys M Mrs	Los Angeles Directory Co.
1933	VIENNA Anthony W Gladys slsmn	Los Angeles Directory Co.
1929	Vienna Anthony Gladys real est h	Los Angeles Directory Co.

# 718 E 79TH

<u>Year</u>	<u>Uses</u>	<u>Source</u>
1990	CONDE JOSE B	Pacific Bell
1981	VAULT AUDREY DORA	Pacific Telephone
1962	Sheets Edna	Pacific Telephone
1942	Michelridge Rose Mrs	Los Angeles Directory Co.
1937	WILLIAMS Tad T Frances mach	Los Angeles Directory Co.
1933	VIENNA Rose Mrs	Los Angeles Directory Co.
	VIENNA Peter	Los Angeles Directory Co.
	VIENNA David rubberwkr	Los Angeles Directory Co.

### 722 E 79TH

<u>Year</u>	<u>Uses</u>	<u>Source</u>
1990	CHAPPEL LUKE	Pacific Bell
1986	CHAPPEL LUKE	Pacific Bell
1981	CHAPPEL LUKE	Pacific Telephone
1971	Chappel Luke	Pacific Telephone
1942	FREY Arth Emma carp	Los Angeles Directory Co.
	SCHWARTZ Edw Jennie driver	Los Angeles Directory Co.
1937	Eitzen David D Rev Amanda pastor Immanuel Mennonite Ch	Los Angeles Directory Co.
1929	Burak Herman slsmn	Los Angeles Directory Co.
	Bupich Irving musician	Los Angeles Directory Co.
	Bupich Jos Rebecca slsmn	Los Angeles Directory Co.

## 724 E 79TH

<u>Year</u>	<u>Uses</u>	<u>Source</u>
1986	KELSAW SONJA	Pacific Bell
1981	KELSAW SONJA	Pacific Telephone
1942	MOORE Geo G Kate A	Los Angeles Directory Co.

#### 727 E 79TH

<u>Year</u>	<u>Uses</u>	<u>Source</u>
1990	RUSSELL EDNA	Pacific Bell
1986	RUSSELL EDNA	Pacific Bell
1981	RUSSELL EDNA	Pacific Telephone
1971	Russell Edna	Pacific Telephone
1962	Russell Edna	Pacific Telephone
1942	SCOTT Paul D Ruth A custodian Pub Sch	Los Angeles Directory Co.
1937	LOPEZ Joaquin Mary truck driver	Los Angeles Directory Co.
1933	ANDERSON Robt T Emma police	Los Angeles Directory Co.

## 730 E 79TH

<u>Year</u>	<u>Uses</u>	<u>Source</u>
1990	MOORE NARCISE	Pacific Bell
1986	MOORE NARCISE	Pacific Bell
1981	MOORE NARCISE	Pacific Telephone
1971	Moore Narcise	Pacific Telephone
1962	Moore Narcise	Pacific Telephone
1942	Male Chas Ethel slsmn	Los Angeles Directory Co.

### 734 E 79TH

<u>Year</u>	<u>Uses</u>	<u>Source</u>
1986	SCHUFFORD WM	Pacific Bell
1981	SCHUFFORD WM	Pacific Telephone
1942	Jaimerena Louis	Los Angeles Directory Co.
	Jaimerena Dolores Mrs	Los Angeles Directory Co.
	Jaimerena Robt whsmn	Los Angeles Directory Co.
1937	Jaimerena Dolores Mrs	Los Angeles Directory Co.
	Jaimerena Louis	Los Angeles Directory Co.
	Jaimerena Robt	Los Angeles Directory Co.
1933	Jaimerena Thosa Dolores butcher	Los Angeles Directory Co.

## 735 E 79TH

<u>Year</u>	<u>Uses</u>	<u>Source</u>
1986	JONES JEFFREY	Pacific Bell
1981	JONES P R	Pacific Telephone
1942	Schroeder Danl D Linda jan	Los Angeles Directory Co.
1937	Lynch Pearl Mrs treas Huron & Stanton Printing Inc	Los Angeles Directory Co.
	Lynch Leonard Pearl	Los Angeles Directory Co.
1933	GREGOR Jesse A Lillian woodwkr	Los Angeles Directory Co.
1929	HAYES Chas U Caroline chauf	Los Angeles Directory Co.

## 740 E 79TH

<u>Year</u>	<u>Uses</u>	<u>Source</u>
1990	BROOKS GARFIELD	Pacific Bell
1971	Adams Chas B	Pacific Telephone
1962	Jackson Al Joe	Pacific Telephone
	Lemons Willis	Pacific Telephone
	Adams Chas B	Pacific Telephone
1942	EDMUNDSON Ross Gertrude	Los Angeles Directory Co.
	FRANKLIN Saml Sylvia	Los Angeles Directory Co.
	MILLER Wm Irene	Los Angeles Directory Co.
	Patereau Floyd shtmtlwkr	Los Angeles Directory Co.
	SMITH Danl Geneva mach	Los Angeles Directory Co.
1937	Everard Helene Mrs	Los Angeles Directory Co.
1933	WILLETT Roy Violet mech	Los Angeles Directory Co.
1929	Mc ARTHUR Ethel Mrs maid	Los Angeles Directory Co.

### 742 E 79TH

<u>Year</u>	<u>Uses</u>	<u>Source</u>
1990	DUMAS JOE BEN	Pacific Bell
	MILLER HENRIETTA	Pacific Bell
	PENN JOHN	Pacific Bell
1986	DUMAS JOE BEN	Pacific Bell
	MILLER HENRIETTA	Pacific Bell
	PENN JOHN	Pacific Bell
1981	JOHNSON JULIA L	Pacific Telephone
	PENN JOHN	Pacific Telephone
1971	Pennsylvania John	Pacific Telephone
1962	Yates Eva N	Pacific Telephone
	Batiste Columbus D	Pacific Telephone
1942	Shipley Chas E Lillian	Los Angeles Directory Co.
1937	HOFFMAN Frank Edna mach	Los Angeles Directory Co.
1933	HOLMES Bert H Amy dairywkr	Los Angeles Directory Co.
1929	GERRARD Lester H Thelma firemn LAFD	Los Angeles Directory Co.

## 743 E 79TH

<u>Year</u>	<u>Uses</u>	<u>Source</u>
1962	Williams John H	Pacific Telephone
1942	Mc KENZIE Frank S Edna baker	Los Angeles Directory Co.
	Mc KENZIE Glenn E USA	Los Angeles Directory Co.

# 747 E 79TH

<u>Year</u>	<u>Uses</u>	<u>Source</u>
1990	LAMPLEY JAS	Pacific Bell
1986	LAMPLEY JAS	Pacific Bell
1981	LAMPLEY JAS	Pacific Telephone
1971	Lampley Jas	Pacific Telephone
1962	Lampley Jas	Pacific Telephone
	Lampley Artemease	Pacific Telephone
1942	Bescos Clarence P	Los Angeles Directory Co.
1937	Bescos Julius serv sta atdt	Los Angeles Directory Co.
	Bescos Egnecio Baltasro meatctr	Los Angeles Directory Co.
1933	Bescos Julio	Los Angeles Directory Co.
	Bescos Jos P br mgr Standard Stations Inc	Los Angeles Directory Co.
	Bescos Ignacio Bladaseras lab	Los Angeles Directory Co.
1929	Bescos Jos P slsmn S O Co	Los Angeles Directory Co.

<u>Year</u>	<u>Uses</u>	<u>Source</u>
1929	Bescos Ignacio Baltacero meat pkr	Los Angeles Directory Co.
	Bescos Frank clk	Los Angeles Directory Co.

# 750 E 79TH

<u>Year</u>	<u>Uses</u>	<u>Source</u>
1962	Moore Gerald	Pacific Telephone

## 754 E 79TH

<u>Year</u>	<u>Uses</u>	Source
1990	MYRICK A M	Pacific Bell
1962	Jones Arthur L	Pacific Telephone
1942	Alberts Louis Minnie baker	Los Angeles Directory Co.
1937	CONNELLY Cleo Helen	Los Angeles Directory Co.
1933	Kublick Fred Lydia	Los Angeles Directory Co.

## 756 E 79TH

<u>Year</u>	<u>Uses</u>	<u>Source</u>
1990	BURTON BENNIE L	Pacific Bell
1986	BURTON BENNIE L	Pacific Bell
1981	BURTON BONNIE L	Pacific Telephone
1962	Harrison U J	Pacific Telephone
	Foster Rose Lee	Pacific Telephone
1942	Schroeder Orlando USA	Los Angeles Directory Co.
	Schroeder Eva Mrs	Los Angeles Directory Co.
	MOSS Robt Jane lab	Los Angeles Directory Co.
	Salerno Andw A lab City Eng	Los Angeles Directory Co.
	Schroeder Dorothy	Los Angeles Directory Co.
1937	Theriot Howard J Janet clk	Los Angeles Directory Co.
1933	MELLEN Gertrude E sten	Los Angeles Directory Co.
	Skidmore Fred C Augusta millmn	Los Angeles Directory Co.
	Herskowitz Geo I Mollie creditmn Columbia Outfitting Co	Los Angeles Directory Co.

### 758 E 79TH

<u>Year</u>	<u>Uses</u>	<u>Source</u>
1990	SNAPPY FOOD MARKET	Pacific Bell
1971	Wilson Earl Jr	Pacific Telephone
	Micheal Angelean M	Pacific Telephone
	A & G Cleaners	Pacific Telephone
1962	Delaney A G groc	Pacific Telephone

<u>Year</u>	<u>Uses</u>	<u>Source</u>
1942	ROBERSON Paul E Caroline gro	Los Angeles Directory Co.
1937	Vokey Eliz Mrs	Los Angeles Directory Co.
	Matthes Jessie Mrs gro	Los Angeles Directory Co.
1933	MERIWETHER Irene M Mrs clk	Los Angeles Directory Co.
	Matthes Henry C gas sta atdt	Los Angeles Directory Co.
	Matthes Carl coffee pkr	Los Angeles Directory Co.
	Arzt Juliana wid Fred gro	Los Angeles Directory Co.
1929	Merriwether Irene M clk	Los Angeles Directory Co.
	Matthes Henry C clk	Los Angeles Directory Co.
	ARZT Julia Mrs gro	Los Angeles Directory Co.
	ARZT Fred	Los Angeles Directory Co.

### 812 E 79TH

<u>Year</u>	<u>Uses</u>	<u>Source</u>
1986	SIMMONS MICHELLE	Pacific Bell
1971	Combs Willie I	Pacific Telephone

## 814 E 79TH

<u>Year</u>	<u>Uses</u>	<u>Source</u>
1981	CASTLE MARGARET	Pacific Telephone
1971	New Life Maintenance	Pacific Telephone
1942	Delhausey Roy driver	Los Angeles Directory Co.
	Delhausey Lily wid Arch	Los Angeles Directory Co.
	Delhausey John Ibrwkr	Los Angeles Directory Co.
1937	Delahousay John Ibrmn	Los Angeles Directory Co.
	Delahousay Lester Ibrmn	Los Angeles Directory Co.
1933	Delahousaye Archie Lillie lab	Los Angeles Directory Co.
1929	Delahoussaye Achille W mill hd	Los Angeles Directory Co.

## 818 E 79TH

<u>Year</u>	<u>Uses</u>	<u>Source</u>
1990	JAUBERT LORENA	Pacific Bell
1986	JAUBERT LORENA	Pacific Bell
1981	JAUBERT LORENA	Pacific Telephone
1971	Jaubert Lorena	Pacific Telephone
1962	Jaubert Lorena	Pacific Telephone
1937	Riggio Blanche bndrywkr	Los Angeles Directory Co.
1933	Renzi Morie tailor	Los Angeles Directory Co.
	Renzi Adolf Celia shoe repr	Los Angeles Directory Co.

<u>Year</u>	<u>Uses</u>	<u>Source</u>
1929	KING Earl G Indymn	Los Angeles Directory Co.
	KING Willis E appr	Los Angeles Directory Co.
	KING Ruth	Los Angeles Directory Co.

### 822 E 79TH

<u>Year</u>	<u>Uses</u>	<u>Source</u>
1990	HILL LOUIS A	Pacific Bell
1986	HILL LOUIS A	Pacific Bell
1981	HILL LOUIS A	Pacific Telephone
1971	Hill Louis A	Pacific Telephone
1962	Hill Louis A	Pacific Telephone
1942	MOORE Geo G jr Jean M paper ctr	Los Angeles Directory Co.
1937	MOORE Geo J ir Gene prsmn H A Miller Co	Los Angeles Directory Co.
1933	MOORE Gene M Mrs waiter	Los Angeles Directory Co.
	MOORE Geo G jr Gene prsmn	Los Angeles Directory Co.
1929	MOORE Geo printer	Los Angeles Directory Co.

# 824 E 79TH

<u>Year</u>	<u>Uses</u>	<u>Source</u>
1986	WRIGHT WILLIE	Pacific Bell
1962	Champ Estelle	Pacific Telephone
	Washington Dearest	Pacific Telephone
1937	MOORE Geo G Kath restrwkr	Los Angeles Directory Co.
1933	MOORE Geo G Kate carp	Los Angeles Directory Co.

### 826 E 79TH

<u>Year</u>	<u>Uses</u>	<u>Source</u>
1981	WILLIAMS ELVIRA	Pacific Telephone
1962	Tottenham Ola Mae	Pacific Telephone
1942	OWENS Robt Mildred slsmn	Los Angeles Directory Co.
	JENSON Kenneth Marguerite mach opl	Los Angeles Directory Co.
1937	WILSON Dell C Dorothy clk	Los Angeles Directory Co.
	Goldberg Sol Marie meatctr	Los Angeles Directory Co.
1933	KING Margt L	Los Angeles Directory Co.
	KING Earl G slsmn	Los Angeles Directory Co.

## 828 E 79TH

<u>Year</u>	<u>Uses</u>	<u>Source</u>
1990	LEE DOROTHY M	Pacific Bell

<u>Year</u>	<u>Uses</u>	Source
1990	LEE JAMES E REV	Pacific Bell
1986	JONES HARRY	Pacific Bell
1981	LANE JOHN	Pacific Telephone
1971	Washington Roosevelt E	Pacific Telephone
	Simonet Odelia	Pacific Telephone
1962	Evans David	Pacific Telephone
	Todd Irene	Pacific Telephone
1942	JOHNSON Alf S driver	Los Angeles Directory Co.
	JOHNSON Arth R lab	Los Angeles Directory Co.
	JOHNSON Swen A Sophie	Los Angeles Directory Co.
	JOHNSON Swen A Sophie	Los Angeles Directory Co.
1937	ANDERSON Ront crmrywkr	Los Angeles Directory Co.
	ANDERSON Wm pkr	Los Angeles Directory Co.
	Maxwell Edison pkr	Los Angeles Directory Co.
1933	BERG Nathan Fannie uphol	Los Angeles Directory Co.

## 830 E 79TH

<u>Year</u>	<u>Uses</u>	<u>Source</u>
1981	DELGADO JOSE	Pacific Telephone
1962	Mc Knight David Jr	Pacific Telephone
	Auzenne Ervin	Pacific Telephone

# 832 E 79TH

<u>Year</u>	<u>Uses</u>	<u>Source</u>
1981	DELGADO MANUEL	Pacific Telephone

### 836 E 79TH

<u>Year</u>	<u>Uses</u>	<u>Source</u>
1981	RELIFORD A JUDGE	Pacific Telephone
1971	Williams Clementine	Pacific Telephone
1962	Williams Clementine	Pacific Telephone

# 840 E 79TH

<u>Year</u>	<u>Uses</u>	<u>Source</u>
1990	TURNER ALMA	Pacific Bell
1986	TURNER ALMA	Pacific Bell
1981	TURNER ALMA	Pacific Telephone
1971	Turner Alma	Pacific Telephone
1962	Turner Alma	Pacific Telephone

### 842 E 79TH

<u>Year</u>	<u>Uses</u>	<u>Source</u>
1981	CRAWFORD MARY L	Pacific Telephone
1971	Allbritton Barbara	Pacific Telephone
1962	Ward Oliver M	Pacific Telephone
1942	Prancevic Jos USA	Los Angeles Directory Co.
	Prancevic Robt	Los Angeles Directory Co.
	Prancevic Eva Mrs jan	Los Angeles Directory Co.
	Prancevic Geo clk	Los Angeles Directory Co.
1937	Prancevic Robt lab	Los Angeles Directory Co.
	Prancevic Eva Mrs	Los Angeles Directory Co.
1933	Prancevic John Eva	Los Angeles Directory Co.
1929	Prancevich John Eva lab h	Los Angeles Directory Co.

## 844 E 79TH

<u>Year</u>	<u>Uses</u>	<u>Source</u>
1990	WARD JOE	Pacific Bell
1986	WARD JOE	Pacific Bell
1981	WARD JOE	Pacific Telephone
1971	Ward Joe	Pacific Telephone
1924	MOORE Lewis H auto mech r	Los Angeles Directory Co.

# 848 E 79TH

<u>Year</u>	<u>Uses</u>	Source
1986	BENDAW HEROLD JR	Pacific Bell
1981	BENDAW HEROLD JR	Pacific Telephone
1971	Bendaw Herold Jr	Pacific Telephone
1962	Bendaw Herold Jr	Pacific Telephone
1942	Brenny John W carp	Los Angeles Directory Co.

### 856 E 79TH

<u>Year</u>	<u>Uses</u>	<u>Source</u>
1990	DUNBAR EMMA ADAMS	Pacific Bell
1986	BENJAMIN THEA S	Pacific Bell
1981	JACKSON JOHN	Pacific Telephone
1971	Walker Wm J	Pacific Telephone
1942	BUTTERBAUGH V Leslie USA	Los Angeles Directory Co.
	BUTTERBAUGH Vernon L rubberwkr	Los Angeles Directory Co.
1937	BUTTERBAUGH Vernon L Ella C	Los Angeles Directory Co.
1933	Butterbaugh Vernon L Ella rubberwkr	Los Angeles Directory Co.

#### 902 E 79TH

<u>Year</u>	<u>Uses</u>	<u>Source</u>
-------------	-------------	---------------

1981 TAYLOR WILLIE JEAN Pacific Telephone
 1962 Brady Beulah Mrs Pacific Telephone

740 1/2 E 79TH

YearUsesSource1990DUNCAN JAMES JRPacific Bell

740 1/4 E 79TH

YearUsesSource1986REDMOND RICHARD DAVIDPacific Bell

756 1/2 E 79TH

YearUsesSource1990WINTERS LINDAPacific Bell1986WINTERS LINDAPacific Bell1981WINTERS LINDAPacific Telephone

806 1/2 E 79TH

<u>Year</u> <u>Uses</u> <u>Source</u>

1981 LOVE PEARLIE B Pacific Telephone

826 1/2 E 79TH

YearUsesSource1990HILL LOUIS APacific Bell

832 1/2 E 79TH

YearUsesSource1990QUINTERO MARIAPacific Bell

900 1/2 E 79TH

YearUsesSource1986REEVES ROBT PPacific Bell1981REEVES ROBT PPacific Telephone

902 1/2 E 79TH

<u>Year</u> <u>Uses</u> <u>Source</u>

1981 CURVIE Pacific Telephone

# **E 79TH ST**

#### 705 E 79TH ST

<u>Year</u>	<u>Uses</u>	<u>Source</u>
2006	HUGHEYLongino D	Haines Company, Inc
	HUGHEY Helen J	Haines Company, Inc
1995	Hughey Helen J	Pacific Bell
1967	Hughey Longino D	Pacific Telephone
1958	Hughey Longino D	Pacific Telephone

# 706 E 79TH ST

<u>Year</u>	<u>Uses</u>	<u>Source</u>
2006	COMPANY	Haines Company, Inc
	CONSTRUCTION	Haines Company, Inc
	BIGB	Haines Company, Inc
1967	Family Mkt	Pacific Telephone
	Family Mkt	Pacific Telephone
1958	Family Mkt	Pacific Telephone

## 709 E 79TH ST

<u>Year</u>	<u>Uses</u>	<u>Source</u>
2006	Patida	Haines Company, Inc
	VALLEMONROY	Haines Company, Inc
	PINEDAAntonla E	Haines Company, Inc
	JAVIER Joel	Haines Company, Inc
	Johanna L	Haines Company, Inc
	HERNANDEZ	Haines Company, Inc
	GONZALEZ Mlma	Haines Company, Inc
	GARCIA Ignado	Haines Company, Inc
	ANDRADEAPaulo	Haines Company, Inc
	APARTMENTS	Haines Company, Inc
1967	Gibson Leon Sr	Pacific Telephone
	Walker Reginald R	Pacific Telephone
1958	Massengale Herbert	Pacific Telephone

# 710 E 79TH ST

<u>Year</u>	<u>Uses</u>	<u>Source</u>
2006	MARTINEZAndres	Haines Company, Inc
	AMAYA Marta	Haines Company, Inc
	Guadalupe	Haines Company, Inc

<u>Year</u>	<u>Uses</u>	<u>Source</u>
2006	BOJORQUE	Haines Company, Inc
1967	Theus Irene	Pacific Telephone
1958	Theus Irene	Pacific Telephone

### 714 E 79TH ST

<u>Year</u>	<u>Uses</u>	<u>Source</u>
2006	ESTRADADaniel GAMEZVERDUGO	Haines Company, Inc
	Ruben	Haines Company, Inc
	GOMEZ Blanca Rosa	Haines Company, Inc
1967	Nelson Jewel	Pacific Telephone
	Moss Leia M Mrs	Pacific Telephone
1958	Nelson Jewel	Pacific Telephone

# 718 E 79TH ST

<u>Year</u>	<u>Uses</u>	<u>Source</u>
2006	a CONDEJose B	Haines Company, Inc
1967	Beck Earnestine	Pacific Telephone
1958	Sheets Edna	Pacific Telephone

# 719 E 79TH ST

<u>Year</u>	<u>Uses</u>	<u>Source</u>
2006	LAIRLashanda	Haines Company, Inc
1967	McCullouch Earlenfe	Pacific Telephone
	Taylor Charlie	Pacific Telephone
	Wilson Charlie C	Pacific Telephone
1958	Person Wm	Pacific Telephone
	Taylor Charlie	Pacific Telephone

# 722 E 79TH ST

<u>Year</u>	<u>Uses</u>	<u>Source</u>
2006	CLARICE Chappel	Haines Company, Inc
	CHAPPELWendy	Haines Company, Inc
1967	Chappel Luke	Pacific Telephone
1958	Warren Ivory	Pacific Telephone

# 723 E 79TH ST

<u>Year</u>	<u>Uses</u>	<u>Source</u>
2006	MEDINAJose	Haines Company, Inc
1967	Thomas Minnie T	Pacific Telephone
	Thomas Geo	Pacific Telephone

<u>Year</u> <u>Uses</u> <u>Source</u>

1958 Du Bois R W Pacific Telephone

724 E 79TH ST

<u>Year</u> <u>Uses</u> <u>Source</u>

2006 No Current Listing Haines Company, Inc

726 E 79TH ST

<u>Year</u> <u>Uses</u> <u>Source</u>

2006 TOWNSEL Jewel Haines Company, Inc

727 E 79TH ST

<u>Year</u> <u>Uses</u> <u>Source</u>

2006 RUSSELL Edna Haines Company, Inc 1967 Russell Edna Pacific Telephone

730 E 79TH ST

<u>Year</u> <u>Uses</u> <u>Source</u>

2006 a MOORE Unkaton Haines Company, Inc

1995 Moore Narcise Pacific Bell

1967 Moore Narcise Pacific Telephone
 1958 Moore Narcise Pacific Telephone

731 E 79TH ST

<u>Year</u> <u>Uses</u> <u>Source</u>

1958 Maaxey E B Pacific Telephone

734 E 79TH ST

<u>Year</u> <u>Uses</u> <u>Source</u>

2006 MORGAN Antolnatte Haines Company, Inc

E 79th St

735 E 79th St

<u>Year</u> <u>Uses</u> <u>Source</u>

2014 DOROTHY R JONES EDR Digital Archive
2010 DOROTHY R JONES EDR Digital Archive

# **E 79TH ST**

#### 738 E 79TH ST

<u>Year</u>	<u>Uses</u>	<u>Source</u>
2006	NEALAlton	Haines Company, Inc
1967	Ellis Robt	Pacific Telephone
	Laffitte Henry Jas	Pacific Telephone
1958	Pierce Lee	Pacific Telephone

### 739 E 79TH ST

<u>Year</u>	<u>Uses</u>	<u>Source</u>
2006	a LOPEZ Ramon	Haines Company, Inc
1967	Banks Arqullia	Pacific Telephone
1958	Armour Janet Mrs	Pacific Telephone

## 740 E 79TH ST

<u>Year</u>	<u>Uses</u>	<u>Source</u>
2006	LOFTON Robert L	Haines Company, Inc
1967	Adams Chas B	Pacific Telephone
1958	Murphy Otis	Pacific Telephone
	Adams Chas B	Pacific Telephone

# 742 E 79TH ST

<u>Year</u>	<u>Uses</u>	<u>Source</u>
1967	Pennsylvania John	Pacific Telephone

# 743 E 79TH ST

<u>Year</u>	<u>Uses</u>	<u>Source</u>
2006	BERMUDEZ VIvan V	Haines Company, Inc
	CONTRERAS Ruben	Haines Company, Inc
1967	Williams John H	Pacific Telephone
1958	Williams John H	Pacific Telephone

## 746 E 79TH ST

<u>Year</u>	<u>Uses</u>	<u>Source</u>
2006	a LUSTER Lavon	Haines Company, Inc
1967	Brown Minnie Taylor	Pacific Telephone
1958	Brown Minnie Taylor	Pacific Telephone

#### 747 E 79TH ST

<u>Year</u>	<u>Uses</u>	<u>Source</u>
2006	a SALAZAR Laura	Haines Company, Inc
1967	Lampley Jas	Pacific Telephone
1958	Bescos B Mrs	Pacific Telephone

## 750 E 79TH ST

<u>Year</u>	<u>Uses</u>	<u>Source</u>
1958	Atmore Cubie	Pacific Telephone
	Thomas Cleveland	Pacific Telephone

## 751 E 79TH ST

<u>Year</u>	<u>Uses</u>	<u>Source</u>
2006	a GARCIA Bealcz	Haines Company, Inc
1967	Bradford John	Pacific Telephone
1958	Atkins Harry M	Pacific Telephone

### 752 E 79TH ST

<u>Year</u>	<u>Uses</u>	<u>Source</u>
1958	Fabv Robt	Pacific Telephone

## 754 E 79TH ST

<u>Year</u>	<u>Uses</u>	<u>Source</u>
1967	Jones Arthur Lee	Pacific Telephone

## 755 E 79TH ST

<u>Year</u>	<u>Uses</u>	<u>Source</u>
2006	a EVANS Ike	Haines Company, Inc

## 756 E 79TH ST

<u>Year</u>	<u>Uses</u>	<u>Source</u>
1995	Winters Linda	Pacific Bell
1967	Harrison U J	Pacific Telephone
1958	Harrison U J	Pacific Telephone

## **E 79th St**

## 758 E 79th St

<u>Year</u>	<u>Uses</u>	<u>Source</u>
2014	MATEOS MINI MARKET	EDR Digital Archive
2010	LA ESTRELLITA MINI MARKET	EDR Digital Archive
	MATEOS MINI MARKET	EDR Digital Archive

# **E 79TH ST**

#### 758 E 79TH ST

<u>Year</u>	<u>Uses</u>	<u>Source</u>
2006	MARKET	Haines Company, Inc
	LA ESTRELLITA MINI	Haines Company, Inc
1967	Delaneys Mkt	Pacific Telephone
	Micheal Angelean M	Pacific Telephone
	Wilson Earl Jr	Pacific Telephone
1958	Dominguez Antonio	Pacific Telephone

## 806 E 79TH ST

<u>Year</u>	<u>Uses</u>	<u>Source</u>
2006	JOHN NIcole	Haines Company, Inc
1967	Love Pearlie B	Pacific Telephone
1958	Greene Gertrude	Pacific Telephone

### 808 E 79TH ST

<u>Year</u>	<u>Uses</u>	<u>Source</u>
2006	ALVAREZNIIe	Haines Company, Inc
	A COLLINS Sandra	Haines Company, Inc
	WILLIAMSJaqullla	Haines Company, Inc
	/0 GONSALEZ Susle	Haines Company, Inc
1958	Madison Betty	Pacific Telephone
	Allen Geraldine	Pacific Telephone

### 810 E 79TH ST

<u>Year</u>	<u>Uses</u>	<u>Source</u>
2006	LEEJeane Ow	Haines Company, Inc
	GALAZCarol	Haines Company, Inc
1958	Hegler Jas E	Pacific Telephone
	Douglas Jimmy	Pacific Telephone
	Hegler Irene	Pacific Telephone

## 812 E 79TH ST

<u>Year</u>	<u>Uses</u>	<u>Source</u>
1958	Sterling Oleva	Pacific Telephone

## 814 E 79TH ST

<u>Year</u>	<u>Uses</u>	<u>Source</u>
2006	OCHOA Sergio C	Haines Company, Inc

<u>Year</u>	<u>Uses</u>	<u>Source</u>
2006	TORRES Jose	Haines Company, Inc
	MARTINEZAIIAda	Haines Company, Inc
	Saucedo	Haines Company, Inc
	CARRILLO Maria	Haines Company, Inc
818 E 79TH ST		

### 8

<u>Year</u>	<u>Uses</u>	<u>Source</u>
2006	LUCERO Fidel	Haines Company, Inc
1967	Jaubert Lorena	Pacific Telephone
1958	Jaubert Lorena	Pacific Telephone

#### 822 E 79TH ST

<u>Year</u>	<u>Uses</u>	<u>Source</u>
2006	RUIZ Marta	Haines Company, Inc
	RODRIGUEZJose L	Haines Company, Inc
1967	Hill Louis A	Pacific Telephone
1958	Moore Gene M Mrs	Pacific Telephone

## 824 E 79TH ST

<u>Year</u>	<u>Uses</u>	<u>Source</u>
2006	MARTINEZ Imelda	Haines Company, Inc

## 826 E 79TH ST

<u>Year</u>	<u>Uses</u>	<u>Source</u>
2006	RUIZMonica	Haines Company, Inc
	/2 FINAL Rodolfo	Haines Company, Inc
1967	Tottenham Ola Mae	Pacific Telephone
1958	Smith Arlee B	Pacific Telephone

# 828 E 79TH ST

<u>Year</u>	<u>Uses</u>	<u>Source</u>
2006	2 ROMERO Joshua G	Haines Company, Inc
1958	Moy Jos B	Pacific Telephone
	Burleson Ruby	Pacific Telephone

## 830 E 79TH ST

<u>Year</u>	<u>Uses</u>	<u>Source</u>
2006	ORTEGA Maria	Haines Company, Inc
1967	James Shirley	Pacific Telephone
1958	Taylor Ruby Jewel	Pacific Telephone

Page 78 4959892-5

### 832 E 79TH ST

<u>Year</u>	<u>Uses</u>	<u>Source</u>
2006	TORRES Trin Idad	Haines Company, Inc
1967	Booker Annie	Pacific Telephone

## 836 E 79TH ST

<u>Year</u>	<u>Uses</u>	<u>Source</u>
2006	AVILESAna	Haines Company, Inc
	ESPARZA Marto	Haines Company, Inc
1967	Williams Clementine	Pacific Telephone
1958	Williams Clementine	Pacific Telephone

# 840 E 79TH ST

<u>Year</u>	<u>Uses</u>	<u>Source</u>
2006	DE La Cruz Rogello	Haines Company, Inc
	MONJE Rosa	Haines Company, Inc
1967	Smith Geo P	Pacific Telephone
	Turner Alma	Pacific Telephone
1958	Turner Alma	Pacific Telephone

# 842 E 79TH ST

<u>Year</u>	<u>Uses</u>	<u>Source</u>
2006	BLAKE Miguel	Haines Company, Inc
1958	Ward Oliver M	Pacific Telephone

## 844 E 79TH ST

<u>Year</u>	<u>Uses</u>	<u>Source</u>
2006	ARCE Carmen	Haines Company, Inc
	PAYAN Gdsdda	Haines Company, Inc
1967	Pleasant Cleopatra H	Pacific Telephone
	Hicks Pamela	Pacific Telephone

# 848 E 79TH ST

<u>Year</u>	<u>Uses</u>	<u>Source</u>
2006	CHAVEZ Gabrela	Haines Company, Inc
	a BOBADILLA Gabriel	Haines Company, Inc
	ACOSTA Jorge	Haines Company, Inc
1958	Bendaw Herold Jr	Pacific Telephone

#### 850 E 79TH ST

<u>Year</u>	<u>Uses</u>	<u>Source</u>

2006 RODRIGUEZA ma Haines Company, Inc GONZALEZ Mardn Haines Company, Inc

1967 Davis Sharon Y Pacific Telephone

854 E 79TH ST

<u>Year</u> <u>Uses</u> <u>Source</u>

2006 CAPITALCABCO Haines Company, Inc

856 E 79TH ST

<u>Year</u> <u>Uses</u> <u>Source</u>

ZAPATAJose
 Haines Company, Inc
 Walker Wm J
 Pacific Telephone

900 E 79TH ST

<u>Year</u> <u>Uses</u> <u>Source</u>

1967 Johnson C D Pacific Telephone
Jones Mattie Pacific Telephone
Siplin David A Pacific Telephone

1958 Snell Opal Pacific Telephone

903 E 79TH ST

<u>Year</u> <u>Uses</u> <u>Source</u>

2006 WILLIAMS Caesar Haines Company, Inc

E 79th St

918 E 79th St

<u>Year</u> <u>Uses</u> <u>Source</u>

2010 BEVERLEES HOUSE FOR YOUTH EDR Digital Archive

E 80TH

750 E 80TH

<u>Year</u>	<u>Uses</u>	<u>Source</u>
1990	HERNANDEZ TEOFILO	Pacific Bell
1986	SAMPSON CHAS MRS	Pacific Bell
1981	SAMPSON CHAS MRS	Pacific Telephone
1971	Sampson Chas Mrs	Pacific Telephone
1962	Sampson Chas Mrs	Pacific Telephone

<u>Year</u>	<u>Uses</u>	<u>Source</u>
1942	CRAWFORD Thelma ofc sec Alex Lewis	Los Angeles Directory Co.
	Crawford Dian	Los Angeles Directory Co.
	CRAWFORD Morris emp SP Co	Los Angeles Directory Co.
	CRAWFORD Howard S Thelma B driver	Los Angeles Directory Co.
1937	CRAWFORD Howard S Thelma chauf	Los Angeles Directory Co.
	SMITH Leonard J Dorothy dispr Ry Exp Agcy	Los Angeles Directory Co.
1933	CRAWFORD Howard S Thelma chauf	Los Angeles Directory Co.
1929	WALLEN Herman H Lucille auto mech h	Los Angeles Directory Co.

### 751 E 80TH

<u>Year</u>	<u>Uses</u>	<u>Source</u>
1986	STEWART LEWIS E	Pacific Bell
1981	STEWART EDDYLEW M	Pacific Telephone
1971	Stewart Lewis E	Pacific Telephone
1962	Stewart Lewis E	Pacific Telephone
1942	Fougnier Victor E Harriett rubberwkr	Los Angeles Directory Co.
1933	SHAW Jas Eliz mldr	Los Angeles Directory Co.
	SHAW Margt clk	Los Angeles Directory Co.
1929	CRAIN Wm shtmtlwkr	Los Angeles Directory Co.
	Stringam Elbert E shtmtlwkr r	Los Angeles Directory Co.
	SHELTON Eleanor factywkr r	Los Angeles Directory Co.

## 752 E 80TH

<u>Year</u>	<u>Uses</u>	<u>Source</u>
1986	STUART GENE	Pacific Bell
1971	Pouncy L D	Pacific Telephone
1942	Lapley Bertie E Mrs	Los Angeles Directory Co.
1929	WALLEN Benton L Cleo pipemn h	Los Angeles Directory Co.

## 754 E 80TH

<u>Year</u>	<u>Uses</u>	<u>Source</u>
1990	WILLIAMS HARRIET	Pacific Bell
1986	WILLIAMS HARRIET	Pacific Bell
1981	WILLIAMS HARRIET	Pacific Telephone
1971	Williams Harriet	Pacific Telephone
1962	Williams Harriet	Pacific Telephone
1942	Mohill A rlene sten	Los Angeles Directory Co.
	Mohill Jos Ruth meat ctr	Los Angeles Directory Co.
	Mohill Madeline clk	Los Angeles Directory Co.

### 802 E 80TH

<u>Year</u>	<u>Uses</u>	<u>Source</u>
1986	THOMPSON MARY	Pacific Bell
	THOMPSON MARY B	Pacific Bell
1981	THOMPSON MARY B	Pacific Telephone
1942	Maupin Betty J sten	Los Angeles Directory Co.
	Maupin Jas A Gladys pntr	Los Angeles Directory Co.
1937	JACKSON Mary A Mrs	Los Angeles Directory Co.
	JACOBSON Dora	Los Angeles Directory Co.
	JACOBSON Joe B lab	Los Angeles Directory Co.
	PRATT Mathoni M Ruth firemn LAFD	Los Angeles Directory Co.
1933	JOHNSON Clifford Lillian stockmn	Los Angeles Directory Co.
1929	ROSS Wm R Lillian mot pict opr r	Los Angeles Directory Co.
	ROSS Lillian br mgr WUTCo r	Los Angeles Directory Co.

## 806 E 80TH

<u>Year</u>	<u>Uses</u>	<u>Source</u>
1990	JONES LEROY	Pacific Bell
1986	JONES LEROY	Pacific Bell
1981	JONES LEROY	Pacific Telephone
1971	Jones Leroy	Pacific Telephone
1962	Jones Leroy	Pacific Telephone
1942	MILLER Frances A smstrs	Los Angeles Directory Co.
	MILLER Frank Frances	Los Angeles Directory Co.
1937	SHEPHERD Clarence Emma	Los Angeles Directory Co.
1933	HALLOWELL Dorothy I clk	Los Angeles Directory Co.
	Hollowell Dorothy clk	Los Angeles Directory Co.
	Kienholz H Allan clk	Los Angeles Directory Co.
1929	HALLOWELL Alice wid W M	Los Angeles Directory Co.

## 810 E 80TH

<u>Year</u>	<u>Uses</u>	<u>Source</u>
1981	MELENDEZ RAMONA	Pacific Telephone
1962	Kimes Carl E	Pacific Telephone
1942	ENGLE Edw A Matilda carp	Los Angeles Directory Co.
1937	ENGLE Edw Maulda steelwkr	Los Angeles Directory Co.
1933	Huck Joyce L nurse	Los Angeles Directory Co.
1929	Huck Edgar W Edith M wtchmn Harbor Dept	Los Angeles Directory Co.

### 811 E 80TH

<u>Year</u>	<u>Uses</u>	<u>Source</u>
1971	Williams Jimmie L	Pacific Telephone
1962	Harris Alfred L	Pacific Telephone
1942	Newton Albt driver	Los Angeles Directory Co.
	NEWTON Edw mech	Los Angeles Directory Co.
	NEWTON Effie wid Wm	Los Angeles Directory Co.
	NEWTON Ruth sten	Los Angeles Directory Co.
1937	Slocum Mertie Mrs	Los Angeles Directory Co.
	Mc Ilwain Jas H Mabel mot pict opr	Los Angeles Directory Co.
1933	Betsworth Earl L Kath slsmn	Los Angeles Directory Co.
	LEWIS Harry engr	Los Angeles Directory Co.

### 819 E 80TH

<u>Year</u>	<u>Uses</u>	<u>Source</u>
1990	GODLEY SAMUEL A	Pacific Bell
1986	GODLEY SAMUEL A	Pacific Bell
1981	COMBS IRENE	Pacific Telephone
1971	Combs Irene	Pacific Telephone
	Jones Woodrow C	Pacific Telephone
1962	Roberson Loraine	Pacific Telephone
	Combs Irene	Pacific Telephone
1942	WEBER Geo cbtmkr	Los Angeles Directory Co.
	SMITH E Frank Frances baker	Los Angeles Directory Co.
1937	Totten Pearl	Los Angeles Directory Co.
	Totten Wilbur Gertie textile wkr	Los Angeles Directory Co.
1933	Horsman Luella C librn Pub Library	Los Angeles Directory Co.
	Horsman Geo	Los Angeles Directory Co.
	Horsman Beulah sten	Los Angeles Directory Co.
	Horsman Thos Louise beltmn	Los Angeles Directory Co.
1929	TAYLOR Geo W Bertonia M linemn LAG & E Corp h	Los Angeles Directory Co.

## 822 E 80TH

<u>Year</u>	<u>Uses</u>	<u>Source</u>
1990	PAYNE DONALD	Pacific Bell
1986	PAYNE DONALD	Pacific Bell
1981	PAYNE DONALD	Pacific Telephone
1971	Payne Willie Jr	Pacific Telephone
1962	Payne Willie Jr	Pacific Telephone

<u>Year</u>	<u>Uses</u>	<u>Source</u>
1942	SCHMITT Melvin mech	Los Angeles Directory Co.
	SCHMITT Mack R Josephine rubberwkr	Los Angeles Directory Co.
	SCHMITT Kenneth mach opr	Los Angeles Directory Co.
	SCHMITT Patricia clk	Los Angeles Directory Co.
1937	HALLOWELL Alice M Mrs emp Bd of Educ	Los Angeles Directory Co.
	HALLOWELL Walter R	Los Angeles Directory Co.
	HALLOWELL Elaine F	Los Angeles Directory Co.
1933	Bernal Frank F Margt mach	Los Angeles Directory Co.
1929	Bernal Frank Ricarda adding mach repr	Los Angeles Directory Co.

## 826 E 80TH

<u>Year</u>	<u>Uses</u>	<u>Source</u>
1986	CERDA JUAN M	Pacific Bell
1942	THOMPSON Saml A Bessie supr Am Tool Products Co Inc	Los Angeles Directory Co.
1937	THOMPSON Saml A Lucie carp	Los Angeles Directory Co.
	THOMPSON Ernest W clk	Los Angeles Directory Co.
	THOMPSON Teron S plmbr	Los Angeles Directory Co.
1933	Mc Ilwain Jas H Mabel rigger	Los Angeles Directory Co.
1929	HOPKINS Jesse Ola police	Los Angeles Directory Co.

### 827 E 80TH

<u>Year</u>	<u>Uses</u>	<u>Source</u>
1990	BROWN IDA MAE	Pacific Bell
1986	SHIELDS EMILY L	Pacific Bell
	BROWN IDA MAE	Pacific Bell
1981	BROWN IDA MAE	Pacific Telephone
1971	Watson Ida	Pacific Telephone
1962	Watson Ida	Pacific Telephone
1942	Berkholder John Addie	Los Angeles Directory Co.
1937	SMITH June crmrywkr	Los Angeles Directory Co.
	SMITH Jos Venie meats	Los Angeles Directory Co.
1933	SMITH Orville clo prsr	Los Angeles Directory Co.
	SMITH Louise crmrywkr	Los Angeles Directory Co.
	SMITH June crmrywkr	Los Angeles Directory Co.
	SMITH Jos C jr bottler	Los Angeles Directory Co.
	SMITH Jos C Venie Meats	Los Angeles Directory Co.
	SMITH Allen concretewkr	Los Angeles Directory Co.
	SMITH Jas R	Los Angeles Directory Co.

<u>Year</u>	<u>Uses</u>	Source
1929	SMITH Wm A eng r	Los Angeles Directory Co.
	SMITH Ralph J lab r	Los Angeles Directory Co.
	SMITH June clk r	Los Angeles Directory Co.
	SMITH Jos C mach opr r	Los Angeles Directory Co.
	SMITH Jos Vernie meat ctr h	Los Angeles Directory Co.
	SMITH Jos clk r	Los Angeles Directory Co.

## 830 E 80TH

<u>Year</u>	<u>Uses</u>	Source
1981	HALL LUCILLE	Pacific Telephone
1971	Hall Lucille	Pacific Telephone
1962	Hall Lucille	Pacific Telephone
1942	Nagy Jos Mary slsmn	Los Angeles Directory Co.
1937	Fifer Betty sten	Los Angeles Directory Co.
	Fifer Helen sten	Los Angeles Directory Co.
	Nagy Rose Mrs	Los Angeles Directory Co.
	Nagy Theo	Los Angeles Directory Co.
1933	NAGY Irene C tel opr	Los Angeles Directory Co.
	NAGY Rose wid Jos	Los Angeles Directory Co.
	Pfiefer Eliz sten	Los Angeles Directory Co.
	Pfiefer Helen sten	Los Angeles Directory Co.
	NAGY Anna K clk	Los Angeles Directory Co.
1929	PFEIFER Elis sten	Los Angeles Directory Co.
	NAGY Rose wid Jos	Los Angeles Directory Co.
	NAGY Anna K sten	Los Angeles Directory Co.

### 835 E 80TH

<u>Year</u>	<u>Uses</u>	<u>Source</u>
1990	RAMOS NAPOLEON	Pacific Bell
1986	RAMOS NAPOLEON	Pacific Bell
1962	Manz Geo	Pacific Telephone
1942	Manz Geo Katie jan	Los Angeles Directory Co.
	Manz Kath mach opr	Los Angeles Directory Co.
	Manz Theresa mach opr	Los Angeles Directory Co.
1937	Manz Geo Kath lab	Los Angeles Directory Co.
	Manz Kath	Los Angeles Directory Co.
	Manz Theresa	Los Angeles Directory Co.
1933	Manz M Mrs jan	Los Angeles Directory Co.
	Manz Geo Kath lab	Los Angeles Directory Co.

<u>Year</u>	<u>Uses</u>	<u>Source</u>
1929	Manz Geo S Katy rubberwkr	Los Angeles Directory Co.

# 836 E 80TH

<u>Year</u>	<u>Uses</u>	<u>Source</u>
1990	MATA JUAN MANUEL	Pacific Bell
1986	ARZATE CALIXTO	Pacific Bell
1971	Taylor Franklin	Pacific Telephone
1962	Zander Harry G	Pacific Telephone

## 838 E 80TH

<u>Year</u>	<u>Uses</u>	<u>Source</u>
1990	WILLIAMS MICHAEL	Pacific Bell
1986	WILLIAMS MICHAEL	Pacific Bell
1981	WILLIAMS MICHAEL	Pacific Telephone
1942	PACKARD Jas Rose slsmn	Los Angeles Directory Co.

## 845 E 80TH

<u>Year</u>	<u>Uses</u>	<u>Source</u>
1990	LOACH JEAN MRS	Pacific Bell
1986	LOACH JEAN MRS	Pacific Bell
1981	LOACH JEAN MRS	Pacific Telephone
1971	Loach Jean Mrs	Pacific Telephone
1962	Loach Jean Mrs	Pacific Telephone

## 751 1/2 E 80TH

<u>Year</u>	<u>Uses</u>	<u>Source</u>
1986	JONES JACQUELINE	Pacific Bell
1981	HUNT MARVIN	Pacific Telephone

# 753 1/2 E 80TH

<u>Year</u>	<u>Uses</u>	<u>Source</u>
1981	HAMILTON JENNIFER	Pacific Telephone

## 819 1/2 E 80TH

<u>Year</u>	<u>Uses</u>	<u>Source</u>
1990	MCGILL HATTIE	Pacific Bell

# E 80TH PL

#### 831 E 80TH PL

<u>Year</u>	<u>Uses</u>	<u>Source</u>
-------------	-------------	---------------

1981 LIGHTFOOT FRED Pacific Telephone

# **E 80TH ST**

## 750 E 80TH ST

<u>Year</u>	<u>Uses</u>	<u>Source</u>
2006	HERNANDEZTeofilo	Haines Company, Inc
1967	Sampson Chas Mrs	Pacific Telephone
1958	Sampson Chas Mrs	Pacific Telephone

## 751 E 80TH ST

<u>Year</u>	<u>Uses</u>	<u>Source</u>
2006	VILLAZANA Belen	Haines Company, Inc
1967	Stewart Lewis E	Pacific Telephone
1958	Stewart Lewis E	Pacific Telephone

## 752 E 80TH ST

<u>Year</u>	<u>Uses</u>	<u>Source</u>
2006	No Current Listing	Haines Company, Inc

## 753 E 80TH ST

<u>Year</u>	<u>Uses</u>	<u>Source</u>
2006	PINEDA LIllam	Haines Company, Inc
1967	McGrew Bobbie L	Pacific Telephone

#### 754 E 80TH ST

<u>Year</u>	<u>Uses</u>	<u>Source</u>
1967	Williams Harriet	Pacific Telephone

## 755 E 80TH ST

<u>Year</u>	<u>Uses</u>	<u>Source</u>
2006	a EMERSON Edgar	Haines Company, Inc
1967	Daniels Gladys	Pacific Telephone
1958	Emerson Emerline	Pacific Telephone
	Hill Rosa Lee	Pacific Telephone

### 759 E 80TH ST

<u>Year</u>	<u>Uses</u>	<u>Source</u>
2006	a MCMILLAN Jarnes	Haines Company, Inc
1967	McMillan David	Pacific Telephone
1958	Penn Clifford E	Pacific Telephone

## 802 E 80TH ST

<u>Year</u>	<u>Uses</u>	<u>Source</u>
2006	a DOMINGUEZ Jose	Haines Company, Inc

# 803 E 80TH ST

<u>Year</u>	<u>Uses</u>	<u>Source</u>
2006	BURTON Charles	Haines Company, Inc

## 806 E 80TH ST

<u>Year</u>	<u>Uses</u>	<u>Source</u>
2006	a FLORES Rodrigo	Haines Company, Inc
1967	Jones Leroy	Pacific Telephone
1958	Jones Leola G	Pacific Telephone

### 807 E 80TH ST

<u>Year</u>	<u>Uses</u>	<u>Source</u>
2006	a JOHNSON Claretta	Haines Company, Inc
	THOMAS M	Haines Company, Inc
1958	Russell Printle E	Pacific Telephone

# 810 E 80TH ST

<u>Year</u>	<u>Uses</u>	<u>Source</u>
2006	MELENDEZ Ramona	Haines Company, Inc
	a CARDENAS Ramona a	Haines Company, Inc
1967	Kimes Carl E	Pacific Telephone
1958	Kimes Carl E	Pacific Telephone

## 811 E 80TH ST

<u>Year</u>	<u>Uses</u>	<u>Source</u>
2006	a BLANSON Laklesha	Haines Company, Inc
	ROBERTS Sabra	Haines Company, Inc
1967	Harris Alfred L	Pacific Telephone
1958	Craig Melba C	Pacific Telephone

#### 814 E 80TH ST

<u>Year</u> <u>Uses</u> <u>Source</u>

2006 TORRES Blanca Haines Company, Inc

## E 80th St

## 815 E 80th St

<u>Year</u> <u>Uses</u> <u>Source</u>

2010 GENERO GOMEZ GARCIA EDR Digital Archive

## **E 80TH ST**

#### 815 E 80TH ST

<u>Year</u>	<u>Uses</u>	<u>Source</u>
2006	a GARCI AGenaro	Haines Company, Inc
	GOMEZ Genaro	Haines Company, Inc
	GOMEZGARCIA	Haines Company, Inc
	Genaro	Haines Company, Inc

### 818 E 80TH ST

<u>Year</u>	<u>Uses</u>	<u>Source</u>
2006	HERNANDEZ Mara	Haines Company, Inc
	Isabel	Haines Company, Inc
	a MARTINON Galdno	Haines Company, Inc
1958	Wells Lonas	Pacific Telephone

## E 80th St

### 819 E 80th St

<u>Year</u>	<u>Uses</u>	<u>Source</u>
2014	HECTOR OLETA	EDR Digital Archive
2010	HECTOR OLETA	EDR Digital Archive

# **E 80TH ST**

### 819 E 80TH ST

<u>Year</u>	<u>Uses</u>	<u>Source</u>
2006	Y GUZMANAnton la	Haines Company, Inc
	OLETA Hector	Haines Company, Inc
1967	Combs Irene	Pacific Telephone
1958	Henry Minnie	Pacific Telephone

#### 822 E 80TH ST

<u>Year</u>	<u>Uses</u>	<u>Source</u>
2006	MEDINA Anna	Haines Company, Inc
1967	Payne Willie Jr	Pacific Telephone
1958	Schmitt M R	Pacific Telephone

## E 80th St

#### 823 E 80th St

<u>Year</u>	<u>Uses</u>	<u>Source</u>
2010	WILLIAM AND KELLY GROUP HOME	EDR Digital Archive

## **E 80TH ST**

## 823 E 80TH ST

<u>Year</u>	<u>Uses</u>	<u>Source</u>
2006	WILLIAMS Renee	Haines Company, Inc

#### 826 E 80TH ST

<u>Year</u>	<u>Uses</u>	<u>Source</u>
2006	JUAREZ Bruno	Haines Company, Inc
	MARIN Miguel	Haines Company, Inc

## E 80th St

### 827 E 80th St

<u>Year</u>	<u>Uses</u>	<u>Source</u>
2014	TIJAY RENEE CRISIS CENTER INC	EDR Digital Archive
2010	TIJAY RENEE CRISIS CENTER INC	EDR Digital Archive

# **E 80TH ST**

#### 827 E 80TH ST

<u>Year</u>	<u>Uses</u>	<u>Source</u>
2006	WILLIAMS Renee	Haines Company, Inc
1967	Watson Ida	Pacific Telephone
1958	Watson Ida	Pacific Telephone

### 830 E 80TH ST

<u>Year</u>	<u>Uses</u>	<u>Source</u>
2006	a MIDDLETON Vemon	Haines Company, Inc
1967	Hall Lucille	Pacific Telephone

<u>Year</u> <u>Uses</u> <u>Source</u>

1958 Hall Lucille Pacific Telephone

831 E 80TH ST

<u>Year</u> <u>Uses</u> <u>Source</u>

2006 MURRAYWallace Haines Company, Inc

a GRIFFIN Ludlle Haines Company, Inc

832 E 80TH ST

<u>Year</u> <u>Uses</u> <u>Source</u>

2006 No Current Listing Haines Company, Inc
 1958 Golson Robt Pacific Telephone

834 E 80TH ST

<u>Year</u> <u>Uses</u> <u>Source</u>

2006 CERVANTEZ Jesus Haines Company, Inc 1967 Griffin Bennie Pacific Telephone

835 E 80TH ST

<u>Year</u> <u>Uses</u> <u>Source</u>

1967 Manz Katie Pacific Telephone
 1958 Manz Geo Pacific Telephone

836 E 80TH ST

<u>Year</u> <u>Uses</u> <u>Source</u>

1967 Taylor Porter Pacific Telephone
 Taylor Franklin Pacific Telephone
 1958 Zander Harry G Pacific Telephone

838 E 80TH ST

<u>Year</u> <u>Uses</u> <u>Source</u>

2006 e GOSEY Naboth Haines Company, Inc

E 80th St

839 E 80th St

Year Uses Source

2014 SUTHERLAND FREDRIC EDR Digital Archive
2010 SUTHERLAND FREDRIC EDR Digital Archive

## **E 80TH ST**

#### 839 E 80TH ST

<u>Year</u>	<u>Uses</u>	<u>Source</u>
2006	Fredrick	Haines Company, Inc
	SUTHERLAND	Haines Company, Inc
1958	Marmolejo Helen	Pacific Telephone

#### 842 E 80TH ST

<u>Year</u>	<u>Uses</u>	<u>Source</u>
2006	a HERNANDES Rosa A	Haines Company, Inc
1967	Shaw John L	Pacific Telephone
1958	Shaw John L	Pacific Telephone

### 843 E 80TH ST

<u>Year</u>	<u>Uses</u>	<u>Source</u>
2006	a MOORE Vema	Haines Company, Inc
1958	Hunt Arthur B	Pacific Telephone

#### 845 E 80TH ST

<u>Year</u>	<u>Uses</u>	<u>Source</u>
2006	a BROOKS Russell	Haines Company, Inc
1967	Loach Jean Mrs	Pacific Telephone
	Hunt Arthur B	Pacific Telephone
1958	Loach Jean Mrs	Pacific Telephone

### 846 E 80TH ST

<u>Year</u>	<u>Uses</u>	<u>Source</u>
2006	WHITE Helen	Haines Company, Inc
1958	White Arlizzie	Pacific Telephone

#### 847 E 80TH ST

<u>Year</u>	<u>Uses</u>	<u>Source</u>
1967	Johnson Mae Lane	Pacific Telephone
1958	Murray John Jr	Pacific Telephone

## E 80th St

#### 850 E 80th St

<u>Year</u>	<u>Uses</u>	<u>Source</u>
2014	LITTLE REBECCA REALTY	EDR Digital Archive

<u>Year</u> <u>Uses</u> <u>Source</u>

2010 LITTLE REBECCA REALTY EDR Digital Archive

**E 80TH ST** 

851 E 80TH ST

<u>Year</u> <u>Uses</u> <u>Source</u>

2006 a CHAVEZ Octavio Haines Company, Inc

**E 80th St** 

907 E 80th St

<u>Year</u> <u>Uses</u> <u>Source</u>

2010 ORTEGAS AUTO REPAIR EDR Digital Archive

**MC KINLEY AVE** 

**7656 MC KINLEY AVE** 

YearUsesSource1986JONES ELIZABETHPacific Bell

7706 MC KINLEY AVE

YearUsesSource1990JOHNSON DENICEPacific Bell

7829 MC KINLEY AVE

YearUsesSource1990MILLEDGE-FINLEY ELOISEPacific Bell

7905 MC KINLEY AVE

YearUsesSource1990JAMES ALBERTPacific Bell

7907 MC KINLEY AVE

YearUsesSource1986BEE MARSHAPacific Bell

**MCKINLEY AVE** 

**7656 MCKINLEY AVE** 

<u>Year</u> <u>Uses</u> <u>Source</u>

2006 ESPARZAAlejandrm Haines Company, Inc

PATTERSON Yolanda Haines Company, Inc

<u>Year</u>	<u>Uses</u>	<u>Source</u>
2006	a STONE Gregory	Haines Company, Inc
	a DUARTE LIIIa	Haines Company, Inc
2000	RAMIREZ Jose	Haines & Company
1942	Cosick John Mabel	Los Angeles Directory Co.
	Goold Nora M wid O M	Los Angeles Directory Co.
	MATTESON Ralph E	Los Angeles Directory Co.
1929	Rand Hazel clk r	Los Angeles Directory Co.

### **7658 MCKINLEY AVE**

<u>Year</u>	<u>Uses</u>	<u>Source</u>
2006	No Current Listing	Haines Company, Inc
2000	XXXX	Haines & Company
1937	Mc Fadden Jos Rose	Los Angeles Directory Co.
1933	Horsey Chas R Winifred millwright FS Inco	Los Angeles Directory Co.
1929	Wampler Mabel Mrs bkpr Tolson Transportation System r	Los Angeles Directory Co.

## 7659 MCKINLEY AVE

<u>Year</u>	<u>Uses</u>	<u>Source</u>
2000	CARDENAS Maria	Haines & Company
1937	Kussick Mabel wrapper	Los Angeles Directory Co.
1929	OConnell Jas M glasswkr	Los Angeles Directory Co.

### **7662 MCKINLEY AVE**

<u>Year</u>	<u>Uses</u>	Source
2006	PEREZ Manuel	Haines Company, Inc
2000	XXXX	Haines & Company
1981	KELLY LINDSEY	Pacific Telephone
1942	BUNNELL Jacob J Lucy K	Los Angeles Directory Co.
1937	Brunnell J J	Los Angeles Directory Co.
1933	Bunnell Jacob J	Los Angeles Directory Co.

## **7664 MCKINLEY AVE**

<u>Year</u>	<u>Uses</u>	<u>Source</u>
2006	BARRERA Relugio	Haines Company, Inc
1976	Spann Richardean D	Pacific Telephone
1942	GIBSON Floyd L Dorothy tel installer	Los Angeles Directory Co.
	GIBSON Dorothy clk	Los Angeles Directory Co.
1937	HAMEL Jos I Nettie real est	Los Angeles Directory Co.

#### **7666 MCKINLEY AVE**

<u>Year</u>	<u>Uses</u>	<u>Source</u>
2006	JOHNSON Cari E	Haines Company, Inc
2000	XXXX	Haines & Company
1942	KENT Ray C Mildred linemn	Los Angeles Directory Co.
1937	COWEN Jack H Nina lab Santa Fe	Los Angeles Directory Co.

#### **7669 MCKINLEY AVE**

<u>Year</u>	<u>Uses</u>	<u>Source</u>
2006	o PALACIOSNeison	Haines Company, Inc
2000	LAWSON Ance	Haines & Company
1942	NEFF Frank H Margt meatctr	Los Angeles Directory Co.
1933	Chowning Martha smstrs	Los Angeles Directory Co.
1929	DAVIS Richd Mabel mach	Los Angeles Directory Co.

#### 7700 MCKINLEY AVE

<u>Year</u>	<u>Uses</u>	<u>Source</u>
2006	RODRIGUEZ Eiea	Haines Company, Inc
2000	BLANCAS Andres	Haines & Company
	PIMENTEL Javier	Haines & Company
1942	Pasteur Harry A Muriel glove ctr	Los Angeles Directory Co.
1937	BRIDGES W M driver	Los Angeles Directory Co.
1933	SCHNEIDER Edwin J Alma baker	Los Angeles Directory Co.

#### 7702 MCKINLEY AVE

<u>Year</u>	<u>Uses</u>	<u>Source</u>
2006	RENTERIAValeria	Haines Company, Inc
1942	Jones Max W Darlene clk	Los Angeles Directory Co.
1929	LAWRENCE Homer W Betty electn	Los Angeles Directory Co.
	GILL Fred W Ruth tire bldr	Los Angeles Directory Co.
	GILL Ruth R sten	Los Angeles Directory Co.

#### 7704 MCKINLEY AVE

<u>Year</u>	<u>Uses</u>	<u>Source</u>
2000	XXXX	Haines & Company
	SYLVAN LEARNING CENTER	Haines & Company
1937	Bruno Victor Janet driver	Los Angeles Directory Co.

#### 7706 MCKINLEY AVE

<u> Year</u>	<u>Uses</u>	Source
2006	No Current Listing	Haines Company, Inc

<u>Year</u>	<u>Uses</u>	<u>Source</u>
1942	Coppolino Michl A Mae emp Harold J Bell	Los Angeles Directory Co.
1929	CULVER Wm J Ida chauf	Los Angeles Directory Co.

### 7714 MCKINLEY AVE

<u>Year</u>	<u>Uses</u>	<u>Source</u>
1942	Neville Wm M Mildred lather	Los Angeles Directory Co.
1937	Sarver Juanita C Mrs typist Bd of Educ	Los Angeles Directory Co.
	Quaintance Richd S carpet ctr	Los Angeles Directory Co.
1929	Witterick Norman S Jean bkpr Rancho La Brea Oil Co r	Los Angeles Directory Co.

#### **7821 MCKINLEY AVE**

<u>Year</u>	<u>Uses</u>	<u>Source</u>
1942	LARSON Kathryn	Los Angeles Directory Co.

### **7823 MCKINLEY AVE**

<u>Year</u>	<u>Uses</u>	<u>Source</u>
2006	AYALA David	Haines Company, Inc
	CHAVEZUdia	Haines Company, Inc
2000	MARIN David	Haines & Company
1981	JETER DORA L	Pacific Telephone
1976	Taylor Gwendolyn	Pacific Telephone
1937	JOHNSON Carl V	Los Angeles Directory Co.
1933	WALLACE Alice L clk	Los Angeles Directory Co.

#### **7825 MCKINLEY AVE**

<u>Year</u>	<u>Uses</u>	<u>Source</u>
1958	Davila Manuel	Pacific Telephone
1942	Cousins Grace R Mrs	Los Angeles Directory Co.
	May Clarence T Erma mach	Los Angeles Directory Co.
1937	JOHNSON Richd M	Los Angeles Directory Co.
1933	Jesse Anthony A lieut police	Los Angeles Directory Co.

#### **7827 MCKINLEY AVE**

<u>Year</u>	<u>Uses</u>	<u>Source</u>
2006	COOPER Kresha	Haines Company, Inc
2000	CAMACHO Victor M	Haines & Company
1976	Rodgers Rufus	Pacific Telephone
1942	Kreals Nellie D mach opr	Los Angeles Directory Co.
	Kraals Martin	Los Angeles Directory Co.

<u>Year</u>	<u>Uses</u>	<u>Source</u>
1937	CANNON Arch C Madge dymn Santa Fe	Los Angeles Directory Co.

### 7829 MCKINLEY AVE

<u>Year</u>	<u>Uses</u>	<u>Source</u>
2000	XXXX	Haines & Company
1942	DEAN Chas V Martha electn	Los Angeles Directory Co.
1937	Franz Susanna	Los Angeles Directory Co.
	Franz Martin Susanna	Los Angeles Directory Co.

#### 7905 MCKINLEY AVE

<u>Year</u>	<u>Uses</u>	<u>Source</u>
2000	JAMES Albert	Haines & Company
1986	BROWN ESTRELLA	Pacific Bell

### 7907 MCKINLEY AVE

<u>Year</u>	<u>Uses</u>	<u>Source</u>
2006	BROWN Caddean	Haines Company, Inc
2000	BROWN Carldean	Haines & Company

#### **7910 MCKINLEY AVE**

<u>Year</u>	<u>Uses</u>	Source
2006	o BURTONC	Haines Company, Inc
2000	BURTON Charles	Haines & Company
1942	HOWARD Chas Jean electn	Los Angeles Directory Co.
1937	HOOVER Minnie Mrs	Los Angeles Directory Co.
	De Luca Leo	Los Angeles Directory Co.

#### **7911 MCKINLEY AVE**

<u>Year</u>	<u>Uses</u>	<u>Source</u>
2006	No Current Listing	Haines Company, Inc
2000	XXXX	Haines & Company

### **7917 MCKINLEY AVE**

<u>Year</u>	<u>Uses</u>	<u>Source</u>
2006	e MOORE Biffie	Haines Company, Inc
2000	HENRY Annie	Haines & Company
1981	MOORE ELIJAH	Pacific Telephone

### **7918 MCKINLEY AVE**

<u>Year</u>	<u>Uses</u>	<u>Source</u>
1942	COWEN Jack H lab SFRv	Los Angeles Directory Co.

<u>Year</u>	<u>Uses</u>	<u>Source</u>
1942	MORGAN Edw Ruth driver	Los Angeles Directory Co.
1933	Sandidge J W formn Six Wheels Inc	Los Angeles Directory Co.
1929	Kibler Frank K Freda mach	Los Angeles Directory Co.

## **STANFORD AVE**

## 7706 STANFORD AVE

<u>Year</u>	<u>Uses</u>	<u>Source</u>
2006	TURNER Wanda	Haines Company, Inc
2000	TURNER Wanda	Haines & Company
1951	Stanfrd Av Billings E J r	Pacific Telephone & Telegraph Co.
1942	CLIFFORD Homer C Ann D printer T V Allen C W Riter Co	Los Angeles Directory Co.
1937	Brunson Herbt USA	Los Angeles Directory Co.
	Brunson Waldo W Margt carp	Los Angeles Directory Co.
1933	NEWTON F W slsmn Wilshire Oil Co	Los Angeles Directory Co.

## 7708 STANFORD AVE

<u>Uses</u>	<u>Source</u>
Ubaldo	Haines Company, Inc
PEREZ Meneses	Haines Company, Inc
GONZALEZJose S	Haines Company, Inc
ZAVALA Oscar	Haines & Company
Strickland Walter	Pacific Telephone
Stanfrd Av Gotcher Raymond S r	Pacific Telephone & Telegraph Co.
BROWN Maude Mrs	Los Angeles Directory Co.
MORRISON Jas V Anneta clk	Los Angeles Directory Co.
MORRISON Marjorie F	Los Angeles Directory Co.
MORRISON Jas V clk	Los Angeles Directory Co.
	Ubaldo PEREZ Meneses GONZALEZJose S ZAVALA Oscar Strickland Walter Stanfrd Av Gotcher Raymond S r BROWN Maude Mrs MORRISON Jas V Anneta clk MORRISON Marjorie F

#### 7711 STANFORD AVE

<u>Year</u>	<u>Uses</u>	<u>Source</u>
2006	GONZALEZ Fablola	Haines Company, Inc
2000	GARCIA Eduardo	Haines & Company
1942	PETRIE Wm Lily slsmn	Los Angeles Directory Co.
1937	Shear Geo Mary elev opr	Los Angeles Directory Co.

#### 7804 STANFORD AVE

<u>Year</u>	<u>Uses</u>	<u>Source</u>
2000	BODDIE Mattie Lee	Haines & Company

<u>Year</u>	<u>Uses</u>	<u>Source</u>
1995	Boddie Mattie Lee	Pacific Bell
1990	BODDIE MATTIE LEE	Pacific Bell
1986	BODDIE MATTIE LEE	Pacific Bell
1981	BODDIE MATTIE LEE	Pacific Telephone
1976	Boddie Mattie Lee	Pacific Telephone
1951	Stanfrd Chatmon Ocie r	Pacific Telephone & Telegraph Co.
1942	KENNEY Marion H Pkr	Los Angeles Directory Co.

### 7808 STANFORD AVE

<u>Year</u>	<u>Uses</u>	<u>Source</u>
2000	HOUSTON Carol	Haines & Company
1951	Stanfrd Av Smith Saml H r	Pacific Telephone & Telegraph Co.
1942	ANDERSON Anna H Mrs	Los Angeles Directory Co.

### 7810 STANFORD AVE

<u>Year</u>	<u>Uses</u>	<u>Source</u>
2006	ROMEROMario	Haines Company, Inc
2000	CAZZALY Isabelle	Haines & Company
1981	JONES DORIS	Pacific Telephone
1962	Welebir Wilbur M	Pacific Telephone
1958	Welebir Wilbur M	Pacific Telephone
1951	Stanfrd Av Welebir Wilbur M r	Pacific Telephone & Telegraph Co.
1942	Welebir Wilbur M Ruth A mech	Los Angeles Directory Co.
1937	Engstrom Marie wid Michl	Los Angeles Directory Co.

#### **7811 STANFORD AVE**

<u>Year</u>	<u>Uses</u>	<u>Source</u>
2006	DIAZAddana	Haines Company, Inc
	RANGEL Alberto C	Haines Company, Inc
2000	RANGEL Alberto	Haines & Company
1951	Stanfrd Av Bowie Wm M	Pacific Telephone & Telegraph Co.
1942	Cuevas Jos G jr mach	Los Angeles Directory Co.
	Cuevas Jos G Gertrude toolmkr	Los Angeles Directory Co.
	Cuevas Gladys V	Los Angeles Directory Co.
1937	Cuebas Jos jr mach	Los Angeles Directory Co.
	Cuebas Jos Gertrude mach	Los Angeles Directory Co.
	Cuebas Gladys clk	Los Angeles Directory Co.
1929	Rinn Wm Mary slsmn h	Los Angeles Directory Co.

#### **7815 STANFORD AVE**

<u>Year</u>	<u>Uses</u>	<u>Source</u>
2006	No Current Listing	Haines Company, Inc
1990	HUBBARD TEASIE	Pacific Bell
1951	Stanfrd Av West Morris T r	Pacific Telephone & Telegraph Co.
1942	WOOD Geo W photo engvr	Los Angeles Directory Co.
	WOOD Chas O Grace meatctr	Los Angeles Directory Co.
1937	WOOD Chas O Grace meat ctr	Los Angeles Directory Co.
1933	WOOD Chas O meat ctr	Los Angeles Directory Co.

#### 7816 STANFORD AVE

<u>Year</u>	<u>Uses</u>	<u>Source</u>
2006	DAVIS Michelle	Haines Company, Inc
2000	PENN Barbara	Haines & Company
1990	LONG VERTLE	Pacific Bell
1981	ADOLPH JOSEPH R	Pacific Telephone
1951	Stanfrd Av De Bellis Alfred r	Pacific Telephone & Telegraph Co.

### 7817 STANFORD AVE

<u>Uses</u>	<u>Source</u>
WERNERJack C	Haines Company, Inc
WERNER Jack	Haines & Company
Stanfrd Av Fountain Helen r	Pacific Telephone & Telegraph Co.
BUSH Maurice	Los Angeles Directory Co.
Stringhamn Paul F Oleta slsmn Pac Enameling & Platign Co	Los Angeles Directory Co.
	WERNERJack C WERNER Jack Stanfrd Av Fountain Helen r BUSH Maurice Stringhamn Paul F Oleta slsmn Pac

#### 7818 STANFORD AVE

<u>Year</u>	<u>Uses</u>	<u>Source</u>
2006	No Current Listing	Haines Company, Inc
2000	XXXX	Haines & Company
1976	Slaughter Ledrew	Pacific Telephone

### 7820 STANFORD AVE

<u>Year</u>	<u>Uses</u>	<u>Source</u>
2006	No Current Listing	Haines Company, Inc
1951	Stanfrd Av Becker Henry r	Pacific Telephone & Telegraph Co.

### 7900 STANFORD AVE

<u>Year</u>	<u>Uses</u>	Source
2006	MARROQUIN Fel Ix	Haines Company, Inc

<u>Year</u>	<u>Uses</u>	Source
2000	FLORES M	Haines & Company
	ERRO Fermin	Haines & Company
1981	BARNER ANGELA J	Pacific Telephone
1942	Huston Joe Nadine aircrftwkr	Los Angeles Directory Co.
1937	Remelts John Reka mldr	Los Angeles Directory Co.
1933	Vinger Kath slswn	Los Angeles Directory Co.
	Vinger Gulbran Kath	Los Angeles Directory Co.

## **WADSWORTH AVE**

### 7703 WADSWORTH AVE

<u>Year</u>	<u>Uses</u>	<u>Source</u>
2000	RAMIREZ Casimiro	Haines & Company
1951	Wadswrth Av Adams A V r	Pacific Telephone & Telegraph Co.

#### 7705 WADSWORTH AVE

<u>Year</u>	<u>Uses</u>	<u>Source</u>
2006	No Current Listing	Haines Company, Inc
2000	XXXX	Haines & Company
1981	HERBERT	Pacific Telephone
1951	Wadswrth Av Broussard Alvin J r	Pacific Telephone & Telegraph Co.
1942	Mc MURRAY Jack	Los Angeles Directory Co.
1937	Moline Gladys fctywkr	Los Angeles Directory Co.

### 7707 WADSWORTH AVE

<u>Year</u>	<u>Uses</u>	<u>Source</u>
2006	No Current Listing	Haines Company, Inc
2000	XXXX	Haines & Company
1981	MCCRAY VAN	Pacific Telephone
1976	Mc Cray Van	Pacific Telephone
1951	Wadswrth Av Green Esco r	Pacific Telephone & Telegraph Co.
1937	Marr Josephine sten Nesbitt Fruit Products Co	Los Angeles Directory Co.
	Squiccimarrie Cath	Los Angeles Directory Co.
	Squiccimarrie Josephine	Los Angeles Directory Co.
	Squiccimarrie Lorenzo	Los Angeles Directory Co.

### 7709 WADSWORTH AVE

<u>Year</u>	<u>Uses</u>	<u>Source</u>
2006	ZEPEDALsz	Haines Company, Inc

<u>Year</u>	<u>Uses</u>	<u>Source</u>
2000	WILLIAMS Kaiko	Haines & Company
1990	SANCHEZ JOEL D	Pacific Bell
1981	ADAMS A V	Pacific Telephone
1951	Wadswrth Av Mason Etheleen r	Pacific Telephone & Telegraph Co.
1942	Bohlken Jas L fctrwkr	Los Angeles Directory Co.

### 7710 WADSWORTH AVE

<u>Year</u>	<u>Uses</u>	Source
2006	o DIAZNellali	Haines Company, Inc
2000	ARCEGA Ruben	Haines & Company
1990	SANCHEZ IGNACIO	Pacific Bell
1962	Thackeray Donald C	Pacific Telephone
1958	Thackeray Donald C	Pacific Telephone
1951	Wadswrth Av Thackeray Donald C r	Pacific Telephone & Telegraph Co.
1942	Thackeray Donald C aircrftwkr	Los Angeles Directory Co.
	Thackeray Donald H Tillie mech	Los Angeles Directory Co.

#### 7711 WADSWORTH AVE

<u>Year</u>	<u>Uses</u>	<u>Source</u>
2006	JOHNSONLaqulia	Haines Company, Inc
2000	XXXX	Haines & Company
1981	SMITH EMMA LEE	Pacific Telephone
1958	Claybourne Jack	Pacific Telephone
1951	Wadswrth Av Claybourne Jack r	Pacific Telephone & Telegraph Co.
1942	BUCKLEY Rose C pkr	Los Angeles Directory Co.

#### 7714 WADSWORTH AVE

<u>Year</u>	<u>Uses</u>	<u>Source</u>
2006	a CHICAS Jose R	Haines Company, Inc
2000	CHICAS Jose R	Haines & Company
1986	WALKER HELEN R	Pacific Bell
1981	WILLIAMS BONNIE	Pacific Telephone
1951	Wadswrth Av S T Motors	Pacific Telephone & Telegraph Co.
1937	Worthington Dorris waiter	Los Angeles Directory Co.

## 7717 WADSWORTH AVE

<u>Year</u>	<u>Uses</u>	<u>Source</u>
2006	YARBERJames	Haines Company, Inc
	JIMINEZ Cruz Gloria	Haines Company, Inc
2000	YARBER James	Haines & Company

<u>Year</u>	<u>Uses</u>	<u>Source</u>
2000	JIMINEZCRUZ Gloria	Haines & Company
1951	E Wadswrth Av Young Arthur r	Pacific Telephone & Telegraph Co.
1942	SANDERS Ocey V Mrs mach opr	Los Angeles Directory Co.
	SANDERS Lorraine F smstrs	Los Angeles Directory Co.
1937	Harr Edw Irene	Los Angeles Directory Co.
	Harr Anna wid Andw	Los Angeles Directory Co.

### 7810 WADSWORTH AVE

<u>Year</u>	<u>Uses</u>	<u>Source</u>
2006	GARCIAIrma	Haines Company, Inc
2000	GARCIA Irma	Haines & Company
1951	S Wadswrth Av Aguayo Alex r	Pacific Telephone & Telegraph Co.

## Wadsworth Ave

### 7812 Wadsworth Ave

<u>Year</u>	<u>Uses</u>	<u>Source</u>
2010	CISNEROS DAVID	EDR Digital Archive

## **WADSWORTH AVE**

### 7812 WADSWORTH AVE

<u>Year</u>	<u>Uses</u>	Source
2006	GONZALEZ Nicolas	Haines Company, Inc
1951	Wadswrth Av Roldan Ygnacia r	Pacific Telephone & Telegraph Co.
1942	Roldan Ricardo clk	Los Angeles Directory Co.
1937	Veazey Andw J Una G mech	Los Angeles Directory Co.

### 7816 WADSWORTH AVE

<u>Year</u>	<u>Uses</u>	<u>Source</u>
2006	WRIGHT RPchard	Haines Company, Inc
1958	Clearwater E D Mrs	Pacific Telephone
1951	Wadswrth Av Clearwater E D Mrs r	Pacific Telephone & Telegraph Co.
1942	La Puma Jos J prsmn CWP Co	Los Angeles Directory Co.

### 7818 WADSWORTH AVE

<u>Year</u>	<u>Uses</u>	<u>Source</u>
2006	No Current Listing	Haines Company, Inc
2000	XXXX	Haines & Company
1986	WILLIS PHYLLIS LOVIE	Pacific Bell

<u>Year</u>	<u>Uses</u>	<u>Source</u>
1981	WILLIS PHYLLIS LOVIE	Pacific Telephone
1976	Manning Phyllis Lovie	Pacific Telephone
1951	Wadswrth Av Diehl Dorothy M	Pacific Telephone & Telegraph Co.
1942	Pirroni Theo Mary	Los Angeles Directory Co.

### **Wadsworth Ave**

#### 7820 Wadsworth Ave

<u>Source</u>

2010 FLOORING FOR YOU EDR Digital Archive

### **WADSWORTH AVE**

#### 7820 WADSWORTH AVE

<u>Year</u>	<u>Uses</u>	<u>Source</u>
2006	No Current Listing	Haines Company, Inc
1942	COMBS Robt B Rita mach	Los Angeles Directory Co.

#### 7900 WADSWORTH AVE

<u>Year</u>	<u>Uses</u>	<u>Source</u>
1942	Curran Thos H servmn Don Lee	Los Angeles Directory Co.

## 7901 WADSWORTH AVE

<u>Year</u>	<u>Uses</u>	<u>Source</u>
1937	Filippi Ginoro Jessie tmstr	Los Angeles Directory Co.

### TARGET PROPERTY: ADDRESS NOT IDENTIFIED IN RESEARCH SOURCE

The following Target Property addresses were researched for this report, and the addresses were not identified in the research source.

Address Researched	Address Not Identified in Research Source
7812 McKinley Ave	2004, 2003, 2001, 2000, 1999, 1996, 1995, 1992, 1991, 1985, 1980, 1975, 1972,
	1971, 1970, 1969, 1967, 1966, 1965, 1964, 1963, 1962, 1961, 1960, 1958, 1957,
	1956, 1955, 1954, 1952, 1950, 1949, 1948, 1947, 1946, 1945, 1944, 1942, 1940,
	1939, 1938, 1937, 1936, 1935, 1934, 1933, 1932, 1931, 1930, 1929, 1928, 1927,
	1926 1925 1924 1923 1921 1920

### ADJOINING PROPERTY: ADDRESSES NOT IDENTIFIED IN RESEARCH SOURCE

The following Adjoining Property addresses were researched for this report, and the addresses were not identified in research source.

Address Researched	Address Not Identified in Research Source
700 E 77TH ST	2014, 2010, 2004, 2003, 2001, 2000, 1999, 1996, 1995, 1992, 1991, 1990, 1986, 1985, 1981, 1980, 1976, 1975, 1972, 1971, 1970, 1969, 1967, 1966, 1965, 1964, 1963, 1962, 1961, 1960, 1958, 1957, 1956, 1955, 1954, 1952, 1951, 1950, 1949, 1948, 1947, 1946, 1945, 1944, 1942, 1940, 1939, 1938, 1937, 1936, 1935, 1934, 1933, 1932, 1931, 1930, 1929, 1928, 1927, 1926, 1925, 1924, 1923, 1921, 1920
701 E 78TH ST	2014, 2010, 2004, 2003, 2001, 2000, 1999, 1996, 1995, 1992, 1991, 1990, 1986, 1985, 1981, 1980, 1976, 1975, 1972, 1971, 1970, 1969, 1966, 1965, 1964, 1963, 1962, 1961, 1960, 1957, 1956, 1955, 1954, 1952, 1951, 1950, 1949, 1948, 1947, 1946, 1945, 1944, 1942, 1940, 1939, 1938, 1937, 1936, 1935, 1934, 1933, 1932, 1931, 1930, 1929, 1928, 1927, 1926, 1925, 1924, 1923, 1921, 1920
703 77TH ST E	2014, 2010, 2006, 2004, 2003, 2001, 2000, 1999, 1996, 1995, 1992, 1991, 1990, 1986, 1985, 1981, 1980, 1976, 1975, 1972, 1971, 1970, 1969, 1967, 1966, 1965, 1964, 1963, 1962, 1961, 1960, 1958, 1957, 1956, 1955, 1954, 1952, 1950, 1949, 1948, 1947, 1946, 1945, 1944, 1942, 1940, 1939, 1938, 1937, 1936, 1935, 1934, 1933, 1932, 1931, 1930, 1929, 1928, 1927, 1926, 1925, 1924, 1923, 1921, 1920
703 78TH ST E	2014, 2010, 2006, 2004, 2003, 2001, 2000, 1999, 1996, 1995, 1992, 1991, 1990, 1986, 1985, 1981, 1980, 1976, 1975, 1972, 1971, 1970, 1969, 1967, 1966, 1965, 1964, 1963, 1962, 1961, 1960, 1958, 1957, 1956, 1955, 1954, 1952, 1950, 1949, 1948, 1947, 1946, 1945, 1944, 1942, 1940, 1939, 1938, 1937, 1936, 1935, 1934, 1933, 1932, 1931, 1930, 1929, 1928, 1927, 1926, 1925, 1924, 1923, 1921, 1920
703 E 77TH	2014, 2010, 2006, 2004, 2003, 2001, 2000, 1999, 1996, 1995, 1992, 1991, 1986, 1985, 1980, 1976, 1975, 1972, 1971, 1970, 1969, 1967, 1966, 1965, 1964, 1963, 1961, 1960, 1958, 1957, 1956, 1955, 1954, 1952, 1951, 1950, 1949, 1948, 1947, 1946, 1945, 1944, 1942, 1940, 1939, 1938, 1936, 1935, 1934, 1932, 1931, 1930, 1929, 1928, 1927, 1926, 1925, 1924, 1923, 1921, 1920
703 E 77TH ST	2014, 2010, 2004, 2003, 2001, 2000, 1999, 1996, 1995, 1992, 1991, 1990, 1986, 1985, 1981, 1980, 1976, 1975, 1972, 1971, 1970, 1969, 1967, 1966, 1965, 1964, 1963, 1962, 1961, 1960, 1958, 1957, 1956, 1955, 1954, 1952, 1951, 1950, 1949, 1948, 1947, 1946, 1945, 1944, 1942, 1940, 1939, 1938, 1937, 1936, 1935, 1934, 1933, 1932, 1931, 1930, 1929, 1928, 1927, 1926, 1925, 1924, 1923, 1921, 1920
703 E 78TH	2014, 2010, 2006, 2004, 2003, 2001, 2000, 1999, 1996, 1995, 1992, 1991, 1986, 1985, 1981, 1980, 1976, 1975, 1972, 1970, 1969, 1967, 1966, 1965, 1964, 1963, 1962, 1961, 1960, 1958, 1957, 1956, 1955, 1954, 1952, 1951, 1950, 1949, 1948, 1947, 1946, 1945, 1944, 1940, 1939, 1938, 1936, 1935, 1934, 1933, 1932, 1931, 1930, 1929, 1928, 1927, 1926, 1925, 1924, 1923, 1921, 1920

Address Researched	Address Not Identified in Research Source
703 E 78TH ST	2014, 2010, 2004, 2003, 2001, 2000, 1999, 1996, 1995, 1992, 1991, 1990, 1986, 1985, 1981, 1980, 1976, 1975, 1972, 1971, 1970, 1969, 1967, 1966, 1965, 1964, 1963, 1962, 1961, 1960, 1957, 1956, 1955, 1954, 1952, 1951, 1950, 1949, 1948, 1947, 1946, 1945, 1944, 1942, 1940, 1939, 1938, 1937, 1936, 1935, 1934, 1933, 1932, 1931, 1930, 1929, 1928, 1927, 1926, 1925, 1924, 1923, 1921, 1920
705 77TH ST E	2014, 2010, 2006, 2004, 2003, 2001, 2000, 1999, 1996, 1995, 1992, 1991, 1990, 1986, 1985, 1981, 1980, 1976, 1975, 1972, 1971, 1970, 1969, 1967, 1966, 1965, 1964, 1963, 1962, 1961, 1960, 1958, 1957, 1956, 1955, 1954, 1952, 1950, 1949, 1948, 1947, 1946, 1945, 1944, 1942, 1940, 1939, 1938, 1937, 1936, 1935, 1934, 1933, 1932, 1931, 1930, 1929, 1928, 1927, 1926, 1925, 1924, 1923, 1921, 1920
705 79TH ST E	2014, 2010, 2006, 2004, 2003, 2001, 2000, 1999, 1996, 1995, 1992, 1991, 1990, 1986, 1985, 1981, 1980, 1976, 1975, 1972, 1971, 1970, 1969, 1967, 1966, 1965, 1964, 1963, 1962, 1961, 1960, 1958, 1957, 1956, 1955, 1954, 1952, 1950, 1949, 1948, 1947, 1946, 1945, 1944, 1942, 1940, 1939, 1938, 1937, 1936, 1935, 1934, 1933, 1932, 1931, 1930, 1929, 1928, 1927, 1926, 1925, 1924, 1923, 1921, 1920
705 E 77TH	2014, 2010, 2006, 2004, 2003, 2001, 2000, 1999, 1996, 1995, 1992, 1991, 1985, 1980, 1976, 1975, 1972, 1970, 1969, 1967, 1966, 1965, 1964, 1963, 1961, 1960, 1958, 1957, 1956, 1955, 1954, 1952, 1951, 1950, 1949, 1948, 1947, 1946, 1945, 1944, 1940, 1939, 1938, 1936, 1935, 1934, 1932, 1931, 1930, 1928, 1927, 1926, 1925, 1924, 1923, 1921, 1920
705 E 77TH ST	2014, 2010, 2004, 2003, 2001, 2000, 1999, 1996, 1995, 1992, 1991, 1990, 1986, 1985, 1981, 1980, 1976, 1975, 1972, 1971, 1970, 1969, 1966, 1965, 1964, 1963, 1962, 1961, 1960, 1957, 1956, 1955, 1954, 1952, 1951, 1950, 1949, 1948, 1947, 1946, 1945, 1944, 1942, 1940, 1939, 1938, 1937, 1936, 1935, 1934, 1933, 1932, 1931, 1930, 1929, 1928, 1927, 1926, 1925, 1924, 1923, 1921, 1920
705 E 79TH	2014, 2010, 2006, 2004, 2003, 2001, 2000, 1999, 1996, 1995, 1992, 1991, 1985, 1980, 1976, 1975, 1972, 1970, 1969, 1967, 1966, 1965, 1964, 1963, 1961, 1960, 1958, 1957, 1956, 1955, 1954, 1952, 1951, 1950, 1949, 1948, 1947, 1946, 1945, 1944, 1942, 1940, 1939, 1938, 1937, 1936, 1935, 1934, 1933, 1932, 1931, 1930, 1929, 1928, 1927, 1926, 1925, 1924, 1923, 1921, 1920
705 E 79TH ST	2014, 2010, 2004, 2003, 2001, 2000, 1999, 1996, 1992, 1991, 1990, 1986, 1985, 1981, 1980, 1976, 1975, 1972, 1971, 1970, 1969, 1966, 1965, 1964, 1963, 1962, 1961, 1960, 1957, 1956, 1955, 1954, 1952, 1951, 1950, 1949, 1948, 1947, 1946, 1945, 1944, 1942, 1940, 1939, 1938, 1937, 1936, 1935, 1934, 1933, 1932, 1931, 1930, 1929, 1928, 1927, 1926, 1925, 1924, 1923, 1921, 1920
706 77TH ST E	2014, 2010, 2006, 2004, 2003, 2001, 2000, 1999, 1996, 1995, 1992, 1991, 1990, 1986, 1985, 1981, 1980, 1976, 1975, 1972, 1971, 1970, 1969, 1967, 1966, 1965, 1964, 1963, 1962, 1961, 1960, 1958, 1957, 1956, 1955, 1954, 1952, 1950, 1949, 1948, 1947, 1946, 1945, 1944, 1942, 1940, 1939, 1938, 1937, 1936, 1935, 1934, 1933, 1932, 1931, 1930, 1929, 1928, 1927, 1926, 1925, 1924, 1923, 1921, 1920
706 78TH ST E	2014, 2010, 2006, 2004, 2003, 2001, 2000, 1999, 1996, 1995, 1992, 1991, 1990, 1986, 1985, 1981, 1980, 1976, 1975, 1972, 1971, 1970, 1969, 1967, 1966, 1965, 1964, 1963, 1962, 1961, 1960, 1958, 1957, 1956, 1955, 1954, 1952, 1950, 1949, 1948, 1947, 1946, 1945, 1944, 1942, 1940, 1939, 1938, 1937, 1936, 1935, 1934, 1933, 1932, 1931, 1930, 1929, 1928, 1927, 1926, 1925, 1924, 1923, 1921, 1920
706 79TH ST E	2014, 2010, 2006, 2004, 2003, 2001, 2000, 1999, 1996, 1995, 1992, 1991, 1990, 1986, 1985, 1981, 1980, 1976, 1975, 1972, 1971, 1970, 1969, 1967, 1966, 1965, 1964, 1963, 1962, 1961, 1960, 1958, 1957, 1956, 1955, 1954, 1952, 1950, 1949, 1948, 1947, 1946, 1945, 1944, 1942, 1940, 1939, 1938, 1937, 1936, 1935, 1934, 1933, 1932, 1931, 1930, 1929, 1928, 1927, 1926, 1925, 1924, 1923, 1921, 1920
706 E 77TH	2014, 2010, 2006, 2004, 2003, 2001, 2000, 1999, 1996, 1995, 1992, 1991, 1985, 1980, 1976, 1975, 1972, 1970, 1969, 1967, 1966, 1965, 1964, 1963, 1961, 1960, 1958, 1957, 1956, 1955, 1954, 1952, 1951, 1950, 1949, 1948, 1947, 1946, 1944, 1940, 1939, 1938, 1936, 1935, 1934, 1932, 1931, 1930, 1928, 1927, 1926, 1925, 1924, 1923, 1921, 1920

Address Researched	Address Not Identified in Research Source
706 E 77TH ST	2014, 2010, 2006, 2004, 2003, 2001, 2000, 1999, 1996, 1995, 1992, 1991, 1990, 1986, 1985, 1981, 1980, 1976, 1975, 1972, 1971, 1970, 1969, 1966, 1965, 1964, 1963, 1962, 1961, 1960, 1957, 1956, 1955, 1954, 1952, 1951, 1950, 1949, 1948, 1947, 1946, 1945, 1944, 1942, 1940, 1939, 1938, 1937, 1936, 1935, 1934, 1933, 1932, 1931, 1930, 1929, 1928, 1927, 1926, 1925, 1924, 1923, 1921, 1920
706 E 78TH ST	2014, 2010, 2004, 2003, 2001, 2000, 1999, 1996, 1995, 1992, 1991, 1990, 1986, 1985, 1981, 1980, 1976, 1975, 1972, 1971, 1970, 1969, 1967, 1966, 1965, 1964, 1963, 1962, 1961, 1960, 1958, 1957, 1956, 1955, 1954, 1952, 1951, 1950, 1949, 1948, 1947, 1946, 1945, 1944, 1942, 1940, 1939, 1938, 1937, 1936, 1935, 1934, 1933, 1932, 1931, 1930, 1929, 1928, 1927, 1926, 1925, 1924, 1923, 1921, 1920
706 E 79TH	2014, 2010, 2006, 2004, 2003, 2001, 2000, 1999, 1996, 1995, 1992, 1991, 1985, 1981, 1980, 1976, 1975, 1972, 1970, 1969, 1967, 1966, 1965, 1964, 1963, 1961, 1960, 1958, 1957, 1956, 1955, 1954, 1952, 1951, 1950, 1949, 1948, 1947, 1946, 1945, 1944, 1940, 1939, 1938, 1937, 1936, 1935, 1934, 1933, 1932, 1931, 1930, 1929, 1928, 1927, 1926, 1925, 1924, 1923, 1921, 1920
706 E 79TH ST	2014, 2010, 2004, 2003, 2001, 2000, 1999, 1996, 1995, 1992, 1991, 1990, 1986, 1985, 1981, 1980, 1976, 1975, 1972, 1971, 1970, 1969, 1966, 1965, 1964, 1963, 1962, 1961, 1960, 1957, 1956, 1955, 1954, 1952, 1951, 1950, 1949, 1948, 1947, 1946, 1945, 1944, 1942, 1940, 1939, 1938, 1937, 1936, 1935, 1934, 1933, 1932, 1931, 1930, 1929, 1928, 1927, 1926, 1925, 1924, 1923, 1921, 1920
707 78TH ST E	2014, 2010, 2006, 2004, 2003, 2001, 2000, 1999, 1996, 1995, 1992, 1991, 1990, 1986, 1985, 1981, 1980, 1976, 1975, 1972, 1971, 1970, 1969, 1967, 1966, 1965, 1964, 1963, 1962, 1961, 1960, 1958, 1957, 1956, 1955, 1954, 1952, 1950, 1949, 1948, 1947, 1946, 1945, 1944, 1942, 1940, 1939, 1938, 1937, 1936, 1935, 1934, 1933, 1932, 1931, 1930, 1929, 1928, 1927, 1926, 1925, 1924, 1923, 1921, 1920
707 E 78TH ST	2014, 2010, 2004, 2003, 2001, 2000, 1999, 1996, 1995, 1992, 1991, 1990, 1986, 1985, 1981, 1980, 1976, 1975, 1972, 1971, 1970, 1969, 1966, 1965, 1964, 1963, 1962, 1961, 1960, 1957, 1956, 1955, 1954, 1952, 1951, 1950, 1949, 1948, 1947, 1946, 1945, 1944, 1942, 1940, 1939, 1938, 1937, 1936, 1935, 1934, 1933, 1932, 1931, 1930, 1929, 1928, 1927, 1926, 1925, 1924, 1923, 1921, 1920
709 79TH ST E	2014, 2010, 2006, 2004, 2003, 2001, 2000, 1999, 1996, 1995, 1992, 1991, 1990, 1986, 1985, 1981, 1980, 1976, 1975, 1972, 1971, 1970, 1969, 1967, 1966, 1965, 1964, 1963, 1962, 1961, 1960, 1958, 1957, 1956, 1955, 1954, 1952, 1950, 1949, 1948, 1947, 1946, 1945, 1944, 1942, 1940, 1939, 1938, 1937, 1936, 1935, 1934, 1933, 1932, 1931, 1930, 1929, 1928, 1927, 1926, 1925, 1924, 1923, 1921, 1920
709 E 77TH ST	2014, 2010, 2004, 2003, 2001, 2000, 1999, 1996, 1995, 1992, 1991, 1990, 1986, 1985, 1981, 1980, 1976, 1975, 1972, 1971, 1970, 1969, 1967, 1966, 1965, 1964, 1963, 1962, 1961, 1960, 1958, 1957, 1956, 1955, 1954, 1952, 1951, 1950, 1949, 1948, 1947, 1946, 1945, 1944, 1942, 1940, 1939, 1938, 1937, 1936, 1935, 1934, 1933, 1932, 1931, 1930, 1929, 1928, 1927, 1926, 1925, 1924, 1923, 1921, 1920
709 E 79TH	2014, 2010, 2006, 2004, 2003, 2001, 2000, 1999, 1996, 1995, 1992, 1991, 1985, 1980, 1976, 1975, 1972, 1970, 1969, 1967, 1966, 1965, 1964, 1963, 1961, 1960, 1958, 1957, 1956, 1955, 1954, 1952, 1951, 1950, 1949, 1948, 1947, 1946, 1945, 1944, 1940, 1939, 1938, 1936, 1935, 1934, 1932, 1931, 1930, 1928, 1927, 1926, 1925, 1924, 1923, 1921, 1920
709 E 79TH ST	2014, 2010, 2004, 2003, 2001, 2000, 1999, 1996, 1995, 1992, 1991, 1990, 1986, 1985, 1981, 1980, 1976, 1975, 1972, 1971, 1970, 1969, 1966, 1965, 1964, 1963, 1962, 1961, 1960, 1957, 1956, 1955, 1954, 1952, 1951, 1950, 1949, 1948, 1947, 1946, 1945, 1944, 1942, 1940, 1939, 1938, 1937, 1936, 1935, 1934, 1933, 1932, 1931, 1930, 1929, 1928, 1927, 1926, 1925, 1924, 1923, 1921, 1920
710 77TH ST E	2014, 2010, 2006, 2004, 2003, 2001, 2000, 1999, 1996, 1995, 1992, 1991, 1990, 1986, 1985, 1981, 1980, 1976, 1975, 1972, 1971, 1970, 1969, 1967, 1966, 1965, 1964, 1963, 1962, 1961, 1960, 1958, 1957, 1956, 1955, 1954, 1952, 1950, 1949, 1948, 1947, 1946, 1945, 1944, 1942, 1940, 1939, 1938, 1937, 1936, 1935, 1934, 1933, 1932, 1931, 1930, 1929, 1928, 1927, 1926, 1925, 1924, 1923, 1921, 1920

Address Researched	Address Not Identified in Research Source
710 78TH ST E	2014, 2010, 2006, 2004, 2003, 2001, 2000, 1999, 1996, 1995, 1992, 1991, 1990, 1986, 1985, 1981, 1980, 1976, 1975, 1972, 1971, 1970, 1969, 1967, 1966, 1965, 1964, 1963, 1962, 1961, 1960, 1958, 1957, 1956, 1955, 1954, 1952, 1950, 1949, 1948, 1947, 1946, 1945, 1944, 1942, 1940, 1939, 1938, 1937, 1936, 1935, 1934, 1933, 1932, 1931, 1930, 1929, 1928, 1927, 1926, 1925, 1924, 1923, 1921, 1920
710 E 77TH	2014, 2010, 2006, 2004, 2003, 2001, 2000, 1999, 1996, 1995, 1992, 1991, 1990, 1985, 1980, 1976, 1975, 1972, 1970, 1969, 1967, 1966, 1965, 1964, 1963, 1962, 1961, 1960, 1958, 1957, 1956, 1955, 1954, 1952, 1951, 1950, 1949, 1948, 1947, 1946, 1945, 1944, 1942, 1940, 1939, 1938, 1936, 1935, 1934, 1932, 1931, 1930, 1928, 1927, 1926, 1925, 1924, 1923, 1921, 1920
710 E 77TH ST	2014, 2010, 2004, 2003, 2001, 2000, 1999, 1996, 1995, 1992, 1991, 1990, 1986, 1985, 1981, 1980, 1976, 1975, 1972, 1971, 1970, 1969, 1966, 1965, 1964, 1963, 1962, 1961, 1960, 1958, 1957, 1956, 1955, 1954, 1952, 1951, 1950, 1949, 1948, 1947, 1946, 1945, 1944, 1942, 1940, 1939, 1938, 1937, 1936, 1935, 1934, 1933, 1932, 1931, 1930, 1929, 1928, 1927, 1926, 1925, 1924, 1923, 1921, 1920
710 E 78TH	2014, 2010, 2006, 2004, 2003, 2001, 2000, 1999, 1996, 1995, 1992, 1991, 1986, 1985, 1981, 1980, 1976, 1975, 1972, 1970, 1969, 1967, 1966, 1965, 1964, 1963, 1961, 1960, 1958, 1957, 1956, 1955, 1954, 1952, 1951, 1950, 1949, 1948, 1947, 1946, 1945, 1944, 1942, 1940, 1939, 1938, 1936, 1935, 1934, 1932, 1931, 1930, 1928, 1927, 1926, 1925, 1924, 1923, 1921, 1920
710 E 78TH ST	2014, 2010, 2004, 2003, 2001, 2000, 1999, 1996, 1995, 1992, 1991, 1990, 1986, 1985, 1981, 1980, 1976, 1975, 1972, 1971, 1970, 1969, 1967, 1966, 1965, 1964, 1963, 1962, 1961, 1960, 1958, 1957, 1956, 1955, 1954, 1952, 1951, 1950, 1949, 1948, 1947, 1946, 1945, 1944, 1942, 1940, 1939, 1938, 1937, 1936, 1935, 1934, 1933, 1932, 1931, 1930, 1929, 1928, 1927, 1926, 1925, 1924, 1923, 1921, 1920
710 E 79TH ST	2014, 2010, 2004, 2003, 2001, 2000, 1999, 1996, 1995, 1992, 1991, 1990, 1986, 1985, 1981, 1980, 1976, 1975, 1972, 1971, 1970, 1969, 1966, 1965, 1964, 1963, 1962, 1961, 1960, 1957, 1956, 1955, 1954, 1952, 1951, 1950, 1949, 1948, 1947, 1946, 1945, 1944, 1942, 1940, 1939, 1938, 1937, 1936, 1935, 1934, 1933, 1932, 1931, 1930, 1929, 1928, 1927, 1926, 1925, 1924, 1923, 1921, 1920
711 78TH ST E	2014, 2010, 2006, 2004, 2003, 2001, 2000, 1999, 1996, 1995, 1992, 1991, 1990, 1986, 1985, 1981, 1980, 1976, 1975, 1972, 1971, 1970, 1969, 1967, 1966, 1965, 1964, 1963, 1962, 1961, 1960, 1958, 1957, 1956, 1955, 1954, 1952, 1950, 1949, 1948, 1947, 1946, 1945, 1944, 1942, 1940, 1939, 1938, 1937, 1936, 1935, 1934, 1933, 1932, 1931, 1930, 1929, 1928, 1927, 1926, 1925, 1924, 1923, 1921, 1920
711 E 78TH ST	2014, 2010, 2004, 2003, 2001, 2000, 1999, 1996, 1995, 1992, 1991, 1990, 1986, 1985, 1981, 1980, 1976, 1975, 1972, 1971, 1970, 1969, 1967, 1966, 1965, 1964, 1963, 1962, 1961, 1960, 1957, 1956, 1955, 1954, 1952, 1951, 1950, 1949, 1948, 1947, 1946, 1945, 1944, 1942, 1940, 1939, 1938, 1937, 1936, 1935, 1934, 1933, 1932, 1931, 1930, 1929, 1928, 1927, 1926, 1925, 1924, 1923, 1921, 1920
713 77TH ST E	2014, 2010, 2006, 2004, 2003, 2001, 2000, 1999, 1996, 1995, 1992, 1991, 1990, 1986, 1985, 1981, 1980, 1976, 1975, 1972, 1971, 1970, 1969, 1967, 1966, 1965, 1964, 1963, 1962, 1961, 1960, 1958, 1957, 1956, 1955, 1954, 1952, 1950, 1949, 1948, 1947, 1946, 1945, 1944, 1942, 1940, 1939, 1938, 1937, 1936, 1935, 1934, 1933, 1932, 1931, 1930, 1929, 1928, 1927, 1926, 1925, 1924, 1923, 1921, 1920
713 E 77TH	2014, 2010, 2006, 2004, 2003, 2001, 2000, 1999, 1996, 1995, 1992, 1991, 1985, 1980, 1976, 1975, 1972, 1970, 1969, 1967, 1966, 1965, 1964, 1963, 1961, 1960, 1958, 1957, 1956, 1955, 1954, 1952, 1951, 1950, 1949, 1948, 1947, 1946, 1945, 1944, 1940, 1939, 1938, 1936, 1935, 1934, 1932, 1931, 1930, 1928, 1927, 1926, 1925, 1924, 1923, 1921, 1920
713 E 77TH ST	2014, 2010, 2004, 2003, 2001, 2000, 1999, 1996, 1995, 1992, 1991, 1990, 1986, 1985, 1981, 1980, 1976, 1975, 1972, 1971, 1970, 1969, 1966, 1965, 1964, 1963, 1962, 1961, 1960, 1957, 1956, 1955, 1954, 1952, 1951, 1950, 1949, 1948, 1947, 1946, 1945, 1944, 1942, 1940, 1939, 1938, 1937, 1936, 1935, 1934, 1933, 1932, 1931, 1930, 1929, 1928, 1927, 1926, 1925, 1924, 1923, 1921, 1920

Address Researched	Address Not Identified in Research Source
714 77TH ST E	2014, 2010, 2006, 2004, 2003, 2001, 2000, 1999, 1996, 1995, 1992, 1991, 1990, 1986, 1985, 1981, 1980, 1976, 1975, 1972, 1971, 1970, 1969, 1967, 1966, 1965, 1964, 1963, 1962, 1961, 1960, 1958, 1957, 1956, 1955, 1954, 1952, 1950, 1949, 1948, 1947, 1946, 1945, 1944, 1942, 1940, 1939, 1938, 1937, 1936, 1935, 1934, 1933, 1932, 1931, 1930, 1929, 1928, 1927, 1926, 1925, 1924, 1923, 1921, 1920
714 79TH ST E	2014, 2010, 2006, 2004, 2003, 2001, 2000, 1999, 1996, 1995, 1992, 1991, 1990, 1986, 1985, 1981, 1980, 1976, 1975, 1972, 1971, 1970, 1969, 1967, 1966, 1965, 1964, 1963, 1962, 1961, 1960, 1958, 1957, 1956, 1955, 1954, 1952, 1950, 1949, 1948, 1947, 1946, 1945, 1944, 1942, 1940, 1939, 1938, 1937, 1936, 1935, 1934, 1933, 1932, 1931, 1930, 1929, 1928, 1927, 1926, 1925, 1924, 1923, 1921, 1920
714 E 77TH ST	2014, 2010, 2004, 2003, 2001, 2000, 1999, 1996, 1995, 1992, 1991, 1990, 1986, 1985, 1981, 1980, 1976, 1975, 1972, 1971, 1970, 1969, 1966, 1965, 1964, 1963, 1962, 1961, 1960, 1957, 1956, 1955, 1954, 1952, 1951, 1950, 1949, 1948, 1947, 1946, 1945, 1944, 1942, 1940, 1939, 1938, 1937, 1936, 1935, 1934, 1933, 1932, 1931, 1930, 1929, 1928, 1927, 1926, 1925, 1924, 1923, 1921, 1920
714 E 78TH ST	2014, 2010, 2004, 2003, 2001, 2000, 1999, 1996, 1995, 1992, 1991, 1990, 1986, 1985, 1981, 1980, 1976, 1975, 1972, 1971, 1970, 1969, 1967, 1966, 1965, 1964, 1963, 1962, 1961, 1960, 1957, 1956, 1955, 1954, 1952, 1951, 1950, 1949, 1948, 1947, 1946, 1945, 1944, 1942, 1940, 1939, 1938, 1937, 1936, 1935, 1934, 1933, 1932, 1931, 1930, 1929, 1928, 1927, 1926, 1925, 1924, 1923, 1921, 1920
714 E 79TH	2014, 2010, 2006, 2004, 2003, 2001, 2000, 1999, 1996, 1995, 1992, 1991, 1985, 1980, 1976, 1975, 1972, 1970, 1969, 1967, 1966, 1965, 1964, 1963, 1961, 1960, 1958, 1957, 1956, 1955, 1954, 1952, 1951, 1950, 1949, 1948, 1947, 1946, 1945, 1944, 1940, 1939, 1938, 1936, 1935, 1934, 1932, 1931, 1930, 1928, 1927, 1926, 1925, 1924, 1923, 1921, 1920
714 E 79TH ST	2014, 2010, 2004, 2003, 2001, 2000, 1999, 1996, 1995, 1992, 1991, 1990, 1986, 1985, 1981, 1980, 1976, 1975, 1972, 1971, 1970, 1969, 1966, 1965, 1964, 1963, 1962, 1961, 1960, 1957, 1956, 1955, 1954, 1952, 1951, 1950, 1949, 1948, 1947, 1946, 1945, 1944, 1942, 1940, 1939, 1938, 1937, 1936, 1935, 1934, 1933, 1932, 1931, 1930, 1929, 1928, 1927, 1926, 1925, 1924, 1923, 1921, 1920
715 E 78TH	2014, 2010, 2006, 2004, 2003, 2001, 2000, 1999, 1996, 1995, 1992, 1991, 1985, 1980, 1976, 1975, 1972, 1971, 1970, 1969, 1967, 1966, 1965, 1964, 1963, 1962, 1961, 1960, 1958, 1957, 1956, 1955, 1954, 1952, 1951, 1950, 1949, 1948, 1947, 1946, 1945, 1944, 1940, 1939, 1938, 1936, 1935, 1934, 1932, 1931, 1930, 1929, 1928, 1927, 1926, 1925, 1924, 1923, 1921, 1920
715 E 78TH ST	2014, 2010, 2004, 2003, 2001, 2000, 1999, 1996, 1995, 1992, 1991, 1990, 1986, 1985, 1981, 1980, 1976, 1975, 1972, 1971, 1970, 1969, 1967, 1966, 1965, 1964, 1963, 1962, 1961, 1960, 1958, 1957, 1956, 1955, 1954, 1952, 1951, 1950, 1949, 1948, 1947, 1946, 1945, 1944, 1942, 1940, 1939, 1938, 1937, 1936, 1935, 1934, 1933, 1932, 1931, 1930, 1929, 1928, 1927, 1926, 1925, 1924, 1923, 1921, 1920
717 77TH ST E	2014, 2010, 2006, 2004, 2003, 2001, 2000, 1999, 1996, 1995, 1992, 1991, 1990, 1986, 1985, 1981, 1980, 1976, 1975, 1972, 1971, 1970, 1969, 1967, 1966, 1965, 1964, 1963, 1962, 1961, 1960, 1958, 1957, 1956, 1955, 1954, 1952, 1950, 1949, 1948, 1947, 1946, 1945, 1944, 1942, 1940, 1939, 1938, 1937, 1936, 1935, 1934, 1933, 1932, 1931, 1930, 1929, 1928, 1927, 1926, 1925, 1924, 1923, 1921, 1920
717 E 77TH	2014, 2010, 2006, 2004, 2003, 2001, 2000, 1999, 1996, 1995, 1992, 1991, 1985, 1980, 1976, 1975, 1972, 1971, 1970, 1969, 1967, 1966, 1965, 1964, 1963, 1961, 1960, 1958, 1957, 1956, 1955, 1954, 1952, 1951, 1950, 1949, 1948, 1947, 1946, 1945, 1944, 1940, 1939, 1938, 1937, 1936, 1935, 1934, 1933, 1932, 1931, 1930, 1929, 1928, 1927, 1926, 1925, 1924, 1923, 1921, 1920
717 E 77TH ST	2014, 2010, 2004, 2003, 2001, 2000, 1999, 1996, 1995, 1992, 1991, 1990, 1986, 1985, 1981, 1980, 1976, 1975, 1972, 1971, 1970, 1969, 1967, 1966, 1965, 1964, 1963, 1962, 1961, 1960, 1957, 1956, 1955, 1954, 1952, 1951, 1950, 1949, 1948, 1947, 1946, 1945, 1944, 1942, 1940, 1939, 1938, 1937, 1936, 1935, 1934, 1933, 1932, 1931, 1930, 1929, 1928, 1927, 1926, 1925, 1924, 1923, 1921, 1920

Address Researched	Address Not Identified in Research Source
718 77TH ST E	2014, 2010, 2006, 2004, 2003, 2001, 2000, 1999, 1996, 1995, 1992, 1991, 1990, 1986, 1985, 1981, 1980, 1976, 1975, 1972, 1971, 1970, 1969, 1967, 1966, 1965, 1964, 1963, 1962, 1961, 1960, 1958, 1957, 1956, 1955, 1954, 1952, 1950, 1949, 1948, 1947, 1946, 1945, 1944, 1942, 1940, 1939, 1938, 1937, 1936, 1935, 1934, 1933, 1932, 1931, 1930, 1929, 1928, 1927, 1926, 1925, 1924, 1923, 1921, 1920
718 79TH ST E	2014, 2010, 2006, 2004, 2003, 2001, 2000, 1999, 1996, 1995, 1992, 1991, 1990, 1986, 1985, 1981, 1980, 1976, 1975, 1972, 1971, 1970, 1969, 1967, 1966, 1965, 1964, 1963, 1962, 1961, 1960, 1958, 1957, 1956, 1955, 1954, 1952, 1950, 1949, 1948, 1947, 1946, 1945, 1944, 1942, 1940, 1939, 1938, 1937, 1936, 1935, 1934, 1933, 1932, 1931, 1930, 1929, 1928, 1927, 1926, 1925, 1924, 1923, 1921, 1920
718 E 77TH ST	2014, 2010, 2004, 2003, 2001, 2000, 1999, 1996, 1995, 1992, 1991, 1990, 1986, 1985, 1981, 1980, 1976, 1975, 1972, 1971, 1970, 1969, 1967, 1966, 1965, 1964, 1963, 1962, 1961, 1960, 1957, 1956, 1955, 1954, 1952, 1951, 1950, 1949, 1948, 1947, 1946, 1945, 1944, 1942, 1940, 1939, 1938, 1937, 1936, 1935, 1934, 1933, 1932, 1931, 1930, 1929, 1928, 1927, 1926, 1925, 1924, 1923, 1921, 1920
718 E 78TH ST	2014, 2010, 2004, 2003, 2001, 2000, 1999, 1996, 1995, 1992, 1991, 1990, 1986, 1985, 1981, 1980, 1976, 1975, 1972, 1971, 1970, 1969, 1967, 1966, 1965, 1964, 1963, 1962, 1961, 1960, 1957, 1956, 1955, 1954, 1952, 1951, 1950, 1949, 1948, 1947, 1946, 1945, 1944, 1942, 1940, 1939, 1938, 1937, 1936, 1935, 1934, 1933, 1932, 1931, 1930, 1929, 1928, 1927, 1926, 1925, 1924, 1923, 1921, 1920
718 E 79TH	2014, 2010, 2006, 2004, 2003, 2001, 2000, 1999, 1996, 1995, 1992, 1991, 1986, 1985, 1980, 1976, 1975, 1972, 1971, 1970, 1969, 1967, 1966, 1965, 1964, 1963, 1961, 1960, 1958, 1957, 1956, 1955, 1954, 1952, 1951, 1950, 1949, 1948, 1947, 1946, 1945, 1944, 1940, 1939, 1938, 1936, 1935, 1934, 1932, 1931, 1930, 1929, 1928, 1927, 1926, 1925, 1924, 1923, 1921, 1920
718 E 79TH ST	2014, 2010, 2004, 2003, 2001, 2000, 1999, 1996, 1995, 1992, 1991, 1990, 1986, 1985, 1981, 1980, 1976, 1975, 1972, 1971, 1970, 1969, 1966, 1965, 1964, 1963, 1962, 1961, 1960, 1957, 1956, 1955, 1954, 1952, 1951, 1950, 1949, 1948, 1947, 1946, 1945, 1944, 1942, 1940, 1939, 1938, 1937, 1936, 1935, 1934, 1933, 1932, 1931, 1930, 1929, 1928, 1927, 1926, 1925, 1924, 1923, 1921, 1920
719 78TH ST E	2014, 2010, 2006, 2004, 2003, 2001, 2000, 1999, 1996, 1995, 1992, 1991, 1990, 1986, 1985, 1981, 1980, 1976, 1975, 1972, 1971, 1970, 1969, 1967, 1966, 1965, 1964, 1963, 1962, 1961, 1960, 1958, 1957, 1956, 1955, 1954, 1952, 1950, 1949, 1948, 1947, 1946, 1945, 1944, 1942, 1940, 1939, 1938, 1937, 1936, 1935, 1934, 1933, 1932, 1931, 1930, 1929, 1928, 1927, 1926, 1925, 1924, 1923, 1921, 1920
719 79TH ST E	2014, 2010, 2006, 2004, 2003, 2001, 2000, 1999, 1996, 1995, 1992, 1991, 1990, 1986, 1985, 1981, 1980, 1976, 1975, 1972, 1971, 1970, 1969, 1967, 1966, 1965, 1964, 1963, 1962, 1961, 1960, 1958, 1957, 1956, 1955, 1954, 1952, 1950, 1949, 1948, 1947, 1946, 1945, 1944, 1942, 1940, 1939, 1938, 1937, 1936, 1935, 1934, 1933, 1932, 1931, 1930, 1929, 1928, 1927, 1926, 1925, 1924, 1923, 1921, 1920
719 E 78TH	2014, 2010, 2006, 2004, 2003, 2001, 2000, 1999, 1996, 1995, 1992, 1991, 1985, 1980, 1976, 1975, 1972, 1970, 1969, 1967, 1966, 1965, 1964, 1963, 1961, 1960, 1958, 1957, 1956, 1955, 1954, 1952, 1951, 1950, 1949, 1948, 1947, 1946, 1945, 1944, 1940, 1939, 1938, 1936, 1935, 1934, 1932, 1931, 1930, 1928, 1927, 1926, 1925, 1924, 1923, 1921, 1920
719 E 78TH ST	2014, 2010, 2004, 2003, 2001, 2000, 1999, 1996, 1995, 1992, 1991, 1990, 1986, 1985, 1981, 1980, 1976, 1975, 1972, 1971, 1970, 1969, 1966, 1965, 1964, 1963, 1962, 1961, 1960, 1957, 1956, 1955, 1954, 1952, 1951, 1950, 1949, 1948, 1947, 1946, 1945, 1944, 1942, 1940, 1939, 1938, 1937, 1936, 1935, 1934, 1933, 1932, 1931, 1930, 1929, 1928, 1927, 1926, 1925, 1924, 1923, 1921, 1920
719 E 79TH ST	2014, 2010, 2004, 2003, 2001, 2000, 1999, 1996, 1995, 1992, 1991, 1990, 1986, 1985, 1981, 1980, 1976, 1975, 1972, 1971, 1970, 1969, 1966, 1965, 1964, 1963, 1962, 1961, 1960, 1957, 1956, 1955, 1954, 1952, 1951, 1950, 1949, 1948, 1947, 1946, 1945, 1944, 1942, 1940, 1939, 1938, 1937, 1936, 1935, 1934, 1933, 1932, 1931, 1930, 1929, 1928, 1927, 1926, 1925, 1924, 1923, 1921, 1920

Address Researched	Address Not Identified in Research Source
720 78TH ST E	2014, 2010, 2006, 2004, 2003, 2001, 2000, 1999, 1996, 1995, 1992, 1991, 1990, 1986, 1985, 1981, 1980, 1976, 1975, 1972, 1971, 1970, 1969, 1967, 1966, 1965, 1964, 1963, 1962, 1961, 1960, 1958, 1957, 1956, 1955, 1954, 1952, 1950, 1949, 1948, 1947, 1946, 1945, 1944, 1942, 1940, 1939, 1938, 1937, 1936, 1935, 1934, 1933, 1932, 1931, 1930, 1929, 1928, 1927, 1926, 1925, 1924, 1923, 1921, 1920
720 E 78TH ST	2014, 2010, 2004, 2003, 2001, 2000, 1999, 1996, 1995, 1992, 1991, 1990, 1986, 1985, 1981, 1980, 1976, 1975, 1972, 1971, 1970, 1969, 1966, 1965, 1964, 1963, 1962, 1961, 1960, 1957, 1956, 1955, 1954, 1952, 1951, 1950, 1949, 1948, 1947, 1946, 1945, 1944, 1942, 1940, 1939, 1938, 1937, 1936, 1935, 1934, 1933, 1932, 1931, 1930, 1929, 1928, 1927, 1926, 1925, 1924, 1923, 1921, 1920
721 E 77TH ST	2014, 2010, 2004, 2003, 2001, 2000, 1999, 1996, 1995, 1992, 1991, 1990, 1986, 1985, 1981, 1980, 1976, 1975, 1972, 1971, 1970, 1969, 1966, 1965, 1964, 1963, 1962, 1961, 1960, 1958, 1957, 1956, 1955, 1954, 1952, 1951, 1950, 1949, 1948, 1947, 1946, 1945, 1944, 1942, 1940, 1939, 1938, 1937, 1936, 1935, 1934, 1933, 1932, 1931, 1930, 1929, 1928, 1927, 1926, 1925, 1924, 1923, 1921, 1920
722 77TH ST E	2014, 2010, 2006, 2004, 2003, 2001, 2000, 1999, 1996, 1995, 1992, 1991, 1990, 1986, 1985, 1981, 1980, 1976, 1975, 1972, 1971, 1970, 1969, 1967, 1966, 1965, 1964, 1963, 1962, 1961, 1960, 1958, 1957, 1956, 1955, 1954, 1952, 1950, 1949, 1948, 1947, 1946, 1945, 1944, 1942, 1940, 1939, 1938, 1937, 1936, 1935, 1934, 1933, 1932, 1931, 1930, 1929, 1928, 1927, 1926, 1925, 1924, 1923, 1921, 1920
722 79TH ST E	2014, 2010, 2006, 2004, 2003, 2001, 2000, 1999, 1996, 1995, 1992, 1991, 1990, 1986, 1985, 1981, 1980, 1976, 1975, 1972, 1971, 1970, 1969, 1967, 1966, 1965, 1964, 1963, 1962, 1961, 1960, 1958, 1957, 1956, 1955, 1954, 1952, 1950, 1949, 1948, 1947, 1946, 1945, 1944, 1942, 1940, 1939, 1938, 1937, 1936, 1935, 1934, 1933, 1932, 1931, 1930, 1929, 1928, 1927, 1926, 1925, 1924, 1923, 1921, 1920
722 E 77TH	2014, 2010, 2006, 2004, 2003, 2001, 2000, 1999, 1996, 1995, 1992, 1991, 1985, 1980, 1976, 1975, 1972, 1970, 1969, 1967, 1966, 1965, 1964, 1963, 1961, 1960, 1958, 1957, 1956, 1955, 1954, 1952, 1951, 1950, 1949, 1948, 1947, 1946, 1945, 1944, 1940, 1939, 1938, 1936, 1935, 1934, 1932, 1931, 1930, 1928, 1927, 1926, 1925, 1924, 1923, 1921, 1920
722 E 77TH ST	2014, 2010, 2004, 2003, 2001, 2000, 1999, 1996, 1995, 1992, 1991, 1990, 1986, 1985, 1981, 1980, 1976, 1975, 1972, 1971, 1970, 1969, 1966, 1965, 1964, 1963, 1962, 1961, 1960, 1957, 1956, 1955, 1954, 1952, 1951, 1950, 1949, 1948, 1947, 1946, 1945, 1944, 1942, 1940, 1939, 1938, 1937, 1936, 1935, 1934, 1933, 1932, 1931, 1930, 1929, 1928, 1927, 1926, 1925, 1924, 1923, 1921, 1920
722 E 78TH ST	2014, 2010, 2004, 2003, 2001, 2000, 1999, 1996, 1995, 1992, 1991, 1990, 1986, 1985, 1981, 1980, 1976, 1975, 1972, 1971, 1970, 1969, 1967, 1966, 1965, 1964, 1963, 1962, 1961, 1960, 1958, 1957, 1956, 1955, 1954, 1952, 1951, 1950, 1949, 1948, 1947, 1946, 1945, 1944, 1942, 1940, 1939, 1938, 1937, 1936, 1935, 1934, 1933, 1932, 1931, 1930, 1929, 1928, 1927, 1926, 1925, 1924, 1923, 1921, 1920
722 E 79TH	2014, 2010, 2006, 2004, 2003, 2001, 2000, 1999, 1996, 1995, 1992, 1991, 1985, 1980, 1976, 1975, 1972, 1970, 1969, 1967, 1966, 1965, 1964, 1963, 1962, 1961, 1960, 1958, 1957, 1956, 1955, 1954, 1952, 1951, 1950, 1949, 1948, 1947, 1946, 1945, 1944, 1940, 1939, 1938, 1936, 1935, 1934, 1933, 1932, 1931, 1930, 1928, 1927, 1926, 1925, 1924, 1923, 1921, 1920
722 E 79TH ST	2014, 2010, 2004, 2003, 2001, 2000, 1999, 1996, 1995, 1992, 1991, 1990, 1986, 1985, 1981, 1980, 1976, 1975, 1972, 1971, 1970, 1969, 1966, 1965, 1964, 1963, 1962, 1961, 1960, 1957, 1956, 1955, 1954, 1952, 1951, 1950, 1949, 1948, 1947, 1946, 1945, 1944, 1942, 1940, 1939, 1938, 1937, 1936, 1935, 1934, 1933, 1932, 1931, 1930, 1929, 1928, 1927, 1926, 1925, 1924, 1923, 1921, 1920
723 77TH ST E	2014, 2010, 2006, 2004, 2003, 2001, 2000, 1999, 1996, 1995, 1992, 1991, 1990, 1986, 1985, 1981, 1980, 1976, 1975, 1972, 1971, 1970, 1969, 1967, 1966, 1965, 1964, 1963, 1962, 1961, 1960, 1958, 1957, 1956, 1955, 1954, 1952, 1950, 1949, 1948, 1947, 1946, 1945, 1944, 1942, 1940, 1939, 1938, 1937, 1936, 1935, 1934, 1933, 1932, 1931, 1930, 1929, 1928, 1927, 1926, 1925, 1924, 1923, 1921, 1920

Address Researched	Address Not Identified in Research Source
723 78TH ST E	2014, 2010, 2006, 2004, 2003, 2001, 2000, 1999, 1996, 1995, 1992, 1991, 1990, 1986, 1985, 1981, 1980, 1976, 1975, 1972, 1971, 1970, 1969, 1967, 1966, 1965, 1964, 1963, 1962, 1961, 1960, 1958, 1957, 1956, 1955, 1954, 1952, 1950, 1949, 1948, 1947, 1946, 1945, 1944, 1942, 1940, 1939, 1938, 1937, 1936, 1935, 1934, 1933, 1932, 1931, 1930, 1929, 1928, 1927, 1926, 1925, 1924, 1923, 1921, 1920
723 79TH ST E	2014, 2010, 2006, 2004, 2003, 2001, 2000, 1999, 1996, 1995, 1992, 1991, 1990, 1986, 1985, 1981, 1980, 1976, 1975, 1972, 1971, 1970, 1969, 1967, 1966, 1965, 1964, 1963, 1962, 1961, 1960, 1958, 1957, 1956, 1955, 1954, 1952, 1950, 1949, 1948, 1947, 1946, 1945, 1944, 1942, 1940, 1939, 1938, 1937, 1936, 1935, 1934, 1933, 1932, 1931, 1930, 1929, 1928, 1927, 1926, 1925, 1924, 1923, 1921, 1920
723 E 78TH	2014, 2010, 2006, 2004, 2003, 2001, 2000, 1999, 1996, 1995, 1992, 1991, 1985, 1980, 1976, 1975, 1972, 1971, 1970, 1969, 1967, 1966, 1965, 1964, 1963, 1961, 1960, 1958, 1957, 1956, 1955, 1954, 1952, 1951, 1950, 1949, 1948, 1947, 1946, 1945, 1944, 1942, 1940, 1939, 1938, 1936, 1935, 1934, 1932, 1931, 1930, 1929, 1928, 1927, 1926, 1925, 1924, 1923, 1921, 1920
723 E 78TH ST	2014, 2010, 2004, 2003, 2001, 2000, 1999, 1996, 1995, 1992, 1991, 1990, 1986, 1985, 1981, 1980, 1976, 1975, 1972, 1971, 1970, 1969, 1966, 1965, 1964, 1963, 1962, 1961, 1960, 1957, 1956, 1955, 1954, 1952, 1951, 1950, 1949, 1948, 1947, 1946, 1945, 1944, 1942, 1940, 1939, 1938, 1937, 1936, 1935, 1934, 1933, 1932, 1931, 1930, 1929, 1928, 1927, 1926, 1925, 1924, 1923, 1921, 1920
723 E 79TH ST	2014, 2010, 2004, 2003, 2001, 2000, 1999, 1996, 1995, 1992, 1991, 1990, 1986, 1985, 1981, 1980, 1976, 1975, 1972, 1971, 1970, 1969, 1966, 1965, 1964, 1963, 1962, 1961, 1960, 1957, 1956, 1955, 1954, 1952, 1951, 1950, 1949, 1948, 1947, 1946, 1945, 1944, 1942, 1940, 1939, 1938, 1937, 1936, 1935, 1934, 1933, 1932, 1931, 1930, 1929, 1928, 1927, 1926, 1925, 1924, 1923, 1921, 1920
724 E 78TH ST	2014, 2010, 2006, 2004, 2003, 2001, 2000, 1999, 1996, 1995, 1992, 1991, 1990, 1986, 1985, 1981, 1980, 1976, 1975, 1972, 1971, 1970, 1969, 1966, 1965, 1964, 1963, 1962, 1961, 1960, 1958, 1957, 1956, 1955, 1954, 1952, 1951, 1950, 1949, 1948, 1947, 1946, 1945, 1944, 1942, 1940, 1939, 1938, 1937, 1936, 1935, 1934, 1933, 1932, 1931, 1930, 1929, 1928, 1927, 1926, 1925, 1924, 1923, 1921, 1920
724 E 79TH	2014, 2010, 2006, 2004, 2003, 2001, 2000, 1999, 1996, 1995, 1992, 1991, 1990, 1985, 1980, 1976, 1975, 1972, 1971, 1970, 1969, 1967, 1966, 1965, 1964, 1963, 1962, 1961, 1960, 1958, 1957, 1956, 1955, 1954, 1952, 1951, 1950, 1949, 1948, 1947, 1946, 1945, 1944, 1940, 1939, 1938, 1937, 1936, 1935, 1934, 1933, 1932, 1931, 1930, 1929, 1928, 1927, 1926, 1925, 1924, 1923, 1921, 1920
724 E 79TH ST	2014, 2010, 2004, 2003, 2001, 2000, 1999, 1996, 1995, 1992, 1991, 1990, 1986, 1985, 1981, 1980, 1976, 1975, 1972, 1971, 1970, 1969, 1967, 1966, 1965, 1964, 1963, 1962, 1961, 1960, 1958, 1957, 1956, 1955, 1954, 1952, 1951, 1950, 1949, 1948, 1947, 1946, 1945, 1944, 1942, 1940, 1939, 1938, 1937, 1936, 1935, 1934, 1933, 1932, 1931, 1930, 1929, 1928, 1927, 1926, 1925, 1924, 1923, 1921, 1920
725 77TH ST E	2014, 2010, 2006, 2004, 2003, 2001, 2000, 1999, 1996, 1995, 1992, 1991, 1990, 1986, 1985, 1981, 1980, 1976, 1975, 1972, 1971, 1970, 1969, 1967, 1966, 1965, 1964, 1963, 1962, 1961, 1960, 1958, 1957, 1956, 1955, 1954, 1952, 1950, 1949, 1948, 1947, 1946, 1945, 1944, 1942, 1940, 1939, 1938, 1937, 1936, 1935, 1934, 1933, 1932, 1931, 1930, 1929, 1928, 1927, 1926, 1925, 1924, 1923, 1921, 1920
725 E 77TH	2014, 2010, 2006, 2004, 2003, 2001, 2000, 1999, 1996, 1995, 1992, 1991, 1985, 1980, 1976, 1975, 1972, 1970, 1969, 1967, 1966, 1965, 1964, 1963, 1961, 1960, 1958, 1957, 1956, 1955, 1954, 1952, 1951, 1950, 1949, 1948, 1947, 1946, 1945, 1944, 1940, 1939, 1938, 1936, 1935, 1934, 1932, 1931, 1930, 1928, 1927, 1926, 1925, 1923, 1921, 1920
725 E 77TH ST	2014, 2010, 2004, 2003, 2001, 2000, 1999, 1996, 1995, 1992, 1991, 1990, 1986, 1985, 1981, 1980, 1976, 1975, 1972, 1971, 1970, 1969, 1966, 1965, 1964, 1963, 1962, 1961, 1960, 1957, 1956, 1955, 1954, 1952, 1951, 1950, 1949, 1948, 1947, 1946, 1945, 1944, 1942, 1940, 1939, 1938, 1937, 1936, 1935, 1934, 1933, 1932, 1931, 1930, 1929, 1928, 1927, 1926, 1925, 1924, 1923, 1921, 1920

Address Researched	Address Not Identified in Research Source
726 77TH ST E	2014, 2010, 2006, 2004, 2003, 2001, 2000, 1999, 1996, 1995, 1992, 1991, 1990, 1986, 1985, 1981, 1980, 1976, 1975, 1972, 1971, 1970, 1969, 1967, 1966, 1965, 1964, 1963, 1962, 1961, 1960, 1958, 1957, 1956, 1955, 1954, 1952, 1950, 1949, 1948, 1947, 1946, 1945, 1944, 1942, 1940, 1939, 1938, 1937, 1936, 1935, 1934, 1933, 1932, 1931, 1930, 1929, 1928, 1927, 1926, 1925, 1924, 1923, 1921, 1920
726 78TH ST E	2014, 2010, 2006, 2004, 2003, 2001, 2000, 1999, 1996, 1995, 1992, 1991, 1990, 1986, 1985, 1981, 1980, 1976, 1975, 1972, 1971, 1970, 1969, 1967, 1966, 1965, 1964, 1963, 1962, 1961, 1960, 1958, 1957, 1956, 1955, 1954, 1952, 1950, 1949, 1948, 1947, 1946, 1945, 1944, 1942, 1940, 1939, 1938, 1937, 1936, 1935, 1934, 1933, 1932, 1931, 1930, 1929, 1928, 1927, 1926, 1925, 1924, 1923, 1921, 1920
726 79TH ST E	2014, 2010, 2006, 2004, 2003, 2001, 2000, 1999, 1996, 1995, 1992, 1991, 1990, 1986, 1985, 1981, 1980, 1976, 1975, 1972, 1971, 1970, 1969, 1967, 1966, 1965, 1964, 1963, 1962, 1961, 1960, 1958, 1957, 1956, 1955, 1954, 1952, 1950, 1949, 1948, 1947, 1946, 1945, 1944, 1942, 1940, 1939, 1938, 1937, 1936, 1935, 1934, 1933, 1932, 1931, 1930, 1929, 1928, 1927, 1926, 1925, 1924, 1923, 1921, 1920
726 E 77TH	2014, 2010, 2006, 2004, 2003, 2001, 2000, 1999, 1996, 1995, 1992, 1991, 1985, 1980, 1976, 1975, 1972, 1970, 1969, 1967, 1966, 1965, 1964, 1963, 1961, 1960, 1958, 1957, 1956, 1955, 1954, 1952, 1951, 1950, 1949, 1948, 1947, 1946, 1945, 1944, 1942, 1940, 1939, 1938, 1937, 1936, 1935, 1934, 1933, 1932, 1931, 1930, 1929, 1928, 1927, 1926, 1925, 1924, 1923, 1921, 1920
726 E 77TH ST	2014, 2010, 2004, 2003, 2001, 2000, 1999, 1996, 1992, 1991, 1990, 1986, 1985, 1981, 1980, 1976, 1975, 1972, 1971, 1970, 1969, 1966, 1965, 1964, 1963, 1962, 1961, 1960, 1957, 1956, 1955, 1954, 1952, 1951, 1950, 1949, 1948, 1947, 1946, 1945, 1944, 1942, 1940, 1939, 1938, 1937, 1936, 1935, 1934, 1933, 1932, 1931, 1930, 1929, 1928, 1927, 1926, 1925, 1924, 1923, 1921, 1920
726 E 78TH ST	2014, 2010, 2004, 2003, 2001, 2000, 1999, 1996, 1995, 1992, 1991, 1990, 1986, 1985, 1981, 1980, 1976, 1975, 1972, 1971, 1970, 1969, 1966, 1965, 1964, 1963, 1962, 1961, 1960, 1957, 1956, 1955, 1954, 1952, 1951, 1950, 1949, 1948, 1947, 1946, 1945, 1944, 1942, 1940, 1939, 1938, 1937, 1936, 1935, 1934, 1933, 1932, 1931, 1930, 1929, 1928, 1927, 1926, 1925, 1924, 1923, 1921, 1920
726 E 79TH ST	2014, 2010, 2004, 2003, 2001, 2000, 1999, 1996, 1995, 1992, 1991, 1990, 1986, 1985, 1981, 1980, 1976, 1975, 1972, 1971, 1970, 1969, 1967, 1966, 1965, 1964, 1963, 1962, 1961, 1960, 1958, 1957, 1956, 1955, 1954, 1952, 1951, 1950, 1949, 1948, 1947, 1946, 1945, 1944, 1942, 1940, 1939, 1938, 1937, 1936, 1935, 1934, 1933, 1932, 1931, 1930, 1929, 1928, 1927, 1926, 1925, 1924, 1923, 1921, 1920
727 79TH ST E	2014, 2010, 2006, 2004, 2003, 2001, 2000, 1999, 1996, 1995, 1992, 1991, 1990, 1986, 1985, 1981, 1980, 1976, 1975, 1972, 1971, 1970, 1969, 1967, 1966, 1965, 1964, 1963, 1962, 1961, 1960, 1958, 1957, 1956, 1955, 1954, 1952, 1950, 1949, 1948, 1947, 1946, 1945, 1944, 1942, 1940, 1939, 1938, 1937, 1936, 1935, 1934, 1933, 1932, 1931, 1930, 1929, 1928, 1927, 1926, 1925, 1924, 1923, 1921, 1920
727 E 78TH ST	2014, 2010, 2004, 2003, 2001, 2000, 1999, 1996, 1995, 1992, 1991, 1990, 1986, 1985, 1981, 1980, 1976, 1975, 1972, 1971, 1970, 1969, 1966, 1965, 1964, 1963, 1962, 1961, 1960, 1958, 1957, 1956, 1955, 1954, 1952, 1951, 1950, 1949, 1948, 1947, 1946, 1945, 1944, 1942, 1940, 1939, 1938, 1937, 1936, 1935, 1934, 1933, 1932, 1931, 1930, 1929, 1928, 1927, 1926, 1925, 1924, 1923, 1921, 1920
727 E 79TH	2014, 2010, 2006, 2004, 2003, 2001, 2000, 1999, 1996, 1995, 1992, 1991, 1985, 1980, 1976, 1975, 1972, 1970, 1969, 1967, 1966, 1965, 1964, 1963, 1961, 1960, 1958, 1957, 1956, 1955, 1954, 1952, 1951, 1950, 1949, 1948, 1947, 1946, 1945, 1944, 1940, 1939, 1938, 1936, 1935, 1934, 1932, 1931, 1930, 1929, 1928, 1927, 1926, 1925, 1924, 1923, 1921, 1920
727 E 79TH ST	2014, 2010, 2004, 2003, 2001, 2000, 1999, 1996, 1995, 1992, 1991, 1990, 1986, 1985, 1981, 1980, 1976, 1975, 1972, 1971, 1970, 1969, 1966, 1965, 1964, 1963, 1962, 1961, 1960, 1958, 1957, 1956, 1955, 1954, 1952, 1951, 1950, 1949, 1948, 1947, 1946, 1945, 1944, 1942, 1940, 1939, 1938, 1937, 1936, 1935, 1934, 1933, 1932, 1931, 1930, 1929, 1928, 1927, 1926, 1925, 1924, 1923, 1921, 1920

Address Researched	Address Not Identified in Research Source
729 E 77TH ST	2014, 2010, 2004, 2003, 2001, 2000, 1999, 1996, 1995, 1992, 1991, 1990, 1986, 1985, 1981, 1980, 1976, 1975, 1972, 1971, 1970, 1969, 1966, 1965, 1964, 1963, 1962, 1961, 1960, 1957, 1956, 1955, 1954, 1952, 1951, 1950, 1949, 1948, 1947, 1946, 1945, 1944, 1942, 1940, 1939, 1938, 1937, 1936, 1935, 1934, 1933, 1932, 1931, 1930, 1929, 1928, 1927, 1926, 1925, 1924, 1923, 1921, 1920
730 77TH ST E	2014, 2010, 2006, 2004, 2003, 2001, 2000, 1999, 1996, 1995, 1992, 1991, 1990, 1986, 1985, 1981, 1980, 1976, 1975, 1972, 1971, 1970, 1969, 1967, 1966, 1965, 1964, 1963, 1962, 1961, 1960, 1958, 1957, 1956, 1955, 1954, 1952, 1950, 1949, 1948, 1947, 1946, 1945, 1944, 1942, 1940, 1939, 1938, 1937, 1936, 1935, 1934, 1933, 1932, 1931, 1930, 1929, 1928, 1927, 1926, 1925, 1924, 1923, 1921, 1920
730 78TH ST E	2014, 2010, 2006, 2004, 2003, 2001, 2000, 1999, 1996, 1995, 1992, 1991, 1990, 1986, 1985, 1981, 1980, 1976, 1975, 1972, 1971, 1970, 1969, 1967, 1966, 1965, 1964, 1963, 1962, 1961, 1960, 1958, 1957, 1956, 1955, 1954, 1952, 1950, 1949, 1948, 1947, 1946, 1945, 1944, 1942, 1940, 1939, 1938, 1937, 1936, 1935, 1934, 1933, 1932, 1931, 1930, 1929, 1928, 1927, 1926, 1925, 1924, 1923, 1921, 1920
730 79TH ST E	2014, 2010, 2006, 2004, 2003, 2001, 2000, 1999, 1996, 1995, 1992, 1991, 1990, 1986, 1985, 1981, 1980, 1976, 1975, 1972, 1971, 1970, 1969, 1967, 1966, 1965, 1964, 1963, 1962, 1961, 1960, 1958, 1957, 1956, 1955, 1954, 1952, 1950, 1949, 1948, 1947, 1946, 1945, 1944, 1942, 1940, 1939, 1938, 1937, 1936, 1935, 1934, 1933, 1932, 1931, 1930, 1929, 1928, 1927, 1926, 1925, 1924, 1923, 1921, 1920
730 E 77TH ST	2014, 2010, 2004, 2003, 2001, 2000, 1999, 1996, 1995, 1992, 1991, 1990, 1986, 1985, 1981, 1980, 1976, 1975, 1972, 1971, 1970, 1969, 1967, 1966, 1965, 1964, 1963, 1962, 1961, 1960, 1958, 1957, 1956, 1955, 1954, 1952, 1951, 1950, 1949, 1948, 1947, 1946, 1945, 1944, 1942, 1940, 1939, 1938, 1937, 1936, 1935, 1934, 1933, 1932, 1931, 1930, 1929, 1928, 1927, 1926, 1925, 1924, 1923, 1921, 1920
730 E 78TH ST	2014, 2010, 2006, 2004, 2003, 2001, 2000, 1999, 1996, 1995, 1992, 1991, 1990, 1986, 1985, 1981, 1980, 1976, 1975, 1972, 1971, 1970, 1969, 1966, 1965, 1964, 1963, 1962, 1961, 1960, 1958, 1957, 1956, 1955, 1954, 1952, 1951, 1950, 1949, 1948, 1947, 1946, 1945, 1944, 1942, 1940, 1939, 1938, 1937, 1936, 1935, 1934, 1933, 1932, 1931, 1930, 1929, 1928, 1927, 1926, 1925, 1924, 1923, 1921, 1920
730 E 79TH	2014, 2010, 2006, 2004, 2003, 2001, 2000, 1999, 1996, 1995, 1992, 1991, 1985, 1980, 1976, 1975, 1972, 1970, 1969, 1967, 1966, 1965, 1964, 1963, 1961, 1960, 1958, 1957, 1956, 1955, 1954, 1952, 1951, 1950, 1949, 1948, 1947, 1946, 1945, 1944, 1940, 1939, 1938, 1937, 1936, 1935, 1934, 1933, 1932, 1931, 1930, 1929, 1928, 1927, 1926, 1925, 1924, 1923, 1921, 1920
730 E 79TH ST	2014, 2010, 2004, 2003, 2001, 2000, 1999, 1996, 1992, 1991, 1990, 1986, 1985, 1981, 1980, 1976, 1975, 1972, 1971, 1970, 1969, 1966, 1965, 1964, 1963, 1962, 1961, 1960, 1957, 1956, 1955, 1954, 1952, 1951, 1950, 1949, 1948, 1947, 1946, 1945, 1944, 1942, 1940, 1939, 1938, 1937, 1936, 1935, 1934, 1933, 1932, 1931, 1930, 1929, 1928, 1927, 1926, 1925, 1924, 1923, 1921, 1920
731 77TH ST E	2014, 2010, 2006, 2004, 2003, 2001, 2000, 1999, 1996, 1995, 1992, 1991, 1990, 1986, 1985, 1981, 1980, 1976, 1975, 1972, 1971, 1970, 1969, 1967, 1966, 1965, 1964, 1963, 1962, 1961, 1960, 1958, 1957, 1956, 1955, 1954, 1952, 1950, 1949, 1948, 1947, 1946, 1945, 1944, 1942, 1940, 1939, 1938, 1937, 1936, 1935, 1934, 1933, 1932, 1931, 1930, 1929, 1928, 1927, 1926, 1925, 1924, 1923, 1921, 1920
731 78TH ST E	2014, 2010, 2006, 2004, 2003, 2001, 2000, 1999, 1996, 1995, 1992, 1991, 1990, 1986, 1985, 1981, 1980, 1976, 1975, 1972, 1971, 1970, 1969, 1967, 1966, 1965, 1964, 1963, 1962, 1961, 1960, 1958, 1957, 1956, 1955, 1954, 1952, 1950, 1949, 1948, 1947, 1946, 1945, 1944, 1942, 1940, 1939, 1938, 1937, 1936, 1935, 1934, 1933, 1932, 1931, 1930, 1929, 1928, 1927, 1926, 1925, 1924, 1923, 1921, 1920
731 E 77TH	2014, 2010, 2006, 2004, 2003, 2001, 2000, 1999, 1996, 1995, 1992, 1991, 1985, 1980, 1976, 1975, 1972, 1971, 1970, 1969, 1967, 1966, 1965, 1964, 1963, 1962, 1961, 1960, 1958, 1957, 1956, 1955, 1954, 1952, 1951, 1950, 1949, 1948, 1947, 1946, 1945, 1944, 1942, 1940, 1939, 1938, 1936, 1935, 1934, 1932, 1931, 1930, 1929, 1928, 1927, 1926, 1925, 1924, 1923, 1921, 1920

Address Researched	Address Not Identified in Research Source
731 E 77TH ST	2014, 2010, 2004, 2003, 2001, 2000, 1999, 1996, 1992, 1991, 1990, 1986, 1985, 1981, 1980, 1976, 1975, 1972, 1971, 1970, 1969, 1967, 1966, 1965, 1964, 1963, 1962, 1961, 1960, 1957, 1956, 1955, 1954, 1952, 1951, 1950, 1949, 1948, 1947, 1946, 1945, 1944, 1942, 1940, 1939, 1938, 1937, 1936, 1935, 1934, 1933, 1932, 1931, 1930, 1929, 1928, 1927, 1926, 1925, 1924, 1923, 1921, 1920
731 E 78TH	2014, 2010, 2006, 2004, 2003, 2001, 2000, 1999, 1996, 1995, 1992, 1991, 1986, 1985, 1981, 1980, 1976, 1975, 1972, 1970, 1969, 1967, 1966, 1965, 1964, 1963, 1962, 1961, 1960, 1958, 1957, 1956, 1955, 1954, 1952, 1951, 1950, 1949, 1948, 1947, 1946, 1945, 1944, 1940, 1939, 1938, 1936, 1935, 1934, 1932, 1931, 1930, 1928, 1927, 1926, 1925, 1924, 1923, 1921, 1920
731 E 78TH ST	2014, 2010, 2004, 2003, 2001, 2000, 1999, 1996, 1995, 1992, 1991, 1990, 1986, 1985, 1981, 1980, 1976, 1975, 1972, 1971, 1970, 1969, 1967, 1966, 1965, 1964, 1963, 1962, 1961, 1960, 1957, 1956, 1955, 1954, 1952, 1951, 1950, 1949, 1948, 1947, 1946, 1945, 1944, 1942, 1940, 1939, 1938, 1937, 1936, 1935, 1934, 1933, 1932, 1931, 1930, 1929, 1928, 1927, 1926, 1925, 1924, 1923, 1921, 1920
731 E 79TH ST	2014, 2010, 2006, 2004, 2003, 2001, 2000, 1999, 1996, 1995, 1992, 1991, 1990, 1986, 1985, 1981, 1980, 1976, 1975, 1972, 1971, 1970, 1969, 1967, 1966, 1965, 1964, 1963, 1962, 1961, 1960, 1957, 1956, 1955, 1954, 1952, 1951, 1950, 1949, 1948, 1947, 1946, 1945, 1944, 1942, 1940, 1939, 1938, 1937, 1936, 1935, 1934, 1933, 1932, 1931, 1930, 1929, 1928, 1927, 1926, 1925, 1924, 1923, 1921, 1920
733 1/2 E 77TH	2014, 2010, 2006, 2004, 2003, 2001, 2000, 1999, 1996, 1995, 1992, 1991, 1986, 1985, 1981, 1980, 1976, 1975, 1972, 1971, 1970, 1969, 1967, 1966, 1965, 1964, 1963, 1962, 1961, 1960, 1958, 1957, 1956, 1955, 1954, 1952, 1951, 1950, 1949, 1948, 1947, 1946, 1945, 1944, 1942, 1940, 1939, 1938, 1937, 1936, 1935, 1934, 1933, 1932, 1931, 1930, 1929, 1928, 1927, 1926, 1925, 1924, 1923, 1921, 1920
733 77TH ST E	2014, 2010, 2006, 2004, 2003, 2001, 2000, 1999, 1996, 1995, 1992, 1991, 1990, 1986, 1985, 1981, 1980, 1976, 1975, 1972, 1971, 1970, 1969, 1967, 1966, 1965, 1964, 1963, 1962, 1961, 1960, 1958, 1957, 1956, 1955, 1954, 1952, 1950, 1949, 1948, 1947, 1946, 1945, 1944, 1942, 1940, 1939, 1938, 1937, 1936, 1935, 1934, 1933, 1932, 1931, 1930, 1929, 1928, 1927, 1926, 1925, 1924, 1923, 1921, 1920
733 E 77TH ST	2014, 2010, 2004, 2003, 2001, 2000, 1999, 1996, 1995, 1992, 1991, 1990, 1986, 1985, 1981, 1980, 1976, 1975, 1972, 1971, 1970, 1969, 1966, 1965, 1964, 1963, 1962, 1961, 1960, 1957, 1956, 1955, 1954, 1952, 1951, 1950, 1949, 1948, 1947, 1946, 1945, 1944, 1942, 1940, 1939, 1938, 1937, 1936, 1935, 1934, 1933, 1932, 1931, 1930, 1929, 1928, 1927, 1926, 1925, 1924, 1923, 1921, 1920
734 77TH ST E	2014, 2010, 2006, 2004, 2003, 2001, 2000, 1999, 1996, 1995, 1992, 1991, 1990, 1986, 1985, 1981, 1980, 1976, 1975, 1972, 1971, 1970, 1969, 1967, 1966, 1965, 1964, 1963, 1962, 1961, 1960, 1958, 1957, 1956, 1955, 1954, 1952, 1950, 1949, 1948, 1947, 1946, 1945, 1944, 1942, 1940, 1939, 1938, 1937, 1936, 1935, 1934, 1933, 1932, 1931, 1930, 1929, 1928, 1927, 1926, 1925, 1924, 1923, 1921, 1920
734 78TH ST E	2014, 2010, 2006, 2004, 2003, 2001, 2000, 1999, 1996, 1995, 1992, 1991, 1990, 1986, 1985, 1981, 1980, 1976, 1975, 1972, 1971, 1970, 1969, 1967, 1966, 1965, 1964, 1963, 1962, 1961, 1960, 1958, 1957, 1956, 1955, 1954, 1952, 1950, 1949, 1948, 1947, 1946, 1945, 1944, 1942, 1940, 1939, 1938, 1937, 1936, 1935, 1934, 1933, 1932, 1931, 1930, 1929, 1928, 1927, 1926, 1925, 1924, 1923, 1921, 1920
734 79TH ST E	2014, 2010, 2006, 2004, 2003, 2001, 2000, 1999, 1996, 1995, 1992, 1991, 1990, 1986, 1985, 1981, 1980, 1976, 1975, 1972, 1971, 1970, 1969, 1967, 1966, 1965, 1964, 1963, 1962, 1961, 1960, 1958, 1957, 1956, 1955, 1954, 1952, 1950, 1949, 1948, 1947, 1946, 1945, 1944, 1942, 1940, 1939, 1938, 1937, 1936, 1935, 1934, 1933, 1932, 1931, 1930, 1929, 1928, 1927, 1926, 1925, 1924, 1923, 1921, 1920
734 E 77TH ST	2014, 2010, 2004, 2003, 2001, 2000, 1999, 1996, 1995, 1992, 1991, 1990, 1986, 1985, 1981, 1980, 1976, 1975, 1972, 1971, 1970, 1969, 1966, 1965, 1964, 1963, 1962, 1961, 1960, 1957, 1956, 1955, 1954, 1952, 1951, 1950, 1949, 1948, 1947, 1946, 1945, 1944, 1942, 1940, 1939, 1938, 1937, 1936, 1935, 1934, 1933, 1932, 1931, 1930, 1929, 1928, 1927, 1926, 1925, 1924, 1923, 1921, 1920

Address Researched	Address Not Identified in Research Source
734 E 78TH	2014, 2010, 2006, 2004, 2003, 2001, 2000, 1999, 1996, 1995, 1992, 1991, 1985, 1980, 1976, 1975, 1972, 1970, 1969, 1967, 1966, 1965, 1964, 1963, 1961, 1960, 1958, 1957, 1956, 1955, 1954, 1952, 1951, 1950, 1949, 1948, 1947, 1946, 1945, 1944, 1940, 1939, 1938, 1936, 1935, 1934, 1932, 1931, 1930, 1929, 1928, 1927, 1926, 1925, 1924, 1923, 1921, 1920
734 E 78TH ST	2014, 2010, 2004, 2003, 2001, 2000, 1999, 1996, 1992, 1991, 1990, 1986, 1985, 1981, 1980, 1976, 1975, 1972, 1971, 1970, 1969, 1966, 1965, 1964, 1963, 1962, 1961, 1960, 1957, 1956, 1955, 1954, 1952, 1951, 1950, 1949, 1948, 1947, 1946, 1945, 1944, 1942, 1940, 1939, 1938, 1937, 1936, 1935, 1934, 1933, 1932, 1931, 1930, 1929, 1928, 1927, 1926, 1925, 1924, 1923, 1921, 1920
734 E 79TH	2014, 2010, 2006, 2004, 2003, 2001, 2000, 1999, 1996, 1995, 1992, 1991, 1990, 1985, 1980, 1976, 1975, 1972, 1971, 1970, 1969, 1967, 1966, 1965, 1964, 1963, 1962, 1961, 1960, 1958, 1957, 1956, 1955, 1954, 1952, 1951, 1950, 1949, 1948, 1947, 1946, 1945, 1944, 1940, 1939, 1938, 1936, 1935, 1934, 1932, 1931, 1930, 1929, 1928, 1927, 1926, 1925, 1924, 1923, 1921, 1920
734 E 79TH ST	2014, 2010, 2004, 2003, 2001, 2000, 1999, 1996, 1995, 1992, 1991, 1990, 1986, 1985, 1981, 1980, 1976, 1975, 1972, 1971, 1970, 1969, 1967, 1966, 1965, 1964, 1963, 1962, 1961, 1960, 1958, 1957, 1956, 1955, 1954, 1952, 1951, 1950, 1949, 1948, 1947, 1946, 1945, 1944, 1942, 1940, 1939, 1938, 1937, 1936, 1935, 1934, 1933, 1932, 1931, 1930, 1929, 1928, 1927, 1926, 1925, 1924, 1923, 1921, 1920
735 78TH ST E	2014, 2010, 2006, 2004, 2003, 2001, 2000, 1999, 1996, 1995, 1992, 1991, 1990, 1986, 1985, 1981, 1980, 1976, 1975, 1972, 1971, 1970, 1969, 1967, 1966, 1965, 1964, 1963, 1962, 1961, 1960, 1958, 1957, 1956, 1955, 1954, 1952, 1950, 1949, 1948, 1947, 1946, 1945, 1944, 1942, 1940, 1939, 1938, 1937, 1936, 1935, 1934, 1933, 1932, 1931, 1930, 1929, 1928, 1927, 1926, 1925, 1924, 1923, 1921, 1920
735 79TH ST E	2014, 2010, 2006, 2004, 2003, 2001, 2000, 1999, 1996, 1995, 1992, 1991, 1990, 1986, 1985, 1981, 1980, 1976, 1975, 1972, 1971, 1970, 1969, 1967, 1966, 1965, 1964, 1963, 1962, 1961, 1960, 1958, 1957, 1956, 1955, 1954, 1952, 1950, 1949, 1948, 1947, 1946, 1945, 1944, 1942, 1940, 1939, 1938, 1937, 1936, 1935, 1934, 1933, 1932, 1931, 1930, 1929, 1928, 1927, 1926, 1925, 1924, 1923, 1921, 1920
735 E 78TH	2014, 2010, 2006, 2004, 2003, 2001, 2000, 1999, 1996, 1995, 1992, 1991, 1985, 1980, 1976, 1975, 1972, 1970, 1969, 1967, 1966, 1965, 1964, 1963, 1961, 1960, 1958, 1957, 1956, 1955, 1954, 1952, 1951, 1950, 1949, 1948, 1947, 1946, 1945, 1944, 1940, 1939, 1938, 1936, 1935, 1934, 1932, 1931, 1930, 1928, 1927, 1926, 1925, 1924, 1923, 1921, 1920
735 E 78TH ST	2014, 2010, 2004, 2003, 2001, 2000, 1999, 1996, 1995, 1992, 1991, 1990, 1986, 1985, 1981, 1980, 1976, 1975, 1972, 1971, 1970, 1969, 1966, 1965, 1964, 1963, 1962, 1961, 1960, 1957, 1956, 1955, 1954, 1952, 1951, 1950, 1949, 1948, 1947, 1946, 1945, 1944, 1942, 1940, 1939, 1938, 1937, 1936, 1935, 1934, 1933, 1932, 1931, 1930, 1929, 1928, 1927, 1926, 1925, 1924, 1923, 1921, 1920
735 E 79TH	2014, 2010, 2006, 2004, 2003, 2001, 2000, 1999, 1996, 1995, 1992, 1991, 1990, 1985, 1980, 1976, 1975, 1972, 1971, 1970, 1969, 1967, 1966, 1965, 1964, 1963, 1962, 1961, 1960, 1958, 1957, 1956, 1955, 1954, 1952, 1951, 1950, 1949, 1948, 1947, 1946, 1945, 1944, 1940, 1939, 1938, 1936, 1935, 1934, 1932, 1931, 1930, 1928, 1927, 1926, 1925, 1924, 1923, 1921, 1920
735 E 79th St	2006, 2004, 2003, 2001, 2000, 1999, 1996, 1995, 1992, 1991, 1990, 1986, 1985, 1981, 1980, 1976, 1975, 1972, 1971, 1970, 1969, 1967, 1966, 1965, 1964, 1963, 1962, 1961, 1960, 1958, 1957, 1956, 1955, 1954, 1952, 1951, 1950, 1949, 1948, 1947, 1946, 1945, 1944, 1942, 1940, 1939, 1938, 1937, 1936, 1935, 1934, 1933, 1932, 1931, 1930, 1929, 1928, 1927, 1926, 1925, 1924, 1923, 1921, 1920
737 77TH ST E	2014, 2010, 2006, 2004, 2003, 2001, 2000, 1999, 1996, 1995, 1992, 1991, 1990, 1986, 1985, 1981, 1980, 1976, 1975, 1972, 1971, 1970, 1969, 1967, 1966, 1965, 1964, 1963, 1962, 1961, 1960, 1958, 1957, 1956, 1955, 1954, 1952, 1950, 1949, 1948, 1947, 1946, 1945, 1944, 1942, 1940, 1939, 1938, 1937, 1936, 1935, 1934, 1933, 1932, 1931, 1930, 1929, 1928, 1927, 1926, 1925, 1924, 1923, 1921, 1920

Address Researched	Address Not Identified in Research Source
737 E 77TH ST	2014, 2010, 2004, 2003, 2001, 2000, 1999, 1996, 1995, 1992, 1991, 1990, 1986, 1985, 1981, 1980, 1976, 1975, 1972, 1971, 1970, 1969, 1967, 1966, 1965, 1964, 1963, 1962, 1961, 1960, 1957, 1956, 1955, 1954, 1952, 1951, 1950, 1949, 1948, 1947, 1946, 1945, 1944, 1942, 1940, 1939, 1938, 1937, 1936, 1935, 1934, 1933, 1932, 1931, 1930, 1929, 1928, 1927, 1926, 1925, 1924, 1923, 1921, 1920
738 77TH ST E	2014, 2010, 2006, 2004, 2003, 2001, 2000, 1999, 1996, 1995, 1992, 1991, 1990, 1986, 1985, 1981, 1980, 1976, 1975, 1972, 1971, 1970, 1969, 1967, 1966, 1965, 1964, 1963, 1962, 1961, 1960, 1958, 1957, 1956, 1955, 1954, 1952, 1950, 1949, 1948, 1947, 1946, 1945, 1944, 1942, 1940, 1939, 1938, 1937, 1936, 1935, 1934, 1933, 1932, 1931, 1930, 1929, 1928, 1927, 1926, 1925, 1924, 1923, 1921, 1920
738 78TH ST E	2014, 2010, 2006, 2004, 2003, 2001, 2000, 1999, 1996, 1995, 1992, 1991, 1990, 1986, 1985, 1981, 1980, 1976, 1975, 1972, 1971, 1970, 1969, 1967, 1966, 1965, 1964, 1963, 1962, 1961, 1960, 1958, 1957, 1956, 1955, 1954, 1952, 1950, 1949, 1948, 1947, 1946, 1945, 1944, 1942, 1940, 1939, 1938, 1937, 1936, 1935, 1934, 1933, 1932, 1931, 1930, 1929, 1928, 1927, 1926, 1925, 1924, 1923, 1921, 1920
738 79TH ST E	2014, 2010, 2006, 2004, 2003, 2001, 2000, 1999, 1996, 1995, 1992, 1991, 1990, 1986, 1985, 1981, 1980, 1976, 1975, 1972, 1971, 1970, 1969, 1967, 1966, 1965, 1964, 1963, 1962, 1961, 1960, 1958, 1957, 1956, 1955, 1954, 1952, 1950, 1949, 1948, 1947, 1946, 1945, 1944, 1942, 1940, 1939, 1938, 1937, 1936, 1935, 1934, 1933, 1932, 1931, 1930, 1929, 1928, 1927, 1926, 1925, 1924, 1923, 1921, 1920
738 E 77TH	2014, 2010, 2006, 2004, 2003, 2001, 2000, 1999, 1996, 1995, 1992, 1991, 1985, 1980, 1976, 1975, 1972, 1970, 1969, 1967, 1966, 1965, 1964, 1963, 1961, 1960, 1958, 1957, 1956, 1955, 1954, 1952, 1951, 1950, 1949, 1948, 1947, 1946, 1945, 1944, 1942, 1940, 1939, 1938, 1936, 1935, 1934, 1933, 1932, 1931, 1930, 1929, 1928, 1927, 1926, 1925, 1924, 1923, 1921, 1920
738 E 77TH ST	2014, 2010, 2004, 2003, 2001, 2000, 1999, 1996, 1995, 1992, 1991, 1990, 1986, 1985, 1981, 1980, 1976, 1975, 1972, 1971, 1970, 1969, 1966, 1965, 1964, 1963, 1962, 1961, 1960, 1957, 1956, 1955, 1954, 1952, 1951, 1950, 1949, 1948, 1947, 1946, 1945, 1944, 1942, 1940, 1939, 1938, 1937, 1936, 1935, 1934, 1933, 1932, 1931, 1930, 1929, 1928, 1927, 1926, 1925, 1924, 1923, 1921, 1920
738 E 78TH	2014, 2010, 2006, 2004, 2003, 2001, 2000, 1999, 1996, 1995, 1992, 1991, 1985, 1981, 1980, 1976, 1975, 1972, 1970, 1969, 1967, 1966, 1965, 1964, 1963, 1961, 1960, 1958, 1957, 1956, 1955, 1954, 1952, 1951, 1950, 1949, 1948, 1947, 1946, 1945, 1944, 1940, 1939, 1938, 1936, 1935, 1934, 1932, 1931, 1930, 1928, 1927, 1926, 1925, 1924, 1923, 1921, 1920
738 E 78TH ST	2014, 2010, 2004, 2003, 2001, 2000, 1999, 1996, 1995, 1992, 1991, 1990, 1986, 1985, 1981, 1980, 1976, 1975, 1972, 1971, 1970, 1969, 1966, 1965, 1964, 1963, 1962, 1961, 1960, 1957, 1956, 1955, 1954, 1952, 1951, 1950, 1949, 1948, 1947, 1946, 1945, 1944, 1942, 1940, 1939, 1938, 1937, 1936, 1935, 1934, 1933, 1932, 1931, 1930, 1929, 1928, 1927, 1926, 1925, 1924, 1923, 1921, 1920
738 E 79TH ST	2014, 2010, 2004, 2003, 2001, 2000, 1999, 1996, 1995, 1992, 1991, 1990, 1986, 1985, 1981, 1980, 1976, 1975, 1972, 1971, 1970, 1969, 1966, 1965, 1964, 1963, 1962, 1961, 1960, 1957, 1956, 1955, 1954, 1952, 1951, 1950, 1949, 1948, 1947, 1946, 1945, 1944, 1942, 1940, 1939, 1938, 1937, 1936, 1935, 1934, 1933, 1932, 1931, 1930, 1929, 1928, 1927, 1926, 1925, 1924, 1923, 1921, 1920
739 78TH ST E	2014, 2010, 2006, 2004, 2003, 2001, 2000, 1999, 1996, 1995, 1992, 1991, 1990, 1986, 1985, 1981, 1980, 1976, 1975, 1972, 1971, 1970, 1969, 1967, 1966, 1965, 1964, 1963, 1962, 1961, 1960, 1958, 1957, 1956, 1955, 1954, 1952, 1950, 1949, 1948, 1947, 1946, 1945, 1944, 1942, 1940, 1939, 1938, 1937, 1936, 1935, 1934, 1933, 1932, 1931, 1930, 1929, 1928, 1927, 1926, 1925, 1924, 1923, 1921, 1920
739 79TH ST E	2014, 2010, 2006, 2004, 2003, 2001, 2000, 1999, 1996, 1995, 1992, 1991, 1990, 1986, 1985, 1981, 1980, 1976, 1975, 1972, 1971, 1970, 1969, 1967, 1966, 1965, 1964, 1963, 1962, 1961, 1960, 1958, 1957, 1956, 1955, 1954, 1952, 1950, 1949, 1948, 1947, 1946, 1945, 1944, 1942, 1940, 1939, 1938, 1937, 1936, 1935, 1934, 1933, 1932, 1931, 1930, 1929, 1928, 1927, 1926, 1925, 1924, 1923, 1921, 1920

Address Researched	Address Not Identified in Research Source
739 E 78TH ST	2014, 2010, 2004, 2003, 2001, 2000, 1999, 1996, 1995, 1992, 1991, 1990, 1986, 1985, 1981, 1980, 1976, 1975, 1972, 1971, 1970, 1969, 1967, 1966, 1965, 1964, 1963, 1962, 1961, 1960, 1957, 1956, 1955, 1954, 1952, 1951, 1950, 1949, 1948, 1947, 1946, 1945, 1944, 1942, 1940, 1939, 1938, 1937, 1936, 1935, 1934, 1933, 1932, 1931, 1930, 1929, 1928, 1927, 1926, 1925, 1924, 1923, 1921, 1920
739 E 79TH ST	2014, 2010, 2004, 2003, 2001, 2000, 1999, 1996, 1995, 1992, 1991, 1990, 1986, 1985, 1981, 1980, 1976, 1975, 1972, 1971, 1970, 1969, 1966, 1965, 1964, 1963, 1962, 1961, 1960, 1957, 1956, 1955, 1954, 1952, 1951, 1950, 1949, 1948, 1947, 1946, 1945, 1944, 1942, 1940, 1939, 1938, 1937, 1936, 1935, 1934, 1933, 1932, 1931, 1930, 1929, 1928, 1927, 1926, 1925, 1924, 1923, 1921, 1920
740 1/2 E 79TH	2014, 2010, 2006, 2004, 2003, 2001, 2000, 1999, 1996, 1995, 1992, 1991, 1986, 1985, 1981, 1980, 1976, 1975, 1972, 1971, 1970, 1969, 1967, 1966, 1965, 1964, 1963, 1962, 1961, 1960, 1958, 1957, 1956, 1955, 1954, 1952, 1951, 1950, 1949, 1948, 1947, 1946, 1945, 1944, 1942, 1940, 1939, 1938, 1937, 1936, 1935, 1934, 1933, 1932, 1931, 1930, 1929, 1928, 1927, 1926, 1925, 1924, 1923, 1921, 1920
740 1/4 E 79TH	2014, 2010, 2006, 2004, 2003, 2001, 2000, 1999, 1996, 1995, 1992, 1991, 1990, 1985, 1981, 1980, 1976, 1975, 1972, 1971, 1970, 1969, 1967, 1966, 1965, 1964, 1963, 1962, 1961, 1960, 1958, 1957, 1956, 1955, 1954, 1952, 1951, 1950, 1949, 1948, 1947, 1946, 1945, 1944, 1942, 1940, 1939, 1938, 1937, 1936, 1935, 1934, 1933, 1932, 1931, 1930, 1929, 1928, 1927, 1926, 1925, 1924, 1923, 1921, 1920
740 79TH ST E	2014, 2010, 2006, 2004, 2003, 2001, 2000, 1999, 1996, 1995, 1992, 1991, 1990, 1986, 1985, 1981, 1980, 1976, 1975, 1972, 1971, 1970, 1969, 1967, 1966, 1965, 1964, 1963, 1962, 1961, 1960, 1958, 1957, 1956, 1955, 1954, 1952, 1950, 1949, 1948, 1947, 1946, 1945, 1944, 1942, 1940, 1939, 1938, 1937, 1936, 1935, 1934, 1933, 1932, 1931, 1930, 1929, 1928, 1927, 1926, 1925, 1924, 1923, 1921, 1920
740 E 77TH ST	2014, 2010, 2004, 2003, 2001, 2000, 1999, 1996, 1995, 1992, 1991, 1990, 1986, 1985, 1981, 1980, 1976, 1975, 1972, 1971, 1970, 1969, 1967, 1966, 1965, 1964, 1963, 1962, 1961, 1960, 1957, 1956, 1955, 1954, 1952, 1951, 1950, 1949, 1948, 1947, 1946, 1945, 1944, 1942, 1940, 1939, 1938, 1937, 1936, 1935, 1934, 1933, 1932, 1931, 1930, 1929, 1928, 1927, 1926, 1925, 1924, 1923, 1921, 1920
740 E 79TH	2014, 2010, 2006, 2004, 2003, 2001, 2000, 1999, 1996, 1995, 1992, 1991, 1986, 1985, 1981, 1980, 1976, 1975, 1972, 1970, 1969, 1967, 1966, 1965, 1964, 1963, 1961, 1960, 1958, 1957, 1956, 1955, 1954, 1952, 1951, 1950, 1949, 1948, 1947, 1946, 1945, 1944, 1940, 1939, 1938, 1936, 1935, 1934, 1932, 1931, 1930, 1928, 1927, 1926, 1925, 1924, 1923, 1921, 1920
740 E 79TH ST	2014, 2010, 2004, 2003, 2001, 2000, 1999, 1996, 1995, 1992, 1991, 1990, 1986, 1985, 1981, 1980, 1976, 1975, 1972, 1971, 1970, 1969, 1966, 1965, 1964, 1963, 1962, 1961, 1960, 1957, 1956, 1955, 1954, 1952, 1951, 1950, 1949, 1948, 1947, 1946, 1945, 1944, 1942, 1940, 1939, 1938, 1937, 1936, 1935, 1934, 1933, 1932, 1931, 1930, 1929, 1928, 1927, 1926, 1925, 1924, 1923, 1921, 1920
742 1/2 E 78TH	2014, 2010, 2006, 2004, 2003, 2001, 2000, 1999, 1996, 1995, 1992, 1991, 1990, 1986, 1985, 1980, 1976, 1975, 1972, 1971, 1970, 1969, 1967, 1966, 1965, 1964, 1963, 1962, 1961, 1960, 1958, 1957, 1956, 1955, 1954, 1952, 1951, 1950, 1949, 1948, 1947, 1946, 1945, 1944, 1942, 1940, 1939, 1938, 1937, 1936, 1935, 1934, 1933, 1932, 1931, 1930, 1929, 1928, 1927, 1926, 1925, 1924, 1923, 1921, 1920
742 78TH ST E	2014, 2010, 2006, 2004, 2003, 2001, 2000, 1999, 1996, 1995, 1992, 1991, 1990, 1986, 1985, 1981, 1980, 1976, 1975, 1972, 1971, 1970, 1969, 1967, 1966, 1965, 1964, 1963, 1962, 1961, 1960, 1958, 1957, 1956, 1955, 1954, 1952, 1950, 1949, 1948, 1947, 1946, 1945, 1944, 1942, 1940, 1939, 1938, 1937, 1936, 1935, 1934, 1933, 1932, 1931, 1930, 1929, 1928, 1927, 1926, 1925, 1924, 1923, 1921, 1920
742 E 77TH ST	2014, 2010, 2004, 2003, 2001, 2000, 1999, 1996, 1995, 1992, 1991, 1990, 1986, 1985, 1981, 1980, 1976, 1975, 1972, 1971, 1970, 1969, 1967, 1966, 1965, 1964, 1963, 1962, 1961, 1960, 1958, 1957, 1956, 1955, 1954, 1952, 1951, 1950, 1949, 1948, 1947, 1946, 1945, 1944, 1942, 1940, 1939, 1938, 1937, 1936, 1935, 1934, 1933, 1932, 1931, 1930, 1929, 1928, 1927, 1926, 1925, 1924, 1923, 1921, 1920

Address Researched	Address Not Identified in Research Source
742 E 78TH	2014, 2010, 2006, 2004, 2003, 2001, 2000, 1999, 1996, 1995, 1992, 1991, 1990, 1986, 1985, 1980, 1976, 1975, 1972, 1970, 1969, 1967, 1966, 1965, 1964, 1963, 1961, 1960, 1958, 1957, 1956, 1955, 1954, 1952, 1951, 1950, 1949, 1948, 1947, 1946, 1945, 1944, 1940, 1939, 1938, 1936, 1935, 1934, 1932, 1931, 1930, 1928, 1927, 1926, 1925, 1924, 1923, 1921, 1920
742 E 78TH ST	2014, 2010, 2004, 2003, 2001, 2000, 1999, 1996, 1995, 1992, 1991, 1990, 1986, 1985, 1981, 1980, 1976, 1975, 1972, 1971, 1970, 1969, 1966, 1965, 1964, 1963, 1962, 1961, 1960, 1957, 1956, 1955, 1954, 1952, 1951, 1950, 1949, 1948, 1947, 1946, 1945, 1944, 1942, 1940, 1939, 1938, 1937, 1936, 1935, 1934, 1933, 1932, 1931, 1930, 1929, 1928, 1927, 1926, 1925, 1924, 1923, 1921, 1920
742 E 79TH	2014, 2010, 2006, 2004, 2003, 2001, 2000, 1999, 1996, 1995, 1992, 1991, 1985, 1980, 1976, 1975, 1972, 1970, 1969, 1967, 1966, 1965, 1964, 1963, 1961, 1960, 1958, 1957, 1956, 1955, 1954, 1952, 1951, 1950, 1949, 1948, 1947, 1946, 1945, 1944, 1940, 1939, 1938, 1936, 1935, 1934, 1932, 1931, 1930, 1928, 1927, 1926, 1925, 1924, 1923, 1921, 1920
742 E 79TH ST	2014, 2010, 2006, 2004, 2003, 2001, 2000, 1999, 1996, 1995, 1992, 1991, 1990, 1986, 1985, 1981, 1980, 1976, 1975, 1972, 1971, 1970, 1969, 1966, 1965, 1964, 1963, 1962, 1961, 1960, 1958, 1957, 1956, 1955, 1954, 1952, 1951, 1950, 1949, 1948, 1947, 1946, 1945, 1944, 1942, 1940, 1939, 1938, 1937, 1936, 1935, 1934, 1933, 1932, 1931, 1930, 1929, 1928, 1927, 1926, 1925, 1924, 1923, 1921, 1920
743 77TH ST E	2014, 2010, 2006, 2004, 2003, 2001, 2000, 1999, 1996, 1995, 1992, 1991, 1990, 1986, 1985, 1981, 1980, 1976, 1975, 1972, 1971, 1970, 1969, 1967, 1966, 1965, 1964, 1963, 1962, 1961, 1960, 1958, 1957, 1956, 1955, 1954, 1952, 1950, 1949, 1948, 1947, 1946, 1945, 1944, 1942, 1940, 1939, 1938, 1937, 1936, 1935, 1934, 1933, 1932, 1931, 1930, 1929, 1928, 1927, 1926, 1925, 1924, 1923, 1921, 1920
743 78TH ST E	2014, 2010, 2006, 2004, 2003, 2001, 2000, 1999, 1996, 1995, 1992, 1991, 1990, 1986, 1985, 1981, 1980, 1976, 1975, 1972, 1971, 1970, 1969, 1967, 1966, 1965, 1964, 1963, 1962, 1961, 1960, 1958, 1957, 1956, 1955, 1954, 1952, 1950, 1949, 1948, 1947, 1946, 1945, 1944, 1942, 1940, 1939, 1938, 1937, 1936, 1935, 1934, 1933, 1932, 1931, 1930, 1929, 1928, 1927, 1926, 1925, 1924, 1923, 1921, 1920
743 79TH ST E	2014, 2010, 2006, 2004, 2003, 2001, 2000, 1999, 1996, 1995, 1992, 1991, 1990, 1986, 1985, 1981, 1980, 1976, 1975, 1972, 1971, 1970, 1969, 1967, 1966, 1965, 1964, 1963, 1962, 1961, 1960, 1958, 1957, 1956, 1955, 1954, 1952, 1950, 1949, 1948, 1947, 1946, 1945, 1944, 1942, 1940, 1939, 1938, 1937, 1936, 1935, 1934, 1933, 1932, 1931, 1930, 1929, 1928, 1927, 1926, 1925, 1924, 1923, 1921, 1920
743 E 77TH ST	2014, 2010, 2004, 2003, 2001, 2000, 1999, 1996, 1995, 1992, 1991, 1990, 1986, 1985, 1981, 1980, 1976, 1975, 1972, 1971, 1970, 1969, 1966, 1965, 1964, 1963, 1962, 1961, 1960, 1957, 1956, 1955, 1954, 1952, 1951, 1950, 1949, 1948, 1947, 1946, 1945, 1944, 1942, 1940, 1939, 1938, 1937, 1936, 1935, 1934, 1933, 1932, 1931, 1930, 1929, 1928, 1927, 1926, 1925, 1924, 1923, 1921, 1920
743 E 78TH	2014, 2010, 2006, 2004, 2003, 2001, 2000, 1999, 1996, 1995, 1992, 1991, 1985, 1980, 1976, 1975, 1972, 1970, 1969, 1967, 1966, 1965, 1964, 1963, 1962, 1961, 1960, 1958, 1957, 1956, 1955, 1954, 1952, 1951, 1950, 1949, 1948, 1947, 1946, 1945, 1944, 1940, 1939, 1938, 1936, 1935, 1934, 1932, 1931, 1930, 1928, 1927, 1926, 1925, 1924, 1923, 1921, 1920
743 E 78TH ST	2014, 2010, 2004, 2003, 2001, 2000, 1999, 1996, 1995, 1992, 1991, 1990, 1986, 1985, 1981, 1980, 1976, 1975, 1972, 1971, 1970, 1969, 1966, 1965, 1964, 1963, 1962, 1961, 1960, 1957, 1956, 1955, 1954, 1952, 1951, 1950, 1949, 1948, 1947, 1946, 1945, 1944, 1942, 1940, 1939, 1938, 1937, 1936, 1935, 1934, 1933, 1932, 1931, 1930, 1929, 1928, 1927, 1926, 1925, 1924, 1923, 1921, 1920
743 E 79TH	2014, 2010, 2006, 2004, 2003, 2001, 2000, 1999, 1996, 1995, 1992, 1991, 1990, 1986, 1985, 1981, 1980, 1976, 1975, 1972, 1971, 1970, 1969, 1967, 1966, 1965, 1964, 1963, 1961, 1960, 1958, 1957, 1956, 1955, 1954, 1952, 1951, 1950, 1949, 1948, 1947, 1946, 1945, 1944, 1940, 1939, 1938, 1937, 1936, 1935, 1934, 1933, 1932, 1931, 1930, 1929, 1928, 1927, 1926, 1925, 1924, 1923, 1921, 1920

Address Researched	Address Not Identified in Research Source
743 E 79TH ST	2014, 2010, 2004, 2003, 2001, 2000, 1999, 1996, 1995, 1992, 1991, 1990, 1986, 1985, 1981, 1980, 1976, 1975, 1972, 1971, 1970, 1969, 1966, 1965, 1964, 1963, 1962, 1961, 1960, 1957, 1956, 1955, 1954, 1952, 1951, 1950, 1949, 1948, 1947, 1946, 1945, 1944, 1942, 1940, 1939, 1938, 1937, 1936, 1935, 1934, 1933, 1932, 1931, 1930, 1929, 1928, 1927, 1926, 1925, 1924, 1923, 1921, 1920
745 1/2 E 78TH	2014, 2010, 2006, 2004, 2003, 2001, 2000, 1999, 1996, 1995, 1992, 1991, 1990, 1986, 1985, 1980, 1976, 1975, 1972, 1971, 1970, 1969, 1967, 1966, 1965, 1964, 1963, 1962, 1961, 1960, 1958, 1957, 1956, 1955, 1954, 1952, 1951, 1950, 1949, 1948, 1947, 1946, 1945, 1944, 1942, 1940, 1939, 1938, 1937, 1936, 1935, 1934, 1933, 1932, 1931, 1930, 1929, 1928, 1927, 1926, 1925, 1924, 1923, 1921, 1920
745 E 78TH	2014, 2010, 2006, 2004, 2003, 2001, 2000, 1999, 1996, 1995, 1992, 1991, 1990, 1986, 1985, 1980, 1976, 1975, 1972, 1970, 1969, 1967, 1966, 1965, 1964, 1963, 1962, 1961, 1960, 1958, 1957, 1956, 1955, 1954, 1952, 1951, 1950, 1949, 1948, 1947, 1946, 1945, 1944, 1940, 1939, 1938, 1937, 1936, 1935, 1934, 1933, 1932, 1931, 1930, 1928, 1927, 1926, 1925, 1924, 1923, 1921, 1920
745 E 78TH ST	2014, 2010, 2004, 2003, 2001, 2000, 1999, 1996, 1995, 1992, 1991, 1990, 1986, 1985, 1981, 1980, 1976, 1975, 1972, 1971, 1970, 1969, 1966, 1965, 1964, 1963, 1962, 1961, 1960, 1958, 1957, 1956, 1955, 1954, 1952, 1951, 1950, 1949, 1948, 1947, 1946, 1945, 1944, 1942, 1940, 1939, 1938, 1937, 1936, 1935, 1934, 1933, 1932, 1931, 1930, 1929, 1928, 1927, 1926, 1925, 1924, 1923, 1921, 1920
746 77TH ST E	2014, 2010, 2006, 2004, 2003, 2001, 2000, 1999, 1996, 1995, 1992, 1991, 1990, 1986, 1985, 1981, 1980, 1976, 1975, 1972, 1971, 1970, 1969, 1967, 1966, 1965, 1964, 1963, 1962, 1961, 1960, 1958, 1957, 1956, 1955, 1954, 1952, 1950, 1949, 1948, 1947, 1946, 1945, 1944, 1942, 1940, 1939, 1938, 1937, 1936, 1935, 1934, 1933, 1932, 1931, 1930, 1929, 1928, 1927, 1926, 1925, 1924, 1923, 1921, 1920
746 78TH ST E	2014, 2010, 2006, 2004, 2003, 2001, 2000, 1999, 1996, 1995, 1992, 1991, 1990, 1986, 1985, 1981, 1980, 1976, 1975, 1972, 1971, 1970, 1969, 1967, 1966, 1965, 1964, 1963, 1962, 1961, 1960, 1958, 1957, 1956, 1955, 1954, 1952, 1950, 1949, 1948, 1947, 1946, 1945, 1944, 1942, 1940, 1939, 1938, 1937, 1936, 1935, 1934, 1933, 1932, 1931, 1930, 1929, 1928, 1927, 1926, 1925, 1924, 1923, 1921, 1920
746 79TH ST E	2014, 2010, 2006, 2004, 2003, 2001, 2000, 1999, 1996, 1995, 1992, 1991, 1990, 1986, 1985, 1981, 1980, 1976, 1975, 1972, 1971, 1970, 1969, 1967, 1966, 1965, 1964, 1963, 1962, 1961, 1960, 1958, 1957, 1956, 1955, 1954, 1952, 1950, 1949, 1948, 1947, 1946, 1945, 1944, 1942, 1940, 1939, 1938, 1937, 1936, 1935, 1934, 1933, 1932, 1931, 1930, 1929, 1928, 1927, 1926, 1925, 1924, 1923, 1921, 1920
746 80TH ST E	2014, 2010, 2006, 2004, 2003, 2001, 2000, 1999, 1996, 1995, 1992, 1991, 1990, 1986, 1985, 1981, 1980, 1976, 1975, 1972, 1971, 1970, 1969, 1967, 1966, 1965, 1964, 1963, 1962, 1961, 1960, 1958, 1957, 1956, 1955, 1954, 1952, 1950, 1949, 1948, 1947, 1946, 1945, 1944, 1942, 1940, 1939, 1938, 1937, 1936, 1935, 1934, 1933, 1932, 1931, 1930, 1929, 1928, 1927, 1926, 1925, 1924, 1923, 1921, 1920
746 E 77TH ST	2014, 2010, 2004, 2003, 2001, 2000, 1999, 1996, 1995, 1992, 1991, 1990, 1986, 1985, 1981, 1980, 1976, 1975, 1972, 1971, 1970, 1969, 1967, 1966, 1965, 1964, 1963, 1962, 1961, 1960, 1957, 1956, 1955, 1954, 1952, 1951, 1950, 1949, 1948, 1947, 1946, 1945, 1944, 1942, 1940, 1939, 1938, 1937, 1936, 1935, 1934, 1933, 1932, 1931, 1930, 1929, 1928, 1927, 1926, 1925, 1924, 1923, 1921, 1920
746 E 78TH ST	2014, 2010, 2004, 2003, 2001, 2000, 1999, 1996, 1995, 1992, 1991, 1990, 1986, 1985, 1981, 1980, 1976, 1975, 1972, 1971, 1970, 1969, 1967, 1966, 1965, 1964, 1963, 1962, 1961, 1960, 1957, 1956, 1955, 1954, 1952, 1951, 1950, 1949, 1948, 1947, 1946, 1945, 1944, 1942, 1940, 1939, 1938, 1937, 1936, 1935, 1934, 1933, 1932, 1931, 1930, 1929, 1928, 1927, 1926, 1925, 1924, 1923, 1921, 1920
746 E 79TH ST	2014, 2010, 2004, 2003, 2001, 2000, 1999, 1996, 1995, 1992, 1991, 1990, 1986, 1985, 1981, 1980, 1976, 1975, 1972, 1971, 1970, 1969, 1966, 1965, 1964, 1963, 1962, 1961, 1960, 1957, 1956, 1955, 1954, 1952, 1951, 1950, 1949, 1948, 1947, 1946, 1945, 1944, 1942, 1940, 1939, 1938, 1937, 1936, 1935, 1934, 1933, 1932, 1931, 1930, 1929, 1928, 1927, 1926, 1925, 1924, 1923, 1921, 1920

Address Researched	Address Not Identified in Research Source
747 79TH ST E	2014, 2010, 2006, 2004, 2003, 2001, 2000, 1999, 1996, 1995, 1992, 1991, 1990, 1986, 1985, 1981, 1980, 1976, 1975, 1972, 1971, 1970, 1969, 1967, 1966, 1965, 1964, 1963, 1962, 1961, 1960, 1958, 1957, 1956, 1955, 1954, 1952, 1950, 1949, 1948, 1947, 1946, 1945, 1944, 1942, 1940, 1939, 1938, 1937, 1936, 1935, 1934, 1933, 1932, 1931, 1930, 1929, 1928, 1927, 1926, 1925, 1924, 1923, 1921, 1920
747 E 77TH ST	2014, 2010, 2004, 2003, 2001, 2000, 1999, 1996, 1995, 1992, 1991, 1990, 1986, 1985, 1981, 1980, 1976, 1975, 1972, 1971, 1970, 1969, 1967, 1966, 1965, 1964, 1963, 1962, 1961, 1960, 1957, 1956, 1955, 1954, 1952, 1951, 1950, 1949, 1948, 1947, 1946, 1945, 1944, 1942, 1940, 1939, 1938, 1937, 1936, 1935, 1934, 1933, 1932, 1931, 1930, 1929, 1928, 1927, 1926, 1925, 1924, 1923, 1921, 1920
747 E 79TH	2014, 2010, 2006, 2004, 2003, 2001, 2000, 1999, 1996, 1995, 1992, 1991, 1985, 1980, 1976, 1975, 1972, 1970, 1969, 1967, 1966, 1965, 1964, 1963, 1961, 1960, 1958, 1957, 1956, 1955, 1954, 1952, 1951, 1950, 1949, 1948, 1947, 1946, 1945, 1944, 1940, 1939, 1938, 1936, 1935, 1934, 1932, 1931, 1930, 1928, 1927, 1926, 1925, 1924, 1923, 1921, 1920
747 E 79TH ST	2014, 2010, 2004, 2003, 2001, 2000, 1999, 1996, 1995, 1992, 1991, 1990, 1986, 1985, 1981, 1980, 1976, 1975, 1972, 1971, 1970, 1969, 1966, 1965, 1964, 1963, 1962, 1961, 1960, 1957, 1956, 1955, 1954, 1952, 1951, 1950, 1949, 1948, 1947, 1946, 1945, 1944, 1942, 1940, 1939, 1938, 1937, 1936, 1935, 1934, 1933, 1932, 1931, 1930, 1929, 1928, 1927, 1926, 1925, 1924, 1923, 1921, 1920
748 77TH ST E	2014, 2010, 2006, 2004, 2003, 2001, 2000, 1999, 1996, 1995, 1992, 1991, 1990, 1986, 1985, 1981, 1980, 1976, 1975, 1972, 1971, 1970, 1969, 1967, 1966, 1965, 1964, 1963, 1962, 1961, 1960, 1958, 1957, 1956, 1955, 1954, 1952, 1950, 1949, 1948, 1947, 1946, 1945, 1944, 1942, 1940, 1939, 1938, 1937, 1936, 1935, 1934, 1933, 1932, 1931, 1930, 1929, 1928, 1927, 1926, 1925, 1924, 1923, 1921, 1920
748 E 77TH	2014, 2010, 2006, 2004, 2003, 2001, 2000, 1999, 1996, 1995, 1992, 1991, 1990, 1986, 1985, 1980, 1976, 1975, 1972, 1970, 1969, 1967, 1966, 1965, 1964, 1963, 1961, 1960, 1958, 1957, 1956, 1955, 1954, 1952, 1951, 1950, 1949, 1948, 1947, 1946, 1945, 1944, 1942, 1940, 1939, 1938, 1936, 1935, 1934, 1932, 1931, 1930, 1928, 1927, 1926, 1925, 1923, 1921, 1920
748 E 77TH ST	2014, 2010, 2004, 2003, 2001, 2000, 1999, 1996, 1995, 1992, 1991, 1990, 1986, 1985, 1981, 1980, 1976, 1975, 1972, 1971, 1970, 1969, 1966, 1965, 1964, 1963, 1962, 1961, 1960, 1957, 1956, 1955, 1954, 1952, 1951, 1950, 1949, 1948, 1947, 1946, 1945, 1944, 1942, 1940, 1939, 1938, 1937, 1936, 1935, 1934, 1933, 1932, 1931, 1930, 1929, 1928, 1927, 1926, 1925, 1924, 1923, 1921, 1920
750 79TH ST E	2014, 2010, 2006, 2004, 2003, 2001, 2000, 1999, 1996, 1995, 1992, 1991, 1990, 1986, 1985, 1981, 1980, 1976, 1975, 1972, 1971, 1970, 1969, 1967, 1966, 1965, 1964, 1963, 1962, 1961, 1960, 1958, 1957, 1956, 1955, 1954, 1952, 1950, 1949, 1948, 1947, 1946, 1945, 1944, 1942, 1940, 1939, 1938, 1937, 1936, 1935, 1934, 1933, 1932, 1931, 1930, 1929, 1928, 1927, 1926, 1925, 1924, 1923, 1921, 1920
750 E 78TH	2014, 2010, 2006, 2004, 2003, 2001, 2000, 1999, 1996, 1995, 1992, 1991, 1986, 1985, 1981, 1980, 1976, 1975, 1972, 1971, 1970, 1969, 1967, 1966, 1965, 1964, 1963, 1961, 1960, 1958, 1957, 1956, 1955, 1954, 1952, 1951, 1950, 1949, 1948, 1947, 1946, 1945, 1944, 1942, 1940, 1939, 1938, 1936, 1935, 1934, 1932, 1931, 1930, 1928, 1927, 1926, 1925, 1924, 1923, 1921, 1920
750 E 78TH ST	2014, 2010, 2004, 2003, 2001, 2000, 1999, 1996, 1995, 1992, 1991, 1990, 1986, 1985, 1981, 1980, 1976, 1975, 1972, 1971, 1970, 1969, 1967, 1966, 1965, 1964, 1963, 1962, 1961, 1960, 1957, 1956, 1955, 1954, 1952, 1951, 1950, 1949, 1948, 1947, 1946, 1945, 1944, 1942, 1940, 1939, 1938, 1937, 1936, 1935, 1934, 1933, 1932, 1931, 1930, 1929, 1928, 1927, 1926, 1925, 1924, 1923, 1921, 1920
750 E 79TH	2014, 2010, 2006, 2004, 2003, 2001, 2000, 1999, 1996, 1995, 1992, 1991, 1990, 1986, 1985, 1981, 1980, 1976, 1975, 1972, 1971, 1970, 1969, 1967, 1966, 1965, 1964, 1963, 1961, 1960, 1958, 1957, 1956, 1955, 1954, 1952, 1951, 1950, 1949, 1948, 1947, 1946, 1945, 1944, 1942, 1940, 1939, 1938, 1937, 1936, 1935, 1934, 1933, 1932, 1931, 1930, 1929, 1928, 1927, 1926, 1925, 1924, 1923, 1921, 1920

Address Researched	Address Not Identified in Research Source
750 E 79TH ST	2014, 2010, 2006, 2004, 2003, 2001, 2000, 1999, 1996, 1995, 1992, 1991, 1990, 1986, 1985, 1981, 1980, 1976, 1975, 1972, 1971, 1970, 1969, 1967, 1966, 1965, 1964, 1963, 1962, 1961, 1960, 1957, 1956, 1955, 1954, 1952, 1951, 1950, 1949, 1948, 1947, 1946, 1945, 1944, 1942, 1940, 1939, 1938, 1937, 1936, 1935, 1934, 1933, 1932, 1931, 1930, 1929, 1928, 1927, 1926, 1925, 1924, 1923, 1921, 1920
750 E 80TH	2014, 2010, 2006, 2004, 2003, 2001, 2000, 1999, 1996, 1995, 1992, 1991, 1985, 1980, 1976, 1975, 1972, 1970, 1969, 1967, 1966, 1965, 1964, 1963, 1961, 1960, 1958, 1957, 1956, 1955, 1954, 1952, 1951, 1950, 1949, 1948, 1947, 1946, 1945, 1944, 1940, 1939, 1938, 1936, 1935, 1934, 1932, 1931, 1930, 1928, 1927, 1926, 1925, 1924, 1923, 1921, 1920
750 E 80TH ST	2014, 2010, 2004, 2003, 2001, 2000, 1999, 1996, 1995, 1992, 1991, 1990, 1986, 1985, 1981, 1980, 1976, 1975, 1972, 1971, 1970, 1969, 1966, 1965, 1964, 1963, 1962, 1961, 1960, 1957, 1956, 1955, 1954, 1952, 1951, 1950, 1949, 1948, 1947, 1946, 1945, 1944, 1942, 1940, 1939, 1938, 1937, 1936, 1935, 1934, 1933, 1932, 1931, 1930, 1929, 1928, 1927, 1926, 1925, 1924, 1923, 1921, 1920
751 1/2 E 80TH	2014, 2010, 2006, 2004, 2003, 2001, 2000, 1999, 1996, 1995, 1992, 1991, 1990, 1985, 1980, 1976, 1975, 1972, 1971, 1970, 1969, 1967, 1966, 1965, 1964, 1963, 1962, 1961, 1960, 1958, 1957, 1956, 1955, 1954, 1952, 1951, 1950, 1949, 1948, 1947, 1946, 1945, 1944, 1942, 1940, 1939, 1938, 1937, 1936, 1935, 1934, 1933, 1932, 1931, 1930, 1929, 1928, 1927, 1926, 1925, 1924, 1923, 1921, 1920
751 77TH ST E	2014, 2010, 2006, 2004, 2003, 2001, 2000, 1999, 1996, 1995, 1992, 1991, 1990, 1986, 1985, 1981, 1980, 1976, 1975, 1972, 1971, 1970, 1969, 1967, 1966, 1965, 1964, 1963, 1962, 1961, 1960, 1958, 1957, 1956, 1955, 1954, 1952, 1950, 1949, 1948, 1947, 1946, 1945, 1944, 1942, 1940, 1939, 1938, 1937, 1936, 1935, 1934, 1933, 1932, 1931, 1930, 1929, 1928, 1927, 1926, 1925, 1924, 1923, 1921, 1920
751 78TH ST E	2014, 2010, 2006, 2004, 2003, 2001, 2000, 1999, 1996, 1995, 1992, 1991, 1990, 1986, 1985, 1981, 1980, 1976, 1975, 1972, 1971, 1970, 1969, 1967, 1966, 1965, 1964, 1963, 1962, 1961, 1960, 1958, 1957, 1956, 1955, 1954, 1952, 1950, 1949, 1948, 1947, 1946, 1945, 1944, 1942, 1940, 1939, 1938, 1937, 1936, 1935, 1934, 1933, 1932, 1931, 1930, 1929, 1928, 1927, 1926, 1925, 1924, 1923, 1921, 1920
751 79TH ST E	2014, 2010, 2006, 2004, 2003, 2001, 2000, 1999, 1996, 1995, 1992, 1991, 1990, 1986, 1985, 1981, 1980, 1976, 1975, 1972, 1971, 1970, 1969, 1967, 1966, 1965, 1964, 1963, 1962, 1961, 1960, 1958, 1957, 1956, 1955, 1954, 1952, 1950, 1949, 1948, 1947, 1946, 1945, 1944, 1942, 1940, 1939, 1938, 1937, 1936, 1935, 1934, 1933, 1932, 1931, 1930, 1929, 1928, 1927, 1926, 1925, 1924, 1923, 1921, 1920
751 80TH	2014, 2010, 2006, 2004, 2003, 2001, 2000, 1999, 1996, 1995, 1992, 1991, 1990, 1986, 1985, 1980, 1976, 1975, 1972, 1971, 1970, 1969, 1967, 1966, 1965, 1964, 1963, 1962, 1961, 1960, 1958, 1957, 1956, 1955, 1954, 1952, 1951, 1950, 1949, 1948, 1947, 1946, 1945, 1944, 1942, 1940, 1939, 1938, 1937, 1936, 1935, 1934, 1933, 1932, 1931, 1930, 1929, 1928, 1927, 1926, 1925, 1924, 1923, 1921, 1920
751 80TH ST E	2014, 2010, 2006, 2004, 2003, 2001, 2000, 1999, 1996, 1995, 1992, 1991, 1990, 1986, 1985, 1981, 1980, 1976, 1975, 1972, 1971, 1970, 1969, 1967, 1966, 1965, 1964, 1963, 1962, 1961, 1960, 1958, 1957, 1956, 1955, 1954, 1952, 1950, 1949, 1948, 1947, 1946, 1945, 1944, 1942, 1940, 1939, 1938, 1937, 1936, 1935, 1934, 1933, 1932, 1931, 1930, 1929, 1928, 1927, 1926, 1925, 1924, 1923, 1921, 1920
751 E 77TH	2014, 2010, 2006, 2004, 2003, 2001, 2000, 1999, 1996, 1995, 1992, 1991, 1985, 1980, 1976, 1975, 1972, 1970, 1969, 1967, 1966, 1965, 1964, 1963, 1961, 1960, 1958, 1957, 1956, 1955, 1954, 1952, 1951, 1950, 1949, 1948, 1947, 1946, 1945, 1944, 1940, 1939, 1938, 1936, 1935, 1934, 1932, 1931, 1930, 1928, 1927, 1926, 1925, 1924, 1923, 1921, 1920
751 E 77TH ST	2014, 2010, 2004, 2003, 2001, 2000, 1999, 1996, 1995, 1992, 1991, 1990, 1986, 1985, 1981, 1980, 1976, 1975, 1972, 1971, 1970, 1969, 1966, 1965, 1964, 1963, 1962, 1961, 1960, 1957, 1956, 1955, 1954, 1952, 1951, 1950, 1949, 1948, 1947, 1946, 1945, 1944, 1942, 1940, 1939, 1938, 1937, 1936, 1935, 1934, 1933, 1932, 1931, 1930, 1929, 1928, 1927, 1926, 1925, 1924, 1923, 1921, 1920

Address Researched	Address Not Identified in Research Source
751 E 78TH ST	2014, 2010, 2006, 2004, 2003, 2001, 2000, 1999, 1996, 1995, 1992, 1991, 1990, 1986, 1985, 1981, 1980, 1976, 1975, 1972, 1971, 1970, 1969, 1966, 1965, 1964, 1963, 1962, 1961, 1960, 1958, 1957, 1956, 1955, 1954, 1952, 1951, 1950, 1949, 1948, 1947, 1946, 1945, 1944, 1942, 1940, 1939, 1938, 1937, 1936, 1935, 1934, 1933, 1932, 1931, 1930, 1929, 1928, 1927, 1926, 1925, 1924, 1923, 1921, 1920
751 E 79TH ST	2014, 2010, 2004, 2003, 2001, 2000, 1999, 1996, 1995, 1992, 1991, 1990, 1986, 1985, 1981, 1980, 1976, 1975, 1972, 1971, 1970, 1969, 1966, 1965, 1964, 1963, 1962, 1961, 1960, 1957, 1956, 1955, 1954, 1952, 1951, 1950, 1949, 1948, 1947, 1946, 1945, 1944, 1942, 1940, 1939, 1938, 1937, 1936, 1935, 1934, 1933, 1932, 1931, 1930, 1929, 1928, 1927, 1926, 1925, 1924, 1923, 1921, 1920
751 E 80TH	2014, 2010, 2006, 2004, 2003, 2001, 2000, 1999, 1996, 1995, 1992, 1991, 1990, 1985, 1980, 1976, 1975, 1972, 1970, 1969, 1967, 1966, 1965, 1964, 1963, 1961, 1960, 1958, 1957, 1956, 1955, 1954, 1952, 1951, 1950, 1949, 1948, 1947, 1946, 1945, 1944, 1940, 1939, 1938, 1937, 1936, 1935, 1934, 1932, 1931, 1930, 1928, 1927, 1926, 1925, 1924, 1923, 1921, 1920
751 E 80TH ST	2014, 2010, 2004, 2003, 2001, 2000, 1999, 1996, 1995, 1992, 1991, 1990, 1986, 1985, 1981, 1980, 1976, 1975, 1972, 1971, 1970, 1969, 1966, 1965, 1964, 1963, 1962, 1961, 1960, 1957, 1956, 1955, 1954, 1952, 1951, 1950, 1949, 1948, 1947, 1946, 1945, 1944, 1942, 1940, 1939, 1938, 1937, 1936, 1935, 1934, 1933, 1932, 1931, 1930, 1929, 1928, 1927, 1926, 1925, 1924, 1923, 1921, 1920
752 79TH ST E	2014, 2010, 2006, 2004, 2003, 2001, 2000, 1999, 1996, 1995, 1992, 1991, 1990, 1986, 1985, 1981, 1980, 1976, 1975, 1972, 1971, 1970, 1969, 1967, 1966, 1965, 1964, 1963, 1962, 1961, 1960, 1958, 1957, 1956, 1955, 1954, 1952, 1950, 1949, 1948, 1947, 1946, 1945, 1944, 1942, 1940, 1939, 1938, 1937, 1936, 1935, 1934, 1933, 1932, 1931, 1930, 1929, 1928, 1927, 1926, 1925, 1924, 1923, 1921, 1920
752 80TH ST E	2014, 2010, 2006, 2004, 2003, 2001, 2000, 1999, 1996, 1995, 1992, 1991, 1990, 1986, 1985, 1981, 1980, 1976, 1975, 1972, 1971, 1970, 1969, 1967, 1966, 1965, 1964, 1963, 1962, 1961, 1960, 1958, 1957, 1956, 1955, 1954, 1952, 1950, 1949, 1948, 1947, 1946, 1945, 1944, 1942, 1940, 1939, 1938, 1937, 1936, 1935, 1934, 1933, 1932, 1931, 1930, 1929, 1928, 1927, 1926, 1925, 1924, 1923, 1921, 1920
752 E 78TH	2014, 2010, 2006, 2004, 2003, 2001, 2000, 1999, 1996, 1995, 1992, 1991, 1990, 1986, 1985, 1980, 1976, 1975, 1972, 1971, 1970, 1969, 1967, 1966, 1965, 1964, 1963, 1962, 1961, 1960, 1958, 1957, 1956, 1955, 1954, 1952, 1951, 1950, 1949, 1948, 1947, 1946, 1945, 1944, 1942, 1940, 1939, 1938, 1937, 1936, 1935, 1934, 1933, 1932, 1931, 1930, 1929, 1928, 1927, 1926, 1925, 1924, 1923, 1921, 1920
752 E 79TH ST	2014, 2010, 2006, 2004, 2003, 2001, 2000, 1999, 1996, 1995, 1992, 1991, 1990, 1986, 1985, 1981, 1980, 1976, 1975, 1972, 1971, 1970, 1969, 1967, 1966, 1965, 1964, 1963, 1962, 1961, 1960, 1957, 1956, 1955, 1954, 1952, 1951, 1950, 1949, 1948, 1947, 1946, 1945, 1944, 1942, 1940, 1939, 1938, 1937, 1936, 1935, 1934, 1933, 1932, 1931, 1930, 1929, 1928, 1927, 1926, 1925, 1924, 1923, 1921, 1920
752 E 80TH	2014, 2010, 2006, 2004, 2003, 2001, 2000, 1999, 1996, 1995, 1992, 1991, 1990, 1985, 1981, 1980, 1976, 1975, 1972, 1970, 1969, 1967, 1966, 1965, 1964, 1963, 1962, 1961, 1960, 1958, 1957, 1956, 1955, 1954, 1952, 1951, 1950, 1949, 1948, 1947, 1946, 1945, 1944, 1940, 1939, 1938, 1937, 1936, 1935, 1934, 1933, 1932, 1931, 1930, 1928, 1927, 1926, 1925, 1924, 1923, 1921, 1920
752 E 80TH ST	2014, 2010, 2004, 2003, 2001, 2000, 1999, 1996, 1995, 1992, 1991, 1990, 1986, 1985, 1981, 1980, 1976, 1975, 1972, 1971, 1970, 1969, 1967, 1966, 1965, 1964, 1963, 1962, 1961, 1960, 1958, 1957, 1956, 1955, 1954, 1952, 1951, 1950, 1949, 1948, 1947, 1946, 1945, 1944, 1942, 1940, 1939, 1938, 1937, 1936, 1935, 1934, 1933, 1932, 1931, 1930, 1929, 1928, 1927, 1926, 1925, 1924, 1923, 1921, 1920
753 1/2 E 80TH	2014, 2010, 2006, 2004, 2003, 2001, 2000, 1999, 1996, 1995, 1992, 1991, 1990, 1986, 1985, 1980, 1976, 1975, 1972, 1971, 1970, 1969, 1967, 1966, 1965, 1964, 1963, 1962, 1961, 1960, 1958, 1957, 1956, 1955, 1954, 1952, 1951, 1950, 1949, 1948, 1947, 1946, 1945, 1944, 1942, 1940, 1939, 1938, 1937, 1936, 1935, 1934, 1933, 1932, 1931, 1930, 1929, 1928, 1927, 1926, 1925, 1924, 1923, 1921, 1920

Address Researched	Address Not Identified in Research Source
753 E 80TH ST	2014, 2010, 2004, 2003, 2001, 2000, 1999, 1996, 1995, 1992, 1991, 1990, 1986, 1985, 1981, 1980, 1976, 1975, 1972, 1971, 1970, 1969, 1966, 1965, 1964, 1963, 1962, 1961, 1960, 1958, 1957, 1956, 1955, 1954, 1952, 1951, 1950, 1949, 1948, 1947, 1946, 1945, 1944, 1942, 1940, 1939, 1938, 1937, 1936, 1935, 1934, 1933, 1932, 1931, 1930, 1929, 1928, 1927, 1926, 1925, 1924, 1923, 1921, 1920
754 77TH ST E	2014, 2010, 2006, 2004, 2003, 2001, 2000, 1999, 1996, 1995, 1992, 1991, 1990, 1986, 1985, 1981, 1980, 1976, 1975, 1972, 1971, 1970, 1969, 1967, 1966, 1965, 1964, 1963, 1962, 1961, 1960, 1958, 1957, 1956, 1955, 1954, 1952, 1950, 1949, 1948, 1947, 1946, 1945, 1944, 1942, 1940, 1939, 1938, 1937, 1936, 1935, 1934, 1933, 1932, 1931, 1930, 1929, 1928, 1927, 1926, 1925, 1924, 1923, 1921, 1920
754 78TH ST E	2014, 2010, 2006, 2004, 2003, 2001, 2000, 1999, 1996, 1995, 1992, 1991, 1990, 1986, 1985, 1981, 1980, 1976, 1975, 1972, 1971, 1970, 1969, 1967, 1966, 1965, 1964, 1963, 1962, 1961, 1960, 1958, 1957, 1956, 1955, 1954, 1952, 1950, 1949, 1948, 1947, 1946, 1945, 1944, 1942, 1940, 1939, 1938, 1937, 1936, 1935, 1934, 1933, 1932, 1931, 1930, 1929, 1928, 1927, 1926, 1925, 1924, 1923, 1921, 1920
754 79TH ST E	2014, 2010, 2006, 2004, 2003, 2001, 2000, 1999, 1996, 1995, 1992, 1991, 1990, 1986, 1985, 1981, 1980, 1976, 1975, 1972, 1971, 1970, 1969, 1967, 1966, 1965, 1964, 1963, 1962, 1961, 1960, 1958, 1957, 1956, 1955, 1954, 1952, 1950, 1949, 1948, 1947, 1946, 1945, 1944, 1942, 1940, 1939, 1938, 1937, 1936, 1935, 1934, 1933, 1932, 1931, 1930, 1929, 1928, 1927, 1926, 1925, 1924, 1923, 1921, 1920
754 80TH ST E	2014, 2010, 2006, 2004, 2003, 2001, 2000, 1999, 1996, 1995, 1992, 1991, 1990, 1986, 1985, 1981, 1980, 1976, 1975, 1972, 1971, 1970, 1969, 1967, 1966, 1965, 1964, 1963, 1962, 1961, 1960, 1958, 1957, 1956, 1955, 1954, 1952, 1950, 1949, 1948, 1947, 1946, 1945, 1944, 1942, 1940, 1939, 1938, 1937, 1936, 1935, 1934, 1933, 1932, 1931, 1930, 1929, 1928, 1927, 1926, 1925, 1924, 1923, 1921, 1920
754 E 77TH	2014, 2010, 2006, 2004, 2003, 2001, 2000, 1999, 1996, 1995, 1992, 1991, 1990, 1985, 1980, 1976, 1975, 1972, 1971, 1970, 1969, 1967, 1966, 1965, 1964, 1963, 1962, 1961, 1960, 1958, 1957, 1956, 1955, 1954, 1952, 1951, 1950, 1949, 1948, 1947, 1946, 1945, 1944, 1940, 1939, 1938, 1936, 1935, 1934, 1932, 1931, 1930, 1929, 1928, 1927, 1926, 1925, 1924, 1923, 1921, 1920
754 E 77TH ST	2014, 2010, 2004, 2003, 2001, 2000, 1999, 1996, 1995, 1992, 1991, 1990, 1986, 1985, 1981, 1980, 1976, 1975, 1972, 1971, 1970, 1969, 1967, 1966, 1965, 1964, 1963, 1962, 1961, 1960, 1957, 1956, 1955, 1954, 1952, 1951, 1950, 1949, 1948, 1947, 1946, 1945, 1944, 1942, 1940, 1939, 1938, 1937, 1936, 1935, 1934, 1933, 1932, 1931, 1930, 1929, 1928, 1927, 1926, 1925, 1924, 1923, 1921, 1920
754 E 78TH	2014, 2010, 2006, 2004, 2003, 2001, 2000, 1999, 1996, 1995, 1992, 1991, 1990, 1985, 1981, 1980, 1976, 1975, 1972, 1970, 1969, 1967, 1966, 1965, 1964, 1963, 1961, 1960, 1958, 1957, 1956, 1955, 1954, 1952, 1951, 1950, 1949, 1948, 1947, 1946, 1945, 1944, 1940, 1939, 1938, 1936, 1935, 1934, 1932, 1931, 1930, 1928, 1927, 1926, 1925, 1924, 1923, 1921, 1920
754 E 78TH ST	2014, 2010, 2004, 2003, 2001, 2000, 1999, 1996, 1995, 1992, 1991, 1990, 1986, 1985, 1981, 1980, 1976, 1975, 1972, 1971, 1970, 1969, 1966, 1965, 1964, 1963, 1962, 1961, 1960, 1957, 1956, 1955, 1954, 1952, 1951, 1950, 1949, 1948, 1947, 1946, 1945, 1944, 1942, 1940, 1939, 1938, 1937, 1936, 1935, 1934, 1933, 1932, 1931, 1930, 1929, 1928, 1927, 1926, 1925, 1924, 1923, 1921, 1920
754 E 79TH	2014, 2010, 2006, 2004, 2003, 2001, 2000, 1999, 1996, 1995, 1992, 1991, 1986, 1985, 1981, 1980, 1976, 1975, 1972, 1971, 1970, 1969, 1967, 1966, 1965, 1964, 1963, 1961, 1960, 1958, 1957, 1956, 1955, 1954, 1952, 1951, 1950, 1949, 1948, 1947, 1946, 1945, 1944, 1940, 1939, 1938, 1936, 1935, 1934, 1932, 1931, 1930, 1929, 1928, 1927, 1926, 1925, 1924, 1923, 1921, 1920
754 E 79TH ST	2014, 2010, 2006, 2004, 2003, 2001, 2000, 1999, 1996, 1995, 1992, 1991, 1990, 1986, 1985, 1981, 1980, 1976, 1975, 1972, 1971, 1970, 1969, 1966, 1965, 1964, 1963, 1962, 1961, 1960, 1958, 1957, 1956, 1955, 1954, 1952, 1951, 1950, 1949, 1948, 1947, 1946, 1945, 1944, 1942, 1940, 1939, 1938, 1937, 1936, 1935, 1934, 1933, 1932, 1931, 1930, 1929, 1928, 1927, 1926, 1925, 1924, 1923, 1921, 1920

Address Researched	Address Not Identified in Research Source
754 E 80TH	2014, 2010, 2006, 2004, 2003, 2001, 2000, 1999, 1996, 1995, 1992, 1991, 1985, 1980, 1976, 1975, 1972, 1970, 1969, 1967, 1966, 1965, 1964, 1963, 1961, 1960, 1958, 1957, 1956, 1955, 1954, 1952, 1951, 1950, 1949, 1948, 1947, 1946, 1945, 1944, 1940, 1939, 1938, 1937, 1936, 1935, 1934, 1933, 1932, 1931, 1930, 1929, 1928, 1927, 1926, 1925, 1924, 1923, 1921, 1920
754 E 80TH ST	2014, 2010, 2006, 2004, 2003, 2001, 2000, 1999, 1996, 1995, 1992, 1991, 1990, 1986, 1985, 1981, 1980, 1976, 1975, 1972, 1971, 1970, 1969, 1966, 1965, 1964, 1963, 1962, 1961, 1960, 1958, 1957, 1956, 1955, 1954, 1952, 1951, 1950, 1949, 1948, 1947, 1946, 1945, 1944, 1942, 1940, 1939, 1938, 1937, 1936, 1935, 1934, 1933, 1932, 1931, 1930, 1929, 1928, 1927, 1926, 1925, 1924, 1923, 1921, 1920
755 77TH ST E	2014, 2010, 2006, 2004, 2003, 2001, 2000, 1999, 1996, 1995, 1992, 1991, 1990, 1986, 1985, 1981, 1980, 1976, 1975, 1972, 1971, 1970, 1969, 1967, 1966, 1965, 1964, 1963, 1962, 1961, 1960, 1958, 1957, 1956, 1955, 1954, 1952, 1950, 1949, 1948, 1947, 1946, 1945, 1944, 1942, 1940, 1939, 1938, 1937, 1936, 1935, 1934, 1933, 1932, 1931, 1930, 1929, 1928, 1927, 1926, 1925, 1924, 1923, 1921, 1920
755 78TH ST E	2014, 2010, 2006, 2004, 2003, 2001, 2000, 1999, 1996, 1995, 1992, 1991, 1990, 1986, 1985, 1981, 1980, 1976, 1975, 1972, 1971, 1970, 1969, 1967, 1966, 1965, 1964, 1963, 1962, 1961, 1960, 1958, 1957, 1956, 1955, 1954, 1952, 1950, 1949, 1948, 1947, 1946, 1945, 1944, 1942, 1940, 1939, 1938, 1937, 1936, 1935, 1934, 1933, 1932, 1931, 1930, 1929, 1928, 1927, 1926, 1925, 1924, 1923, 1921, 1920
755 80TH ST E	2014, 2010, 2006, 2004, 2003, 2001, 2000, 1999, 1996, 1995, 1992, 1991, 1990, 1986, 1985, 1981, 1980, 1976, 1975, 1972, 1971, 1970, 1969, 1967, 1966, 1965, 1964, 1963, 1962, 1961, 1960, 1958, 1957, 1956, 1955, 1954, 1952, 1950, 1949, 1948, 1947, 1946, 1945, 1944, 1942, 1940, 1939, 1938, 1937, 1936, 1935, 1934, 1933, 1932, 1931, 1930, 1929, 1928, 1927, 1926, 1925, 1924, 1923, 1921, 1920
755 E 77TH ST	2014, 2010, 2004, 2003, 2001, 2000, 1999, 1996, 1995, 1992, 1991, 1990, 1986, 1985, 1981, 1980, 1976, 1975, 1972, 1971, 1970, 1969, 1967, 1966, 1965, 1964, 1963, 1962, 1961, 1960, 1957, 1956, 1955, 1954, 1952, 1951, 1950, 1949, 1948, 1947, 1946, 1945, 1944, 1942, 1940, 1939, 1938, 1937, 1936, 1935, 1934, 1933, 1932, 1931, 1930, 1929, 1928, 1927, 1926, 1925, 1924, 1923, 1921, 1920
755 E 78TH ST	2014, 2010, 2004, 2003, 2001, 2000, 1999, 1996, 1995, 1992, 1991, 1990, 1986, 1985, 1981, 1980, 1976, 1975, 1972, 1971, 1970, 1969, 1967, 1966, 1965, 1964, 1963, 1962, 1961, 1960, 1958, 1957, 1956, 1955, 1954, 1952, 1951, 1950, 1949, 1948, 1947, 1946, 1945, 1944, 1942, 1940, 1939, 1938, 1937, 1936, 1935, 1934, 1933, 1932, 1931, 1930, 1929, 1928, 1927, 1926, 1925, 1924, 1923, 1921, 1920
755 E 79TH ST	2014, 2010, 2004, 2003, 2001, 2000, 1999, 1996, 1995, 1992, 1991, 1990, 1986, 1985, 1981, 1980, 1976, 1975, 1972, 1971, 1970, 1969, 1967, 1966, 1965, 1964, 1963, 1962, 1961, 1960, 1958, 1957, 1956, 1955, 1954, 1952, 1951, 1950, 1949, 1948, 1947, 1946, 1945, 1944, 1942, 1940, 1939, 1938, 1937, 1936, 1935, 1934, 1933, 1932, 1931, 1930, 1929, 1928, 1927, 1926, 1925, 1924, 1923, 1921, 1920
755 E 80TH ST	2014, 2010, 2004, 2003, 2001, 2000, 1999, 1996, 1995, 1992, 1991, 1990, 1986, 1985, 1981, 1980, 1976, 1975, 1972, 1971, 1970, 1969, 1966, 1965, 1964, 1963, 1962, 1961, 1960, 1957, 1956, 1955, 1954, 1952, 1951, 1950, 1949, 1948, 1947, 1946, 1945, 1944, 1942, 1940, 1939, 1938, 1937, 1936, 1935, 1934, 1933, 1932, 1931, 1930, 1929, 1928, 1927, 1926, 1925, 1924, 1923, 1921, 1920
756 1/2 E 79TH	2014, 2010, 2006, 2004, 2003, 2001, 2000, 1999, 1996, 1995, 1992, 1991, 1985, 1980, 1976, 1975, 1972, 1971, 1970, 1969, 1967, 1966, 1965, 1964, 1963, 1962, 1961, 1960, 1958, 1957, 1956, 1955, 1954, 1952, 1951, 1950, 1949, 1948, 1947, 1946, 1945, 1944, 1942, 1940, 1939, 1938, 1937, 1936, 1935, 1934, 1933, 1932, 1931, 1930, 1929, 1928, 1927, 1926, 1925, 1924, 1923, 1921, 1920
756 79TH ST E	2014, 2010, 2006, 2004, 2003, 2001, 2000, 1999, 1996, 1995, 1992, 1991, 1990, 1986, 1985, 1981, 1980, 1976, 1975, 1972, 1971, 1970, 1969, 1967, 1966, 1965, 1964, 1963, 1962, 1961, 1960, 1958, 1957, 1956, 1955, 1954, 1952, 1950, 1949, 1948, 1947, 1946, 1945, 1944, 1942, 1940, 1939, 1938, 1937, 1936, 1935, 1934, 1933, 1932, 1931, 1930, 1929, 1928, 1927, 1926, 1925, 1924, 1923, 1921, 1920

Address Researched	Address Not Identified in Research Source
756 E 79TH	2014, 2010, 2006, 2004, 2003, 2001, 2000, 1999, 1996, 1995, 1992, 1991, 1985, 1980, 1976, 1975, 1972, 1971, 1970, 1969, 1967, 1966, 1965, 1964, 1963, 1961, 1960, 1958, 1957, 1956, 1955, 1954, 1952, 1951, 1950, 1949, 1948, 1947, 1946, 1945, 1944, 1940, 1939, 1938, 1936, 1935, 1934, 1932, 1931, 1930, 1929, 1928, 1927, 1926, 1925, 1924, 1923, 1921, 1920
756 E 79TH ST	2014, 2010, 2006, 2004, 2003, 2001, 2000, 1999, 1996, 1992, 1991, 1990, 1986, 1985, 1981, 1980, 1976, 1975, 1972, 1971, 1970, 1969, 1966, 1965, 1964, 1963, 1962, 1961, 1960, 1957, 1956, 1955, 1954, 1952, 1951, 1950, 1949, 1948, 1947, 1946, 1945, 1944, 1942, 1940, 1939, 1938, 1937, 1936, 1935, 1934, 1933, 1932, 1931, 1930, 1929, 1928, 1927, 1926, 1925, 1924, 1923, 1921, 1920
757 E 77TH ST	2014, 2010, 2004, 2003, 2001, 2000, 1999, 1996, 1995, 1992, 1991, 1990, 1986, 1985, 1981, 1980, 1976, 1975, 1972, 1971, 1970, 1969, 1967, 1966, 1965, 1964, 1963, 1962, 1961, 1960, 1958, 1957, 1956, 1955, 1954, 1952, 1951, 1950, 1949, 1948, 1947, 1946, 1945, 1944, 1942, 1940, 1939, 1938, 1937, 1936, 1935, 1934, 1933, 1932, 1931, 1930, 1929, 1928, 1927, 1926, 1925, 1924, 1923, 1921, 1920
758 77TH ST E	2014, 2010, 2006, 2004, 2003, 2001, 2000, 1999, 1996, 1995, 1992, 1991, 1990, 1986, 1985, 1981, 1980, 1976, 1975, 1972, 1971, 1970, 1969, 1967, 1966, 1965, 1964, 1963, 1962, 1961, 1960, 1958, 1957, 1956, 1955, 1954, 1952, 1950, 1949, 1948, 1947, 1946, 1945, 1944, 1942, 1940, 1939, 1938, 1937, 1936, 1935, 1934, 1933, 1932, 1931, 1930, 1929, 1928, 1927, 1926, 1925, 1924, 1923, 1921, 1920
758 78TH ST E	2014, 2010, 2006, 2004, 2003, 2001, 2000, 1999, 1996, 1995, 1992, 1991, 1990, 1986, 1985, 1981, 1980, 1976, 1975, 1972, 1971, 1970, 1969, 1967, 1966, 1965, 1964, 1963, 1962, 1961, 1960, 1958, 1957, 1956, 1955, 1954, 1952, 1950, 1949, 1948, 1947, 1946, 1945, 1944, 1942, 1940, 1939, 1938, 1937, 1936, 1935, 1934, 1933, 1932, 1931, 1930, 1929, 1928, 1927, 1926, 1925, 1924, 1923, 1921, 1920
758 79TH ST E	2014, 2010, 2006, 2004, 2003, 2001, 2000, 1999, 1996, 1995, 1992, 1991, 1990, 1986, 1985, 1981, 1980, 1976, 1975, 1972, 1971, 1970, 1969, 1967, 1966, 1965, 1964, 1963, 1962, 1961, 1960, 1958, 1957, 1956, 1955, 1954, 1952, 1950, 1949, 1948, 1947, 1946, 1945, 1944, 1942, 1940, 1939, 1938, 1937, 1936, 1935, 1934, 1933, 1932, 1931, 1930, 1929, 1928, 1927, 1926, 1925, 1924, 1923, 1921, 1920
758 E 77TH	2014, 2010, 2006, 2004, 2003, 2001, 2000, 1999, 1996, 1995, 1992, 1991, 1990, 1985, 1980, 1976, 1975, 1972, 1970, 1969, 1967, 1966, 1965, 1964, 1963, 1961, 1960, 1958, 1957, 1956, 1955, 1954, 1952, 1951, 1950, 1949, 1948, 1947, 1946, 1945, 1944, 1942, 1940, 1939, 1938, 1937, 1936, 1935, 1934, 1933, 1932, 1931, 1930, 1929, 1928, 1927, 1926, 1925, 1924, 1923, 1921, 1920
758 E 77TH ST	2014, 2010, 2004, 2003, 2001, 2000, 1999, 1996, 1995, 1992, 1991, 1990, 1986, 1985, 1981, 1980, 1976, 1975, 1972, 1971, 1970, 1969, 1966, 1965, 1964, 1963, 1962, 1961, 1960, 1957, 1956, 1955, 1954, 1952, 1951, 1950, 1949, 1948, 1947, 1946, 1945, 1944, 1942, 1940, 1939, 1938, 1937, 1936, 1935, 1934, 1933, 1932, 1931, 1930, 1929, 1928, 1927, 1926, 1925, 1924, 1923, 1921, 1920
758 E 78TH ST	2014, 2010, 2004, 2003, 2001, 2000, 1999, 1996, 1995, 1992, 1991, 1990, 1986, 1985, 1981, 1980, 1976, 1975, 1972, 1971, 1970, 1969, 1967, 1966, 1965, 1964, 1963, 1962, 1961, 1960, 1958, 1957, 1956, 1955, 1954, 1952, 1951, 1950, 1949, 1948, 1947, 1946, 1945, 1944, 1942, 1940, 1939, 1938, 1937, 1936, 1935, 1934, 1933, 1932, 1931, 1930, 1929, 1928, 1927, 1926, 1925, 1924, 1923, 1921, 1920
758 E 79TH	2014, 2010, 2006, 2004, 2003, 2001, 2000, 1999, 1996, 1995, 1992, 1991, 1986, 1985, 1981, 1980, 1976, 1975, 1972, 1970, 1969, 1967, 1966, 1965, 1964, 1963, 1961, 1960, 1958, 1957, 1956, 1955, 1954, 1952, 1951, 1950, 1949, 1948, 1947, 1946, 1945, 1944, 1940, 1939, 1938, 1936, 1935, 1934, 1932, 1931, 1930, 1928, 1927, 1926, 1925, 1924, 1923, 1921, 1920
758 E 79TH ST	2014, 2010, 2004, 2003, 2001, 2000, 1999, 1996, 1995, 1992, 1991, 1990, 1986, 1985, 1981, 1980, 1976, 1975, 1972, 1971, 1970, 1969, 1966, 1965, 1964, 1963, 1962, 1961, 1960, 1957, 1956, 1955, 1954, 1952, 1951, 1950, 1949, 1948, 1947, 1946, 1945, 1944, 1942, 1940, 1939, 1938, 1937, 1936, 1935, 1934, 1933, 1932, 1931, 1930, 1929, 1928, 1927, 1926, 1925, 1924, 1923, 1921, 1920

Address Researched	Address Not Identified in Research Source
758 E 79th St	2006, 2004, 2003, 2001, 2000, 1999, 1996, 1995, 1992, 1991, 1990, 1986, 1985, 1981, 1980, 1976, 1975, 1972, 1971, 1970, 1969, 1967, 1966, 1965, 1964, 1963, 1962, 1961, 1960, 1958, 1957, 1956, 1955, 1954, 1952, 1951, 1950, 1949, 1948, 1947, 1946, 1945, 1944, 1942, 1940, 1939, 1938, 1937, 1936, 1935, 1934, 1933, 1932, 1931, 1930, 1929, 1928, 1927, 1926, 1925, 1924, 1923, 1921, 1920
759 78TH ST E	2014, 2010, 2006, 2004, 2003, 2001, 2000, 1999, 1996, 1995, 1992, 1991, 1990, 1986, 1985, 1981, 1980, 1976, 1975, 1972, 1971, 1970, 1969, 1967, 1966, 1965, 1964, 1963, 1962, 1961, 1960, 1958, 1957, 1956, 1955, 1954, 1952, 1950, 1949, 1948, 1947, 1946, 1945, 1944, 1942, 1940, 1939, 1938, 1937, 1936, 1935, 1934, 1933, 1932, 1931, 1930, 1929, 1928, 1927, 1926, 1925, 1924, 1923, 1921, 1920
759 80TH ST E	2014, 2010, 2006, 2004, 2003, 2001, 2000, 1999, 1996, 1995, 1992, 1991, 1990, 1986, 1985, 1981, 1980, 1976, 1975, 1972, 1971, 1970, 1969, 1967, 1966, 1965, 1964, 1963, 1962, 1961, 1960, 1958, 1957, 1956, 1955, 1954, 1952, 1950, 1949, 1948, 1947, 1946, 1945, 1944, 1942, 1940, 1939, 1938, 1937, 1936, 1935, 1934, 1933, 1932, 1931, 1930, 1929, 1928, 1927, 1926, 1925, 1924, 1923, 1921, 1920
759 E 77TH	2014, 2010, 2006, 2004, 2003, 2001, 2000, 1999, 1996, 1995, 1992, 1991, 1985, 1981, 1980, 1976, 1975, 1972, 1970, 1969, 1967, 1966, 1965, 1964, 1963, 1961, 1960, 1958, 1957, 1956, 1955, 1954, 1952, 1951, 1950, 1949, 1948, 1947, 1946, 1945, 1944, 1942, 1940, 1939, 1938, 1936, 1935, 1934, 1932, 1931, 1930, 1928, 1927, 1926, 1925, 1924, 1923, 1921, 1920
759 E 77TH ST	2014, 2010, 2004, 2003, 2001, 2000, 1999, 1996, 1995, 1992, 1991, 1990, 1986, 1985, 1981, 1980, 1976, 1975, 1972, 1971, 1970, 1969, 1966, 1965, 1964, 1963, 1962, 1961, 1960, 1958, 1957, 1956, 1955, 1954, 1952, 1951, 1950, 1949, 1948, 1947, 1946, 1945, 1944, 1942, 1940, 1939, 1938, 1937, 1936, 1935, 1934, 1933, 1932, 1931, 1930, 1929, 1928, 1927, 1926, 1925, 1924, 1923, 1921, 1920
759 E 78TH	2014, 2010, 2006, 2004, 2003, 2001, 2000, 1999, 1996, 1995, 1992, 1991, 1985, 1980, 1976, 1975, 1972, 1970, 1969, 1967, 1966, 1965, 1964, 1963, 1961, 1960, 1958, 1957, 1956, 1955, 1954, 1952, 1951, 1950, 1949, 1948, 1947, 1946, 1945, 1944, 1940, 1939, 1938, 1936, 1935, 1934, 1932, 1931, 1930, 1929, 1928, 1927, 1926, 1925, 1924, 1923, 1921, 1920
759 E 78TH ST	2014, 2010, 2004, 2003, 2001, 2000, 1999, 1996, 1995, 1992, 1991, 1990, 1986, 1985, 1981, 1980, 1976, 1975, 1972, 1971, 1970, 1969, 1966, 1965, 1964, 1963, 1962, 1961, 1960, 1957, 1956, 1955, 1954, 1952, 1951, 1950, 1949, 1948, 1947, 1946, 1945, 1944, 1942, 1940, 1939, 1938, 1937, 1936, 1935, 1934, 1933, 1932, 1931, 1930, 1929, 1928, 1927, 1926, 1925, 1924, 1923, 1921, 1920
759 E 80TH ST	2014, 2010, 2004, 2003, 2001, 2000, 1999, 1996, 1995, 1992, 1991, 1990, 1986, 1985, 1981, 1980, 1976, 1975, 1972, 1971, 1970, 1969, 1966, 1965, 1964, 1963, 1962, 1961, 1960, 1957, 1956, 1955, 1954, 1952, 1951, 1950, 1949, 1948, 1947, 1946, 1945, 1944, 1942, 1940, 1939, 1938, 1937, 1936, 1935, 1934, 1933, 1932, 1931, 1930, 1929, 1928, 1927, 1926, 1925, 1924, 1923, 1921, 1920
760 80TH ST E	2014, 2010, 2006, 2004, 2003, 2001, 2000, 1999, 1996, 1995, 1992, 1991, 1990, 1986, 1985, 1981, 1980, 1976, 1975, 1972, 1971, 1970, 1969, 1967, 1966, 1965, 1964, 1963, 1962, 1961, 1960, 1958, 1957, 1956, 1955, 1954, 1952, 1950, 1949, 1948, 1947, 1946, 1945, 1944, 1942, 1940, 1939, 1938, 1937, 1936, 1935, 1934, 1933, 1932, 1931, 1930, 1929, 1928, 1927, 1926, 1925, 1924, 1923, 1921, 1920
7656 MC KINLEY AVE	2014, 2010, 2006, 2004, 2003, 2001, 2000, 1999, 1996, 1995, 1992, 1991, 1990, 1985, 1981, 1980, 1976, 1975, 1972, 1971, 1970, 1969, 1967, 1966, 1965, 1964, 1963, 1962, 1961, 1960, 1958, 1957, 1956, 1955, 1954, 1952, 1951, 1950, 1949, 1948, 1947, 1946, 1945, 1944, 1942, 1940, 1939, 1938, 1937, 1936, 1935, 1934, 1933, 1932, 1931, 1930, 1929, 1928, 1927, 1926, 1925, 1924, 1923, 1921, 1920
7656 MCKINLEY AVE	2014, 2010, 2004, 2003, 2001, 1999, 1996, 1995, 1992, 1991, 1990, 1986, 1985, 1981, 1980, 1976, 1975, 1972, 1971, 1970, 1969, 1967, 1966, 1965, 1964, 1963, 1962, 1961, 1960, 1958, 1957, 1956, 1955, 1954, 1952, 1951, 1950, 1949, 1948, 1947, 1946, 1945, 1944, 1940, 1939, 1938, 1937, 1936, 1935, 1934, 1933, 1932, 1931, 1930, 1928, 1927, 1926, 1925, 1924, 1923, 1921, 1920

Address Researched	Address Not Identified in Research Source
7658 MCKINLEY AVE	2014, 2010, 2004, 2003, 2001, 1999, 1996, 1995, 1992, 1991, 1990, 1986, 1985, 1981, 1980, 1976, 1975, 1972, 1971, 1970, 1969, 1967, 1966, 1965, 1964, 1963, 1962, 1961, 1960, 1958, 1957, 1956, 1955, 1954, 1952, 1951, 1950, 1949, 1948, 1947, 1946, 1945, 1944, 1942, 1940, 1939, 1938, 1936, 1935, 1934, 1932, 1931, 1930, 1928, 1927, 1926, 1925, 1924, 1923, 1921, 1920
7659 MCKINLEY AVE	2014, 2010, 2006, 2004, 2003, 2001, 1999, 1996, 1995, 1992, 1991, 1990, 1986, 1985, 1981, 1980, 1976, 1975, 1972, 1971, 1970, 1969, 1967, 1966, 1965, 1964, 1963, 1962, 1961, 1960, 1958, 1957, 1956, 1955, 1954, 1952, 1951, 1950, 1949, 1948, 1947, 1946, 1945, 1944, 1942, 1940, 1939, 1938, 1936, 1935, 1934, 1933, 1932, 1931, 1930, 1928, 1927, 1926, 1925, 1924, 1923, 1921, 1920
7662 MCKINLEY AVE	2014, 2010, 2004, 2003, 2001, 1999, 1996, 1995, 1992, 1991, 1990, 1986, 1985, 1980, 1976, 1975, 1972, 1971, 1970, 1969, 1967, 1966, 1965, 1964, 1963, 1962, 1961, 1960, 1958, 1957, 1956, 1955, 1954, 1952, 1951, 1950, 1949, 1948, 1947, 1946, 1945, 1944, 1940, 1939, 1938, 1936, 1935, 1934, 1932, 1931, 1930, 1929, 1928, 1927, 1926, 1925, 1924, 1923, 1921, 1920
7664 MCKINLEY AVE	2014, 2010, 2004, 2003, 2001, 2000, 1999, 1996, 1995, 1992, 1991, 1990, 1986, 1985, 1981, 1980, 1975, 1972, 1971, 1970, 1969, 1967, 1966, 1965, 1964, 1963, 1962, 1961, 1960, 1958, 1957, 1956, 1955, 1954, 1952, 1951, 1950, 1949, 1948, 1947, 1946, 1945, 1944, 1940, 1939, 1938, 1936, 1935, 1934, 1933, 1932, 1931, 1930, 1929, 1928, 1927, 1926, 1925, 1924, 1923, 1921, 1920
7666 MCKINLEY AVE	2014, 2010, 2004, 2003, 2001, 1999, 1996, 1995, 1992, 1991, 1990, 1986, 1985, 1981, 1980, 1976, 1975, 1972, 1971, 1970, 1969, 1967, 1966, 1965, 1964, 1963, 1962, 1961, 1960, 1958, 1957, 1956, 1955, 1954, 1952, 1951, 1950, 1949, 1948, 1947, 1946, 1945, 1944, 1940, 1939, 1938, 1936, 1935, 1934, 1933, 1932, 1931, 1930, 1929, 1928, 1927, 1926, 1925, 1924, 1923, 1921, 1920
7669 MCKINLEY AVE	2014, 2010, 2004, 2003, 2001, 1999, 1996, 1995, 1992, 1991, 1990, 1986, 1985, 1981, 1980, 1976, 1975, 1972, 1971, 1970, 1969, 1967, 1966, 1965, 1964, 1963, 1962, 1961, 1960, 1958, 1957, 1956, 1955, 1954, 1952, 1951, 1950, 1949, 1948, 1947, 1946, 1945, 1944, 1940, 1939, 1938, 1937, 1936, 1935, 1934, 1932, 1931, 1930, 1928, 1927, 1926, 1925, 1924, 1923, 1921, 1920
7700 MCKINLEY AVE	2014, 2010, 2004, 2003, 2001, 1999, 1996, 1995, 1992, 1991, 1990, 1986, 1985, 1981, 1980, 1976, 1975, 1972, 1971, 1970, 1969, 1967, 1966, 1965, 1964, 1963, 1962, 1961, 1960, 1958, 1957, 1956, 1955, 1954, 1952, 1951, 1950, 1949, 1948, 1947, 1946, 1945, 1944, 1940, 1939, 1938, 1936, 1935, 1934, 1932, 1931, 1930, 1929, 1928, 1927, 1926, 1925, 1924, 1923, 1921, 1920
7702 MCKINLEY AVE	2014, 2010, 2004, 2003, 2001, 2000, 1999, 1996, 1995, 1992, 1991, 1990, 1986, 1985, 1981, 1980, 1976, 1975, 1972, 1971, 1970, 1969, 1967, 1966, 1965, 1964, 1963, 1962, 1961, 1960, 1958, 1957, 1956, 1955, 1954, 1952, 1951, 1950, 1949, 1948, 1947, 1946, 1945, 1944, 1940, 1939, 1938, 1937, 1936, 1935, 1934, 1933, 1932, 1931, 1930, 1928, 1927, 1926, 1925, 1924, 1923, 1921, 1920
7703 WADSWORTH AVE	2014, 2010, 2006, 2004, 2003, 2001, 1999, 1996, 1995, 1992, 1991, 1990, 1986, 1985, 1981, 1980, 1976, 1975, 1972, 1971, 1970, 1969, 1967, 1966, 1965, 1964, 1963, 1962, 1961, 1960, 1958, 1957, 1956, 1955, 1954, 1952, 1950, 1949, 1948, 1947, 1946, 1945, 1944, 1942, 1940, 1939, 1938, 1937, 1936, 1935, 1934, 1933, 1932, 1931, 1930, 1929, 1928, 1927, 1926, 1925, 1924, 1923, 1921, 1920
7704 MCKINLEY AVE	2014, 2010, 2006, 2004, 2003, 2001, 1999, 1996, 1995, 1992, 1991, 1990, 1986, 1985, 1981, 1980, 1976, 1975, 1972, 1971, 1970, 1969, 1967, 1966, 1965, 1964, 1963, 1962, 1961, 1960, 1958, 1957, 1956, 1955, 1954, 1952, 1951, 1950, 1949, 1948, 1947, 1946, 1945, 1944, 1942, 1940, 1939, 1938, 1936, 1935, 1934, 1933, 1932, 1931, 1930, 1929, 1928, 1927, 1926, 1925, 1924, 1923, 1921, 1920
7705 WADSWORTH AVE	2014, 2010, 2004, 2003, 2001, 1999, 1996, 1995, 1992, 1991, 1990, 1986, 1985, 1980, 1976, 1975, 1972, 1971, 1970, 1969, 1967, 1966, 1965, 1964, 1963, 1962, 1961, 1960, 1958, 1957, 1956, 1955, 1954, 1952, 1950, 1949, 1948, 1947, 1946, 1945, 1944, 1940, 1939, 1938, 1936, 1935, 1934, 1933, 1932, 1931, 1930, 1929, 1928, 1927, 1926, 1925, 1924, 1923, 1921, 1920

Address Researched	Address Not Identified in Research Source
7706 MC KINLEY AVE	2014, 2010, 2006, 2004, 2003, 2001, 2000, 1999, 1996, 1995, 1992, 1991, 1986, 1985, 1981, 1980, 1976, 1975, 1972, 1971, 1970, 1969, 1967, 1966, 1965, 1964, 1963, 1962, 1961, 1960, 1958, 1957, 1956, 1955, 1954, 1952, 1951, 1950, 1949, 1948, 1947, 1946, 1945, 1944, 1942, 1940, 1939, 1938, 1937, 1936, 1935, 1934, 1933, 1932, 1931, 1930, 1929, 1928, 1927, 1926, 1925, 1924, 1923, 1921, 1920
7706 MCKINLEY AVE	2014, 2010, 2004, 2003, 2001, 2000, 1999, 1996, 1995, 1992, 1991, 1990, 1986, 1985, 1981, 1980, 1976, 1975, 1972, 1971, 1970, 1969, 1967, 1966, 1965, 1964, 1963, 1962, 1961, 1960, 1958, 1957, 1956, 1955, 1954, 1952, 1951, 1950, 1949, 1948, 1947, 1946, 1945, 1944, 1940, 1939, 1938, 1937, 1936, 1935, 1934, 1933, 1932, 1931, 1930, 1928, 1927, 1926, 1925, 1924, 1923, 1921, 1920
7706 STANFORD AVE	2014, 2010, 2004, 2003, 2001, 1999, 1996, 1995, 1992, 1991, 1990, 1986, 1985, 1981, 1980, 1976, 1975, 1972, 1971, 1970, 1969, 1967, 1966, 1965, 1964, 1963, 1962, 1961, 1960, 1958, 1957, 1956, 1955, 1954, 1952, 1950, 1949, 1948, 1947, 1946, 1945, 1944, 1940, 1939, 1938, 1936, 1935, 1934, 1932, 1931, 1930, 1929, 1928, 1927, 1926, 1925, 1924, 1923, 1921, 1920
7707 WADSWORTH AVE	2014, 2010, 2004, 2003, 2001, 1999, 1996, 1995, 1992, 1991, 1990, 1986, 1985, 1980, 1975, 1972, 1971, 1970, 1969, 1967, 1966, 1965, 1964, 1963, 1962, 1961, 1960, 1958, 1957, 1956, 1955, 1954, 1952, 1950, 1949, 1948, 1947, 1946, 1945, 1944, 1942, 1940, 1939, 1938, 1936, 1935, 1934, 1933, 1932, 1931, 1930, 1929, 1928, 1927, 1926, 1925, 1924, 1923, 1921, 1920
7708 STANFORD AVE	2014, 2010, 2004, 2003, 2001, 1999, 1996, 1995, 1992, 1991, 1990, 1986, 1985, 1981, 1980, 1975, 1972, 1971, 1970, 1969, 1967, 1966, 1965, 1964, 1963, 1962, 1961, 1960, 1958, 1957, 1956, 1955, 1954, 1952, 1950, 1949, 1948, 1947, 1946, 1945, 1944, 1940, 1939, 1938, 1936, 1935, 1934, 1932, 1931, 1930, 1929, 1928, 1927, 1926, 1925, 1924, 1923, 1921, 1920
7709 WADSWORTH AVE	2014, 2010, 2004, 2003, 2001, 1999, 1996, 1995, 1992, 1991, 1986, 1985, 1980, 1976, 1975, 1972, 1971, 1970, 1969, 1967, 1966, 1965, 1964, 1963, 1962, 1961, 1960, 1958, 1957, 1956, 1955, 1954, 1952, 1950, 1949, 1948, 1947, 1946, 1945, 1944, 1940, 1939, 1938, 1937, 1936, 1935, 1934, 1933, 1932, 1931, 1930, 1929, 1928, 1927, 1926, 1925, 1924, 1923, 1921, 1920
7710 WADSWORTH AVE	2014, 2010, 2004, 2003, 2001, 1999, 1996, 1995, 1992, 1991, 1986, 1985, 1981, 1980, 1976, 1975, 1972, 1971, 1970, 1969, 1967, 1966, 1965, 1964, 1963, 1961, 1960, 1957, 1956, 1955, 1954, 1952, 1950, 1949, 1948, 1947, 1946, 1945, 1944, 1940, 1939, 1938, 1937, 1936, 1935, 1934, 1933, 1932, 1931, 1930, 1929, 1928, 1927, 1926, 1925, 1924, 1923, 1921, 1920
7711 STANFORD AVE	2014, 2010, 2004, 2003, 2001, 1999, 1996, 1995, 1992, 1991, 1990, 1986, 1985, 1981, 1980, 1976, 1975, 1972, 1971, 1970, 1969, 1967, 1966, 1965, 1964, 1963, 1962, 1961, 1960, 1958, 1957, 1956, 1955, 1954, 1952, 1951, 1950, 1949, 1948, 1947, 1946, 1945, 1944, 1940, 1939, 1938, 1936, 1935, 1934, 1933, 1932, 1931, 1930, 1929, 1928, 1927, 1926, 1925, 1924, 1923, 1921, 1920
7711 WADSWORTH AVE	2014, 2010, 2004, 2003, 2001, 1999, 1996, 1995, 1992, 1991, 1990, 1986, 1985, 1980, 1976, 1975, 1972, 1971, 1970, 1969, 1967, 1966, 1965, 1964, 1963, 1962, 1961, 1960, 1957, 1956, 1955, 1954, 1952, 1950, 1949, 1948, 1947, 1946, 1945, 1944, 1940, 1939, 1938, 1937, 1936, 1935, 1934, 1933, 1932, 1931, 1930, 1929, 1928, 1927, 1926, 1925, 1924, 1923, 1921, 1920
7714 MCKINLEY AVE	2014, 2010, 2006, 2004, 2003, 2001, 2000, 1999, 1996, 1995, 1992, 1991, 1990, 1986, 1985, 1981, 1980, 1976, 1975, 1972, 1971, 1970, 1969, 1967, 1966, 1965, 1964, 1963, 1962, 1961, 1960, 1958, 1957, 1956, 1955, 1954, 1952, 1951, 1950, 1949, 1948, 1947, 1946, 1945, 1944, 1940, 1939, 1938, 1936, 1935, 1934, 1933, 1932, 1931, 1930, 1928, 1927, 1926, 1925, 1924, 1923, 1921, 1920
7714 WADSWORTH AVE	2014, 2010, 2004, 2003, 2001, 1999, 1996, 1995, 1992, 1991, 1990, 1985, 1980, 1976, 1975, 1972, 1971, 1970, 1969, 1967, 1966, 1965, 1964, 1963, 1962, 1961, 1960, 1958, 1957, 1956, 1955, 1954, 1952, 1950, 1949, 1948, 1947, 1946, 1945, 1944, 1942, 1940, 1939, 1938, 1936, 1935, 1934, 1933, 1932, 1931, 1930, 1929, 1928, 1927, 1926, 1925, 1924, 1923, 1921, 1920

Address Researched	Address Not Identified in Research Source
7717 WADSWORTH AVE	2014, 2010, 2004, 2003, 2001, 1999, 1996, 1995, 1992, 1991, 1990, 1986, 1985, 1981, 1980, 1976, 1975, 1972, 1971, 1970, 1969, 1967, 1966, 1965, 1964, 1963, 1962, 1961, 1960, 1958, 1957, 1956, 1955, 1954, 1952, 1950, 1949, 1948, 1947, 1946, 1945, 1944, 1940, 1939, 1938, 1936, 1935, 1934, 1933, 1932, 1931, 1930, 1929, 1928, 1927, 1926, 1925, 1924, 1923, 1921, 1920
7804 STANFORD AVE	2014, 2010, 2006, 2004, 2003, 2001, 1999, 1996, 1992, 1991, 1985, 1980, 1975, 1972, 1971, 1970, 1969, 1967, 1966, 1965, 1964, 1963, 1962, 1961, 1960, 1958, 1957, 1956, 1955, 1954, 1952, 1950, 1949, 1948, 1947, 1946, 1945, 1944, 1940, 1939, 1938, 1937, 1936, 1935, 1934, 1933, 1932, 1931, 1930, 1929, 1928, 1927, 1926, 1925, 1924, 1923, 1921, 1920
7808 STANFORD AVE	2014, 2010, 2006, 2004, 2003, 2001, 1999, 1996, 1995, 1992, 1991, 1990, 1986, 1985, 1981, 1980, 1976, 1975, 1972, 1971, 1970, 1969, 1967, 1966, 1965, 1964, 1963, 1962, 1961, 1960, 1958, 1957, 1956, 1955, 1954, 1952, 1950, 1949, 1948, 1947, 1946, 1945, 1944, 1940, 1939, 1938, 1937, 1936, 1935, 1934, 1933, 1932, 1931, 1930, 1929, 1928, 1927, 1926, 1925, 1924, 1923, 1921, 1920
7810 STANFORD AVE	2014, 2010, 2004, 2003, 2001, 1999, 1996, 1995, 1992, 1991, 1990, 1986, 1985, 1980, 1976, 1975, 1972, 1971, 1970, 1969, 1967, 1966, 1965, 1964, 1963, 1961, 1960, 1957, 1956, 1955, 1954, 1952, 1950, 1949, 1948, 1947, 1946, 1945, 1944, 1940, 1939, 1938, 1936, 1935, 1934, 1933, 1932, 1931, 1930, 1929, 1928, 1927, 1926, 1925, 1924, 1923, 1921, 1920
7810 WADSWORTH AVE	2014, 2010, 2004, 2003, 2001, 1999, 1996, 1995, 1992, 1991, 1990, 1986, 1985, 1981, 1980, 1976, 1975, 1972, 1971, 1970, 1969, 1967, 1966, 1965, 1964, 1963, 1962, 1961, 1960, 1958, 1957, 1956, 1955, 1954, 1952, 1950, 1949, 1948, 1947, 1946, 1945, 1944, 1942, 1940, 1939, 1938, 1937, 1936, 1935, 1934, 1933, 1932, 1931, 1930, 1929, 1928, 1927, 1926, 1925, 1924, 1923, 1921, 1920
7811 STANFORD AVE	2014, 2010, 2004, 2003, 2001, 1999, 1996, 1995, 1992, 1991, 1990, 1986, 1985, 1981, 1980, 1976, 1975, 1972, 1971, 1970, 1969, 1967, 1966, 1965, 1964, 1963, 1962, 1961, 1960, 1958, 1957, 1956, 1955, 1954, 1952, 1950, 1949, 1948, 1947, 1946, 1945, 1944, 1940, 1939, 1938, 1936, 1935, 1934, 1933, 1932, 1931, 1930, 1928, 1927, 1926, 1925, 1924, 1923, 1921, 1920
7812 WADSWORTH AVE	2014, 2010, 2004, 2003, 2001, 2000, 1999, 1996, 1995, 1992, 1991, 1990, 1986, 1985, 1981, 1980, 1976, 1975, 1972, 1971, 1970, 1969, 1967, 1966, 1965, 1964, 1963, 1962, 1961, 1960, 1958, 1957, 1956, 1955, 1954, 1952, 1950, 1949, 1948, 1947, 1946, 1945, 1944, 1940, 1939, 1938, 1936, 1935, 1934, 1933, 1932, 1931, 1930, 1929, 1928, 1927, 1926, 1925, 1924, 1923, 1921, 1920
7812 Wadsworth Ave	2014, 2006, 2004, 2003, 2001, 2000, 1999, 1996, 1995, 1992, 1991, 1990, 1986, 1985, 1981, 1980, 1976, 1975, 1972, 1971, 1970, 1969, 1967, 1966, 1965, 1964, 1963, 1962, 1961, 1960, 1958, 1957, 1956, 1955, 1954, 1952, 1951, 1950, 1949, 1948, 1947, 1946, 1945, 1944, 1942, 1940, 1939, 1938, 1937, 1936, 1935, 1934, 1933, 1932, 1931, 1930, 1929, 1928, 1927, 1926, 1925, 1924, 1923, 1921, 1920
7815 STANFORD AVE	2014, 2010, 2004, 2003, 2001, 2000, 1999, 1996, 1995, 1992, 1991, 1986, 1985, 1981, 1980, 1976, 1975, 1972, 1971, 1970, 1969, 1967, 1966, 1965, 1964, 1963, 1962, 1961, 1960, 1958, 1957, 1956, 1955, 1954, 1952, 1950, 1949, 1948, 1947, 1946, 1945, 1944, 1940, 1939, 1938, 1936, 1935, 1934, 1932, 1931, 1930, 1929, 1928, 1927, 1926, 1925, 1924, 1923, 1921, 1920
7816 STANFORD AVE	2014, 2010, 2004, 2003, 2001, 1999, 1996, 1995, 1992, 1991, 1986, 1985, 1980, 1976, 1975, 1972, 1971, 1970, 1969, 1967, 1966, 1965, 1964, 1963, 1962, 1961, 1960, 1958, 1957, 1956, 1955, 1954, 1952, 1950, 1949, 1948, 1947, 1946, 1945, 1944, 1942, 1940, 1939, 1938, 1937, 1936, 1935, 1934, 1933, 1932, 1931, 1930, 1929, 1928, 1927, 1926, 1925, 1924, 1923, 1921, 1920
7816 WADSWORTH AVE	2014, 2010, 2004, 2003, 2001, 2000, 1999, 1996, 1995, 1992, 1991, 1990, 1986, 1985, 1981, 1980, 1976, 1975, 1972, 1971, 1970, 1969, 1967, 1966, 1965, 1964, 1963, 1962, 1961, 1960, 1957, 1956, 1955, 1954, 1952, 1950, 1949, 1948, 1947, 1946, 1945, 1944, 1940, 1939, 1938, 1937, 1936, 1935, 1934, 1933, 1932, 1931, 1930, 1929, 1928, 1927, 1926, 1925, 1924, 1923, 1921, 1920

Address Researched	Address Not Identified in Research Source
7817 STANFORD AVE	2014, 2010, 2004, 2003, 2001, 1999, 1996, 1995, 1992, 1991, 1990, 1986, 1985, 1981, 1980, 1976, 1975, 1972, 1971, 1970, 1969, 1967, 1966, 1965, 1964, 1963, 1962, 1961, 1960, 1958, 1957, 1956, 1955, 1954, 1952, 1950, 1949, 1948, 1947, 1946, 1945, 1944, 1940, 1939, 1938, 1936, 1935, 1934, 1933, 1932, 1931, 1930, 1929, 1928, 1927, 1926, 1925, 1924, 1923, 1921, 1920
7818 STANFORD AVE	2014, 2010, 2004, 2003, 2001, 1999, 1996, 1995, 1992, 1991, 1990, 1986, 1985, 1981, 1980, 1975, 1972, 1971, 1970, 1969, 1967, 1966, 1965, 1964, 1963, 1962, 1961, 1960, 1958, 1957, 1956, 1955, 1954, 1952, 1951, 1950, 1949, 1948, 1947, 1946, 1945, 1944, 1942, 1940, 1939, 1938, 1937, 1936, 1935, 1934, 1933, 1932, 1931, 1930, 1929, 1928, 1927, 1926, 1925, 1924, 1923, 1921, 1920
7818 WADSWORTH AVE	2014, 2010, 2004, 2003, 2001, 1999, 1996, 1995, 1992, 1991, 1990, 1985, 1980, 1975, 1972, 1971, 1970, 1969, 1967, 1966, 1965, 1964, 1963, 1962, 1961, 1960, 1958, 1957, 1956, 1955, 1954, 1952, 1950, 1949, 1948, 1947, 1946, 1945, 1944, 1940, 1939, 1938, 1937, 1936, 1935, 1934, 1933, 1932, 1931, 1930, 1929, 1928, 1927, 1926, 1925, 1924, 1923, 1921, 1920
7820 STANFORD AVE	2014, 2010, 2004, 2003, 2001, 2000, 1999, 1996, 1995, 1992, 1991, 1990, 1986, 1985, 1981, 1980, 1976, 1975, 1972, 1971, 1970, 1969, 1967, 1966, 1965, 1964, 1963, 1962, 1961, 1960, 1958, 1957, 1956, 1955, 1954, 1952, 1950, 1949, 1948, 1947, 1946, 1945, 1944, 1942, 1940, 1939, 1938, 1937, 1936, 1935, 1934, 1933, 1932, 1931, 1930, 1929, 1928, 1927, 1926, 1925, 1924, 1923, 1921, 1920
7820 WADSWORTH AVE	2014, 2010, 2004, 2003, 2001, 2000, 1999, 1996, 1995, 1992, 1991, 1990, 1986, 1985, 1981, 1980, 1976, 1975, 1972, 1971, 1970, 1969, 1967, 1966, 1965, 1964, 1963, 1962, 1961, 1960, 1958, 1957, 1956, 1955, 1954, 1952, 1951, 1950, 1949, 1948, 1947, 1946, 1945, 1944, 1940, 1939, 1938, 1937, 1936, 1935, 1934, 1933, 1932, 1931, 1930, 1929, 1928, 1927, 1926, 1925, 1924, 1923, 1921, 1920
7820 Wadsworth Ave	2014, 2006, 2004, 2003, 2001, 2000, 1999, 1996, 1995, 1992, 1991, 1990, 1986, 1985, 1981, 1980, 1976, 1975, 1972, 1971, 1970, 1969, 1967, 1966, 1965, 1964, 1963, 1962, 1961, 1960, 1958, 1957, 1956, 1955, 1954, 1952, 1951, 1950, 1949, 1948, 1947, 1946, 1945, 1944, 1942, 1940, 1939, 1938, 1937, 1936, 1935, 1934, 1933, 1932, 1931, 1930, 1929, 1928, 1927, 1926, 1925, 1924, 1923, 1921, 1920
7821 MCKINLEY AVE	2014, 2010, 2006, 2004, 2003, 2001, 2000, 1999, 1996, 1995, 1992, 1991, 1990, 1986, 1985, 1981, 1980, 1976, 1975, 1972, 1971, 1970, 1969, 1967, 1966, 1965, 1964, 1963, 1962, 1961, 1960, 1958, 1957, 1956, 1955, 1954, 1952, 1951, 1950, 1949, 1948, 1947, 1946, 1945, 1944, 1940, 1939, 1938, 1937, 1936, 1935, 1934, 1933, 1932, 1931, 1930, 1929, 1928, 1927, 1926, 1925, 1924, 1923, 1921, 1920
7823 MCKINLEY AVE	2014, 2010, 2004, 2003, 2001, 1999, 1996, 1995, 1992, 1991, 1990, 1986, 1985, 1980, 1975, 1972, 1971, 1970, 1969, 1967, 1966, 1965, 1964, 1963, 1962, 1961, 1960, 1958, 1957, 1956, 1955, 1954, 1952, 1951, 1950, 1949, 1948, 1947, 1946, 1945, 1944, 1942, 1940, 1939, 1938, 1936, 1935, 1934, 1932, 1931, 1930, 1929, 1928, 1927, 1926, 1925, 1924, 1923, 1921, 1920
7825 MCKINLEY AVE	2014, 2010, 2006, 2004, 2003, 2001, 2000, 1999, 1996, 1995, 1992, 1991, 1990, 1986, 1985, 1981, 1980, 1976, 1975, 1972, 1971, 1970, 1969, 1967, 1966, 1965, 1964, 1963, 1962, 1961, 1960, 1957, 1956, 1955, 1954, 1952, 1951, 1950, 1949, 1948, 1947, 1946, 1945, 1944, 1940, 1939, 1938, 1936, 1935, 1934, 1932, 1931, 1930, 1929, 1928, 1927, 1926, 1925, 1924, 1923, 1921, 1920
7827 MCKINLEY AVE	2014, 2010, 2004, 2003, 2001, 1999, 1996, 1995, 1992, 1991, 1990, 1986, 1985, 1981, 1980, 1975, 1972, 1971, 1970, 1969, 1967, 1966, 1965, 1964, 1963, 1962, 1961, 1960, 1958, 1957, 1956, 1955, 1954, 1952, 1951, 1950, 1949, 1948, 1947, 1946, 1945, 1944, 1940, 1939, 1938, 1936, 1935, 1934, 1933, 1932, 1931, 1930, 1929, 1928, 1927, 1926, 1925, 1924, 1923, 1921, 1920
7829 MC KINLEY AVE	2014, 2010, 2006, 2004, 2003, 2001, 2000, 1999, 1996, 1995, 1992, 1991, 1986, 1985, 1981, 1980, 1976, 1975, 1972, 1971, 1970, 1969, 1967, 1966, 1965, 1964, 1963, 1962, 1961, 1960, 1958, 1957, 1956, 1955, 1954, 1952, 1951, 1950, 1949, 1948, 1947, 1946, 1945, 1944, 1942, 1940, 1939, 1938, 1937, 1936, 1935, 1934, 1933, 1932, 1931, 1930, 1929, 1928, 1927, 1926, 1925, 1924, 1923, 1921, 1920

Address Researched	Address Not Identified in Research Source
7829 MCKINLEY AVE	2014, 2010, 2006, 2004, 2003, 2001, 1999, 1996, 1995, 1992, 1991, 1990, 1986, 1985, 1981, 1980, 1976, 1975, 1972, 1971, 1970, 1969, 1967, 1966, 1965, 1964, 1963, 1962, 1961, 1960, 1958, 1957, 1956, 1955, 1954, 1952, 1951, 1950, 1949, 1948, 1947, 1946, 1945, 1944, 1940, 1939, 1938, 1936, 1935, 1934, 1933, 1932, 1931, 1930, 1929, 1928, 1927, 1926, 1925, 1924, 1923, 1921, 1920
7900 STANFORD AVE	2014, 2010, 2004, 2003, 2001, 1999, 1996, 1995, 1992, 1991, 1990, 1986, 1985, 1980, 1976, 1975, 1972, 1971, 1970, 1969, 1967, 1966, 1965, 1964, 1963, 1962, 1961, 1960, 1958, 1957, 1956, 1955, 1954, 1952, 1951, 1950, 1949, 1948, 1947, 1946, 1945, 1944, 1940, 1939, 1938, 1936, 1935, 1934, 1932, 1931, 1930, 1929, 1928, 1927, 1926, 1925, 1924, 1923, 1921, 1920
7900 WADSWORTH AVE	2014, 2010, 2006, 2004, 2003, 2001, 2000, 1999, 1996, 1995, 1992, 1991, 1990, 1986, 1985, 1981, 1980, 1976, 1975, 1972, 1971, 1970, 1969, 1967, 1966, 1965, 1964, 1963, 1962, 1961, 1960, 1958, 1957, 1956, 1955, 1954, 1952, 1951, 1950, 1949, 1948, 1947, 1946, 1945, 1944, 1940, 1939, 1938, 1937, 1936, 1935, 1934, 1933, 1932, 1931, 1930, 1929, 1928, 1927, 1926, 1925, 1924, 1923, 1921, 1920
7901 WADSWORTH AVE	2014, 2010, 2006, 2004, 2003, 2001, 2000, 1999, 1996, 1995, 1992, 1991, 1990, 1986, 1985, 1981, 1980, 1976, 1975, 1972, 1971, 1970, 1969, 1967, 1966, 1965, 1964, 1963, 1962, 1961, 1960, 1958, 1957, 1956, 1955, 1954, 1952, 1951, 1950, 1949, 1948, 1947, 1946, 1945, 1944, 1942, 1940, 1939, 1938, 1936, 1935, 1934, 1933, 1932, 1931, 1930, 1929, 1928, 1927, 1926, 1925, 1924, 1923, 1921, 1920
7905 MC KINLEY AVE	2014, 2010, 2006, 2004, 2003, 2001, 2000, 1999, 1996, 1995, 1992, 1991, 1986, 1985, 1981, 1980, 1976, 1975, 1972, 1971, 1970, 1969, 1967, 1966, 1965, 1964, 1963, 1962, 1961, 1960, 1958, 1957, 1956, 1955, 1954, 1952, 1951, 1950, 1949, 1948, 1947, 1946, 1945, 1944, 1942, 1940, 1939, 1938, 1937, 1936, 1935, 1934, 1933, 1932, 1931, 1930, 1929, 1928, 1927, 1926, 1925, 1924, 1923, 1921, 1920
7905 MCKINLEY AVE	2014, 2010, 2006, 2004, 2003, 2001, 1999, 1996, 1995, 1992, 1991, 1990, 1985, 1981, 1980, 1976, 1975, 1972, 1971, 1970, 1969, 1967, 1966, 1965, 1964, 1963, 1962, 1961, 1960, 1958, 1957, 1956, 1955, 1954, 1952, 1951, 1950, 1949, 1948, 1947, 1946, 1945, 1944, 1942, 1940, 1939, 1938, 1937, 1936, 1935, 1934, 1933, 1932, 1931, 1930, 1929, 1928, 1927, 1926, 1925, 1924, 1923, 1921, 1920
7907 MC KINLEY AVE	2014, 2010, 2006, 2004, 2003, 2001, 2000, 1999, 1996, 1995, 1992, 1991, 1990, 1985, 1981, 1980, 1976, 1975, 1972, 1971, 1970, 1969, 1967, 1966, 1965, 1964, 1963, 1962, 1961, 1960, 1958, 1957, 1956, 1955, 1954, 1952, 1951, 1950, 1949, 1948, 1947, 1946, 1945, 1944, 1942, 1940, 1939, 1938, 1937, 1936, 1935, 1934, 1933, 1932, 1931, 1930, 1929, 1928, 1927, 1926, 1925, 1924, 1923, 1921, 1920
7907 MCKINLEY AVE	2014, 2010, 2004, 2003, 2001, 1999, 1996, 1995, 1992, 1991, 1990, 1986, 1985, 1981, 1980, 1976, 1975, 1972, 1971, 1970, 1969, 1967, 1966, 1965, 1964, 1963, 1962, 1961, 1960, 1958, 1957, 1956, 1955, 1954, 1952, 1951, 1950, 1949, 1948, 1947, 1946, 1945, 1944, 1942, 1940, 1939, 1938, 1937, 1936, 1935, 1934, 1933, 1932, 1931, 1930, 1929, 1928, 1927, 1926, 1925, 1924, 1923, 1921, 1920
7910 MCKINLEY AVE	2014, 2010, 2004, 2003, 2001, 1999, 1996, 1995, 1992, 1991, 1990, 1986, 1985, 1981, 1980, 1976, 1975, 1972, 1971, 1970, 1969, 1967, 1966, 1965, 1964, 1963, 1962, 1961, 1960, 1958, 1957, 1956, 1955, 1954, 1952, 1951, 1950, 1949, 1948, 1947, 1946, 1945, 1944, 1940, 1939, 1938, 1936, 1935, 1934, 1933, 1932, 1931, 1930, 1929, 1928, 1927, 1926, 1925, 1924, 1923, 1921, 1920
7911 MCKINLEY AVE	2014, 2010, 2004, 2003, 2001, 1999, 1996, 1995, 1992, 1991, 1990, 1986, 1985, 1981, 1980, 1976, 1975, 1972, 1971, 1970, 1969, 1967, 1966, 1965, 1964, 1963, 1962, 1961, 1960, 1958, 1957, 1956, 1955, 1954, 1952, 1951, 1950, 1949, 1948, 1947, 1946, 1945, 1944, 1942, 1940, 1939, 1938, 1937, 1936, 1935, 1934, 1933, 1932, 1931, 1930, 1929, 1928, 1927, 1926, 1925, 1924, 1923, 1921, 1920
7917 MCKINLEY AVE	2014, 2010, 2004, 2003, 2001, 1999, 1996, 1995, 1992, 1991, 1990, 1986, 1985, 1980, 1976, 1975, 1972, 1971, 1970, 1969, 1967, 1966, 1965, 1964, 1963, 1962, 1961, 1960, 1958, 1957, 1956, 1955, 1954, 1952, 1951, 1950, 1949, 1948, 1947, 1946, 1945, 1944, 1942, 1940, 1939, 1938, 1937, 1936, 1935, 1934, 1933, 1932, 1931, 1930, 1929, 1928, 1927, 1926, 1925, 1924, 1923, 1921, 1920

Address Researched	Address Not Identified in Research Source
7918 MCKINLEY AVE	2014, 2010, 2006, 2004, 2003, 2001, 2000, 1999, 1996, 1995, 1992, 1991, 1990, 1986, 1985, 1981, 1980, 1976, 1975, 1972, 1971, 1970, 1969, 1967, 1966, 1965, 1964, 1963, 1962, 1961, 1960, 1958, 1957, 1956, 1955, 1954, 1952, 1951, 1950, 1949, 1948, 1947, 1946, 1945, 1944, 1940, 1939, 1938, 1937, 1936, 1935, 1934, 1932, 1931, 1930, 1928, 1927, 1926, 1925, 1924, 1923, 1921, 1920
802 80TH ST E	2014, 2010, 2006, 2004, 2003, 2001, 2000, 1999, 1996, 1995, 1992, 1991, 1990, 1986, 1985, 1981, 1980, 1976, 1975, 1972, 1971, 1970, 1969, 1967, 1966, 1965, 1964, 1963, 1962, 1961, 1960, 1958, 1957, 1956, 1955, 1954, 1952, 1950, 1949, 1948, 1947, 1946, 1945, 1944, 1942, 1940, 1939, 1938, 1937, 1936, 1935, 1934, 1933, 1932, 1931, 1930, 1929, 1928, 1927, 1926, 1925, 1924, 1923, 1921, 1920
802 E 80TH	2014, 2010, 2006, 2004, 2003, 2001, 2000, 1999, 1996, 1995, 1992, 1991, 1990, 1985, 1980, 1976, 1975, 1972, 1971, 1970, 1969, 1967, 1966, 1965, 1964, 1963, 1962, 1961, 1960, 1958, 1957, 1956, 1955, 1954, 1952, 1951, 1950, 1949, 1948, 1947, 1946, 1945, 1944, 1940, 1939, 1938, 1936, 1935, 1934, 1932, 1931, 1930, 1928, 1927, 1926, 1925, 1924, 1923, 1921, 1920
802 E 80TH ST	2014, 2010, 2004, 2003, 2001, 2000, 1999, 1996, 1995, 1992, 1991, 1990, 1986, 1985, 1981, 1980, 1976, 1975, 1972, 1971, 1970, 1969, 1967, 1966, 1965, 1964, 1963, 1962, 1961, 1960, 1958, 1957, 1956, 1955, 1954, 1952, 1951, 1950, 1949, 1948, 1947, 1946, 1945, 1944, 1942, 1940, 1939, 1938, 1937, 1936, 1935, 1934, 1933, 1932, 1931, 1930, 1929, 1928, 1927, 1926, 1925, 1924, 1923, 1921, 1920
803 77TH ST E	2014, 2010, 2006, 2004, 2003, 2001, 2000, 1999, 1996, 1995, 1992, 1991, 1990, 1986, 1985, 1981, 1980, 1976, 1975, 1972, 1971, 1970, 1969, 1967, 1966, 1965, 1964, 1963, 1962, 1961, 1960, 1958, 1957, 1956, 1955, 1954, 1952, 1950, 1949, 1948, 1947, 1946, 1945, 1944, 1942, 1940, 1939, 1938, 1937, 1936, 1935, 1934, 1933, 1932, 1931, 1930, 1929, 1928, 1927, 1926, 1925, 1924, 1923, 1921, 1920
803 78TH ST E	2014, 2010, 2006, 2004, 2003, 2001, 2000, 1999, 1996, 1995, 1992, 1991, 1990, 1986, 1985, 1981, 1980, 1976, 1975, 1972, 1971, 1970, 1969, 1967, 1966, 1965, 1964, 1963, 1962, 1961, 1960, 1958, 1957, 1956, 1955, 1954, 1952, 1950, 1949, 1948, 1947, 1946, 1945, 1944, 1942, 1940, 1939, 1938, 1937, 1936, 1935, 1934, 1933, 1932, 1931, 1930, 1929, 1928, 1927, 1926, 1925, 1924, 1923, 1921, 1920
803 80TH ST E	2014, 2010, 2006, 2004, 2003, 2001, 2000, 1999, 1996, 1995, 1992, 1991, 1990, 1986, 1985, 1981, 1980, 1976, 1975, 1972, 1971, 1970, 1969, 1967, 1966, 1965, 1964, 1963, 1962, 1961, 1960, 1958, 1957, 1956, 1955, 1954, 1952, 1950, 1949, 1948, 1947, 1946, 1945, 1944, 1942, 1940, 1939, 1938, 1937, 1936, 1935, 1934, 1933, 1932, 1931, 1930, 1929, 1928, 1927, 1926, 1925, 1924, 1923, 1921, 1920
803 E 77TH ST	2014, 2010, 2004, 2003, 2001, 2000, 1999, 1996, 1995, 1992, 1991, 1990, 1986, 1985, 1981, 1980, 1976, 1975, 1972, 1971, 1970, 1969, 1966, 1965, 1964, 1963, 1962, 1961, 1960, 1957, 1956, 1955, 1954, 1952, 1951, 1950, 1949, 1948, 1947, 1946, 1945, 1944, 1942, 1940, 1939, 1938, 1937, 1936, 1935, 1934, 1933, 1932, 1931, 1930, 1929, 1928, 1927, 1926, 1925, 1924, 1923, 1921, 1920
803 E 78TH ST	2014, 2010, 2004, 2003, 2001, 2000, 1999, 1996, 1995, 1992, 1991, 1990, 1986, 1985, 1981, 1980, 1976, 1975, 1972, 1971, 1970, 1969, 1967, 1966, 1965, 1964, 1963, 1962, 1961, 1960, 1958, 1957, 1956, 1955, 1954, 1952, 1951, 1950, 1949, 1948, 1947, 1946, 1945, 1944, 1942, 1940, 1939, 1938, 1937, 1936, 1935, 1934, 1933, 1932, 1931, 1930, 1929, 1928, 1927, 1926, 1925, 1924, 1923, 1921, 1920
803 E 80TH ST	2014, 2010, 2004, 2003, 2001, 2000, 1999, 1996, 1995, 1992, 1991, 1990, 1986, 1985, 1981, 1980, 1976, 1975, 1972, 1971, 1970, 1969, 1967, 1966, 1965, 1964, 1963, 1962, 1961, 1960, 1958, 1957, 1956, 1955, 1954, 1952, 1951, 1950, 1949, 1948, 1947, 1946, 1945, 1944, 1942, 1940, 1939, 1938, 1937, 1936, 1935, 1934, 1933, 1932, 1931, 1930, 1929, 1928, 1927, 1926, 1925, 1924, 1923, 1921, 1920
806 1/2 E 79TH	2014, 2010, 2006, 2004, 2003, 2001, 2000, 1999, 1996, 1995, 1992, 1991, 1990, 1986, 1985, 1980, 1976, 1975, 1972, 1971, 1970, 1969, 1967, 1966, 1965, 1964, 1963, 1962, 1961, 1960, 1958, 1957, 1956, 1955, 1954, 1952, 1951, 1950, 1949, 1948, 1947, 1946, 1945, 1944, 1942, 1940, 1939, 1938, 1937, 1936, 1935, 1934, 1933, 1932, 1931, 1930, 1929, 1928, 1927, 1926, 1925, 1924, 1923, 1921, 1920

Address Researched	Address Not Identified in Research Source
806 77TH ST E	2014, 2010, 2006, 2004, 2003, 2001, 2000, 1999, 1996, 1995, 1992, 1991, 1990, 1986, 1985, 1981, 1980, 1976, 1975, 1972, 1971, 1970, 1969, 1967, 1966, 1965, 1964, 1963, 1962, 1961, 1960, 1958, 1957, 1956, 1955, 1954, 1952, 1950, 1949, 1948, 1947, 1946, 1945, 1944, 1942, 1940, 1939, 1938, 1937, 1936, 1935, 1934, 1933, 1932, 1931, 1930, 1929, 1928, 1927, 1926, 1925, 1924, 1923, 1921, 1920
806 79TH ST E	2014, 2010, 2006, 2004, 2003, 2001, 2000, 1999, 1996, 1995, 1992, 1991, 1990, 1986, 1985, 1981, 1980, 1976, 1975, 1972, 1971, 1970, 1969, 1967, 1966, 1965, 1964, 1963, 1962, 1961, 1960, 1958, 1957, 1956, 1955, 1954, 1952, 1950, 1949, 1948, 1947, 1946, 1945, 1944, 1942, 1940, 1939, 1938, 1937, 1936, 1935, 1934, 1933, 1932, 1931, 1930, 1929, 1928, 1927, 1926, 1925, 1924, 1923, 1921, 1920
806 80TH ST E	2014, 2010, 2006, 2004, 2003, 2001, 2000, 1999, 1996, 1995, 1992, 1991, 1990, 1986, 1985, 1981, 1980, 1976, 1975, 1972, 1971, 1970, 1969, 1967, 1966, 1965, 1964, 1963, 1962, 1961, 1960, 1958, 1957, 1956, 1955, 1954, 1952, 1950, 1949, 1948, 1947, 1946, 1945, 1944, 1942, 1940, 1939, 1938, 1937, 1936, 1935, 1934, 1933, 1932, 1931, 1930, 1929, 1928, 1927, 1926, 1925, 1924, 1923, 1921, 1920
806 E 77TH ST	2014, 2010, 2004, 2003, 2001, 2000, 1999, 1996, 1995, 1992, 1991, 1990, 1986, 1985, 1981, 1980, 1976, 1975, 1972, 1971, 1970, 1969, 1966, 1965, 1964, 1963, 1962, 1961, 1960, 1957, 1956, 1955, 1954, 1952, 1951, 1950, 1949, 1948, 1947, 1946, 1945, 1944, 1942, 1940, 1939, 1938, 1937, 1936, 1935, 1934, 1933, 1932, 1931, 1930, 1929, 1928, 1927, 1926, 1925, 1924, 1923, 1921, 1920
806 E 79TH ST	2014, 2010, 2004, 2003, 2001, 2000, 1999, 1996, 1995, 1992, 1991, 1990, 1986, 1985, 1981, 1980, 1976, 1975, 1972, 1971, 1970, 1969, 1966, 1965, 1964, 1963, 1962, 1961, 1960, 1957, 1956, 1955, 1954, 1952, 1951, 1950, 1949, 1948, 1947, 1946, 1945, 1944, 1942, 1940, 1939, 1938, 1937, 1936, 1935, 1934, 1933, 1932, 1931, 1930, 1929, 1928, 1927, 1926, 1925, 1924, 1923, 1921, 1920
806 E 80TH	2014, 2010, 2006, 2004, 2003, 2001, 2000, 1999, 1996, 1995, 1992, 1991, 1985, 1980, 1976, 1975, 1972, 1970, 1969, 1967, 1966, 1965, 1964, 1963, 1961, 1960, 1958, 1957, 1956, 1955, 1954, 1952, 1951, 1950, 1949, 1948, 1947, 1946, 1945, 1944, 1940, 1939, 1938, 1936, 1935, 1934, 1932, 1931, 1930, 1928, 1927, 1926, 1925, 1924, 1923, 1921, 1920
806 E 80TH ST	2014, 2010, 2004, 2003, 2001, 2000, 1999, 1996, 1995, 1992, 1991, 1990, 1986, 1985, 1981, 1980, 1976, 1975, 1972, 1971, 1970, 1969, 1966, 1965, 1964, 1963, 1962, 1961, 1960, 1957, 1956, 1955, 1954, 1952, 1951, 1950, 1949, 1948, 1947, 1946, 1945, 1944, 1942, 1940, 1939, 1938, 1937, 1936, 1935, 1934, 1933, 1932, 1931, 1930, 1929, 1928, 1927, 1926, 1925, 1924, 1923, 1921, 1920
807 77TH ST E	2014, 2010, 2006, 2004, 2003, 2001, 2000, 1999, 1996, 1995, 1992, 1991, 1990, 1986, 1985, 1981, 1980, 1976, 1975, 1972, 1971, 1970, 1969, 1967, 1966, 1965, 1964, 1963, 1962, 1961, 1960, 1958, 1957, 1956, 1955, 1954, 1952, 1950, 1949, 1948, 1947, 1946, 1945, 1944, 1942, 1940, 1939, 1938, 1937, 1936, 1935, 1934, 1933, 1932, 1931, 1930, 1929, 1928, 1927, 1926, 1925, 1924, 1923, 1921, 1920
807 78TH ST E	2014, 2010, 2006, 2004, 2003, 2001, 2000, 1999, 1996, 1995, 1992, 1991, 1990, 1986, 1985, 1981, 1980, 1976, 1975, 1972, 1971, 1970, 1969, 1967, 1966, 1965, 1964, 1963, 1962, 1961, 1960, 1958, 1957, 1956, 1955, 1954, 1952, 1950, 1949, 1948, 1947, 1946, 1945, 1944, 1942, 1940, 1939, 1938, 1937, 1936, 1935, 1934, 1933, 1932, 1931, 1930, 1929, 1928, 1927, 1926, 1925, 1924, 1923, 1921, 1920
807 E 77TH	2014, 2010, 2006, 2004, 2003, 2001, 2000, 1999, 1996, 1995, 1992, 1991, 1990, 1985, 1981, 1980, 1976, 1975, 1972, 1970, 1969, 1967, 1966, 1965, 1964, 1963, 1961, 1960, 1958, 1957, 1956, 1955, 1954, 1952, 1951, 1950, 1949, 1948, 1947, 1946, 1945, 1944, 1940, 1939, 1938, 1936, 1935, 1934, 1932, 1931, 1930, 1928, 1927, 1926, 1925, 1924, 1923, 1921, 1920
807 E 77TH ST	2014, 2010, 2004, 2003, 2001, 2000, 1999, 1996, 1995, 1992, 1991, 1990, 1986, 1985, 1981, 1980, 1976, 1975, 1972, 1971, 1970, 1969, 1966, 1965, 1964, 1963, 1962, 1961, 1960, 1957, 1956, 1955, 1954, 1952, 1951, 1950, 1949, 1948, 1947, 1946, 1945, 1944, 1942, 1940, 1939, 1938, 1937, 1936, 1935, 1934, 1933, 1932, 1931, 1930, 1929, 1928, 1927, 1926, 1925, 1924, 1923, 1921, 1920

Address Researched	Address Not Identified in Research Source
807 E 78TH ST	2014, 2010, 2004, 2003, 2001, 2000, 1999, 1996, 1995, 1992, 1991, 1990, 1986, 1985, 1981, 1980, 1976, 1975, 1972, 1971, 1970, 1969, 1967, 1966, 1965, 1964, 1963, 1962, 1961, 1960, 1957, 1956, 1955, 1954, 1952, 1951, 1950, 1949, 1948, 1947, 1946, 1945, 1944, 1942, 1940, 1939, 1938, 1937, 1936, 1935, 1934, 1933, 1932, 1931, 1930, 1929, 1928, 1927, 1926, 1925, 1924, 1923, 1921, 1920
807 E 80TH ST	2014, 2010, 2004, 2003, 2001, 2000, 1999, 1996, 1995, 1992, 1991, 1990, 1986, 1985, 1981, 1980, 1976, 1975, 1972, 1971, 1970, 1969, 1967, 1966, 1965, 1964, 1963, 1962, 1961, 1960, 1957, 1956, 1955, 1954, 1952, 1951, 1950, 1949, 1948, 1947, 1946, 1945, 1944, 1942, 1940, 1939, 1938, 1937, 1936, 1935, 1934, 1933, 1932, 1931, 1930, 1929, 1928, 1927, 1926, 1925, 1924, 1923, 1921, 1920
808 79TH ST E	2014, 2010, 2006, 2004, 2003, 2001, 2000, 1999, 1996, 1995, 1992, 1991, 1990, 1986, 1985, 1981, 1980, 1976, 1975, 1972, 1971, 1970, 1969, 1967, 1966, 1965, 1964, 1963, 1962, 1961, 1960, 1958, 1957, 1956, 1955, 1954, 1952, 1950, 1949, 1948, 1947, 1946, 1945, 1944, 1942, 1940, 1939, 1938, 1937, 1936, 1935, 1934, 1933, 1932, 1931, 1930, 1929, 1928, 1927, 1926, 1925, 1924, 1923, 1921, 1920
808 E 79TH ST	2014, 2010, 2004, 2003, 2001, 2000, 1999, 1996, 1995, 1992, 1991, 1990, 1986, 1985, 1981, 1980, 1976, 1975, 1972, 1971, 1970, 1969, 1967, 1966, 1965, 1964, 1963, 1962, 1961, 1960, 1957, 1956, 1955, 1954, 1952, 1951, 1950, 1949, 1948, 1947, 1946, 1945, 1944, 1942, 1940, 1939, 1938, 1937, 1936, 1935, 1934, 1933, 1932, 1931, 1930, 1929, 1928, 1927, 1926, 1925, 1924, 1923, 1921, 1920
809 E 77TH	2014, 2010, 2006, 2004, 2003, 2001, 2000, 1999, 1996, 1995, 1992, 1991, 1985, 1980, 1976, 1975, 1972, 1971, 1970, 1969, 1967, 1966, 1965, 1964, 1963, 1962, 1961, 1960, 1958, 1957, 1956, 1955, 1954, 1952, 1951, 1950, 1949, 1948, 1947, 1946, 1945, 1944, 1940, 1939, 1938, 1936, 1935, 1934, 1933, 1932, 1931, 1930, 1928, 1927, 1926, 1925, 1924, 1923, 1921, 1920
809 E 77TH ST	2014, 2010, 2004, 2003, 2001, 2000, 1999, 1996, 1995, 1992, 1991, 1990, 1986, 1985, 1981, 1980, 1976, 1975, 1972, 1971, 1970, 1969, 1966, 1965, 1964, 1963, 1962, 1961, 1960, 1958, 1957, 1956, 1955, 1954, 1952, 1951, 1950, 1949, 1948, 1947, 1946, 1945, 1944, 1942, 1940, 1939, 1938, 1937, 1936, 1935, 1934, 1933, 1932, 1931, 1930, 1929, 1928, 1927, 1926, 1925, 1924, 1923, 1921, 1920
810 80TH ST E	2014, 2010, 2006, 2004, 2003, 2001, 2000, 1999, 1996, 1995, 1992, 1991, 1990, 1986, 1985, 1981, 1980, 1976, 1975, 1972, 1971, 1970, 1969, 1967, 1966, 1965, 1964, 1963, 1962, 1961, 1960, 1958, 1957, 1956, 1955, 1954, 1952, 1950, 1949, 1948, 1947, 1946, 1945, 1944, 1942, 1940, 1939, 1938, 1937, 1936, 1935, 1934, 1933, 1932, 1931, 1930, 1929, 1928, 1927, 1926, 1925, 1924, 1923, 1921, 1920
810 E 77TH	2014, 2010, 2006, 2004, 2003, 2001, 2000, 1999, 1996, 1995, 1992, 1991, 1985, 1981, 1980, 1976, 1975, 1972, 1970, 1969, 1967, 1966, 1965, 1964, 1963, 1961, 1960, 1958, 1957, 1956, 1955, 1954, 1952, 1951, 1950, 1949, 1948, 1947, 1946, 1945, 1944, 1940, 1939, 1938, 1936, 1935, 1934, 1932, 1931, 1930, 1928, 1927, 1926, 1925, 1924, 1923, 1921, 1920
810 E 77TH ST	2014, 2010, 2004, 2003, 2001, 2000, 1999, 1996, 1995, 1992, 1991, 1990, 1986, 1985, 1981, 1980, 1976, 1975, 1972, 1971, 1970, 1969, 1966, 1965, 1964, 1963, 1962, 1961, 1960, 1957, 1956, 1955, 1954, 1952, 1951, 1950, 1949, 1948, 1947, 1946, 1945, 1944, 1942, 1940, 1939, 1938, 1937, 1936, 1935, 1934, 1933, 1932, 1931, 1930, 1929, 1928, 1927, 1926, 1925, 1924, 1923, 1921, 1920
810 E 79TH ST	2014, 2010, 2004, 2003, 2001, 2000, 1999, 1996, 1995, 1992, 1991, 1990, 1986, 1985, 1981, 1980, 1976, 1975, 1972, 1971, 1970, 1969, 1967, 1966, 1965, 1964, 1963, 1962, 1961, 1960, 1957, 1956, 1955, 1954, 1952, 1951, 1950, 1949, 1948, 1947, 1946, 1945, 1944, 1942, 1940, 1939, 1938, 1937, 1936, 1935, 1934, 1933, 1932, 1931, 1930, 1929, 1928, 1927, 1926, 1925, 1924, 1923, 1921, 1920
810 E 80TH	2014, 2010, 2006, 2004, 2003, 2001, 2000, 1999, 1996, 1995, 1992, 1991, 1990, 1986, 1985, 1980, 1976, 1975, 1972, 1971, 1970, 1969, 1967, 1966, 1965, 1964, 1963, 1961, 1960, 1958, 1957, 1956, 1955, 1954, 1952, 1951, 1950, 1949, 1948, 1947, 1946, 1945, 1944, 1940, 1939, 1938, 1936, 1935, 1934, 1932, 1931, 1930, 1928, 1927, 1926, 1925, 1924, 1923, 1921, 1920

Address Researched	Address Not Identified in Research Source
810 E 80TH ST	2014, 2010, 2004, 2003, 2001, 2000, 1999, 1996, 1995, 1992, 1991, 1990, 1986, 1985, 1981, 1980, 1976, 1975, 1972, 1971, 1970, 1969, 1966, 1965, 1964, 1963, 1962, 1961, 1960, 1957, 1956, 1955, 1954, 1952, 1951, 1950, 1949, 1948, 1947, 1946, 1945, 1944, 1942, 1940, 1939, 1938, 1937, 1936, 1935, 1934, 1933, 1932, 1931, 1930, 1929, 1928, 1927, 1926, 1925, 1924, 1923, 1921, 1920
811 78TH ST E	2014, 2010, 2006, 2004, 2003, 2001, 2000, 1999, 1996, 1995, 1992, 1991, 1990, 1986, 1985, 1981, 1980, 1976, 1975, 1972, 1971, 1970, 1969, 1967, 1966, 1965, 1964, 1963, 1962, 1961, 1960, 1958, 1957, 1956, 1955, 1954, 1952, 1950, 1949, 1948, 1947, 1946, 1945, 1944, 1942, 1940, 1939, 1938, 1937, 1936, 1935, 1934, 1933, 1932, 1931, 1930, 1929, 1928, 1927, 1926, 1925, 1924, 1923, 1921, 1920
811 80TH ST E	2014, 2010, 2006, 2004, 2003, 2001, 2000, 1999, 1996, 1995, 1992, 1991, 1990, 1986, 1985, 1981, 1980, 1976, 1975, 1972, 1971, 1970, 1969, 1967, 1966, 1965, 1964, 1963, 1962, 1961, 1960, 1958, 1957, 1956, 1955, 1954, 1952, 1950, 1949, 1948, 1947, 1946, 1945, 1944, 1942, 1940, 1939, 1938, 1937, 1936, 1935, 1934, 1933, 1932, 1931, 1930, 1929, 1928, 1927, 1926, 1925, 1924, 1923, 1921, 1920
811 E 77TH ST	2014, 2010, 2006, 2004, 2003, 2001, 2000, 1999, 1996, 1995, 1992, 1991, 1990, 1986, 1985, 1981, 1980, 1976, 1975, 1972, 1971, 1970, 1969, 1966, 1965, 1964, 1963, 1962, 1961, 1960, 1958, 1957, 1956, 1955, 1954, 1952, 1951, 1950, 1949, 1948, 1947, 1946, 1945, 1944, 1942, 1940, 1939, 1938, 1937, 1936, 1935, 1934, 1933, 1932, 1931, 1930, 1929, 1928, 1927, 1926, 1925, 1924, 1923, 1921, 1920
811 E 77th St	2014, 2006, 2004, 2003, 2001, 2000, 1999, 1996, 1995, 1992, 1991, 1990, 1986, 1985, 1981, 1980, 1976, 1975, 1972, 1971, 1970, 1969, 1967, 1966, 1965, 1964, 1963, 1962, 1961, 1960, 1958, 1957, 1956, 1955, 1954, 1952, 1951, 1950, 1949, 1948, 1947, 1946, 1945, 1944, 1942, 1940, 1939, 1938, 1937, 1936, 1935, 1934, 1933, 1932, 1931, 1930, 1929, 1928, 1927, 1926, 1925, 1924, 1923, 1921, 1920
811 E 78TH	2014, 2010, 2006, 2004, 2003, 2001, 2000, 1999, 1996, 1995, 1992, 1991, 1985, 1981, 1980, 1976, 1975, 1972, 1971, 1970, 1969, 1967, 1966, 1965, 1964, 1963, 1961, 1960, 1958, 1957, 1956, 1955, 1954, 1952, 1951, 1950, 1949, 1948, 1947, 1946, 1945, 1944, 1940, 1939, 1938, 1936, 1935, 1934, 1932, 1931, 1930, 1928, 1927, 1926, 1925, 1924, 1923, 1921, 1920
811 E 78TH ST	2014, 2010, 2004, 2003, 2001, 2000, 1999, 1996, 1995, 1992, 1991, 1990, 1986, 1985, 1981, 1980, 1976, 1975, 1972, 1971, 1970, 1969, 1966, 1965, 1964, 1963, 1962, 1961, 1960, 1957, 1956, 1955, 1954, 1952, 1951, 1950, 1949, 1948, 1947, 1946, 1945, 1944, 1942, 1940, 1939, 1938, 1937, 1936, 1935, 1934, 1933, 1932, 1931, 1930, 1929, 1928, 1927, 1926, 1925, 1924, 1923, 1921, 1920
811 E 80TH	2014, 2010, 2006, 2004, 2003, 2001, 2000, 1999, 1996, 1995, 1992, 1991, 1990, 1986, 1985, 1981, 1980, 1976, 1975, 1972, 1970, 1969, 1967, 1966, 1965, 1964, 1963, 1961, 1960, 1958, 1957, 1956, 1955, 1954, 1952, 1951, 1950, 1949, 1948, 1947, 1946, 1945, 1944, 1940, 1939, 1938, 1936, 1935, 1934, 1932, 1931, 1930, 1929, 1928, 1927, 1926, 1925, 1924, 1923, 1921, 1920
811 E 80TH ST	2014, 2010, 2004, 2003, 2001, 2000, 1999, 1996, 1995, 1992, 1991, 1990, 1986, 1985, 1981, 1980, 1976, 1975, 1972, 1971, 1970, 1969, 1966, 1965, 1964, 1963, 1962, 1961, 1960, 1957, 1956, 1955, 1954, 1952, 1951, 1950, 1949, 1948, 1947, 1946, 1945, 1944, 1942, 1940, 1939, 1938, 1937, 1936, 1935, 1934, 1933, 1932, 1931, 1930, 1929, 1928, 1927, 1926, 1925, 1924, 1923, 1921, 1920
812 E 79TH	2014, 2010, 2006, 2004, 2003, 2001, 2000, 1999, 1996, 1995, 1992, 1991, 1990, 1985, 1981, 1980, 1976, 1975, 1972, 1970, 1969, 1967, 1966, 1965, 1964, 1963, 1962, 1961, 1960, 1958, 1957, 1956, 1955, 1954, 1952, 1951, 1950, 1949, 1948, 1947, 1946, 1945, 1944, 1942, 1940, 1939, 1938, 1937, 1936, 1935, 1934, 1933, 1932, 1931, 1930, 1929, 1928, 1927, 1926, 1925, 1924, 1923, 1921, 1920
812 E 79TH ST	2014, 2010, 2006, 2004, 2003, 2001, 2000, 1999, 1996, 1995, 1992, 1991, 1990, 1986, 1985, 1981, 1980, 1976, 1975, 1972, 1971, 1970, 1969, 1967, 1966, 1965, 1964, 1963, 1962, 1961, 1960, 1957, 1956, 1955, 1954, 1952, 1951, 1950, 1949, 1948, 1947, 1946, 1945, 1944, 1942, 1940, 1939, 1938, 1937, 1936, 1935, 1934, 1933, 1932, 1931, 1930, 1929, 1928, 1927, 1926, 1925, 1924, 1923, 1921, 1920

Address Researched	Address Not Identified in Research Source
814 77TH ST E	2014, 2010, 2006, 2004, 2003, 2001, 2000, 1999, 1996, 1995, 1992, 1991, 1990, 1986, 1985, 1981, 1980, 1976, 1975, 1972, 1971, 1970, 1969, 1967, 1966, 1965, 1964, 1963, 1962, 1961, 1960, 1958, 1957, 1956, 1955, 1954, 1952, 1950, 1949, 1948, 1947, 1946, 1945, 1944, 1942, 1940, 1939, 1938, 1937, 1936, 1935, 1934, 1933, 1932, 1931, 1930, 1929, 1928, 1927, 1926, 1925, 1924, 1923, 1921, 1920
814 79TH ST E	2014, 2010, 2006, 2004, 2003, 2001, 2000, 1999, 1996, 1995, 1992, 1991, 1990, 1986, 1985, 1981, 1980, 1976, 1975, 1972, 1971, 1970, 1969, 1967, 1966, 1965, 1964, 1963, 1962, 1961, 1960, 1958, 1957, 1956, 1955, 1954, 1952, 1950, 1949, 1948, 1947, 1946, 1945, 1944, 1942, 1940, 1939, 1938, 1937, 1936, 1935, 1934, 1933, 1932, 1931, 1930, 1929, 1928, 1927, 1926, 1925, 1924, 1923, 1921, 1920
814 80TH ST E	2014, 2010, 2006, 2004, 2003, 2001, 2000, 1999, 1996, 1995, 1992, 1991, 1990, 1986, 1985, 1981, 1980, 1976, 1975, 1972, 1971, 1970, 1969, 1967, 1966, 1965, 1964, 1963, 1962, 1961, 1960, 1958, 1957, 1956, 1955, 1954, 1952, 1950, 1949, 1948, 1947, 1946, 1945, 1944, 1942, 1940, 1939, 1938, 1937, 1936, 1935, 1934, 1933, 1932, 1931, 1930, 1929, 1928, 1927, 1926, 1925, 1924, 1923, 1921, 1920
814 E 77TH	2014, 2010, 2006, 2004, 2003, 2001, 2000, 1999, 1996, 1995, 1992, 1991, 1985, 1980, 1976, 1975, 1972, 1970, 1969, 1967, 1966, 1965, 1964, 1963, 1961, 1960, 1958, 1957, 1956, 1955, 1954, 1952, 1951, 1950, 1949, 1948, 1947, 1946, 1945, 1944, 1940, 1939, 1938, 1936, 1935, 1934, 1932, 1931, 1930, 1928, 1927, 1926, 1925, 1924, 1923, 1921, 1920
814 E 77TH ST	2014, 2010, 2004, 2003, 2001, 2000, 1999, 1996, 1995, 1992, 1991, 1990, 1986, 1985, 1981, 1980, 1976, 1975, 1972, 1971, 1970, 1969, 1966, 1965, 1964, 1963, 1962, 1961, 1960, 1957, 1956, 1955, 1954, 1952, 1951, 1950, 1949, 1948, 1947, 1946, 1945, 1944, 1942, 1940, 1939, 1938, 1937, 1936, 1935, 1934, 1933, 1932, 1931, 1930, 1929, 1928, 1927, 1926, 1925, 1924, 1923, 1921, 1920
814 E 79TH	2014, 2010, 2006, 2004, 2003, 2001, 2000, 1999, 1996, 1995, 1992, 1991, 1990, 1986, 1985, 1980, 1976, 1975, 1972, 1970, 1969, 1967, 1966, 1965, 1964, 1963, 1962, 1961, 1960, 1958, 1957, 1956, 1955, 1954, 1952, 1951, 1950, 1949, 1948, 1947, 1946, 1945, 1944, 1940, 1939, 1938, 1936, 1935, 1934, 1932, 1931, 1930, 1928, 1927, 1926, 1925, 1924, 1923, 1921, 1920
814 E 79TH ST	2014, 2010, 2004, 2003, 2001, 2000, 1999, 1996, 1995, 1992, 1991, 1990, 1986, 1985, 1981, 1980, 1976, 1975, 1972, 1971, 1970, 1969, 1967, 1966, 1965, 1964, 1963, 1962, 1961, 1960, 1958, 1957, 1956, 1955, 1954, 1952, 1951, 1950, 1949, 1948, 1947, 1946, 1945, 1944, 1942, 1940, 1939, 1938, 1937, 1936, 1935, 1934, 1933, 1932, 1931, 1930, 1929, 1928, 1927, 1926, 1925, 1924, 1923, 1921, 1920
814 E 80TH ST	2014, 2010, 2004, 2003, 2001, 2000, 1999, 1996, 1995, 1992, 1991, 1990, 1986, 1985, 1981, 1980, 1976, 1975, 1972, 1971, 1970, 1969, 1967, 1966, 1965, 1964, 1963, 1962, 1961, 1960, 1958, 1957, 1956, 1955, 1954, 1952, 1951, 1950, 1949, 1948, 1947, 1946, 1945, 1944, 1942, 1940, 1939, 1938, 1937, 1936, 1935, 1934, 1933, 1932, 1931, 1930, 1929, 1928, 1927, 1926, 1925, 1924, 1923, 1921, 1920
815 77TH ST E	2014, 2010, 2006, 2004, 2003, 2001, 2000, 1999, 1996, 1995, 1992, 1991, 1990, 1986, 1985, 1981, 1980, 1976, 1975, 1972, 1971, 1970, 1969, 1967, 1966, 1965, 1964, 1963, 1962, 1961, 1960, 1958, 1957, 1956, 1955, 1954, 1952, 1950, 1949, 1948, 1947, 1946, 1945, 1944, 1942, 1940, 1939, 1938, 1937, 1936, 1935, 1934, 1933, 1932, 1931, 1930, 1929, 1928, 1927, 1926, 1925, 1924, 1923, 1921, 1920
815 78TH ST E	2014, 2010, 2006, 2004, 2003, 2001, 2000, 1999, 1996, 1995, 1992, 1991, 1990, 1986, 1985, 1981, 1980, 1976, 1975, 1972, 1971, 1970, 1969, 1967, 1966, 1965, 1964, 1963, 1962, 1961, 1960, 1958, 1957, 1956, 1955, 1954, 1952, 1950, 1949, 1948, 1947, 1946, 1945, 1944, 1942, 1940, 1939, 1938, 1937, 1936, 1935, 1934, 1933, 1932, 1931, 1930, 1929, 1928, 1927, 1926, 1925, 1924, 1923, 1921, 1920
815 E 77TH ST	2014, 2010, 2004, 2003, 2001, 2000, 1999, 1996, 1995, 1992, 1991, 1990, 1986, 1985, 1981, 1980, 1976, 1975, 1972, 1971, 1970, 1969, 1967, 1966, 1965, 1964, 1963, 1962, 1961, 1960, 1957, 1956, 1955, 1954, 1952, 1951, 1950, 1949, 1948, 1947, 1946, 1945, 1944, 1942, 1940, 1939, 1938, 1937, 1936, 1935, 1934, 1933, 1932, 1931, 1930, 1929, 1928, 1927, 1926, 1925, 1924, 1923, 1921, 1920

Address Researched	Address Not Identified in Research Source
815 E 78TH ST	2014, 2010, 2004, 2003, 2001, 2000, 1999, 1996, 1995, 1992, 1991, 1990, 1986, 1985, 1981, 1980, 1976, 1975, 1972, 1971, 1970, 1969, 1967, 1966, 1965, 1964, 1963, 1962, 1961, 1960, 1957, 1956, 1955, 1954, 1952, 1951, 1950, 1949, 1948, 1947, 1946, 1945, 1944, 1942, 1940, 1939, 1938, 1937, 1936, 1935, 1934, 1933, 1932, 1931, 1930, 1929, 1928, 1927, 1926, 1925, 1924, 1923, 1921, 1920
815 E 80TH ST	2014, 2010, 2004, 2003, 2001, 2000, 1999, 1996, 1995, 1992, 1991, 1990, 1986, 1985, 1981, 1980, 1976, 1975, 1972, 1971, 1970, 1969, 1967, 1966, 1965, 1964, 1963, 1962, 1961, 1960, 1958, 1957, 1956, 1955, 1954, 1952, 1951, 1950, 1949, 1948, 1947, 1946, 1945, 1944, 1942, 1940, 1939, 1938, 1937, 1936, 1935, 1934, 1933, 1932, 1931, 1930, 1929, 1928, 1927, 1926, 1925, 1924, 1923, 1921, 1920
815 E 80th St	2014, 2006, 2004, 2003, 2001, 2000, 1999, 1996, 1995, 1992, 1991, 1990, 1986, 1985, 1981, 1980, 1976, 1975, 1972, 1971, 1970, 1969, 1967, 1966, 1965, 1964, 1963, 1962, 1961, 1960, 1958, 1957, 1956, 1955, 1954, 1952, 1951, 1950, 1949, 1948, 1947, 1946, 1945, 1944, 1942, 1940, 1939, 1938, 1937, 1936, 1935, 1934, 1933, 1932, 1931, 1930, 1929, 1928, 1927, 1926, 1925, 1924, 1923, 1921, 1920
818 77TH ST E	2014, 2010, 2006, 2004, 2003, 2001, 2000, 1999, 1996, 1995, 1992, 1991, 1990, 1986, 1985, 1981, 1980, 1976, 1975, 1972, 1971, 1970, 1969, 1967, 1966, 1965, 1964, 1963, 1962, 1961, 1960, 1958, 1957, 1956, 1955, 1954, 1952, 1950, 1949, 1948, 1947, 1946, 1945, 1944, 1942, 1940, 1939, 1938, 1937, 1936, 1935, 1934, 1933, 1932, 1931, 1930, 1929, 1928, 1927, 1926, 1925, 1924, 1923, 1921, 1920
818 79TH ST E	2014, 2010, 2006, 2004, 2003, 2001, 2000, 1999, 1996, 1995, 1992, 1991, 1990, 1986, 1985, 1981, 1980, 1976, 1975, 1972, 1971, 1970, 1969, 1967, 1966, 1965, 1964, 1963, 1962, 1961, 1960, 1958, 1957, 1956, 1955, 1954, 1952, 1950, 1949, 1948, 1947, 1946, 1945, 1944, 1942, 1940, 1939, 1938, 1937, 1936, 1935, 1934, 1933, 1932, 1931, 1930, 1929, 1928, 1927, 1926, 1925, 1924, 1923, 1921, 1920
818 E 77TH	2014, 2010, 2006, 2004, 2003, 2001, 2000, 1999, 1996, 1995, 1992, 1991, 1985, 1980, 1976, 1975, 1972, 1970, 1969, 1967, 1966, 1965, 1964, 1963, 1962, 1961, 1960, 1958, 1957, 1956, 1955, 1954, 1952, 1951, 1950, 1949, 1948, 1947, 1946, 1945, 1944, 1940, 1939, 1938, 1936, 1935, 1934, 1932, 1931, 1930, 1928, 1927, 1926, 1925, 1924, 1923, 1921, 1920
818 E 77TH ST	2014, 2010, 2004, 2003, 2001, 2000, 1999, 1996, 1995, 1992, 1991, 1990, 1986, 1985, 1981, 1980, 1976, 1975, 1972, 1971, 1970, 1969, 1967, 1966, 1965, 1964, 1963, 1962, 1961, 1960, 1958, 1957, 1956, 1955, 1954, 1952, 1951, 1950, 1949, 1948, 1947, 1946, 1945, 1944, 1942, 1940, 1939, 1938, 1937, 1936, 1935, 1934, 1933, 1932, 1931, 1930, 1929, 1928, 1927, 1926, 1925, 1924, 1923, 1921, 1920
818 E 79TH	2014, 2010, 2006, 2004, 2003, 2001, 2000, 1999, 1996, 1995, 1992, 1991, 1985, 1980, 1976, 1975, 1972, 1970, 1969, 1967, 1966, 1965, 1964, 1963, 1961, 1960, 1958, 1957, 1956, 1955, 1954, 1952, 1951, 1950, 1949, 1948, 1947, 1946, 1945, 1944, 1942, 1940, 1939, 1938, 1936, 1935, 1934, 1932, 1931, 1930, 1928, 1927, 1926, 1925, 1924, 1923, 1921, 1920
818 E 79TH ST	2014, 2010, 2004, 2003, 2001, 2000, 1999, 1996, 1995, 1992, 1991, 1990, 1986, 1985, 1981, 1980, 1976, 1975, 1972, 1971, 1970, 1969, 1966, 1965, 1964, 1963, 1962, 1961, 1960, 1957, 1956, 1955, 1954, 1952, 1951, 1950, 1949, 1948, 1947, 1946, 1945, 1944, 1942, 1940, 1939, 1938, 1937, 1936, 1935, 1934, 1933, 1932, 1931, 1930, 1929, 1928, 1927, 1926, 1925, 1924, 1923, 1921, 1920
818 E 80TH ST	2014, 2010, 2004, 2003, 2001, 2000, 1999, 1996, 1995, 1992, 1991, 1990, 1986, 1985, 1981, 1980, 1976, 1975, 1972, 1971, 1970, 1969, 1967, 1966, 1965, 1964, 1963, 1962, 1961, 1960, 1957, 1956, 1955, 1954, 1952, 1951, 1950, 1949, 1948, 1947, 1946, 1945, 1944, 1942, 1940, 1939, 1938, 1937, 1936, 1935, 1934, 1933, 1932, 1931, 1930, 1929, 1928, 1927, 1926, 1925, 1924, 1923, 1921, 1920
819 1/2 E 80TH	2014, 2010, 2006, 2004, 2003, 2001, 2000, 1999, 1996, 1995, 1992, 1991, 1986, 1985, 1981, 1980, 1976, 1975, 1972, 1971, 1970, 1969, 1967, 1966, 1965, 1964, 1963, 1962, 1961, 1960, 1958, 1957, 1956, 1955, 1954, 1952, 1951, 1950, 1949, 1948, 1947, 1946, 1945, 1944, 1942, 1940, 1939, 1938, 1937, 1936, 1935, 1934, 1933, 1932, 1931, 1930, 1929, 1928, 1927, 1926, 1925, 1924, 1923, 1921, 1920

Address Researched	Address Not Identified in Research Source
819 77TH ST E	2014, 2010, 2006, 2004, 2003, 2001, 2000, 1999, 1996, 1995, 1992, 1991, 1990, 1986, 1985, 1981, 1980, 1976, 1975, 1972, 1971, 1970, 1969, 1967, 1966, 1965, 1964, 1963, 1962, 1961, 1960, 1958, 1957, 1956, 1955, 1954, 1952, 1950, 1949, 1948, 1947, 1946, 1945, 1944, 1942, 1940, 1939, 1938, 1937, 1936, 1935, 1934, 1933, 1932, 1931, 1930, 1929, 1928, 1927, 1926, 1925, 1924, 1923, 1921, 1920
819 78TH ST E	2014, 2010, 2006, 2004, 2003, 2001, 2000, 1999, 1996, 1995, 1992, 1991, 1990, 1986, 1985, 1981, 1980, 1976, 1975, 1972, 1971, 1970, 1969, 1967, 1966, 1965, 1964, 1963, 1962, 1961, 1960, 1958, 1957, 1956, 1955, 1954, 1952, 1950, 1949, 1948, 1947, 1946, 1945, 1944, 1942, 1940, 1939, 1938, 1937, 1936, 1935, 1934, 1933, 1932, 1931, 1930, 1929, 1928, 1927, 1926, 1925, 1924, 1923, 1921, 1920
819 80TH ST E	2014, 2010, 2006, 2004, 2003, 2001, 2000, 1999, 1996, 1995, 1992, 1991, 1990, 1986, 1985, 1981, 1980, 1976, 1975, 1972, 1971, 1970, 1969, 1967, 1966, 1965, 1964, 1963, 1962, 1961, 1960, 1958, 1957, 1956, 1955, 1954, 1952, 1950, 1949, 1948, 1947, 1946, 1945, 1944, 1942, 1940, 1939, 1938, 1937, 1936, 1935, 1934, 1933, 1932, 1931, 1930, 1929, 1928, 1927, 1926, 1925, 1924, 1923, 1921, 1920
819 E 77TH	2014, 2010, 2006, 2004, 2003, 2001, 2000, 1999, 1996, 1995, 1992, 1991, 1985, 1980, 1976, 1975, 1972, 1970, 1969, 1967, 1966, 1965, 1964, 1963, 1961, 1960, 1958, 1957, 1956, 1955, 1954, 1952, 1951, 1950, 1949, 1948, 1947, 1946, 1945, 1944, 1942, 1940, 1939, 1938, 1936, 1935, 1934, 1932, 1931, 1930, 1928, 1927, 1926, 1925, 1924, 1923, 1921, 1920
819 E 77TH ST	2014, 2010, 2004, 2003, 2001, 2000, 1999, 1996, 1995, 1992, 1991, 1990, 1986, 1985, 1981, 1980, 1976, 1975, 1972, 1971, 1970, 1969, 1966, 1965, 1964, 1963, 1962, 1961, 1960, 1957, 1956, 1955, 1954, 1952, 1951, 1950, 1949, 1948, 1947, 1946, 1945, 1944, 1942, 1940, 1939, 1938, 1937, 1936, 1935, 1934, 1933, 1932, 1931, 1930, 1929, 1928, 1927, 1926, 1925, 1924, 1923, 1921, 1920
819 E 78TH	2014, 2010, 2006, 2004, 2003, 2001, 2000, 1999, 1996, 1995, 1992, 1991, 1990, 1985, 1980, 1976, 1975, 1972, 1970, 1969, 1967, 1966, 1965, 1964, 1963, 1961, 1960, 1958, 1957, 1956, 1955, 1954, 1952, 1951, 1950, 1949, 1948, 1947, 1946, 1945, 1944, 1940, 1939, 1938, 1936, 1935, 1934, 1932, 1931, 1930, 1928, 1927, 1926, 1925, 1924, 1923, 1921, 1920
819 E 78TH ST	2014, 2010, 2004, 2003, 2001, 2000, 1999, 1996, 1995, 1992, 1991, 1990, 1986, 1985, 1981, 1980, 1976, 1975, 1972, 1971, 1970, 1969, 1966, 1965, 1964, 1963, 1962, 1961, 1960, 1957, 1956, 1955, 1954, 1952, 1951, 1950, 1949, 1948, 1947, 1946, 1945, 1944, 1942, 1940, 1939, 1938, 1937, 1936, 1935, 1934, 1933, 1932, 1931, 1930, 1929, 1928, 1927, 1926, 1925, 1924, 1923, 1921, 1920
819 E 80TH	2014, 2010, 2006, 2004, 2003, 2001, 2000, 1999, 1996, 1995, 1992, 1991, 1985, 1980, 1976, 1975, 1972, 1970, 1969, 1967, 1966, 1965, 1964, 1963, 1961, 1960, 1958, 1957, 1956, 1955, 1954, 1952, 1951, 1950, 1949, 1948, 1947, 1946, 1945, 1944, 1940, 1939, 1938, 1936, 1935, 1934, 1932, 1931, 1930, 1928, 1927, 1926, 1925, 1924, 1923, 1921, 1920
819 E 80TH ST	2014, 2010, 2004, 2003, 2001, 2000, 1999, 1996, 1995, 1992, 1991, 1990, 1986, 1985, 1981, 1980, 1976, 1975, 1972, 1971, 1970, 1969, 1966, 1965, 1964, 1963, 1962, 1961, 1960, 1957, 1956, 1955, 1954, 1952, 1951, 1950, 1949, 1948, 1947, 1946, 1945, 1944, 1942, 1940, 1939, 1938, 1937, 1936, 1935, 1934, 1933, 1932, 1931, 1930, 1929, 1928, 1927, 1926, 1925, 1924, 1923, 1921, 1920
819 E 80th St	2006, 2004, 2003, 2001, 2000, 1999, 1996, 1995, 1992, 1991, 1990, 1986, 1985, 1981, 1980, 1976, 1975, 1972, 1971, 1970, 1969, 1967, 1966, 1965, 1964, 1963, 1962, 1961, 1960, 1958, 1957, 1956, 1955, 1954, 1952, 1951, 1950, 1949, 1948, 1947, 1946, 1945, 1944, 1942, 1940, 1939, 1938, 1937, 1936, 1935, 1934, 1933, 1932, 1931, 1930, 1929, 1928, 1927, 1926, 1925, 1924, 1923, 1921, 1920
822 77TH ST E	2014, 2010, 2006, 2004, 2003, 2001, 2000, 1999, 1996, 1995, 1992, 1991, 1990, 1986, 1985, 1981, 1980, 1976, 1975, 1972, 1971, 1970, 1969, 1967, 1966, 1965, 1964, 1963, 1962, 1961, 1960, 1958, 1957, 1956, 1955, 1954, 1952, 1950, 1949, 1948, 1947, 1946, 1945, 1944, 1942, 1940, 1939, 1938, 1937, 1936, 1935, 1934, 1933, 1932, 1931, 1930, 1929, 1928, 1927, 1926, 1925, 1924, 1923, 1921, 1920

Address Researched	Address Not Identified in Research Source
822 79TH ST E	2014, 2010, 2006, 2004, 2003, 2001, 2000, 1999, 1996, 1995, 1992, 1991, 1990, 1986, 1985, 1981, 1980, 1976, 1975, 1972, 1971, 1970, 1969, 1967, 1966, 1965, 1964, 1963, 1962, 1961, 1960, 1958, 1957, 1956, 1955, 1954, 1952, 1950, 1949, 1948, 1947, 1946, 1945, 1944, 1942, 1940, 1939, 1938, 1937, 1936, 1935, 1934, 1933, 1932, 1931, 1930, 1929, 1928, 1927, 1926, 1925, 1924, 1923, 1921, 1920
822 80TH ST E	2014, 2010, 2006, 2004, 2003, 2001, 2000, 1999, 1996, 1995, 1992, 1991, 1990, 1986, 1985, 1981, 1980, 1976, 1975, 1972, 1971, 1970, 1969, 1967, 1966, 1965, 1964, 1963, 1962, 1961, 1960, 1958, 1957, 1956, 1955, 1954, 1952, 1950, 1949, 1948, 1947, 1946, 1945, 1944, 1942, 1940, 1939, 1938, 1937, 1936, 1935, 1934, 1933, 1932, 1931, 1930, 1929, 1928, 1927, 1926, 1925, 1924, 1923, 1921, 1920
822 E 77TH ST	2014, 2010, 2004, 2003, 2001, 2000, 1999, 1996, 1995, 1992, 1991, 1990, 1986, 1985, 1981, 1980, 1976, 1975, 1972, 1971, 1970, 1969, 1967, 1966, 1965, 1964, 1963, 1962, 1961, 1960, 1957, 1956, 1955, 1954, 1952, 1951, 1950, 1949, 1948, 1947, 1946, 1945, 1944, 1942, 1940, 1939, 1938, 1937, 1936, 1935, 1934, 1933, 1932, 1931, 1930, 1929, 1928, 1927, 1926, 1925, 1924, 1923, 1921, 1920
822 E 79TH	2014, 2010, 2006, 2004, 2003, 2001, 2000, 1999, 1996, 1995, 1992, 1991, 1985, 1980, 1976, 1975, 1972, 1970, 1969, 1967, 1966, 1965, 1964, 1963, 1961, 1960, 1958, 1957, 1956, 1955, 1954, 1952, 1951, 1950, 1949, 1948, 1947, 1946, 1945, 1944, 1940, 1939, 1938, 1936, 1935, 1934, 1932, 1931, 1930, 1928, 1927, 1926, 1925, 1924, 1923, 1921, 1920
822 E 79TH ST	2014, 2010, 2004, 2003, 2001, 2000, 1999, 1996, 1995, 1992, 1991, 1990, 1986, 1985, 1981, 1980, 1976, 1975, 1972, 1971, 1970, 1969, 1966, 1965, 1964, 1963, 1962, 1961, 1960, 1957, 1956, 1955, 1954, 1952, 1951, 1950, 1949, 1948, 1947, 1946, 1945, 1944, 1942, 1940, 1939, 1938, 1937, 1936, 1935, 1934, 1933, 1932, 1931, 1930, 1929, 1928, 1927, 1926, 1925, 1924, 1923, 1921, 1920
822 E 80TH	2014, 2010, 2006, 2004, 2003, 2001, 2000, 1999, 1996, 1995, 1992, 1991, 1985, 1980, 1976, 1975, 1972, 1970, 1969, 1967, 1966, 1965, 1964, 1963, 1961, 1960, 1958, 1957, 1956, 1955, 1954, 1952, 1951, 1950, 1949, 1948, 1947, 1946, 1945, 1944, 1940, 1939, 1938, 1936, 1935, 1934, 1932, 1931, 1930, 1928, 1927, 1926, 1925, 1924, 1923, 1921, 1920
822 E 80TH ST	2014, 2010, 2004, 2003, 2001, 2000, 1999, 1996, 1995, 1992, 1991, 1990, 1986, 1985, 1981, 1980, 1976, 1975, 1972, 1971, 1970, 1969, 1966, 1965, 1964, 1963, 1962, 1961, 1960, 1957, 1956, 1955, 1954, 1952, 1951, 1950, 1949, 1948, 1947, 1946, 1945, 1944, 1942, 1940, 1939, 1938, 1937, 1936, 1935, 1934, 1933, 1932, 1931, 1930, 1929, 1928, 1927, 1926, 1925, 1924, 1923, 1921, 1920
823 78TH ST E	2014, 2010, 2006, 2004, 2003, 2001, 2000, 1999, 1996, 1995, 1992, 1991, 1990, 1986, 1985, 1981, 1980, 1976, 1975, 1972, 1971, 1970, 1969, 1967, 1966, 1965, 1964, 1963, 1962, 1961, 1960, 1958, 1957, 1956, 1955, 1954, 1952, 1950, 1949, 1948, 1947, 1946, 1945, 1944, 1942, 1940, 1939, 1938, 1937, 1936, 1935, 1934, 1933, 1932, 1931, 1930, 1929, 1928, 1927, 1926, 1925, 1924, 1923, 1921, 1920
823 80TH ST E	2014, 2010, 2006, 2004, 2003, 2001, 2000, 1999, 1996, 1995, 1992, 1991, 1990, 1986, 1985, 1981, 1980, 1976, 1975, 1972, 1971, 1970, 1969, 1967, 1966, 1965, 1964, 1963, 1962, 1961, 1960, 1958, 1957, 1956, 1955, 1954, 1952, 1950, 1949, 1948, 1947, 1946, 1945, 1944, 1942, 1940, 1939, 1938, 1937, 1936, 1935, 1934, 1933, 1932, 1931, 1930, 1929, 1928, 1927, 1926, 1925, 1924, 1923, 1921, 1920
823 E 77TH ST	2014, 2010, 2004, 2003, 2001, 2000, 1999, 1996, 1995, 1992, 1991, 1990, 1986, 1985, 1981, 1980, 1976, 1975, 1972, 1971, 1970, 1969, 1967, 1966, 1965, 1964, 1963, 1962, 1961, 1960, 1958, 1957, 1956, 1955, 1954, 1952, 1951, 1950, 1949, 1948, 1947, 1946, 1945, 1944, 1942, 1940, 1939, 1938, 1937, 1936, 1935, 1934, 1933, 1932, 1931, 1930, 1929, 1928, 1927, 1926, 1925, 1924, 1923, 1921, 1920
823 E 78TH	2014, 2010, 2006, 2004, 2003, 2001, 2000, 1999, 1996, 1995, 1992, 1991, 1990, 1986, 1985, 1980, 1976, 1975, 1972, 1970, 1969, 1967, 1966, 1965, 1964, 1963, 1962, 1961, 1960, 1958, 1957, 1956, 1955, 1954, 1952, 1951, 1950, 1949, 1948, 1947, 1946, 1945, 1944, 1940, 1939, 1938, 1936, 1935, 1934, 1932, 1931, 1930, 1928, 1927, 1926, 1925, 1924, 1923, 1921, 1920

Address Researched	Address Not Identified in Research Source
823 E 78TH ST	2014, 2010, 2006, 2004, 2003, 2001, 2000, 1999, 1996, 1995, 1992, 1991, 1990, 1986, 1985, 1981, 1980, 1976, 1975, 1972, 1971, 1970, 1969, 1966, 1965, 1964, 1963, 1962, 1961, 1960, 1957, 1956, 1955, 1954, 1952, 1951, 1950, 1949, 1948, 1947, 1946, 1945, 1944, 1942, 1940, 1939, 1938, 1937, 1936, 1935, 1934, 1933, 1932, 1931, 1930, 1929, 1928, 1927, 1926, 1925, 1924, 1923, 1921, 1920
823 E 80TH ST	2014, 2010, 2004, 2003, 2001, 2000, 1999, 1996, 1995, 1992, 1991, 1990, 1986, 1985, 1981, 1980, 1976, 1975, 1972, 1971, 1970, 1969, 1967, 1966, 1965, 1964, 1963, 1962, 1961, 1960, 1958, 1957, 1956, 1955, 1954, 1952, 1951, 1950, 1949, 1948, 1947, 1946, 1945, 1944, 1942, 1940, 1939, 1938, 1937, 1936, 1935, 1934, 1933, 1932, 1931, 1930, 1929, 1928, 1927, 1926, 1925, 1924, 1923, 1921, 1920
823 E 80th St	2014, 2006, 2004, 2003, 2001, 2000, 1999, 1996, 1995, 1992, 1991, 1990, 1986, 1985, 1981, 1980, 1976, 1975, 1972, 1971, 1970, 1969, 1967, 1966, 1965, 1964, 1963, 1962, 1961, 1960, 1958, 1957, 1956, 1955, 1954, 1952, 1951, 1950, 1949, 1948, 1947, 1946, 1945, 1944, 1942, 1940, 1939, 1938, 1937, 1936, 1935, 1934, 1933, 1932, 1931, 1930, 1929, 1928, 1927, 1926, 1925, 1924, 1923, 1921, 1920
824 E 79TH	2014, 2010, 2006, 2004, 2003, 2001, 2000, 1999, 1996, 1995, 1992, 1991, 1990, 1985, 1981, 1980, 1976, 1975, 1972, 1971, 1970, 1969, 1967, 1966, 1965, 1964, 1963, 1961, 1960, 1958, 1957, 1956, 1955, 1954, 1952, 1951, 1950, 1949, 1948, 1947, 1946, 1945, 1944, 1942, 1940, 1939, 1938, 1936, 1935, 1934, 1932, 1931, 1930, 1929, 1928, 1927, 1926, 1925, 1924, 1923, 1921, 1920
824 E 79TH ST	2014, 2010, 2004, 2003, 2001, 2000, 1999, 1996, 1995, 1992, 1991, 1990, 1986, 1985, 1981, 1980, 1976, 1975, 1972, 1971, 1970, 1969, 1967, 1966, 1965, 1964, 1963, 1962, 1961, 1960, 1958, 1957, 1956, 1955, 1954, 1952, 1951, 1950, 1949, 1948, 1947, 1946, 1945, 1944, 1942, 1940, 1939, 1938, 1937, 1936, 1935, 1934, 1933, 1932, 1931, 1930, 1929, 1928, 1927, 1926, 1925, 1924, 1923, 1921, 1920
825 78TH ST E	2014, 2010, 2006, 2004, 2003, 2001, 2000, 1999, 1996, 1995, 1992, 1991, 1990, 1986, 1985, 1981, 1980, 1976, 1975, 1972, 1971, 1970, 1969, 1967, 1966, 1965, 1964, 1963, 1962, 1961, 1960, 1958, 1957, 1956, 1955, 1954, 1952, 1950, 1949, 1948, 1947, 1946, 1945, 1944, 1942, 1940, 1939, 1938, 1937, 1936, 1935, 1934, 1933, 1932, 1931, 1930, 1929, 1928, 1927, 1926, 1925, 1924, 1923, 1921, 1920
825 E 78TH	2014, 2010, 2006, 2004, 2003, 2001, 2000, 1999, 1996, 1995, 1992, 1991, 1990, 1985, 1980, 1976, 1975, 1972, 1970, 1969, 1967, 1966, 1965, 1964, 1963, 1961, 1960, 1958, 1957, 1956, 1955, 1954, 1952, 1951, 1950, 1949, 1948, 1947, 1946, 1945, 1944, 1940, 1939, 1938, 1936, 1935, 1934, 1932, 1931, 1930, 1929, 1928, 1927, 1926, 1925, 1924, 1923, 1921, 1920
825 E 78TH ST	2014, 2010, 2006, 2004, 2003, 2001, 2000, 1999, 1996, 1995, 1992, 1991, 1990, 1986, 1985, 1981, 1980, 1976, 1975, 1972, 1971, 1970, 1969, 1966, 1965, 1964, 1963, 1962, 1961, 1960, 1957, 1956, 1955, 1954, 1952, 1951, 1950, 1949, 1948, 1947, 1946, 1945, 1944, 1942, 1940, 1939, 1938, 1937, 1936, 1935, 1934, 1933, 1932, 1931, 1930, 1929, 1928, 1927, 1926, 1925, 1924, 1923, 1921, 1920
826 1/2 E 79TH	2014, 2010, 2006, 2004, 2003, 2001, 2000, 1999, 1996, 1995, 1992, 1991, 1986, 1985, 1981, 1980, 1976, 1975, 1972, 1971, 1970, 1969, 1967, 1966, 1965, 1964, 1963, 1962, 1961, 1960, 1958, 1957, 1956, 1955, 1954, 1952, 1951, 1950, 1949, 1948, 1947, 1946, 1945, 1944, 1942, 1940, 1939, 1938, 1937, 1936, 1935, 1934, 1933, 1932, 1931, 1930, 1929, 1928, 1927, 1926, 1925, 1924, 1923, 1921, 1920
826 77TH ST E	2014, 2010, 2006, 2004, 2003, 2001, 2000, 1999, 1996, 1995, 1992, 1991, 1990, 1986, 1985, 1981, 1980, 1976, 1975, 1972, 1971, 1970, 1969, 1967, 1966, 1965, 1964, 1963, 1962, 1961, 1960, 1958, 1957, 1956, 1955, 1954, 1952, 1950, 1949, 1948, 1947, 1946, 1945, 1944, 1942, 1940, 1939, 1938, 1937, 1936, 1935, 1934, 1933, 1932, 1931, 1930, 1929, 1928, 1927, 1926, 1925, 1924, 1923, 1921, 1920
826 79TH ST E	2014, 2010, 2006, 2004, 2003, 2001, 2000, 1999, 1996, 1995, 1992, 1991, 1990, 1986, 1985, 1981, 1980, 1976, 1975, 1972, 1971, 1970, 1969, 1967, 1966, 1965, 1964, 1963, 1962, 1961, 1960, 1958, 1957, 1956, 1955, 1954, 1952, 1950, 1949, 1948, 1947, 1946, 1945, 1944, 1942, 1940, 1939, 1938, 1937, 1936, 1935, 1934, 1933, 1932, 1931, 1930, 1929, 1928, 1927, 1926, 1925, 1924, 1923, 1921, 1920

Address Researched	Address Not Identified in Research Source
826 80TH ST E	2014, 2010, 2006, 2004, 2003, 2001, 2000, 1999, 1996, 1995, 1992, 1991, 1990, 1986, 1985, 1981, 1980, 1976, 1975, 1972, 1971, 1970, 1969, 1967, 1966, 1965, 1964, 1963, 1962, 1961, 1960, 1958, 1957, 1956, 1955, 1954, 1952, 1950, 1949, 1948, 1947, 1946, 1945, 1944, 1942, 1940, 1939, 1938, 1937, 1936, 1935, 1934, 1933, 1932, 1931, 1930, 1929, 1928, 1927, 1926, 1925, 1924, 1923, 1921, 1920
826 E 77TH	2014, 2010, 2006, 2004, 2003, 2001, 2000, 1999, 1996, 1995, 1992, 1991, 1990, 1986, 1985, 1980, 1976, 1975, 1972, 1970, 1969, 1967, 1966, 1965, 1964, 1963, 1962, 1961, 1960, 1958, 1957, 1956, 1955, 1954, 1952, 1951, 1950, 1949, 1948, 1947, 1946, 1945, 1944, 1942, 1940, 1939, 1938, 1936, 1935, 1934, 1932, 1931, 1930, 1928, 1927, 1926, 1925, 1924, 1923, 1921, 1920
826 E 77TH ST	2014, 2010, 2004, 2003, 2001, 2000, 1999, 1996, 1995, 1992, 1991, 1990, 1986, 1985, 1981, 1980, 1976, 1975, 1972, 1971, 1970, 1969, 1967, 1966, 1965, 1964, 1963, 1962, 1961, 1960, 1957, 1956, 1955, 1954, 1952, 1951, 1950, 1949, 1948, 1947, 1946, 1945, 1944, 1942, 1940, 1939, 1938, 1937, 1936, 1935, 1934, 1933, 1932, 1931, 1930, 1929, 1928, 1927, 1926, 1925, 1924, 1923, 1921, 1920
826 E 79TH	2014, 2010, 2006, 2004, 2003, 2001, 2000, 1999, 1996, 1995, 1992, 1991, 1990, 1986, 1985, 1980, 1976, 1975, 1972, 1971, 1970, 1969, 1967, 1966, 1965, 1964, 1963, 1961, 1960, 1958, 1957, 1956, 1955, 1954, 1952, 1951, 1950, 1949, 1948, 1947, 1946, 1945, 1944, 1940, 1939, 1938, 1936, 1935, 1934, 1932, 1931, 1930, 1929, 1928, 1927, 1926, 1925, 1924, 1923, 1921, 1920
826 E 79TH ST	2014, 2010, 2004, 2003, 2001, 2000, 1999, 1996, 1995, 1992, 1991, 1990, 1986, 1985, 1981, 1980, 1976, 1975, 1972, 1971, 1970, 1969, 1966, 1965, 1964, 1963, 1962, 1961, 1960, 1957, 1956, 1955, 1954, 1952, 1951, 1950, 1949, 1948, 1947, 1946, 1945, 1944, 1942, 1940, 1939, 1938, 1937, 1936, 1935, 1934, 1933, 1932, 1931, 1930, 1929, 1928, 1927, 1926, 1925, 1924, 1923, 1921, 1920
826 E 80TH	2014, 2010, 2006, 2004, 2003, 2001, 2000, 1999, 1996, 1995, 1992, 1991, 1990, 1985, 1981, 1980, 1976, 1975, 1972, 1971, 1970, 1969, 1967, 1966, 1965, 1964, 1963, 1962, 1961, 1960, 1958, 1957, 1956, 1955, 1954, 1952, 1951, 1950, 1949, 1948, 1947, 1946, 1945, 1944, 1940, 1939, 1938, 1936, 1935, 1934, 1932, 1931, 1930, 1928, 1927, 1926, 1925, 1924, 1923, 1921, 1920
826 E 80TH ST	2014, 2010, 2004, 2003, 2001, 2000, 1999, 1996, 1995, 1992, 1991, 1990, 1986, 1985, 1981, 1980, 1976, 1975, 1972, 1971, 1970, 1969, 1967, 1966, 1965, 1964, 1963, 1962, 1961, 1960, 1958, 1957, 1956, 1955, 1954, 1952, 1951, 1950, 1949, 1948, 1947, 1946, 1945, 1944, 1942, 1940, 1939, 1938, 1937, 1936, 1935, 1934, 1933, 1932, 1931, 1930, 1929, 1928, 1927, 1926, 1925, 1924, 1923, 1921, 1920
827 77TH ST E	2014, 2010, 2006, 2004, 2003, 2001, 2000, 1999, 1996, 1995, 1992, 1991, 1990, 1986, 1985, 1981, 1980, 1976, 1975, 1972, 1971, 1970, 1969, 1967, 1966, 1965, 1964, 1963, 1962, 1961, 1960, 1958, 1957, 1956, 1955, 1954, 1952, 1950, 1949, 1948, 1947, 1946, 1945, 1944, 1942, 1940, 1939, 1938, 1937, 1936, 1935, 1934, 1933, 1932, 1931, 1930, 1929, 1928, 1927, 1926, 1925, 1924, 1923, 1921, 1920
827 78TH ST E	2014, 2010, 2006, 2004, 2003, 2001, 2000, 1999, 1996, 1995, 1992, 1991, 1990, 1986, 1985, 1981, 1980, 1976, 1975, 1972, 1971, 1970, 1969, 1967, 1966, 1965, 1964, 1963, 1962, 1961, 1960, 1958, 1957, 1956, 1955, 1954, 1952, 1950, 1949, 1948, 1947, 1946, 1945, 1944, 1942, 1940, 1939, 1938, 1937, 1936, 1935, 1934, 1933, 1932, 1931, 1930, 1929, 1928, 1927, 1926, 1925, 1924, 1923, 1921, 1920
827 80TH ST E	2014, 2010, 2006, 2004, 2003, 2001, 2000, 1999, 1996, 1995, 1992, 1991, 1990, 1986, 1985, 1981, 1980, 1976, 1975, 1972, 1971, 1970, 1969, 1967, 1966, 1965, 1964, 1963, 1962, 1961, 1960, 1958, 1957, 1956, 1955, 1954, 1952, 1950, 1949, 1948, 1947, 1946, 1945, 1944, 1942, 1940, 1939, 1938, 1937, 1936, 1935, 1934, 1933, 1932, 1931, 1930, 1929, 1928, 1927, 1926, 1925, 1924, 1923, 1921, 1920
827 E 77TH ST	2014, 2010, 2004, 2003, 2001, 2000, 1999, 1996, 1995, 1992, 1991, 1990, 1986, 1985, 1981, 1980, 1976, 1975, 1972, 1971, 1970, 1969, 1966, 1965, 1964, 1963, 1962, 1961, 1960, 1957, 1956, 1955, 1954, 1952, 1951, 1950, 1949, 1948, 1947, 1946, 1945, 1944, 1942, 1940, 1939, 1938, 1937, 1936, 1935, 1934, 1933, 1932, 1931, 1930, 1929, 1928, 1927, 1926, 1925, 1924, 1923, 1921, 1920

Address Researched	Address Not Identified in Research Source
827 E 77th St	2006, 2004, 2003, 2001, 2000, 1999, 1996, 1995, 1992, 1991, 1990, 1986, 1985, 1981, 1980, 1976, 1975, 1972, 1971, 1970, 1969, 1967, 1966, 1965, 1964, 1963, 1962, 1961, 1960, 1958, 1957, 1956, 1955, 1954, 1952, 1951, 1950, 1949, 1948, 1947, 1946, 1945, 1944, 1942, 1940, 1939, 1938, 1937, 1936, 1935, 1934, 1933, 1932, 1931, 1930, 1929, 1928, 1927, 1926, 1925, 1924, 1923, 1921, 1920
827 E 78TH	2014, 2010, 2006, 2004, 2003, 2001, 2000, 1999, 1996, 1995, 1992, 1991, 1990, 1986, 1985, 1980, 1976, 1975, 1972, 1970, 1969, 1967, 1966, 1965, 1964, 1963, 1961, 1960, 1958, 1957, 1956, 1955, 1954, 1952, 1951, 1950, 1949, 1948, 1947, 1946, 1945, 1944, 1940, 1939, 1938, 1936, 1935, 1934, 1932, 1931, 1930, 1928, 1927, 1926, 1925, 1924, 1923, 1921, 1920
827 E 78TH ST	2014, 2010, 2004, 2003, 2001, 2000, 1999, 1996, 1995, 1992, 1991, 1990, 1986, 1985, 1981, 1980, 1976, 1975, 1972, 1971, 1970, 1969, 1966, 1965, 1964, 1963, 1962, 1961, 1960, 1957, 1956, 1955, 1954, 1952, 1951, 1950, 1949, 1948, 1947, 1946, 1945, 1944, 1942, 1940, 1939, 1938, 1937, 1936, 1935, 1934, 1933, 1932, 1931, 1930, 1929, 1928, 1927, 1926, 1925, 1924, 1923, 1921, 1920
827 E 80TH	2014, 2010, 2006, 2004, 2003, 2001, 2000, 1999, 1996, 1995, 1992, 1991, 1985, 1980, 1976, 1975, 1972, 1970, 1969, 1967, 1966, 1965, 1964, 1963, 1961, 1960, 1958, 1957, 1956, 1955, 1954, 1952, 1951, 1950, 1949, 1948, 1947, 1946, 1945, 1944, 1940, 1939, 1938, 1936, 1935, 1934, 1932, 1931, 1930, 1928, 1927, 1926, 1925, 1924, 1923, 1921, 1920
827 E 80TH ST	2014, 2010, 2004, 2003, 2001, 2000, 1999, 1996, 1995, 1992, 1991, 1990, 1986, 1985, 1981, 1980, 1976, 1975, 1972, 1971, 1970, 1969, 1966, 1965, 1964, 1963, 1962, 1961, 1960, 1957, 1956, 1955, 1954, 1952, 1951, 1950, 1949, 1948, 1947, 1946, 1945, 1944, 1942, 1940, 1939, 1938, 1937, 1936, 1935, 1934, 1933, 1932, 1931, 1930, 1929, 1928, 1927, 1926, 1925, 1924, 1923, 1921, 1920
827 E 80th St	2006, 2004, 2003, 2001, 2000, 1999, 1996, 1995, 1992, 1991, 1990, 1986, 1985, 1981, 1980, 1976, 1975, 1972, 1971, 1970, 1969, 1967, 1966, 1965, 1964, 1963, 1962, 1961, 1960, 1958, 1957, 1956, 1955, 1954, 1952, 1951, 1950, 1949, 1948, 1947, 1946, 1945, 1944, 1942, 1940, 1939, 1938, 1937, 1936, 1935, 1934, 1933, 1932, 1931, 1930, 1929, 1928, 1927, 1926, 1925, 1924, 1923, 1921, 1920
828 E 79TH	2014, 2010, 2006, 2004, 2003, 2001, 2000, 1999, 1996, 1995, 1992, 1991, 1985, 1980, 1976, 1975, 1972, 1970, 1969, 1967, 1966, 1965, 1964, 1963, 1961, 1960, 1958, 1957, 1956, 1955, 1954, 1952, 1951, 1950, 1949, 1948, 1947, 1946, 1945, 1944, 1940, 1939, 1938, 1936, 1935, 1934, 1932, 1931, 1930, 1929, 1928, 1927, 1926, 1925, 1924, 1923, 1921, 1920
828 E 79TH ST	2014, 2010, 2004, 2003, 2001, 2000, 1999, 1996, 1995, 1992, 1991, 1990, 1986, 1985, 1981, 1980, 1976, 1975, 1972, 1971, 1970, 1969, 1967, 1966, 1965, 1964, 1963, 1962, 1961, 1960, 1957, 1956, 1955, 1954, 1952, 1951, 1950, 1949, 1948, 1947, 1946, 1945, 1944, 1942, 1940, 1939, 1938, 1937, 1936, 1935, 1934, 1933, 1932, 1931, 1930, 1929, 1928, 1927, 1926, 1925, 1924, 1923, 1921, 1920
830 77TH ST E	2014, 2010, 2006, 2004, 2003, 2001, 2000, 1999, 1996, 1995, 1992, 1991, 1990, 1986, 1985, 1981, 1980, 1976, 1975, 1972, 1971, 1970, 1969, 1967, 1966, 1965, 1964, 1963, 1962, 1961, 1960, 1958, 1957, 1956, 1955, 1954, 1952, 1950, 1949, 1948, 1947, 1946, 1945, 1944, 1942, 1940, 1939, 1938, 1937, 1936, 1935, 1934, 1933, 1932, 1931, 1930, 1929, 1928, 1927, 1926, 1925, 1924, 1923, 1921, 1920
830 E 77TH	2014, 2010, 2006, 2004, 2003, 2001, 2000, 1999, 1996, 1995, 1992, 1991, 1985, 1981, 1980, 1976, 1975, 1972, 1971, 1970, 1969, 1967, 1966, 1965, 1964, 1963, 1962, 1961, 1960, 1958, 1957, 1956, 1955, 1954, 1952, 1951, 1950, 1949, 1948, 1947, 1946, 1945, 1944, 1940, 1939, 1938, 1936, 1935, 1934, 1932, 1931, 1930, 1928, 1927, 1926, 1925, 1924, 1923, 1921, 1920
830 E 77TH ST	2014, 2010, 2004, 2003, 2001, 2000, 1999, 1996, 1995, 1992, 1991, 1990, 1986, 1985, 1981, 1980, 1976, 1975, 1972, 1971, 1970, 1969, 1967, 1966, 1965, 1964, 1963, 1962, 1961, 1960, 1957, 1956, 1955, 1954, 1952, 1951, 1950, 1949, 1948, 1947, 1946, 1945, 1944, 1942, 1940, 1939, 1938, 1937, 1936, 1935, 1934, 1933, 1932, 1931, 1930, 1929, 1928, 1927, 1926, 1925, 1924, 1923, 1921, 1920

Address Researched	Address Not Identified in Research Source
830 E 79TH	2014, 2010, 2006, 2004, 2003, 2001, 2000, 1999, 1996, 1995, 1992, 1991, 1990, 1986, 1985, 1980, 1976, 1975, 1972, 1971, 1970, 1969, 1967, 1966, 1965, 1964, 1963, 1961, 1960, 1958, 1957, 1956, 1955, 1954, 1952, 1951, 1950, 1949, 1948, 1947, 1946, 1945, 1944, 1942, 1940, 1939, 1938, 1937, 1936, 1935, 1934, 1933, 1932, 1931, 1930, 1929, 1928, 1927, 1926, 1925, 1924, 1923, 1921, 1920
830 E 79TH ST	2014, 2010, 2004, 2003, 2001, 2000, 1999, 1996, 1995, 1992, 1991, 1990, 1986, 1985, 1981, 1980, 1976, 1975, 1972, 1971, 1970, 1969, 1966, 1965, 1964, 1963, 1962, 1961, 1960, 1957, 1956, 1955, 1954, 1952, 1951, 1950, 1949, 1948, 1947, 1946, 1945, 1944, 1942, 1940, 1939, 1938, 1937, 1936, 1935, 1934, 1933, 1932, 1931, 1930, 1929, 1928, 1927, 1926, 1925, 1924, 1923, 1921, 1920
830 E 80TH	2014, 2010, 2006, 2004, 2003, 2001, 2000, 1999, 1996, 1995, 1992, 1991, 1990, 1986, 1985, 1980, 1976, 1975, 1972, 1970, 1969, 1967, 1966, 1965, 1964, 1963, 1961, 1960, 1958, 1957, 1956, 1955, 1954, 1952, 1951, 1950, 1949, 1948, 1947, 1946, 1945, 1944, 1940, 1939, 1938, 1936, 1935, 1934, 1932, 1931, 1930, 1928, 1927, 1926, 1925, 1924, 1923, 1921, 1920
830 E 80TH ST	2014, 2010, 2004, 2003, 2001, 2000, 1999, 1996, 1995, 1992, 1991, 1990, 1986, 1985, 1981, 1980, 1976, 1975, 1972, 1971, 1970, 1969, 1966, 1965, 1964, 1963, 1962, 1961, 1960, 1957, 1956, 1955, 1954, 1952, 1951, 1950, 1949, 1948, 1947, 1946, 1945, 1944, 1942, 1940, 1939, 1938, 1937, 1936, 1935, 1934, 1933, 1932, 1931, 1930, 1929, 1928, 1927, 1926, 1925, 1924, 1923, 1921, 1920
831 80TH ST E	2014, 2010, 2006, 2004, 2003, 2001, 2000, 1999, 1996, 1995, 1992, 1991, 1990, 1986, 1985, 1981, 1980, 1976, 1975, 1972, 1971, 1970, 1969, 1967, 1966, 1965, 1964, 1963, 1962, 1961, 1960, 1958, 1957, 1956, 1955, 1954, 1952, 1950, 1949, 1948, 1947, 1946, 1945, 1944, 1942, 1940, 1939, 1938, 1937, 1936, 1935, 1934, 1933, 1932, 1931, 1930, 1929, 1928, 1927, 1926, 1925, 1924, 1923, 1921, 1920
831 E 77TH ST	2014, 2010, 2004, 2003, 2001, 2000, 1999, 1996, 1995, 1992, 1991, 1990, 1986, 1985, 1981, 1980, 1976, 1975, 1972, 1971, 1970, 1969, 1966, 1965, 1964, 1963, 1962, 1961, 1960, 1958, 1957, 1956, 1955, 1954, 1952, 1951, 1950, 1949, 1948, 1947, 1946, 1945, 1944, 1942, 1940, 1939, 1938, 1937, 1936, 1935, 1934, 1933, 1932, 1931, 1930, 1929, 1928, 1927, 1926, 1925, 1924, 1923, 1921, 1920
831 E 78TH	2014, 2010, 2006, 2004, 2003, 2001, 2000, 1999, 1996, 1995, 1992, 1991, 1985, 1980, 1976, 1975, 1972, 1970, 1969, 1967, 1966, 1965, 1964, 1963, 1961, 1960, 1958, 1957, 1956, 1955, 1954, 1952, 1951, 1950, 1949, 1948, 1947, 1946, 1945, 1944, 1940, 1939, 1938, 1936, 1935, 1934, 1932, 1931, 1930, 1928, 1927, 1926, 1925, 1924, 1923, 1921, 1920
859 E 77TH	2014, 2010, 2006, 2004, 2003, 2001, 2000, 1999, 1996, 1995, 1992, 1991, 1985, 1980, 1976, 1975, 1972, 1971, 1970, 1969, 1967, 1966, 1965, 1964, 1963, 1961, 1960, 1958, 1957, 1956, 1955, 1954, 1952, 1951, 1950, 1949, 1948, 1947, 1946, 1945, 1944, 1940, 1939, 1938, 1936, 1935, 1934, 1932, 1931, 1930, 1928, 1927, 1926, 1925, 1924, 1923, 1921, 1920
831 E 78TH ST	2014, 2010, 2004, 2003, 2001, 2000, 1999, 1996, 1995, 1992, 1991, 1990, 1986, 1985, 1981, 1980, 1976, 1975, 1972, 1971, 1970, 1969, 1966, 1965, 1964, 1963, 1962, 1961, 1960, 1957, 1956, 1955, 1954, 1952, 1951, 1950, 1949, 1948, 1947, 1946, 1945, 1944, 1942, 1940, 1939, 1938, 1937, 1936, 1935, 1934, 1933, 1932, 1931, 1930, 1929, 1928, 1927, 1926, 1925, 1924, 1923, 1921, 1920
831 E 80TH PL	2014, 2010, 2006, 2004, 2003, 2001, 2000, 1999, 1996, 1995, 1992, 1991, 1990, 1986, 1985, 1980, 1976, 1975, 1972, 1971, 1970, 1969, 1967, 1966, 1965, 1964, 1963, 1962, 1961, 1960, 1958, 1957, 1956, 1955, 1954, 1952, 1951, 1950, 1949, 1948, 1947, 1946, 1945, 1944, 1942, 1940, 1939, 1938, 1937, 1936, 1935, 1934, 1933, 1932, 1931, 1930, 1929, 1928, 1927, 1926, 1925, 1924, 1923, 1921, 1920
831 E 80TH ST	2014, 2010, 2004, 2003, 2001, 2000, 1999, 1996, 1995, 1992, 1991, 1990, 1986, 1985, 1981, 1980, 1976, 1975, 1972, 1971, 1970, 1969, 1967, 1966, 1965, 1964, 1963, 1962, 1961, 1960, 1958, 1957, 1956, 1955, 1954, 1952, 1951, 1950, 1949, 1948, 1947, 1946, 1945, 1944, 1942, 1940, 1939, 1938, 1937, 1936, 1935, 1934, 1933, 1932, 1931, 1930, 1929, 1928, 1927, 1926, 1925, 1924, 1923, 1921, 1920

Address Researched	Address Not Identified in Research Source
832 1/2 E 79TH	2014, 2010, 2006, 2004, 2003, 2001, 2000, 1999, 1996, 1995, 1992, 1991, 1986, 1985, 1981, 1980, 1976, 1975, 1972, 1971, 1970, 1969, 1967, 1966, 1965, 1964, 1963, 1962, 1961, 1960, 1958, 1957, 1956, 1955, 1954, 1952, 1951, 1950, 1949, 1948, 1947, 1946, 1945, 1944, 1942, 1940, 1939, 1938, 1937, 1936, 1935, 1934, 1933, 1932, 1931, 1930, 1929, 1928, 1927, 1926, 1925, 1924, 1923, 1921, 1920
832 80TH ST E	2014, 2010, 2006, 2004, 2003, 2001, 2000, 1999, 1996, 1995, 1992, 1991, 1990, 1986, 1985, 1981, 1980, 1976, 1975, 1972, 1971, 1970, 1969, 1967, 1966, 1965, 1964, 1963, 1962, 1961, 1960, 1958, 1957, 1956, 1955, 1954, 1952, 1950, 1949, 1948, 1947, 1946, 1945, 1944, 1942, 1940, 1939, 1938, 1937, 1936, 1935, 1934, 1933, 1932, 1931, 1930, 1929, 1928, 1927, 1926, 1925, 1924, 1923, 1921, 1920
832 E 79TH	2014, 2010, 2006, 2004, 2003, 2001, 2000, 1999, 1996, 1995, 1992, 1991, 1990, 1986, 1985, 1980, 1976, 1975, 1972, 1971, 1970, 1969, 1967, 1966, 1965, 1964, 1963, 1962, 1961, 1960, 1958, 1957, 1956, 1955, 1954, 1952, 1951, 1950, 1949, 1948, 1947, 1946, 1945, 1944, 1942, 1940, 1939, 1938, 1937, 1936, 1935, 1934, 1933, 1932, 1931, 1930, 1929, 1928, 1927, 1926, 1925, 1924, 1923, 1921, 1920
832 E 79TH ST	2014, 2010, 2004, 2003, 2001, 2000, 1999, 1996, 1995, 1992, 1991, 1990, 1986, 1985, 1981, 1980, 1976, 1975, 1972, 1971, 1970, 1969, 1966, 1965, 1964, 1963, 1962, 1961, 1960, 1958, 1957, 1956, 1955, 1954, 1952, 1951, 1950, 1949, 1948, 1947, 1946, 1945, 1944, 1942, 1940, 1939, 1938, 1937, 1936, 1935, 1934, 1933, 1932, 1931, 1930, 1929, 1928, 1927, 1926, 1925, 1924, 1923, 1921, 1920
832 E 80TH ST	2014, 2010, 2004, 2003, 2001, 2000, 1999, 1996, 1995, 1992, 1991, 1990, 1986, 1985, 1981, 1980, 1976, 1975, 1972, 1971, 1970, 1969, 1967, 1966, 1965, 1964, 1963, 1962, 1961, 1960, 1957, 1956, 1955, 1954, 1952, 1951, 1950, 1949, 1948, 1947, 1946, 1945, 1944, 1942, 1940, 1939, 1938, 1937, 1936, 1935, 1934, 1933, 1932, 1931, 1930, 1929, 1928, 1927, 1926, 1925, 1924, 1923, 1921, 1920
833 77TH ST E	2014, 2010, 2006, 2004, 2003, 2001, 2000, 1999, 1996, 1995, 1992, 1991, 1990, 1986, 1985, 1981, 1980, 1976, 1975, 1972, 1971, 1970, 1969, 1967, 1966, 1965, 1964, 1963, 1962, 1961, 1960, 1958, 1957, 1956, 1955, 1954, 1952, 1950, 1949, 1948, 1947, 1946, 1945, 1944, 1942, 1940, 1939, 1938, 1937, 1936, 1935, 1934, 1933, 1932, 1931, 1930, 1929, 1928, 1927, 1926, 1925, 1924, 1923, 1921, 1920
833 E 77TH ST	2014, 2010, 2006, 2004, 2003, 2001, 2000, 1999, 1996, 1995, 1992, 1991, 1990, 1986, 1985, 1981, 1980, 1976, 1975, 1972, 1971, 1970, 1969, 1967, 1966, 1965, 1964, 1963, 1962, 1961, 1960, 1957, 1956, 1955, 1954, 1952, 1951, 1950, 1949, 1948, 1947, 1946, 1945, 1944, 1942, 1940, 1939, 1938, 1937, 1936, 1935, 1934, 1933, 1932, 1931, 1930, 1929, 1928, 1927, 1926, 1925, 1924, 1923, 1921, 1920
833 E 78TH ST	2014, 2010, 2004, 2003, 2001, 2000, 1999, 1996, 1995, 1992, 1991, 1990, 1986, 1985, 1981, 1980, 1976, 1975, 1972, 1971, 1970, 1969, 1967, 1966, 1965, 1964, 1963, 1962, 1961, 1960, 1958, 1957, 1956, 1955, 1954, 1952, 1951, 1950, 1949, 1948, 1947, 1946, 1945, 1944, 1942, 1940, 1939, 1938, 1937, 1936, 1935, 1934, 1933, 1932, 1931, 1930, 1929, 1928, 1927, 1926, 1925, 1924, 1923, 1921, 1920
834 77TH ST E	2014, 2010, 2006, 2004, 2003, 2001, 2000, 1999, 1996, 1995, 1992, 1991, 1990, 1986, 1985, 1981, 1980, 1976, 1975, 1972, 1971, 1970, 1969, 1967, 1966, 1965, 1964, 1963, 1962, 1961, 1960, 1958, 1957, 1956, 1955, 1954, 1952, 1950, 1949, 1948, 1947, 1946, 1945, 1944, 1942, 1940, 1939, 1938, 1937, 1936, 1935, 1934, 1933, 1932, 1931, 1930, 1929, 1928, 1927, 1926, 1925, 1924, 1923, 1921, 1920
834 80TH ST E	2014, 2010, 2006, 2004, 2003, 2001, 2000, 1999, 1996, 1995, 1992, 1991, 1990, 1986, 1985, 1981, 1980, 1976, 1975, 1972, 1971, 1970, 1969, 1967, 1966, 1965, 1964, 1963, 1962, 1961, 1960, 1958, 1957, 1956, 1955, 1954, 1952, 1950, 1949, 1948, 1947, 1946, 1945, 1944, 1942, 1940, 1939, 1938, 1937, 1936, 1935, 1934, 1933, 1932, 1931, 1930, 1929, 1928, 1927, 1926, 1925, 1924, 1923, 1921, 1920
834 E 77TH ST	2014, 2010, 2004, 2003, 2001, 2000, 1999, 1996, 1995, 1992, 1991, 1990, 1986, 1985, 1981, 1980, 1976, 1975, 1972, 1971, 1970, 1969, 1967, 1966, 1965, 1964, 1963, 1962, 1961, 1960, 1957, 1956, 1955, 1954, 1952, 1951, 1950, 1949, 1948, 1947, 1946, 1945, 1944, 1942, 1940, 1939, 1938, 1937, 1936, 1935, 1934, 1933, 1932, 1931, 1930, 1929, 1928, 1927, 1926, 1925, 1924, 1923, 1921, 1920

Address Researched	Address Not Identified in Research Source
834 E 80TH ST	2014, 2010, 2004, 2003, 2001, 2000, 1999, 1996, 1995, 1992, 1991, 1990, 1986, 1985, 1981, 1980, 1976, 1975, 1972, 1971, 1970, 1969, 1966, 1965, 1964, 1963, 1962, 1961, 1960, 1958, 1957, 1956, 1955, 1954, 1952, 1951, 1950, 1949, 1948, 1947, 1946, 1945, 1944, 1942, 1940, 1939, 1938, 1937, 1936, 1935, 1934, 1933, 1932, 1931, 1930, 1929, 1928, 1927, 1926, 1925, 1924, 1923, 1921, 1920
835 77TH ST E	2014, 2010, 2006, 2004, 2003, 2001, 2000, 1999, 1996, 1995, 1992, 1991, 1990, 1986, 1985, 1981, 1980, 1976, 1975, 1972, 1971, 1970, 1969, 1967, 1966, 1965, 1964, 1963, 1962, 1961, 1960, 1958, 1957, 1956, 1955, 1954, 1952, 1950, 1949, 1948, 1947, 1946, 1945, 1944, 1942, 1940, 1939, 1938, 1937, 1936, 1935, 1934, 1933, 1932, 1931, 1930, 1929, 1928, 1927, 1926, 1925, 1924, 1923, 1921, 1920
835 78TH ST E	2014, 2010, 2006, 2004, 2003, 2001, 2000, 1999, 1996, 1995, 1992, 1991, 1990, 1986, 1985, 1981, 1980, 1976, 1975, 1972, 1971, 1970, 1969, 1967, 1966, 1965, 1964, 1963, 1962, 1961, 1960, 1958, 1957, 1956, 1955, 1954, 1952, 1950, 1949, 1948, 1947, 1946, 1945, 1944, 1942, 1940, 1939, 1938, 1937, 1936, 1935, 1934, 1933, 1932, 1931, 1930, 1929, 1928, 1927, 1926, 1925, 1924, 1923, 1921, 1920
835 80TH ST E	2014, 2010, 2006, 2004, 2003, 2001, 2000, 1999, 1996, 1995, 1992, 1991, 1990, 1986, 1985, 1981, 1980, 1976, 1975, 1972, 1971, 1970, 1969, 1967, 1966, 1965, 1964, 1963, 1962, 1961, 1960, 1958, 1957, 1956, 1955, 1954, 1952, 1950, 1949, 1948, 1947, 1946, 1945, 1944, 1942, 1940, 1939, 1938, 1937, 1936, 1935, 1934, 1933, 1932, 1931, 1930, 1929, 1928, 1927, 1926, 1925, 1924, 1923, 1921, 1920
835 E 77TH ST	2014, 2010, 2004, 2003, 2001, 2000, 1999, 1996, 1995, 1992, 1991, 1990, 1986, 1985, 1981, 1980, 1976, 1975, 1972, 1971, 1970, 1969, 1967, 1966, 1965, 1964, 1963, 1962, 1961, 1960, 1957, 1956, 1955, 1954, 1952, 1951, 1950, 1949, 1948, 1947, 1946, 1945, 1944, 1942, 1940, 1939, 1938, 1937, 1936, 1935, 1934, 1933, 1932, 1931, 1930, 1929, 1928, 1927, 1926, 1925, 1924, 1923, 1921, 1920
835 E 77th St	2014, 2006, 2004, 2003, 2001, 2000, 1999, 1996, 1995, 1992, 1991, 1990, 1986, 1985, 1981, 1980, 1976, 1975, 1972, 1971, 1970, 1969, 1967, 1966, 1965, 1964, 1963, 1962, 1961, 1960, 1958, 1957, 1956, 1955, 1954, 1952, 1951, 1950, 1949, 1948, 1947, 1946, 1945, 1944, 1942, 1940, 1939, 1938, 1937, 1936, 1935, 1934, 1933, 1932, 1931, 1930, 1929, 1928, 1927, 1926, 1925, 1924, 1923, 1921, 1920
835 E 78TH	2014, 2010, 2006, 2004, 2003, 2001, 2000, 1999, 1996, 1995, 1992, 1991, 1990, 1986, 1985, 1980, 1976, 1975, 1972, 1971, 1970, 1969, 1967, 1966, 1965, 1964, 1963, 1961, 1960, 1958, 1957, 1956, 1955, 1954, 1952, 1951, 1950, 1949, 1948, 1947, 1946, 1945, 1944, 1940, 1939, 1938, 1936, 1935, 1934, 1932, 1931, 1930, 1928, 1927, 1926, 1925, 1924, 1923, 1921, 1920
835 E 78TH ST	2014, 2010, 2004, 2003, 2001, 2000, 1999, 1996, 1995, 1992, 1991, 1990, 1986, 1985, 1981, 1980, 1976, 1975, 1972, 1971, 1970, 1969, 1966, 1965, 1964, 1963, 1962, 1961, 1960, 1957, 1956, 1955, 1954, 1952, 1951, 1950, 1949, 1948, 1947, 1946, 1945, 1944, 1942, 1940, 1939, 1938, 1937, 1936, 1935, 1934, 1933, 1932, 1931, 1930, 1929, 1928, 1927, 1926, 1925, 1924, 1923, 1921, 1920
835 E 80TH	2014, 2010, 2006, 2004, 2003, 2001, 2000, 1999, 1996, 1995, 1992, 1991, 1985, 1981, 1980, 1976, 1975, 1972, 1971, 1970, 1969, 1967, 1966, 1965, 1964, 1963, 1961, 1960, 1958, 1957, 1956, 1955, 1954, 1952, 1951, 1950, 1949, 1948, 1947, 1946, 1945, 1944, 1940, 1939, 1938, 1936, 1935, 1934, 1932, 1931, 1930, 1928, 1927, 1926, 1925, 1924, 1923, 1921, 1920
835 E 80TH ST	2014, 2010, 2006, 2004, 2003, 2001, 2000, 1999, 1996, 1995, 1992, 1991, 1990, 1986, 1985, 1981, 1980, 1976, 1975, 1972, 1971, 1970, 1969, 1966, 1965, 1964, 1963, 1962, 1961, 1960, 1957, 1956, 1955, 1954, 1952, 1951, 1950, 1949, 1948, 1947, 1946, 1945, 1944, 1942, 1940, 1939, 1938, 1937, 1936, 1935, 1934, 1933, 1932, 1931, 1930, 1929, 1928, 1927, 1926, 1925, 1924, 1923, 1921, 1920
836 E 79TH	2014, 2010, 2006, 2004, 2003, 2001, 2000, 1999, 1996, 1995, 1992, 1991, 1990, 1986, 1985, 1980, 1976, 1975, 1972, 1970, 1969, 1967, 1966, 1965, 1964, 1963, 1961, 1960, 1958, 1957, 1956, 1955, 1954, 1952, 1951, 1950, 1949, 1948, 1947, 1946, 1945, 1944, 1942, 1940, 1939, 1938, 1937, 1936, 1935, 1934, 1933, 1932, 1931, 1930, 1929, 1928, 1927, 1926, 1925, 1924, 1923, 1921, 1920

Address Researched	Address Not Identified in Research Source
836 E 79TH ST	2014, 2010, 2004, 2003, 2001, 2000, 1999, 1996, 1995, 1992, 1991, 1990, 1986, 1985, 1981, 1980, 1976, 1975, 1972, 1971, 1970, 1969, 1966, 1965, 1964, 1963, 1962, 1961, 1960, 1957, 1956, 1955, 1954, 1952, 1951, 1950, 1949, 1948, 1947, 1946, 1945, 1944, 1942, 1940, 1939, 1938, 1937, 1936, 1935, 1934, 1933, 1932, 1931, 1930, 1929, 1928, 1927, 1926, 1925, 1924, 1923, 1921, 1920
836 E 80TH	2014, 2010, 2006, 2004, 2003, 2001, 2000, 1999, 1996, 1995, 1992, 1991, 1985, 1981, 1980, 1976, 1975, 1972, 1970, 1969, 1967, 1966, 1965, 1964, 1963, 1961, 1960, 1958, 1957, 1956, 1955, 1954, 1952, 1951, 1950, 1949, 1948, 1947, 1946, 1945, 1944, 1942, 1940, 1939, 1938, 1937, 1936, 1935, 1934, 1933, 1932, 1931, 1930, 1929, 1928, 1927, 1926, 1925, 1924, 1923, 1921, 1920
836 E 80TH ST	2014, 2010, 2006, 2004, 2003, 2001, 2000, 1999, 1996, 1995, 1992, 1991, 1990, 1986, 1985, 1981, 1980, 1976, 1975, 1972, 1971, 1970, 1969, 1966, 1965, 1964, 1963, 1962, 1961, 1960, 1957, 1956, 1955, 1954, 1952, 1951, 1950, 1949, 1948, 1947, 1946, 1945, 1944, 1942, 1940, 1939, 1938, 1937, 1936, 1935, 1934, 1933, 1932, 1931, 1930, 1929, 1928, 1927, 1926, 1925, 1924, 1923, 1921, 1920
837 1/2 E 77TH	2014, 2010, 2006, 2004, 2003, 2001, 2000, 1999, 1996, 1995, 1992, 1991, 1990, 1986, 1985, 1980, 1976, 1975, 1972, 1971, 1970, 1969, 1967, 1966, 1965, 1964, 1963, 1962, 1961, 1960, 1958, 1957, 1956, 1955, 1954, 1952, 1951, 1950, 1949, 1948, 1947, 1946, 1945, 1944, 1942, 1940, 1939, 1938, 1937, 1936, 1935, 1934, 1933, 1932, 1931, 1930, 1929, 1928, 1927, 1926, 1925, 1924, 1923, 1921, 1920
837 77TH ST E	2014, 2010, 2006, 2004, 2003, 2001, 2000, 1999, 1996, 1995, 1992, 1991, 1990, 1986, 1985, 1981, 1980, 1976, 1975, 1972, 1971, 1970, 1969, 1967, 1966, 1965, 1964, 1963, 1962, 1961, 1960, 1958, 1957, 1956, 1955, 1954, 1952, 1950, 1949, 1948, 1947, 1946, 1945, 1944, 1942, 1940, 1939, 1938, 1937, 1936, 1935, 1934, 1933, 1932, 1931, 1930, 1929, 1928, 1927, 1926, 1925, 1924, 1923, 1921, 1920
837 E 77TH	2014, 2010, 2006, 2004, 2003, 2001, 2000, 1999, 1996, 1995, 1992, 1991, 1990, 1986, 1985, 1981, 1980, 1976, 1975, 1972, 1970, 1969, 1967, 1966, 1965, 1964, 1963, 1961, 1960, 1958, 1957, 1956, 1955, 1954, 1952, 1951, 1950, 1949, 1948, 1947, 1946, 1945, 1944, 1940, 1939, 1938, 1936, 1935, 1934, 1932, 1931, 1930, 1928, 1927, 1926, 1925, 1924, 1923, 1921, 1920
837 E 77TH ST	2014, 2010, 2004, 2003, 2001, 2000, 1999, 1996, 1995, 1992, 1991, 1990, 1986, 1985, 1981, 1980, 1976, 1975, 1972, 1971, 1970, 1969, 1966, 1965, 1964, 1963, 1962, 1961, 1960, 1957, 1956, 1955, 1954, 1952, 1951, 1950, 1949, 1948, 1947, 1946, 1945, 1944, 1942, 1940, 1939, 1938, 1937, 1936, 1935, 1934, 1933, 1932, 1931, 1930, 1929, 1928, 1927, 1926, 1925, 1924, 1923, 1921, 1920
838 77TH ST E	2014, 2010, 2006, 2004, 2003, 2001, 2000, 1999, 1996, 1995, 1992, 1991, 1990, 1986, 1985, 1981, 1980, 1976, 1975, 1972, 1971, 1970, 1969, 1967, 1966, 1965, 1964, 1963, 1962, 1961, 1960, 1958, 1957, 1956, 1955, 1954, 1952, 1950, 1949, 1948, 1947, 1946, 1945, 1944, 1942, 1940, 1939, 1938, 1937, 1936, 1935, 1934, 1933, 1932, 1931, 1930, 1929, 1928, 1927, 1926, 1925, 1924, 1923, 1921, 1920
838 80TH ST E	2014, 2010, 2006, 2004, 2003, 2001, 2000, 1999, 1996, 1995, 1992, 1991, 1990, 1986, 1985, 1981, 1980, 1976, 1975, 1972, 1971, 1970, 1969, 1967, 1966, 1965, 1964, 1963, 1962, 1961, 1960, 1958, 1957, 1956, 1955, 1954, 1952, 1950, 1949, 1948, 1947, 1946, 1945, 1944, 1942, 1940, 1939, 1938, 1937, 1936, 1935, 1934, 1933, 1932, 1931, 1930, 1929, 1928, 1927, 1926, 1925, 1924, 1923, 1921, 1920
838 E 77TH	2014, 2010, 2006, 2004, 2003, 2001, 2000, 1999, 1996, 1995, 1992, 1991, 1990, 1985, 1980, 1976, 1975, 1972, 1970, 1969, 1967, 1966, 1965, 1964, 1963, 1962, 1961, 1960, 1958, 1957, 1956, 1955, 1954, 1952, 1951, 1950, 1949, 1948, 1947, 1946, 1945, 1944, 1940, 1939, 1938, 1936, 1935, 1934, 1932, 1931, 1930, 1928, 1927, 1926, 1925, 1924, 1923, 1921, 1920
838 E 77TH ST	2014, 2010, 2004, 2003, 2001, 2000, 1999, 1996, 1995, 1992, 1991, 1990, 1986, 1985, 1981, 1980, 1976, 1975, 1972, 1971, 1970, 1969, 1967, 1966, 1965, 1964, 1963, 1962, 1961, 1960, 1958, 1957, 1956, 1955, 1954, 1952, 1951, 1950, 1949, 1948, 1947, 1946, 1945, 1944, 1942, 1940, 1939, 1938, 1937, 1936, 1935, 1934, 1933, 1932, 1931, 1930, 1929, 1928, 1927, 1926, 1925, 1924, 1923, 1921, 1920

Address Researched	Address Not Identified in Research Source
838 E 80TH	2014, 2010, 2006, 2004, 2003, 2001, 2000, 1999, 1996, 1995, 1992, 1991, 1985, 1980, 1976, 1975, 1972, 1971, 1970, 1969, 1967, 1966, 1965, 1964, 1963, 1962, 1961, 1960, 1958, 1957, 1956, 1955, 1954, 1952, 1951, 1950, 1949, 1948, 1947, 1946, 1945, 1944, 1940, 1939, 1938, 1937, 1936, 1935, 1934, 1933, 1932, 1931, 1930, 1929, 1928, 1927, 1926, 1925, 1924, 1923, 1921, 1920
838 E 80TH ST	2014, 2010, 2004, 2003, 2001, 2000, 1999, 1996, 1995, 1992, 1991, 1990, 1986, 1985, 1981, 1980, 1976, 1975, 1972, 1971, 1970, 1969, 1967, 1966, 1965, 1964, 1963, 1962, 1961, 1960, 1958, 1957, 1956, 1955, 1954, 1952, 1951, 1950, 1949, 1948, 1947, 1946, 1945, 1944, 1942, 1940, 1939, 1938, 1937, 1936, 1935, 1934, 1933, 1932, 1931, 1930, 1929, 1928, 1927, 1926, 1925, 1924, 1923, 1921, 1920
839 1/2 E 77TH	2014, 2010, 2006, 2004, 2003, 2001, 2000, 1999, 1996, 1995, 1992, 1991, 1990, 1985, 1981, 1980, 1976, 1975, 1972, 1971, 1970, 1969, 1967, 1966, 1965, 1964, 1963, 1962, 1961, 1960, 1958, 1957, 1956, 1955, 1954, 1952, 1951, 1950, 1949, 1948, 1947, 1946, 1945, 1944, 1942, 1940, 1939, 1938, 1937, 1936, 1935, 1934, 1933, 1932, 1931, 1930, 1929, 1928, 1927, 1926, 1925, 1924, 1923, 1921, 1920
839 77TH ST E	2014, 2010, 2006, 2004, 2003, 2001, 2000, 1999, 1996, 1995, 1992, 1991, 1990, 1986, 1985, 1981, 1980, 1976, 1975, 1972, 1971, 1970, 1969, 1967, 1966, 1965, 1964, 1963, 1962, 1961, 1960, 1958, 1957, 1956, 1955, 1954, 1952, 1950, 1949, 1948, 1947, 1946, 1945, 1944, 1942, 1940, 1939, 1938, 1937, 1936, 1935, 1934, 1933, 1932, 1931, 1930, 1929, 1928, 1927, 1926, 1925, 1924, 1923, 1921, 1920
839 80TH ST E	2014, 2010, 2006, 2004, 2003, 2001, 2000, 1999, 1996, 1995, 1992, 1991, 1990, 1986, 1985, 1981, 1980, 1976, 1975, 1972, 1971, 1970, 1969, 1967, 1966, 1965, 1964, 1963, 1962, 1961, 1960, 1958, 1957, 1956, 1955, 1954, 1952, 1950, 1949, 1948, 1947, 1946, 1945, 1944, 1942, 1940, 1939, 1938, 1937, 1936, 1935, 1934, 1933, 1932, 1931, 1930, 1929, 1928, 1927, 1926, 1925, 1924, 1923, 1921, 1920
839 E 77TH	2014, 2010, 2006, 2004, 2003, 2001, 2000, 1999, 1996, 1995, 1992, 1991, 1986, 1985, 1980, 1976, 1975, 1972, 1970, 1969, 1967, 1966, 1965, 1964, 1963, 1961, 1960, 1958, 1957, 1956, 1955, 1954, 1952, 1951, 1950, 1949, 1948, 1947, 1946, 1945, 1944, 1940, 1939, 1938, 1936, 1935, 1934, 1932, 1931, 1930, 1928, 1927, 1926, 1925, 1924, 1923, 1921, 1920
839 E 77TH ST	2014, 2010, 2004, 2003, 2001, 2000, 1999, 1996, 1995, 1992, 1991, 1990, 1986, 1985, 1981, 1980, 1976, 1975, 1972, 1971, 1970, 1969, 1966, 1965, 1964, 1963, 1962, 1961, 1960, 1957, 1956, 1955, 1954, 1952, 1951, 1950, 1949, 1948, 1947, 1946, 1945, 1944, 1942, 1940, 1939, 1938, 1937, 1936, 1935, 1934, 1933, 1932, 1931, 1930, 1929, 1928, 1927, 1926, 1925, 1924, 1923, 1921, 1920
839 E 78TH ST	2014, 2010, 2004, 2003, 2001, 2000, 1999, 1996, 1995, 1992, 1991, 1990, 1986, 1985, 1981, 1980, 1976, 1975, 1972, 1971, 1970, 1969, 1966, 1965, 1964, 1963, 1962, 1961, 1960, 1957, 1956, 1955, 1954, 1952, 1951, 1950, 1949, 1948, 1947, 1946, 1945, 1944, 1942, 1940, 1939, 1938, 1937, 1936, 1935, 1934, 1933, 1932, 1931, 1930, 1929, 1928, 1927, 1926, 1925, 1924, 1923, 1921, 1920
839 E 80TH ST	2014, 2010, 2004, 2003, 2001, 2000, 1999, 1996, 1995, 1992, 1991, 1990, 1986, 1985, 1981, 1980, 1976, 1975, 1972, 1971, 1970, 1969, 1967, 1966, 1965, 1964, 1963, 1962, 1961, 1960, 1957, 1956, 1955, 1954, 1952, 1951, 1950, 1949, 1948, 1947, 1946, 1945, 1944, 1942, 1940, 1939, 1938, 1937, 1936, 1935, 1934, 1933, 1932, 1931, 1930, 1929, 1928, 1927, 1926, 1925, 1924, 1923, 1921, 1920
839 E 80th St	2006, 2004, 2003, 2001, 2000, 1999, 1996, 1995, 1992, 1991, 1990, 1986, 1985, 1981, 1980, 1976, 1975, 1972, 1971, 1970, 1969, 1967, 1966, 1965, 1964, 1963, 1962, 1961, 1960, 1958, 1957, 1956, 1955, 1954, 1952, 1951, 1950, 1949, 1948, 1947, 1946, 1945, 1944, 1942, 1940, 1939, 1938, 1937, 1936, 1935, 1934, 1933, 1932, 1931, 1930, 1929, 1928, 1927, 1926, 1925, 1924, 1923, 1921, 1920
840 79TH ST E	2014, 2010, 2006, 2004, 2003, 2001, 2000, 1999, 1996, 1995, 1992, 1991, 1990, 1986, 1985, 1981, 1980, 1976, 1975, 1972, 1971, 1970, 1969, 1967, 1966, 1965, 1964, 1963, 1962, 1961, 1960, 1958, 1957, 1956, 1955, 1954, 1952, 1950, 1949, 1948, 1947, 1946, 1945, 1944, 1942, 1940, 1939, 1938, 1937, 1936, 1935, 1934, 1933, 1932, 1931, 1930, 1929, 1928, 1927, 1926, 1925, 1924, 1923, 1921, 1920

Address Researched	Address Not Identified in Research Source
840 E 79TH	2014, 2010, 2006, 2004, 2003, 2001, 2000, 1999, 1996, 1995, 1992, 1991, 1985, 1980, 1976, 1975, 1972, 1970, 1969, 1967, 1966, 1965, 1964, 1963, 1961, 1960, 1958, 1957, 1956, 1955, 1954, 1952, 1951, 1950, 1949, 1948, 1947, 1946, 1945, 1944, 1942, 1940, 1939, 1938, 1937, 1936, 1935, 1934, 1933, 1932, 1931, 1930, 1929, 1928, 1927, 1926, 1925, 1924, 1923, 1921, 1920
840 E 79TH ST	2014, 2010, 2004, 2003, 2001, 2000, 1999, 1996, 1995, 1992, 1991, 1990, 1986, 1985, 1981, 1980, 1976, 1975, 1972, 1971, 1970, 1969, 1966, 1965, 1964, 1963, 1962, 1961, 1960, 1957, 1956, 1955, 1954, 1952, 1951, 1950, 1949, 1948, 1947, 1946, 1945, 1944, 1942, 1940, 1939, 1938, 1937, 1936, 1935, 1934, 1933, 1932, 1931, 1930, 1929, 1928, 1927, 1926, 1925, 1924, 1923, 1921, 1920
841 77TH ST E	2014, 2010, 2006, 2004, 2003, 2001, 2000, 1999, 1996, 1995, 1992, 1991, 1990, 1986, 1985, 1981, 1980, 1976, 1975, 1972, 1971, 1970, 1969, 1967, 1966, 1965, 1964, 1963, 1962, 1961, 1960, 1958, 1957, 1956, 1955, 1954, 1952, 1950, 1949, 1948, 1947, 1946, 1945, 1944, 1942, 1940, 1939, 1938, 1937, 1936, 1935, 1934, 1933, 1932, 1931, 1930, 1929, 1928, 1927, 1926, 1925, 1924, 1923, 1921, 1920
841 E 77TH	2014, 2010, 2006, 2004, 2003, 2001, 2000, 1999, 1996, 1995, 1992, 1991, 1990, 1986, 1985, 1980, 1976, 1975, 1972, 1970, 1969, 1967, 1966, 1965, 1964, 1963, 1961, 1960, 1958, 1957, 1956, 1955, 1954, 1952, 1951, 1950, 1949, 1948, 1947, 1946, 1945, 1944, 1940, 1939, 1938, 1936, 1935, 1934, 1932, 1931, 1930, 1928, 1927, 1926, 1925, 1924, 1923, 1921, 1920
841 E 77TH ST	2014, 2010, 2004, 2003, 2001, 2000, 1999, 1996, 1995, 1992, 1991, 1990, 1986, 1985, 1981, 1980, 1976, 1975, 1972, 1971, 1970, 1969, 1967, 1966, 1965, 1964, 1963, 1962, 1961, 1960, 1957, 1956, 1955, 1954, 1952, 1951, 1950, 1949, 1948, 1947, 1946, 1945, 1944, 1942, 1940, 1939, 1938, 1937, 1936, 1935, 1934, 1933, 1932, 1931, 1930, 1929, 1928, 1927, 1926, 1925, 1924, 1923, 1921, 1920
842 78TH ST E	2014, 2010, 2006, 2004, 2003, 2001, 2000, 1999, 1996, 1995, 1992, 1991, 1990, 1986, 1985, 1981, 1980, 1976, 1975, 1972, 1971, 1970, 1969, 1967, 1966, 1965, 1964, 1963, 1962, 1961, 1960, 1958, 1957, 1956, 1955, 1954, 1952, 1950, 1949, 1948, 1947, 1946, 1945, 1944, 1942, 1940, 1939, 1938, 1937, 1936, 1935, 1934, 1933, 1932, 1931, 1930, 1929, 1928, 1927, 1926, 1925, 1924, 1923, 1921, 1920
842 79TH ST E	2014, 2010, 2006, 2004, 2003, 2001, 2000, 1999, 1996, 1995, 1992, 1991, 1990, 1986, 1985, 1981, 1980, 1976, 1975, 1972, 1971, 1970, 1969, 1967, 1966, 1965, 1964, 1963, 1962, 1961, 1960, 1958, 1957, 1956, 1955, 1954, 1952, 1950, 1949, 1948, 1947, 1946, 1945, 1944, 1942, 1940, 1939, 1938, 1937, 1936, 1935, 1934, 1933, 1932, 1931, 1930, 1929, 1928, 1927, 1926, 1925, 1924, 1923, 1921, 1920
842 80TH ST E	2014, 2010, 2006, 2004, 2003, 2001, 2000, 1999, 1996, 1995, 1992, 1991, 1990, 1986, 1985, 1981, 1980, 1976, 1975, 1972, 1971, 1970, 1969, 1967, 1966, 1965, 1964, 1963, 1962, 1961, 1960, 1958, 1957, 1956, 1955, 1954, 1952, 1950, 1949, 1948, 1947, 1946, 1945, 1944, 1942, 1940, 1939, 1938, 1937, 1936, 1935, 1934, 1933, 1932, 1931, 1930, 1929, 1928, 1927, 1926, 1925, 1924, 1923, 1921, 1920
842 E 77TH ST	2014, 2010, 2004, 2003, 2001, 2000, 1999, 1996, 1995, 1992, 1991, 1990, 1986, 1985, 1981, 1980, 1976, 1975, 1972, 1971, 1970, 1969, 1967, 1966, 1965, 1964, 1963, 1962, 1961, 1960, 1958, 1957, 1956, 1955, 1954, 1952, 1951, 1950, 1949, 1948, 1947, 1946, 1945, 1944, 1942, 1940, 1939, 1938, 1937, 1936, 1935, 1934, 1933, 1932, 1931, 1930, 1929, 1928, 1927, 1926, 1925, 1924, 1923, 1921, 1920
842 E 79TH	2014, 2010, 2006, 2004, 2003, 2001, 2000, 1999, 1996, 1995, 1992, 1991, 1990, 1986, 1985, 1980, 1976, 1975, 1972, 1970, 1969, 1967, 1966, 1965, 1964, 1963, 1961, 1960, 1958, 1957, 1956, 1955, 1954, 1952, 1951, 1950, 1949, 1948, 1947, 1946, 1945, 1944, 1940, 1939, 1938, 1936, 1935, 1934, 1932, 1931, 1930, 1928, 1927, 1926, 1925, 1924, 1923, 1921, 1920
842 E 79TH ST	2014, 2010, 2004, 2003, 2001, 2000, 1999, 1996, 1995, 1992, 1991, 1990, 1986, 1985, 1981, 1980, 1976, 1975, 1972, 1971, 1970, 1969, 1967, 1966, 1965, 1964, 1963, 1962, 1961, 1960, 1957, 1956, 1955, 1954, 1952, 1951, 1950, 1949, 1948, 1947, 1946, 1945, 1944, 1942, 1940, 1939, 1938, 1937, 1936, 1935, 1934, 1933, 1932, 1931, 1930, 1929, 1928, 1927, 1926, 1925, 1924, 1923, 1921, 1920

Address Researched	Address Not Identified in Research Source
842 E 80TH ST	2014, 2010, 2004, 2003, 2001, 2000, 1999, 1996, 1995, 1992, 1991, 1990, 1986, 1985, 1981, 1980, 1976, 1975, 1972, 1971, 1970, 1969, 1966, 1965, 1964, 1963, 1962, 1961, 1960, 1957, 1956, 1955, 1954, 1952, 1951, 1950, 1949, 1948, 1947, 1946, 1945, 1944, 1942, 1940, 1939, 1938, 1937, 1936, 1935, 1934, 1933, 1932, 1931, 1930, 1929, 1928, 1927, 1926, 1925, 1924, 1923, 1921, 1920
843 78TH ST E	2014, 2010, 2006, 2004, 2003, 2001, 2000, 1999, 1996, 1995, 1992, 1991, 1990, 1986, 1985, 1981, 1980, 1976, 1975, 1972, 1971, 1970, 1969, 1967, 1966, 1965, 1964, 1963, 1962, 1961, 1960, 1958, 1957, 1956, 1955, 1954, 1952, 1950, 1949, 1948, 1947, 1946, 1945, 1944, 1942, 1940, 1939, 1938, 1937, 1936, 1935, 1934, 1933, 1932, 1931, 1930, 1929, 1928, 1927, 1926, 1925, 1924, 1923, 1921, 1920
843 79TH ST E	2014, 2010, 2006, 2004, 2003, 2001, 2000, 1999, 1996, 1995, 1992, 1991, 1990, 1986, 1985, 1981, 1980, 1976, 1975, 1972, 1971, 1970, 1969, 1967, 1966, 1965, 1964, 1963, 1962, 1961, 1960, 1958, 1957, 1956, 1955, 1954, 1952, 1950, 1949, 1948, 1947, 1946, 1945, 1944, 1942, 1940, 1939, 1938, 1937, 1936, 1935, 1934, 1933, 1932, 1931, 1930, 1929, 1928, 1927, 1926, 1925, 1924, 1923, 1921, 1920
843 80TH ST E	2014, 2010, 2006, 2004, 2003, 2001, 2000, 1999, 1996, 1995, 1992, 1991, 1990, 1986, 1985, 1981, 1980, 1976, 1975, 1972, 1971, 1970, 1969, 1967, 1966, 1965, 1964, 1963, 1962, 1961, 1960, 1958, 1957, 1956, 1955, 1954, 1952, 1950, 1949, 1948, 1947, 1946, 1945, 1944, 1942, 1940, 1939, 1938, 1937, 1936, 1935, 1934, 1933, 1932, 1931, 1930, 1929, 1928, 1927, 1926, 1925, 1924, 1923, 1921, 1920
843 E 77TH	2014, 2010, 2006, 2004, 2003, 2001, 2000, 1999, 1996, 1995, 1992, 1991, 1985, 1980, 1976, 1975, 1972, 1970, 1969, 1967, 1966, 1965, 1964, 1963, 1961, 1960, 1958, 1957, 1956, 1955, 1954, 1952, 1951, 1950, 1949, 1948, 1947, 1946, 1945, 1944, 1940, 1939, 1938, 1936, 1935, 1934, 1932, 1931, 1930, 1928, 1927, 1926, 1925, 1924, 1923, 1921, 1920
843 E 77TH ST	2014, 2010, 2004, 2003, 2001, 2000, 1999, 1996, 1995, 1992, 1991, 1990, 1986, 1985, 1981, 1980, 1976, 1975, 1972, 1971, 1970, 1969, 1966, 1965, 1964, 1963, 1962, 1961, 1960, 1957, 1956, 1955, 1954, 1952, 1951, 1950, 1949, 1948, 1947, 1946, 1945, 1944, 1942, 1940, 1939, 1938, 1937, 1936, 1935, 1934, 1933, 1932, 1931, 1930, 1929, 1928, 1927, 1926, 1925, 1924, 1923, 1921, 1920
843 E 78TH ST	2014, 2010, 2004, 2003, 2001, 2000, 1999, 1996, 1995, 1992, 1991, 1990, 1986, 1985, 1981, 1980, 1976, 1975, 1972, 1971, 1970, 1969, 1966, 1965, 1964, 1963, 1962, 1961, 1960, 1957, 1956, 1955, 1954, 1952, 1951, 1950, 1949, 1948, 1947, 1946, 1945, 1944, 1942, 1940, 1939, 1938, 1937, 1936, 1935, 1934, 1933, 1932, 1931, 1930, 1929, 1928, 1927, 1926, 1925, 1924, 1923, 1921, 1920
843 E 80TH ST	2014, 2010, 2004, 2003, 2001, 2000, 1999, 1996, 1995, 1992, 1991, 1990, 1986, 1985, 1981, 1980, 1976, 1975, 1972, 1971, 1970, 1969, 1967, 1966, 1965, 1964, 1963, 1962, 1961, 1960, 1957, 1956, 1955, 1954, 1952, 1951, 1950, 1949, 1948, 1947, 1946, 1945, 1944, 1942, 1940, 1939, 1938, 1937, 1936, 1935, 1934, 1933, 1932, 1931, 1930, 1929, 1928, 1927, 1926, 1925, 1924, 1923, 1921, 1920
844 78TH ST E	2014, 2010, 2006, 2004, 2003, 2001, 2000, 1999, 1996, 1995, 1992, 1991, 1990, 1986, 1985, 1981, 1980, 1976, 1975, 1972, 1971, 1970, 1969, 1967, 1966, 1965, 1964, 1963, 1962, 1961, 1960, 1958, 1957, 1956, 1955, 1954, 1952, 1950, 1949, 1948, 1947, 1946, 1945, 1944, 1942, 1940, 1939, 1938, 1937, 1936, 1935, 1934, 1933, 1932, 1931, 1930, 1929, 1928, 1927, 1926, 1925, 1924, 1923, 1921, 1920
844 E 77TH	2014, 2010, 2006, 2004, 2003, 2001, 2000, 1999, 1996, 1995, 1992, 1991, 1990, 1986, 1985, 1980, 1976, 1975, 1972, 1970, 1969, 1967, 1966, 1965, 1964, 1963, 1962, 1961, 1960, 1958, 1957, 1956, 1955, 1954, 1952, 1951, 1950, 1949, 1948, 1947, 1946, 1945, 1944, 1942, 1940, 1939, 1938, 1936, 1935, 1934, 1932, 1931, 1930, 1928, 1927, 1926, 1925, 1924, 1923, 1921, 1920
844 E 77TH ST	2014, 2010, 2004, 2003, 2001, 2000, 1999, 1996, 1995, 1992, 1991, 1990, 1986, 1985, 1981, 1980, 1976, 1975, 1972, 1971, 1970, 1969, 1967, 1966, 1965, 1964, 1963, 1962, 1961, 1960, 1957, 1956, 1955, 1954, 1952, 1951, 1950, 1949, 1948, 1947, 1946, 1945, 1944, 1942, 1940, 1939, 1938, 1937, 1936, 1935, 1934, 1933, 1932, 1931, 1930, 1929, 1928, 1927, 1926, 1925, 1924, 1923, 1921, 1920

Address Researched	Address Not Identified in Research Source
844 E 79TH	2014, 2010, 2006, 2004, 2003, 2001, 2000, 1999, 1996, 1995, 1992, 1991, 1985, 1980, 1976, 1975, 1972, 1970, 1969, 1967, 1966, 1965, 1964, 1963, 1962, 1961, 1960, 1958, 1957, 1956, 1955, 1954, 1952, 1951, 1950, 1949, 1948, 1947, 1946, 1945, 1944, 1942, 1940, 1939, 1938, 1937, 1936, 1935, 1934, 1933, 1932, 1931, 1930, 1929, 1928, 1927, 1926, 1925, 1923, 1921, 1920
844 E 79TH ST	2014, 2010, 2004, 2003, 2001, 2000, 1999, 1996, 1995, 1992, 1991, 1990, 1986, 1985, 1981, 1980, 1976, 1975, 1972, 1971, 1970, 1969, 1966, 1965, 1964, 1963, 1962, 1961, 1960, 1958, 1957, 1956, 1955, 1954, 1952, 1951, 1950, 1949, 1948, 1947, 1946, 1945, 1944, 1942, 1940, 1939, 1938, 1937, 1936, 1935, 1934, 1933, 1932, 1931, 1930, 1929, 1928, 1927, 1926, 1925, 1924, 1923, 1921, 1920
845 E 78TH	2014, 2010, 2006, 2004, 2003, 2001, 2000, 1999, 1996, 1995, 1992, 1991, 1985, 1981, 1980, 1976, 1975, 1972, 1971, 1970, 1969, 1967, 1966, 1965, 1964, 1963, 1962, 1961, 1960, 1958, 1957, 1956, 1955, 1954, 1952, 1951, 1950, 1949, 1948, 1947, 1946, 1945, 1944, 1940, 1939, 1938, 1937, 1936, 1935, 1934, 1933, 1932, 1931, 1930, 1929, 1928, 1927, 1926, 1925, 1924, 1923, 1921, 1920
845 E 80TH	2014, 2010, 2006, 2004, 2003, 2001, 2000, 1999, 1996, 1995, 1992, 1991, 1985, 1980, 1976, 1975, 1972, 1970, 1969, 1967, 1966, 1965, 1964, 1963, 1961, 1960, 1958, 1957, 1956, 1955, 1954, 1952, 1951, 1950, 1949, 1948, 1947, 1946, 1945, 1944, 1942, 1940, 1939, 1938, 1937, 1936, 1935, 1934, 1933, 1932, 1931, 1930, 1929, 1928, 1927, 1926, 1925, 1924, 1923, 1921, 1920
845 E 80TH ST	2014, 2010, 2004, 2003, 2001, 2000, 1999, 1996, 1995, 1992, 1991, 1990, 1986, 1985, 1981, 1980, 1976, 1975, 1972, 1971, 1970, 1969, 1966, 1965, 1964, 1963, 1962, 1961, 1960, 1957, 1956, 1955, 1954, 1952, 1951, 1950, 1949, 1948, 1947, 1946, 1945, 1944, 1942, 1940, 1939, 1938, 1937, 1936, 1935, 1934, 1933, 1932, 1931, 1930, 1929, 1928, 1927, 1926, 1925, 1924, 1923, 1921, 1920
846 77TH ST E	2014, 2010, 2006, 2004, 2003, 2001, 2000, 1999, 1996, 1995, 1992, 1991, 1990, 1986, 1985, 1981, 1980, 1976, 1975, 1972, 1971, 1970, 1969, 1967, 1966, 1965, 1964, 1963, 1962, 1961, 1960, 1958, 1957, 1956, 1955, 1954, 1952, 1950, 1949, 1948, 1947, 1946, 1945, 1944, 1942, 1940, 1939, 1938, 1937, 1936, 1935, 1934, 1933, 1932, 1931, 1930, 1929, 1928, 1927, 1926, 1925, 1924, 1923, 1921, 1920
846 80TH ST E	2014, 2010, 2006, 2004, 2003, 2001, 2000, 1999, 1996, 1995, 1992, 1991, 1990, 1986, 1985, 1981, 1980, 1976, 1975, 1972, 1971, 1970, 1969, 1967, 1966, 1965, 1964, 1963, 1962, 1961, 1960, 1958, 1957, 1956, 1955, 1954, 1952, 1950, 1949, 1948, 1947, 1946, 1945, 1944, 1942, 1940, 1939, 1938, 1937, 1936, 1935, 1934, 1933, 1932, 1931, 1930, 1929, 1928, 1927, 1926, 1925, 1924, 1923, 1921, 1920
846 E 77TH	2014, 2010, 2006, 2004, 2003, 2001, 2000, 1999, 1996, 1995, 1992, 1991, 1985, 1980, 1976, 1975, 1972, 1970, 1969, 1967, 1966, 1965, 1964, 1963, 1961, 1960, 1958, 1957, 1956, 1955, 1954, 1952, 1951, 1950, 1949, 1948, 1947, 1946, 1945, 1944, 1940, 1939, 1938, 1936, 1935, 1934, 1932, 1931, 1930, 1928, 1927, 1926, 1925, 1924, 1923, 1921, 1920
846 E 77TH ST	2014, 2010, 2004, 2003, 2001, 2000, 1999, 1996, 1995, 1992, 1991, 1990, 1986, 1985, 1981, 1980, 1976, 1975, 1972, 1971, 1970, 1969, 1966, 1965, 1964, 1963, 1962, 1961, 1960, 1957, 1956, 1955, 1954, 1952, 1951, 1950, 1949, 1948, 1947, 1946, 1945, 1944, 1942, 1940, 1939, 1938, 1937, 1936, 1935, 1934, 1933, 1932, 1931, 1930, 1929, 1928, 1927, 1926, 1925, 1924, 1923, 1921, 1920
846 E 80TH ST	2014, 2010, 2004, 2003, 2001, 2000, 1999, 1996, 1995, 1992, 1991, 1990, 1986, 1985, 1981, 1980, 1976, 1975, 1972, 1971, 1970, 1969, 1967, 1966, 1965, 1964, 1963, 1962, 1961, 1960, 1957, 1956, 1955, 1954, 1952, 1951, 1950, 1949, 1948, 1947, 1946, 1945, 1944, 1942, 1940, 1939, 1938, 1937, 1936, 1935, 1934, 1933, 1932, 1931, 1930, 1929, 1928, 1927, 1926, 1925, 1924, 1923, 1921, 1920
847 1/2 E 78TH	2014, 2010, 2006, 2004, 2003, 2001, 2000, 1999, 1996, 1995, 1992, 1991, 1990, 1986, 1985, 1980, 1976, 1975, 1972, 1971, 1970, 1969, 1967, 1966, 1965, 1964, 1963, 1962, 1961, 1960, 1958, 1957, 1956, 1955, 1954, 1952, 1951, 1950, 1949, 1948, 1947, 1946, 1945, 1944, 1942, 1940, 1939, 1938, 1937, 1936, 1935, 1934, 1933, 1932, 1931, 1930, 1929, 1928, 1927, 1926, 1925, 1924, 1923, 1921, 1920

Address Researched	Address Not Identified in Research Source
847 78TH ST E	2014, 2010, 2006, 2004, 2003, 2001, 2000, 1999, 1996, 1995, 1992, 1991, 1990, 1986, 1985, 1981, 1980, 1976, 1975, 1972, 1971, 1970, 1969, 1967, 1966, 1965, 1964, 1963, 1962, 1961, 1960, 1958, 1957, 1956, 1955, 1954, 1952, 1950, 1949, 1948, 1947, 1946, 1945, 1944, 1942, 1940, 1939, 1938, 1937, 1936, 1935, 1934, 1933, 1932, 1931, 1930, 1929, 1928, 1927, 1926, 1925, 1924, 1923, 1921, 1920
847 E 77TH	2014, 2010, 2006, 2004, 2003, 2001, 2000, 1999, 1996, 1995, 1992, 1991, 1990, 1985, 1981, 1980, 1976, 1975, 1972, 1971, 1970, 1969, 1967, 1966, 1965, 1964, 1963, 1962, 1961, 1960, 1958, 1957, 1956, 1955, 1954, 1952, 1951, 1950, 1949, 1948, 1947, 1946, 1945, 1944, 1940, 1939, 1938, 1936, 1935, 1934, 1932, 1931, 1930, 1928, 1927, 1926, 1925, 1924, 1923, 1921, 1920
847 E 77TH ST	2014, 2010, 2004, 2003, 2001, 2000, 1999, 1996, 1995, 1992, 1991, 1990, 1986, 1985, 1981, 1980, 1976, 1975, 1972, 1971, 1970, 1969, 1967, 1966, 1965, 1964, 1963, 1962, 1961, 1960, 1958, 1957, 1956, 1955, 1954, 1952, 1951, 1950, 1949, 1948, 1947, 1946, 1945, 1944, 1942, 1940, 1939, 1938, 1937, 1936, 1935, 1934, 1933, 1932, 1931, 1930, 1929, 1928, 1927, 1926, 1925, 1924, 1923, 1921, 1920
847 E 78TH	2014, 2010, 2006, 2004, 2003, 2001, 2000, 1999, 1996, 1995, 1992, 1991, 1986, 1985, 1981, 1980, 1976, 1975, 1972, 1970, 1969, 1967, 1966, 1965, 1964, 1963, 1962, 1961, 1960, 1958, 1957, 1956, 1955, 1954, 1952, 1951, 1950, 1949, 1948, 1947, 1946, 1945, 1944, 1940, 1939, 1938, 1936, 1935, 1934, 1932, 1931, 1930, 1928, 1927, 1926, 1925, 1924, 1923, 1921, 1920
847 E 78TH ST	2014, 2010, 2004, 2003, 2001, 2000, 1999, 1996, 1995, 1992, 1991, 1990, 1986, 1985, 1981, 1980, 1976, 1975, 1972, 1971, 1970, 1969, 1966, 1965, 1964, 1963, 1962, 1961, 1960, 1958, 1957, 1956, 1955, 1954, 1952, 1951, 1950, 1949, 1948, 1947, 1946, 1945, 1944, 1942, 1940, 1939, 1938, 1937, 1936, 1935, 1934, 1933, 1932, 1931, 1930, 1929, 1928, 1927, 1926, 1925, 1924, 1923, 1921, 1920
847 E 80TH ST	2014, 2010, 2006, 2004, 2003, 2001, 2000, 1999, 1996, 1995, 1992, 1991, 1990, 1986, 1985, 1981, 1980, 1976, 1975, 1972, 1971, 1970, 1969, 1966, 1965, 1964, 1963, 1962, 1961, 1960, 1957, 1956, 1955, 1954, 1952, 1951, 1950, 1949, 1948, 1947, 1946, 1945, 1944, 1942, 1940, 1939, 1938, 1937, 1936, 1935, 1934, 1933, 1932, 1931, 1930, 1929, 1928, 1927, 1926, 1925, 1924, 1923, 1921, 1920
848 79TH ST E	2014, 2010, 2006, 2004, 2003, 2001, 2000, 1999, 1996, 1995, 1992, 1991, 1990, 1986, 1985, 1981, 1980, 1976, 1975, 1972, 1971, 1970, 1969, 1967, 1966, 1965, 1964, 1963, 1962, 1961, 1960, 1958, 1957, 1956, 1955, 1954, 1952, 1950, 1949, 1948, 1947, 1946, 1945, 1944, 1942, 1940, 1939, 1938, 1937, 1936, 1935, 1934, 1933, 1932, 1931, 1930, 1929, 1928, 1927, 1926, 1925, 1924, 1923, 1921, 1920
848 E 77TH	2014, 2010, 2006, 2004, 2003, 2001, 2000, 1999, 1996, 1995, 1992, 1991, 1990, 1985, 1981, 1980, 1976, 1975, 1972, 1971, 1970, 1969, 1967, 1966, 1965, 1964, 1963, 1961, 1960, 1958, 1957, 1956, 1955, 1954, 1952, 1951, 1950, 1949, 1948, 1947, 1946, 1945, 1944, 1942, 1940, 1939, 1938, 1937, 1936, 1935, 1934, 1933, 1932, 1931, 1930, 1929, 1928, 1927, 1926, 1925, 1924, 1923, 1921, 1920
848 E 77TH ST	2014, 2010, 2004, 2003, 2001, 2000, 1999, 1996, 1995, 1992, 1991, 1990, 1986, 1985, 1981, 1980, 1976, 1975, 1972, 1971, 1970, 1969, 1967, 1966, 1965, 1964, 1963, 1962, 1961, 1960, 1958, 1957, 1956, 1955, 1954, 1952, 1951, 1950, 1949, 1948, 1947, 1946, 1945, 1944, 1942, 1940, 1939, 1938, 1937, 1936, 1935, 1934, 1933, 1932, 1931, 1930, 1929, 1928, 1927, 1926, 1925, 1924, 1923, 1921, 1920
848 E 79TH	2014, 2010, 2006, 2004, 2003, 2001, 2000, 1999, 1996, 1995, 1992, 1991, 1990, 1985, 1980, 1976, 1975, 1972, 1970, 1969, 1967, 1966, 1965, 1964, 1963, 1961, 1960, 1958, 1957, 1956, 1955, 1954, 1952, 1951, 1950, 1949, 1948, 1947, 1946, 1945, 1944, 1940, 1939, 1938, 1937, 1936, 1935, 1934, 1933, 1932, 1931, 1930, 1929, 1928, 1927, 1926, 1925, 1924, 1923, 1921, 1920
848 E 79TH ST	2014, 2010, 2004, 2003, 2001, 2000, 1999, 1996, 1995, 1992, 1991, 1990, 1986, 1985, 1981, 1980, 1976, 1975, 1972, 1971, 1970, 1969, 1967, 1966, 1965, 1964, 1963, 1962, 1961, 1960, 1957, 1956, 1955, 1954, 1952, 1951, 1950, 1949, 1948, 1947, 1946, 1945, 1944, 1942, 1940, 1939, 1938, 1937, 1936, 1935, 1934, 1933, 1932, 1931, 1930, 1929, 1928, 1927, 1926, 1925, 1924, 1923, 1921, 1920

Address Researched	Address Not Identified in Research Source
849 1/2 E 77TH	2014, 2010, 2006, 2004, 2003, 2001, 2000, 1999, 1996, 1995, 1992, 1991, 1990, 1986, 1985, 1980, 1976, 1975, 1972, 1971, 1970, 1969, 1967, 1966, 1965, 1964, 1963, 1962, 1961, 1960, 1958, 1957, 1956, 1955, 1954, 1952, 1951, 1950, 1949, 1948, 1947, 1946, 1945, 1944, 1942, 1940, 1939, 1938, 1937, 1936, 1935, 1934, 1933, 1932, 1931, 1930, 1929, 1928, 1927, 1926, 1925, 1924, 1923, 1921, 1920
849 77TH ST E	2014, 2010, 2006, 2004, 2003, 2001, 2000, 1999, 1996, 1995, 1992, 1991, 1990, 1986, 1985, 1981, 1980, 1976, 1975, 1972, 1971, 1970, 1969, 1967, 1966, 1965, 1964, 1963, 1962, 1961, 1960, 1958, 1957, 1956, 1955, 1954, 1952, 1950, 1949, 1948, 1947, 1946, 1945, 1944, 1942, 1940, 1939, 1938, 1937, 1936, 1935, 1934, 1933, 1932, 1931, 1930, 1929, 1928, 1927, 1926, 1925, 1924, 1923, 1921, 1920
849 78TH ST E	2014, 2010, 2006, 2004, 2003, 2001, 2000, 1999, 1996, 1995, 1992, 1991, 1990, 1986, 1985, 1981, 1980, 1976, 1975, 1972, 1971, 1970, 1969, 1967, 1966, 1965, 1964, 1963, 1962, 1961, 1960, 1958, 1957, 1956, 1955, 1954, 1952, 1950, 1949, 1948, 1947, 1946, 1945, 1944, 1942, 1940, 1939, 1938, 1937, 1936, 1935, 1934, 1933, 1932, 1931, 1930, 1929, 1928, 1927, 1926, 1925, 1924, 1923, 1921, 1920
849 E 77TH ST	2014, 2010, 2004, 2003, 2001, 2000, 1999, 1996, 1995, 1992, 1991, 1990, 1986, 1985, 1981, 1980, 1976, 1975, 1972, 1971, 1970, 1969, 1967, 1966, 1965, 1964, 1963, 1962, 1961, 1960, 1958, 1957, 1956, 1955, 1954, 1952, 1951, 1950, 1949, 1948, 1947, 1946, 1945, 1944, 1942, 1940, 1939, 1938, 1937, 1936, 1935, 1934, 1933, 1932, 1931, 1930, 1929, 1928, 1927, 1926, 1925, 1924, 1923, 1921, 1920
849 E 78TH	2014, 2010, 2006, 2004, 2003, 2001, 2000, 1999, 1996, 1995, 1992, 1991, 1985, 1980, 1976, 1975, 1972, 1970, 1969, 1967, 1966, 1965, 1964, 1963, 1961, 1960, 1958, 1957, 1956, 1955, 1954, 1952, 1951, 1950, 1949, 1948, 1947, 1946, 1945, 1944, 1940, 1939, 1938, 1936, 1935, 1934, 1932, 1931, 1930, 1929, 1928, 1927, 1926, 1925, 1924, 1923, 1921, 1920
849 E 78TH ST	2014, 2010, 2006, 2004, 2003, 2001, 2000, 1999, 1996, 1995, 1992, 1991, 1990, 1986, 1985, 1981, 1980, 1976, 1975, 1972, 1971, 1970, 1969, 1966, 1965, 1964, 1963, 1962, 1961, 1960, 1957, 1956, 1955, 1954, 1952, 1951, 1950, 1949, 1948, 1947, 1946, 1945, 1944, 1942, 1940, 1939, 1938, 1937, 1936, 1935, 1934, 1933, 1932, 1931, 1930, 1929, 1928, 1927, 1926, 1925, 1924, 1923, 1921, 1920
850 78TH ST E	2014, 2010, 2006, 2004, 2003, 2001, 2000, 1999, 1996, 1995, 1992, 1991, 1990, 1986, 1985, 1981, 1980, 1976, 1975, 1972, 1971, 1970, 1969, 1967, 1966, 1965, 1964, 1963, 1962, 1961, 1960, 1958, 1957, 1956, 1955, 1954, 1952, 1950, 1949, 1948, 1947, 1946, 1945, 1944, 1942, 1940, 1939, 1938, 1937, 1936, 1935, 1934, 1933, 1932, 1931, 1930, 1929, 1928, 1927, 1926, 1925, 1924, 1923, 1921, 1920
850 79TH ST E	2014, 2010, 2006, 2004, 2003, 2001, 2000, 1999, 1996, 1995, 1992, 1991, 1990, 1986, 1985, 1981, 1980, 1976, 1975, 1972, 1971, 1970, 1969, 1967, 1966, 1965, 1964, 1963, 1962, 1961, 1960, 1958, 1957, 1956, 1955, 1954, 1952, 1950, 1949, 1948, 1947, 1946, 1945, 1944, 1942, 1940, 1939, 1938, 1937, 1936, 1935, 1934, 1933, 1932, 1931, 1930, 1929, 1928, 1927, 1926, 1925, 1924, 1923, 1921, 1920
850 80TH ST E	2014, 2010, 2006, 2004, 2003, 2001, 2000, 1999, 1996, 1995, 1992, 1991, 1990, 1986, 1985, 1981, 1980, 1976, 1975, 1972, 1971, 1970, 1969, 1967, 1966, 1965, 1964, 1963, 1962, 1961, 1960, 1958, 1957, 1956, 1955, 1954, 1952, 1950, 1949, 1948, 1947, 1946, 1945, 1944, 1942, 1940, 1939, 1938, 1937, 1936, 1935, 1934, 1933, 1932, 1931, 1930, 1929, 1928, 1927, 1926, 1925, 1924, 1923, 1921, 1920
850 E 77TH	2014, 2010, 2006, 2004, 2003, 2001, 2000, 1999, 1996, 1995, 1992, 1991, 1986, 1985, 1981, 1980, 1976, 1975, 1972, 1971, 1970, 1969, 1967, 1966, 1965, 1964, 1963, 1962, 1961, 1960, 1958, 1957, 1956, 1955, 1954, 1952, 1951, 1950, 1949, 1948, 1947, 1946, 1945, 1944, 1940, 1939, 1938, 1937, 1936, 1935, 1934, 1932, 1931, 1930, 1928, 1927, 1926, 1925, 1924, 1923, 1921, 1920
850 E 77TH ST	2014, 2010, 2004, 2003, 2001, 2000, 1999, 1996, 1995, 1992, 1991, 1990, 1986, 1985, 1981, 1980, 1976, 1975, 1972, 1971, 1970, 1969, 1967, 1966, 1965, 1964, 1963, 1962, 1961, 1960, 1958, 1957, 1956, 1955, 1954, 1952, 1951, 1950, 1949, 1948, 1947, 1946, 1945, 1944, 1942, 1940, 1939, 1938, 1937, 1936, 1935, 1934, 1933, 1932, 1931, 1930, 1929, 1928, 1927, 1926, 1925, 1924, 1923, 1921, 1920

Address Researched	Address Not Identified in Research Source
850 E 79TH ST	2014, 2010, 2004, 2003, 2001, 2000, 1999, 1996, 1995, 1992, 1991, 1990, 1986, 1985, 1981, 1980, 1976, 1975, 1972, 1971, 1970, 1969, 1966, 1965, 1964, 1963, 1962, 1961, 1960, 1958, 1957, 1956, 1955, 1954, 1952, 1951, 1950, 1949, 1948, 1947, 1946, 1945, 1944, 1942, 1940, 1939, 1938, 1937, 1936, 1935, 1934, 1933, 1932, 1931, 1930, 1929, 1928, 1927, 1926, 1925, 1924, 1923, 1921, 1920
850 E 80th St	2006, 2004, 2003, 2001, 2000, 1999, 1996, 1995, 1992, 1991, 1990, 1986, 1985, 1981, 1980, 1976, 1975, 1972, 1971, 1970, 1969, 1967, 1966, 1965, 1964, 1963, 1962, 1961, 1960, 1958, 1957, 1956, 1955, 1954, 1952, 1951, 1950, 1949, 1948, 1947, 1946, 1945, 1944, 1942, 1940, 1939, 1938, 1937, 1936, 1935, 1934, 1933, 1932, 1931, 1930, 1929, 1928, 1927, 1926, 1925, 1924, 1923, 1921, 1920
851 78TH ST E	2014, 2010, 2006, 2004, 2003, 2001, 2000, 1999, 1996, 1995, 1992, 1991, 1990, 1986, 1985, 1981, 1980, 1976, 1975, 1972, 1971, 1970, 1969, 1967, 1966, 1965, 1964, 1963, 1962, 1961, 1960, 1958, 1957, 1956, 1955, 1954, 1952, 1950, 1949, 1948, 1947, 1946, 1945, 1944, 1942, 1940, 1939, 1938, 1937, 1936, 1935, 1934, 1933, 1932, 1931, 1930, 1929, 1928, 1927, 1926, 1925, 1924, 1923, 1921, 1920
851 79TH ST E	2014, 2010, 2006, 2004, 2003, 2001, 2000, 1999, 1996, 1995, 1992, 1991, 1990, 1986, 1985, 1981, 1980, 1976, 1975, 1972, 1971, 1970, 1969, 1967, 1966, 1965, 1964, 1963, 1962, 1961, 1960, 1958, 1957, 1956, 1955, 1954, 1952, 1950, 1949, 1948, 1947, 1946, 1945, 1944, 1942, 1940, 1939, 1938, 1937, 1936, 1935, 1934, 1933, 1932, 1931, 1930, 1929, 1928, 1927, 1926, 1925, 1924, 1923, 1921, 1920
851 80TH ST E	2014, 2010, 2006, 2004, 2003, 2001, 2000, 1999, 1996, 1995, 1992, 1991, 1990, 1986, 1985, 1981, 1980, 1976, 1975, 1972, 1971, 1970, 1969, 1967, 1966, 1965, 1964, 1963, 1962, 1961, 1960, 1958, 1957, 1956, 1955, 1954, 1952, 1950, 1949, 1948, 1947, 1946, 1945, 1944, 1942, 1940, 1939, 1938, 1937, 1936, 1935, 1934, 1933, 1932, 1931, 1930, 1929, 1928, 1927, 1926, 1925, 1924, 1923, 1921, 1920
851 E 77TH	2014, 2010, 2006, 2004, 2003, 2001, 2000, 1999, 1996, 1995, 1992, 1991, 1985, 1980, 1976, 1975, 1972, 1970, 1969, 1967, 1966, 1965, 1964, 1963, 1962, 1961, 1960, 1958, 1957, 1956, 1955, 1954, 1952, 1951, 1950, 1949, 1948, 1947, 1946, 1945, 1944, 1940, 1939, 1938, 1936, 1935, 1934, 1932, 1931, 1930, 1928, 1927, 1926, 1925, 1924, 1923, 1921, 1920
851 E 77TH ST	2014, 2010, 2004, 2003, 2001, 2000, 1999, 1996, 1995, 1992, 1991, 1990, 1986, 1985, 1981, 1980, 1976, 1975, 1972, 1971, 1970, 1969, 1967, 1966, 1965, 1964, 1963, 1962, 1961, 1960, 1957, 1956, 1955, 1954, 1952, 1951, 1950, 1949, 1948, 1947, 1946, 1945, 1944, 1942, 1940, 1939, 1938, 1937, 1936, 1935, 1934, 1933, 1932, 1931, 1930, 1929, 1928, 1927, 1926, 1925, 1924, 1923, 1921, 1920
851 E 78TH	2014, 2010, 2006, 2004, 2003, 2001, 2000, 1999, 1996, 1995, 1992, 1991, 1985, 1980, 1976, 1975, 1972, 1970, 1969, 1967, 1966, 1965, 1964, 1963, 1961, 1960, 1958, 1957, 1956, 1955, 1954, 1952, 1951, 1950, 1949, 1948, 1947, 1946, 1945, 1944, 1940, 1939, 1938, 1936, 1935, 1934, 1932, 1931, 1930, 1929, 1928, 1927, 1926, 1925, 1924, 1923, 1921, 1920
851 E 78TH ST	2014, 2010, 2004, 2003, 2001, 2000, 1999, 1996, 1995, 1992, 1991, 1990, 1986, 1985, 1981, 1980, 1976, 1975, 1972, 1971, 1970, 1969, 1966, 1965, 1964, 1963, 1962, 1961, 1960, 1957, 1956, 1955, 1954, 1952, 1951, 1950, 1949, 1948, 1947, 1946, 1945, 1944, 1942, 1940, 1939, 1938, 1937, 1936, 1935, 1934, 1933, 1932, 1931, 1930, 1929, 1928, 1927, 1926, 1925, 1924, 1923, 1921, 1920
851 E 80TH ST	2014, 2010, 2004, 2003, 2001, 2000, 1999, 1996, 1995, 1992, 1991, 1990, 1986, 1985, 1981, 1980, 1976, 1975, 1972, 1971, 1970, 1969, 1967, 1966, 1965, 1964, 1963, 1962, 1961, 1960, 1958, 1957, 1956, 1955, 1954, 1952, 1951, 1950, 1949, 1948, 1947, 1946, 1945, 1944, 1942, 1940, 1939, 1938, 1937, 1936, 1935, 1934, 1933, 1932, 1931, 1930, 1929, 1928, 1927, 1926, 1925, 1924, 1923, 1921, 1920
852 78TH ST E	2014, 2010, 2006, 2004, 2003, 2001, 2000, 1999, 1996, 1995, 1992, 1991, 1990, 1986, 1985, 1981, 1980, 1976, 1975, 1972, 1971, 1970, 1969, 1967, 1966, 1965, 1964, 1963, 1962, 1961, 1960, 1958, 1957, 1956, 1955, 1954, 1952, 1950, 1949, 1948, 1947, 1946, 1945, 1944, 1942, 1940, 1939, 1938, 1937, 1936, 1935, 1934, 1933, 1932, 1931, 1930, 1929, 1928, 1927, 1926, 1925, 1924, 1923, 1921, 1920

Address Researched	Address Not Identified in Research Source
852 79TH ST E	2014, 2010, 2006, 2004, 2003, 2001, 2000, 1999, 1996, 1995, 1992, 1991, 1990, 1986, 1985, 1981, 1980, 1976, 1975, 1972, 1971, 1970, 1969, 1967, 1966, 1965, 1964, 1963, 1962, 1961, 1960, 1958, 1957, 1956, 1955, 1954, 1952, 1950, 1949, 1948, 1947, 1946, 1945, 1944, 1942, 1940, 1939, 1938, 1937, 1936, 1935, 1934, 1933, 1932, 1931, 1930, 1929, 1928, 1927, 1926, 1925, 1924, 1923, 1921, 1920
852 E 77TH	2014, 2010, 2006, 2004, 2003, 2001, 2000, 1999, 1996, 1995, 1992, 1991, 1990, 1986, 1985, 1980, 1976, 1975, 1972, 1970, 1969, 1967, 1966, 1965, 1964, 1963, 1961, 1960, 1958, 1957, 1956, 1955, 1954, 1952, 1951, 1950, 1949, 1948, 1947, 1946, 1945, 1944, 1940, 1939, 1938, 1937, 1936, 1935, 1934, 1933, 1932, 1931, 1930, 1929, 1928, 1927, 1926, 1925, 1924, 1923, 1921, 1920
852 E 77TH ST	2014, 2010, 2004, 2003, 2001, 2000, 1999, 1996, 1995, 1992, 1991, 1990, 1986, 1985, 1981, 1980, 1976, 1975, 1972, 1971, 1970, 1969, 1966, 1965, 1964, 1963, 1962, 1961, 1960, 1957, 1956, 1955, 1954, 1952, 1951, 1950, 1949, 1948, 1947, 1946, 1945, 1944, 1942, 1940, 1939, 1938, 1937, 1936, 1935, 1934, 1933, 1932, 1931, 1930, 1929, 1928, 1927, 1926, 1925, 1924, 1923, 1921, 1920
852 E 78TH ST	2014, 2010, 2006, 2004, 2003, 2001, 2000, 1999, 1996, 1995, 1992, 1991, 1990, 1986, 1985, 1981, 1980, 1976, 1975, 1972, 1971, 1970, 1969, 1967, 1966, 1965, 1964, 1963, 1962, 1961, 1960, 1957, 1956, 1955, 1954, 1952, 1951, 1950, 1949, 1948, 1947, 1946, 1945, 1944, 1942, 1940, 1939, 1938, 1937, 1936, 1935, 1934, 1933, 1932, 1931, 1930, 1929, 1928, 1927, 1926, 1925, 1924, 1923, 1921, 1920
853 78TH ST E	2014, 2010, 2006, 2004, 2003, 2001, 2000, 1999, 1996, 1995, 1992, 1991, 1990, 1986, 1985, 1981, 1980, 1976, 1975, 1972, 1971, 1970, 1969, 1967, 1966, 1965, 1964, 1963, 1962, 1961, 1960, 1958, 1957, 1956, 1955, 1954, 1952, 1950, 1949, 1948, 1947, 1946, 1945, 1944, 1942, 1940, 1939, 1938, 1937, 1936, 1935, 1934, 1933, 1932, 1931, 1930, 1929, 1928, 1927, 1926, 1925, 1924, 1923, 1921, 1920
853 E 77TH ST	2014, 2010, 2004, 2003, 2001, 2000, 1999, 1996, 1995, 1992, 1991, 1990, 1986, 1985, 1981, 1980, 1976, 1975, 1972, 1971, 1970, 1969, 1967, 1966, 1965, 1964, 1963, 1962, 1961, 1960, 1958, 1957, 1956, 1955, 1954, 1952, 1951, 1950, 1949, 1948, 1947, 1946, 1945, 1944, 1942, 1940, 1939, 1938, 1937, 1936, 1935, 1934, 1933, 1932, 1931, 1930, 1929, 1928, 1927, 1926, 1925, 1924, 1923, 1921, 1920
853 E 78TH	2014, 2010, 2006, 2004, 2003, 2001, 2000, 1999, 1996, 1995, 1992, 1991, 1990, 1986, 1985, 1980, 1976, 1975, 1972, 1971, 1970, 1969, 1967, 1966, 1965, 1964, 1963, 1962, 1961, 1960, 1958, 1957, 1956, 1955, 1954, 1952, 1951, 1950, 1949, 1948, 1947, 1946, 1945, 1944, 1940, 1939, 1938, 1936, 1935, 1934, 1933, 1932, 1931, 1930, 1929, 1928, 1927, 1926, 1925, 1924, 1923, 1921, 1920
853 E 78TH ST	2014, 2010, 2004, 2003, 2001, 2000, 1999, 1996, 1995, 1992, 1991, 1990, 1986, 1985, 1981, 1980, 1976, 1975, 1972, 1971, 1970, 1969, 1967, 1966, 1965, 1964, 1963, 1962, 1961, 1960, 1958, 1957, 1956, 1955, 1954, 1952, 1951, 1950, 1949, 1948, 1947, 1946, 1945, 1944, 1942, 1940, 1939, 1938, 1937, 1936, 1935, 1934, 1933, 1932, 1931, 1930, 1929, 1928, 1927, 1926, 1925, 1924, 1923, 1921, 1920
854 77TH ST E	2014, 2010, 2006, 2004, 2003, 2001, 2000, 1999, 1996, 1995, 1992, 1991, 1990, 1986, 1985, 1981, 1980, 1976, 1975, 1972, 1971, 1970, 1969, 1967, 1966, 1965, 1964, 1963, 1962, 1961, 1960, 1958, 1957, 1956, 1955, 1954, 1952, 1950, 1949, 1948, 1947, 1946, 1945, 1944, 1942, 1940, 1939, 1938, 1937, 1936, 1935, 1934, 1933, 1932, 1931, 1930, 1929, 1928, 1927, 1926, 1925, 1924, 1923, 1921, 1920
854 78TH ST E	2014, 2010, 2006, 2004, 2003, 2001, 2000, 1999, 1996, 1995, 1992, 1991, 1990, 1986, 1985, 1981, 1980, 1976, 1975, 1972, 1971, 1970, 1969, 1967, 1966, 1965, 1964, 1963, 1962, 1961, 1960, 1958, 1957, 1956, 1955, 1954, 1952, 1950, 1949, 1948, 1947, 1946, 1945, 1944, 1942, 1940, 1939, 1938, 1937, 1936, 1935, 1934, 1933, 1932, 1931, 1930, 1929, 1928, 1927, 1926, 1925, 1924, 1923, 1921, 1920
854 E 77TH ST	2014, 2010, 2004, 2003, 2001, 2000, 1999, 1996, 1995, 1992, 1991, 1990, 1986, 1985, 1981, 1980, 1976, 1975, 1972, 1971, 1970, 1969, 1966, 1965, 1964, 1963, 1962, 1961, 1960, 1957, 1956, 1955, 1954, 1952, 1951, 1950, 1949, 1948, 1947, 1946, 1945, 1944, 1942, 1940, 1939, 1938, 1937, 1936, 1935, 1934, 1933, 1932, 1931, 1930, 1929, 1928, 1927, 1926, 1925, 1924, 1923, 1921, 1920

Address Researched	Address Not Identified in Research Source
854 E 78TH ST	2014, 2010, 2006, 2004, 2003, 2001, 2000, 1999, 1996, 1995, 1992, 1991, 1990, 1986, 1985, 1981, 1980, 1976, 1975, 1972, 1971, 1970, 1969, 1967, 1966, 1965, 1964, 1963, 1962, 1961, 1960, 1957, 1956, 1955, 1954, 1952, 1951, 1950, 1949, 1948, 1947, 1946, 1945, 1944, 1942, 1940, 1939, 1938, 1937, 1936, 1935, 1934, 1933, 1932, 1931, 1930, 1929, 1928, 1927, 1926, 1925, 1924, 1923, 1921, 1920
854 E 79TH ST	2014, 2010, 2004, 2003, 2001, 2000, 1999, 1996, 1995, 1992, 1991, 1990, 1986, 1985, 1981, 1980, 1976, 1975, 1972, 1971, 1970, 1969, 1967, 1966, 1965, 1964, 1963, 1962, 1961, 1960, 1958, 1957, 1956, 1955, 1954, 1952, 1951, 1950, 1949, 1948, 1947, 1946, 1945, 1944, 1942, 1940, 1939, 1938, 1937, 1936, 1935, 1934, 1933, 1932, 1931, 1930, 1929, 1928, 1927, 1926, 1925, 1924, 1923, 1921, 1920
855 77TH ST E	2014, 2010, 2006, 2004, 2003, 2001, 2000, 1999, 1996, 1995, 1992, 1991, 1990, 1986, 1985, 1981, 1980, 1976, 1975, 1972, 1971, 1970, 1969, 1967, 1966, 1965, 1964, 1963, 1962, 1961, 1960, 1958, 1957, 1956, 1955, 1954, 1952, 1950, 1949, 1948, 1947, 1946, 1945, 1944, 1942, 1940, 1939, 1938, 1937, 1936, 1935, 1934, 1933, 1932, 1931, 1930, 1929, 1928, 1927, 1926, 1925, 1924, 1923, 1921, 1920
855 78TH ST E	2014, 2010, 2006, 2004, 2003, 2001, 2000, 1999, 1996, 1995, 1992, 1991, 1990, 1986, 1985, 1981, 1980, 1976, 1975, 1972, 1971, 1970, 1969, 1967, 1966, 1965, 1964, 1963, 1962, 1961, 1960, 1958, 1957, 1956, 1955, 1954, 1952, 1950, 1949, 1948, 1947, 1946, 1945, 1944, 1942, 1940, 1939, 1938, 1937, 1936, 1935, 1934, 1933, 1932, 1931, 1930, 1929, 1928, 1927, 1926, 1925, 1924, 1923, 1921, 1920
855 79TH ST E	2014, 2010, 2006, 2004, 2003, 2001, 2000, 1999, 1996, 1995, 1992, 1991, 1990, 1986, 1985, 1981, 1980, 1976, 1975, 1972, 1971, 1970, 1969, 1967, 1966, 1965, 1964, 1963, 1962, 1961, 1960, 1958, 1957, 1956, 1955, 1954, 1952, 1950, 1949, 1948, 1947, 1946, 1945, 1944, 1942, 1940, 1939, 1938, 1937, 1936, 1935, 1934, 1933, 1932, 1931, 1930, 1929, 1928, 1927, 1926, 1925, 1924, 1923, 1921, 1920
855 E 77TH	2014, 2010, 2006, 2004, 2003, 2001, 2000, 1999, 1996, 1995, 1992, 1991, 1985, 1981, 1980, 1976, 1975, 1972, 1970, 1969, 1967, 1966, 1965, 1964, 1963, 1961, 1960, 1958, 1957, 1956, 1955, 1954, 1952, 1951, 1950, 1949, 1948, 1947, 1946, 1945, 1944, 1940, 1939, 1938, 1936, 1935, 1934, 1932, 1931, 1930, 1928, 1927, 1926, 1925, 1924, 1923, 1921, 1920
855 E 77TH ST	2014, 2010, 2004, 2003, 2001, 2000, 1999, 1996, 1995, 1992, 1991, 1990, 1986, 1985, 1981, 1980, 1976, 1975, 1972, 1971, 1970, 1969, 1966, 1965, 1964, 1963, 1962, 1961, 1960, 1957, 1956, 1955, 1954, 1952, 1951, 1950, 1949, 1948, 1947, 1946, 1945, 1944, 1942, 1940, 1939, 1938, 1937, 1936, 1935, 1934, 1933, 1932, 1931, 1930, 1929, 1928, 1927, 1926, 1925, 1924, 1923, 1921, 1920
855 E 78TH	2014, 2010, 2006, 2004, 2003, 2001, 2000, 1999, 1996, 1995, 1992, 1991, 1985, 1981, 1980, 1976, 1975, 1972, 1971, 1970, 1969, 1967, 1966, 1965, 1964, 1963, 1962, 1961, 1960, 1958, 1957, 1956, 1955, 1954, 1952, 1951, 1950, 1949, 1948, 1947, 1946, 1945, 1944, 1940, 1939, 1938, 1936, 1935, 1934, 1932, 1931, 1930, 1928, 1927, 1926, 1925, 1924, 1923, 1921, 1920
855 E 78TH ST	2014, 2010, 2004, 2003, 2001, 2000, 1999, 1996, 1995, 1992, 1991, 1990, 1986, 1985, 1981, 1980, 1976, 1975, 1972, 1971, 1970, 1969, 1967, 1966, 1965, 1964, 1963, 1962, 1961, 1960, 1957, 1956, 1955, 1954, 1952, 1951, 1950, 1949, 1948, 1947, 1946, 1945, 1944, 1942, 1940, 1939, 1938, 1937, 1936, 1935, 1934, 1933, 1932, 1931, 1930, 1929, 1928, 1927, 1926, 1925, 1924, 1923, 1921, 1920
856 77TH ST E	2014, 2010, 2006, 2004, 2003, 2001, 2000, 1999, 1996, 1995, 1992, 1991, 1990, 1986, 1985, 1981, 1980, 1976, 1975, 1972, 1971, 1970, 1969, 1967, 1966, 1965, 1964, 1963, 1962, 1961, 1960, 1958, 1957, 1956, 1955, 1954, 1952, 1950, 1949, 1948, 1947, 1946, 1945, 1944, 1942, 1940, 1939, 1938, 1937, 1936, 1935, 1934, 1933, 1932, 1931, 1930, 1929, 1928, 1927, 1926, 1925, 1924, 1923, 1921, 1920
856 79TH ST E	2014, 2010, 2006, 2004, 2003, 2001, 2000, 1999, 1996, 1995, 1992, 1991, 1990, 1986, 1985, 1981, 1980, 1976, 1975, 1972, 1971, 1970, 1969, 1967, 1966, 1965, 1964, 1963, 1962, 1961, 1960, 1958, 1957, 1956, 1955, 1954, 1952, 1950, 1949, 1948, 1947, 1946, 1945, 1944, 1942, 1940, 1939, 1938, 1937, 1936, 1935, 1934, 1933, 1932, 1931, 1930, 1929, 1928, 1927, 1926, 1925, 1924, 1923, 1921, 1920

Address Researched	Address Not Identified in Research Source
856 E 77TH ST	2014, 2010, 2004, 2003, 2001, 2000, 1999, 1996, 1995, 1992, 1991, 1990, 1986, 1985, 1981, 1980, 1976, 1975, 1972, 1971, 1970, 1969, 1967, 1966, 1965, 1964, 1963, 1962, 1961, 1960, 1958, 1957, 1956, 1955, 1954, 1952, 1951, 1950, 1949, 1948, 1947, 1946, 1945, 1944, 1942, 1940, 1939, 1938, 1937, 1936, 1935, 1934, 1933, 1932, 1931, 1930, 1929, 1928, 1927, 1926, 1925, 1924, 1923, 1921, 1920
856 E 79TH	2014, 2010, 2006, 2004, 2003, 2001, 2000, 1999, 1996, 1995, 1992, 1991, 1985, 1980, 1976, 1975, 1972, 1970, 1969, 1967, 1966, 1965, 1964, 1963, 1962, 1961, 1960, 1958, 1957, 1956, 1955, 1954, 1952, 1951, 1950, 1949, 1948, 1947, 1946, 1945, 1944, 1940, 1939, 1938, 1936, 1935, 1934, 1932, 1931, 1930, 1929, 1928, 1927, 1926, 1925, 1924, 1923, 1921, 1920
856 E 79TH ST	2014, 2010, 2004, 2003, 2001, 2000, 1999, 1996, 1995, 1992, 1991, 1990, 1986, 1985, 1981, 1980, 1976, 1975, 1972, 1971, 1970, 1969, 1966, 1965, 1964, 1963, 1962, 1961, 1960, 1958, 1957, 1956, 1955, 1954, 1952, 1951, 1950, 1949, 1948, 1947, 1946, 1945, 1944, 1942, 1940, 1939, 1938, 1937, 1936, 1935, 1934, 1933, 1932, 1931, 1930, 1929, 1928, 1927, 1926, 1925, 1924, 1923, 1921, 1920
857 79TH ST E	2014, 2010, 2006, 2004, 2003, 2001, 2000, 1999, 1996, 1995, 1992, 1991, 1990, 1986, 1985, 1981, 1980, 1976, 1975, 1972, 1971, 1970, 1969, 1967, 1966, 1965, 1964, 1963, 1962, 1961, 1960, 1958, 1957, 1956, 1955, 1954, 1952, 1950, 1949, 1948, 1947, 1946, 1945, 1944, 1942, 1940, 1939, 1938, 1937, 1936, 1935, 1934, 1933, 1932, 1931, 1930, 1929, 1928, 1927, 1926, 1925, 1924, 1923, 1921, 1920
857 E 77TH ST	2014, 2010, 2004, 2003, 2001, 2000, 1999, 1996, 1995, 1992, 1991, 1990, 1986, 1985, 1981, 1980, 1976, 1975, 1972, 1971, 1970, 1969, 1967, 1966, 1965, 1964, 1963, 1962, 1961, 1960, 1958, 1957, 1956, 1955, 1954, 1952, 1951, 1950, 1949, 1948, 1947, 1946, 1945, 1944, 1942, 1940, 1939, 1938, 1937, 1936, 1935, 1934, 1933, 1932, 1931, 1930, 1929, 1928, 1927, 1926, 1925, 1924, 1923, 1921, 1920
858 78TH ST E	2014, 2010, 2006, 2004, 2003, 2001, 2000, 1999, 1996, 1995, 1992, 1991, 1990, 1986, 1985, 1981, 1980, 1976, 1975, 1972, 1971, 1970, 1969, 1967, 1966, 1965, 1964, 1963, 1962, 1961, 1960, 1958, 1957, 1956, 1955, 1954, 1952, 1950, 1949, 1948, 1947, 1946, 1945, 1944, 1942, 1940, 1939, 1938, 1937, 1936, 1935, 1934, 1933, 1932, 1931, 1930, 1929, 1928, 1927, 1926, 1925, 1924, 1923, 1921, 1920
858 E 78TH ST	2014, 2010, 2006, 2004, 2003, 2001, 2000, 1999, 1996, 1995, 1992, 1991, 1990, 1986, 1985, 1981, 1980, 1976, 1975, 1972, 1971, 1970, 1969, 1967, 1966, 1965, 1964, 1963, 1962, 1961, 1960, 1957, 1956, 1955, 1954, 1952, 1951, 1950, 1949, 1948, 1947, 1946, 1945, 1944, 1942, 1940, 1939, 1938, 1937, 1936, 1935, 1934, 1933, 1932, 1931, 1930, 1929, 1928, 1927, 1926, 1925, 1924, 1923, 1921, 1920
859 77TH ST E	2014, 2010, 2006, 2004, 2003, 2001, 2000, 1999, 1996, 1995, 1992, 1991, 1990, 1986, 1985, 1981, 1980, 1976, 1975, 1972, 1971, 1970, 1969, 1967, 1966, 1965, 1964, 1963, 1962, 1961, 1960, 1958, 1957, 1956, 1955, 1954, 1952, 1950, 1949, 1948, 1947, 1946, 1945, 1944, 1942, 1940, 1939, 1938, 1937, 1936, 1935, 1934, 1933, 1932, 1931, 1930, 1929, 1928, 1927, 1926, 1925, 1924, 1923, 1921, 1920
859 78TH ST E	2014, 2010, 2006, 2004, 2003, 2001, 2000, 1999, 1996, 1995, 1992, 1991, 1990, 1986, 1985, 1981, 1980, 1976, 1975, 1972, 1971, 1970, 1969, 1967, 1966, 1965, 1964, 1963, 1962, 1961, 1960, 1958, 1957, 1956, 1955, 1954, 1952, 1950, 1949, 1948, 1947, 1946, 1945, 1944, 1942, 1940, 1939, 1938, 1937, 1936, 1935, 1934, 1933, 1932, 1931, 1930, 1929, 1928, 1927, 1926, 1925, 1924, 1923, 1921, 1920
859 E 77TH ST	2014, 2010, 2004, 2003, 2001, 2000, 1999, 1996, 1995, 1992, 1991, 1990, 1986, 1985, 1981, 1980, 1976, 1975, 1972, 1971, 1970, 1969, 1967, 1966, 1965, 1964, 1963, 1962, 1961, 1960, 1957, 1956, 1955, 1954, 1952, 1951, 1950, 1949, 1948, 1947, 1946, 1945, 1944, 1942, 1940, 1939, 1938, 1937, 1936, 1935, 1934, 1933, 1932, 1931, 1930, 1929, 1928, 1927, 1926, 1925, 1924, 1923, 1921, 1920
859 E 77th St	2014, 2006, 2004, 2003, 2001, 2000, 1999, 1996, 1995, 1992, 1991, 1990, 1986, 1985, 1981, 1980, 1976, 1975, 1972, 1971, 1970, 1969, 1967, 1966, 1965, 1964, 1963, 1962, 1961, 1960, 1958, 1957, 1956, 1955, 1954, 1952, 1951, 1950, 1949, 1948, 1947, 1946, 1945, 1944, 1942, 1940, 1939, 1938, 1937, 1936, 1935, 1934, 1933, 1932, 1931, 1930, 1929, 1928, 1927, 1926, 1925, 1924, 1923, 1921, 1920

Address Researched	Address Not Identified in Research Source
859 E 78TH	2014, 2010, 2006, 2004, 2003, 2001, 2000, 1999, 1996, 1995, 1992, 1991, 1990, 1985, 1980, 1976, 1975, 1972, 1970, 1969, 1967, 1966, 1965, 1964, 1963, 1961, 1960, 1958, 1957, 1956, 1955, 1954, 1952, 1951, 1950, 1949, 1948, 1947, 1946, 1945, 1944, 1942, 1940, 1939, 1938, 1936, 1935, 1934, 1932, 1931, 1930, 1928, 1927, 1926, 1925, 1924, 1923, 1921, 1920
859 E 78TH ST	2014, 2010, 2004, 2003, 2001, 2000, 1999, 1996, 1995, 1992, 1991, 1990, 1986, 1985, 1981, 1980, 1976, 1975, 1972, 1971, 1970, 1969, 1967, 1966, 1965, 1964, 1963, 1962, 1961, 1960, 1957, 1956, 1955, 1954, 1952, 1951, 1950, 1949, 1948, 1947, 1946, 1945, 1944, 1942, 1940, 1939, 1938, 1937, 1936, 1935, 1934, 1933, 1932, 1931, 1930, 1929, 1928, 1927, 1926, 1925, 1924, 1923, 1921, 1920
900 1/2 E 79TH	2014, 2010, 2006, 2004, 2003, 2001, 2000, 1999, 1996, 1995, 1992, 1991, 1990, 1985, 1980, 1976, 1975, 1972, 1971, 1970, 1969, 1967, 1966, 1965, 1964, 1963, 1962, 1961, 1960, 1958, 1957, 1956, 1955, 1954, 1952, 1951, 1950, 1949, 1948, 1947, 1946, 1945, 1944, 1942, 1940, 1939, 1938, 1937, 1936, 1935, 1934, 1933, 1932, 1931, 1930, 1929, 1928, 1927, 1926, 1925, 1924, 1923, 1921, 1920
900 E 79TH ST	2014, 2010, 2006, 2004, 2003, 2001, 2000, 1999, 1996, 1995, 1992, 1991, 1990, 1986, 1985, 1981, 1980, 1976, 1975, 1972, 1971, 1970, 1969, 1966, 1965, 1964, 1963, 1962, 1961, 1960, 1957, 1956, 1955, 1954, 1952, 1951, 1950, 1949, 1948, 1947, 1946, 1945, 1944, 1942, 1940, 1939, 1938, 1937, 1936, 1935, 1934, 1933, 1932, 1931, 1930, 1929, 1928, 1927, 1926, 1925, 1924, 1923, 1921, 1920
902 1/2 E 79TH	2014, 2010, 2006, 2004, 2003, 2001, 2000, 1999, 1996, 1995, 1992, 1991, 1990, 1986, 1985, 1980, 1976, 1975, 1972, 1971, 1970, 1969, 1967, 1966, 1965, 1964, 1963, 1962, 1961, 1960, 1958, 1957, 1956, 1955, 1954, 1952, 1951, 1950, 1949, 1948, 1947, 1946, 1945, 1944, 1942, 1940, 1939, 1938, 1937, 1936, 1935, 1934, 1933, 1932, 1931, 1930, 1929, 1928, 1927, 1926, 1925, 1924, 1923, 1921, 1920
902 78TH ST E	2014, 2010, 2006, 2004, 2003, 2001, 2000, 1999, 1996, 1995, 1992, 1991, 1990, 1986, 1985, 1981, 1980, 1976, 1975, 1972, 1971, 1970, 1969, 1967, 1966, 1965, 1964, 1963, 1962, 1961, 1960, 1958, 1957, 1956, 1955, 1954, 1952, 1950, 1949, 1948, 1947, 1946, 1945, 1944, 1942, 1940, 1939, 1938, 1937, 1936, 1935, 1934, 1933, 1932, 1931, 1930, 1929, 1928, 1927, 1926, 1925, 1924, 1923, 1921, 1920
902 E 79TH	2014, 2010, 2006, 2004, 2003, 2001, 2000, 1999, 1996, 1995, 1992, 1991, 1990, 1986, 1985, 1980, 1976, 1975, 1972, 1971, 1970, 1969, 1967, 1966, 1965, 1964, 1963, 1961, 1960, 1958, 1957, 1956, 1955, 1954, 1952, 1951, 1950, 1949, 1948, 1947, 1946, 1945, 1944, 1942, 1940, 1939, 1938, 1937, 1936, 1935, 1934, 1933, 1932, 1931, 1930, 1929, 1928, 1927, 1926, 1925, 1924, 1923, 1921, 1920
903 79TH ST E	2014, 2010, 2006, 2004, 2003, 2001, 2000, 1999, 1996, 1995, 1992, 1991, 1990, 1986, 1985, 1981, 1980, 1976, 1975, 1972, 1971, 1970, 1969, 1967, 1966, 1965, 1964, 1963, 1962, 1961, 1960, 1958, 1957, 1956, 1955, 1954, 1952, 1950, 1949, 1948, 1947, 1946, 1945, 1944, 1942, 1940, 1939, 1938, 1937, 1936, 1935, 1934, 1933, 1932, 1931, 1930, 1929, 1928, 1927, 1926, 1925, 1924, 1923, 1921, 1920
903 E 77th St	2014, 2006, 2004, 2003, 2001, 2000, 1999, 1996, 1995, 1992, 1991, 1990, 1986, 1985, 1981, 1980, 1976, 1975, 1972, 1971, 1970, 1969, 1967, 1966, 1965, 1964, 1963, 1962, 1961, 1960, 1958, 1957, 1956, 1955, 1954, 1952, 1951, 1950, 1949, 1948, 1947, 1946, 1945, 1944, 1942, 1940, 1939, 1938, 1937, 1936, 1935, 1934, 1933, 1932, 1931, 1930, 1929, 1928, 1927, 1926, 1925, 1924, 1923, 1921, 1920
903 E 78TH	2014, 2010, 2006, 2004, 2003, 2001, 2000, 1999, 1996, 1995, 1992, 1991, 1985, 1981, 1980, 1976, 1975, 1972, 1970, 1969, 1967, 1966, 1965, 1964, 1963, 1961, 1960, 1958, 1957, 1956, 1955, 1954, 1952, 1951, 1950, 1949, 1948, 1947, 1946, 1945, 1944, 1940, 1939, 1938, 1936, 1935, 1934, 1932, 1931, 1930, 1928, 1927, 1926, 1925, 1924, 1923, 1921, 1920
903 E 79TH ST	2014, 2010, 2004, 2003, 2001, 2000, 1999, 1996, 1995, 1992, 1991, 1990, 1986, 1985, 1981, 1980, 1976, 1975, 1972, 1971, 1970, 1969, 1967, 1966, 1965, 1964, 1963, 1962, 1961, 1960, 1958, 1957, 1956, 1955, 1954, 1952, 1951, 1950, 1949, 1948, 1947, 1946, 1945, 1944, 1942, 1940, 1939, 1938, 1937, 1936, 1935, 1934, 1933, 1932, 1931, 1930, 1929, 1928, 1927, 1926, 1925, 1924, 1923, 1921, 1920

Address Researched	Address Not Identified in Research Source
906 78TH ST E	2014, 2010, 2006, 2004, 2003, 2001, 2000, 1999, 1996, 1995, 1992, 1991, 1990, 1986, 1985, 1981, 1980, 1976, 1975, 1972, 1971, 1970, 1969, 1967, 1966, 1965, 1964, 1963, 1962, 1961, 1960, 1958, 1957, 1956, 1955, 1954, 1952, 1950, 1949, 1948, 1947, 1946, 1945, 1944, 1942, 1940, 1939, 1938, 1937, 1936, 1935, 1934, 1933, 1932, 1931, 1930, 1929, 1928, 1927, 1926, 1925, 1924, 1923, 1921, 1920
907 78TH ST E	2014, 2010, 2006, 2004, 2003, 2001, 2000, 1999, 1996, 1995, 1992, 1991, 1990, 1986, 1985, 1981, 1980, 1976, 1975, 1972, 1971, 1970, 1969, 1967, 1966, 1965, 1964, 1963, 1962, 1961, 1960, 1958, 1957, 1956, 1955, 1954, 1952, 1950, 1949, 1948, 1947, 1946, 1945, 1944, 1942, 1940, 1939, 1938, 1937, 1936, 1935, 1934, 1933, 1932, 1931, 1930, 1929, 1928, 1927, 1926, 1925, 1924, 1923, 1921, 1920
907 79TH ST E	2014, 2010, 2006, 2004, 2003, 2001, 2000, 1999, 1996, 1995, 1992, 1991, 1990, 1986, 1985, 1981, 1980, 1976, 1975, 1972, 1971, 1970, 1969, 1967, 1966, 1965, 1964, 1963, 1962, 1961, 1960, 1958, 1957, 1956, 1955, 1954, 1952, 1950, 1949, 1948, 1947, 1946, 1945, 1944, 1942, 1940, 1939, 1938, 1937, 1936, 1935, 1934, 1933, 1932, 1931, 1930, 1929, 1928, 1927, 1926, 1925, 1924, 1923, 1921, 1920
907 E 80th St	2014, 2006, 2004, 2003, 2001, 2000, 1999, 1996, 1995, 1992, 1991, 1990, 1986, 1985, 1981, 1980, 1976, 1975, 1972, 1971, 1970, 1969, 1967, 1966, 1965, 1964, 1963, 1962, 1961, 1960, 1958, 1957, 1956, 1955, 1954, 1952, 1951, 1950, 1949, 1948, 1947, 1946, 1945, 1944, 1942, 1940, 1939, 1938, 1937, 1936, 1935, 1934, 1933, 1932, 1931, 1930, 1929, 1928, 1927, 1926, 1925, 1924, 1923, 1921, 1920
918 E 79th St	2014, 2006, 2004, 2003, 2001, 2000, 1999, 1996, 1995, 1992, 1991, 1990, 1986, 1985, 1981, 1980, 1976, 1975, 1972, 1971, 1970, 1969, 1967, 1966, 1965, 1964, 1963, 1962, 1961, 1960, 1958, 1957, 1956, 1955, 1954, 1952, 1951, 1950, 1949, 1948, 1947, 1946, 1945, 1944, 1942, 1940, 1939, 1938, 1937, 1936, 1935, 1934, 1933, 1932, 1931, 1930, 1929, 1928, 1927, 1926, 1925, 1924, 1923, 1921, 1920



From: <u>Colleen Paine</u>
To: <u>Devin Dinapoli</u>

**Subject:** RE: public records request

**Date:** Tuesday, June 27, 2017 11:27:34 AM

Attachments: <u>image001.png</u>

There is another process for grid searches for school sites. The form can be found here: <a href="http://www.aqmd.gov/docs/default-source/aqmd-forms/Permit/ab3205-request-form.pdf?stvrsn=28">http://www.aqmd.gov/docs/default-source/aqmd-forms/Permit/ab3205-request-form.pdf?stvrsn=28</a> This may be what you are looking for, and why other AQMDs give you something different than records. You can call David Hauck at 909 396 2512, for more information.

As far as emissions records, none of these facilities have active permits, and the only inactive permit is a boiler at the school – which has been removed. There would be no emission information for me to provide. Let me know if you would like to cancel your request.

Regards, Colleen

**From:** Devin Dinapoli [mailto:ddinapoli@rinconconsultants.com]

**Sent:** Tuesday, June 27, 2017 10:54 AM **To:** Colleen Paine < CPaine@aqmd.gov> **Subject:** RE: public records request

Thank you for your response Ms. Paine. I apologize for the confusion, because as I have stated before, every other AQMD that I have worked with for the California Department of Education checklist has been able to answer this request. I believe we are most concerned with the emissions of the facilities. Is there someone else in your department that can help me with this request?

### Ms. Devin DiNapoli

**Environmental Scientist** 

Rincon Consultants, Inc.

213 788 4842

www.rinconconsultants.com

Environmental Scientists Planners Engineers

Our Los Angeles office has relocated and expanded. Please note our new address: 250 East 1st Street, Suite 301
Los Angeles, California 90012

From: Colleen Paine [mailto:CPaine@agmd.gov]

**Sent:** Tuesday, June 27, 2017 7:59 AM

To: Devin Dinapoli

**Subject:** RE: public records request

Mr. DiNapoli,

As I stated before, I can only provide records. I have no ability to determine the health effects. I can use your email as a public records request, however, I need to know what records you are requesting. Most commonly requested records are permits (also on FIND), notices of violation (on FIND), complaints, site inspections, and asbestos records. Please let me know what you would like

to request. Regards, Colleen

**From:** Devin Dinapoli [mailto:ddinapoli@rinconconsultants.com]

**Sent:** Monday, June 26, 2017 5:48 PM **To:** Colleen Paine < <u>CPaine@aqmd.gov</u>> **Subject:** RE: public records request

Hi Colleen,

According to the FINDS website, there are three permitted facilities within 1.4 mile. Because it is a low number, would you be able to assess if they may affect school inhabitants?

ID 72774 LA UNI SCH DOIST, MCKINLEY AVE SCHOOL 7812 McKinley Ave ID 137122 Romo Cabinets, 7768 S Central Ave, Los Angeles 4849 Swing Time Cleaners, 7803 So Central Avenue, Los Angeles

If not, how can I send a formal request for documents for the four sites? Or is this email sufficient?

#### Devin DiNapoli

**Environmental Scientist** 

Rincon Consultants, Inc.

213 788 4842

www.rinconconsultants.com

**Environmental Scientists Planners Engineers** 

Our Los Angeles office has relocated and expanded. Please note our new address: 250 East 1st Street, Suite 301
Los Angeles, California 90012

From: Colleen Paine [mailto:CPaine@agmd.gov]

Sent: Tuesday, June 20, 2017 9:48 AM

To: Devin Dinapoli

Subject: FW: public records request

Mr. Dinapoli,

I never heard back from you regarding my email below, and whether or not you were going to do your own search. I will cancel the request you sent on 6/13 and wait for any new requests you submit.

Regards, Colleen Paine Public Records 909 396 2594 From: Colleen Paine

**Sent:** Thursday, June 15, 2017 3:26 PM

**To:** 'Devin Dinapoli' < <a href="mailto:ddinapoli@rinconconsultants.com">ddinapoli@rinconconsultants.com</a>>

**Subject:** RE: public records request

Thank you for your response. I can send your request to another department to do a perimeter search, which may take months to process, and then additional time for us to retrieve the records for each facility. If you can do your own search and then request records for the facilities you find, it is a much quicker process. The SCAQMD is much larger than most APCDs. We have a dedicated department to process requests for public records. We are not able to make determinations about health impacts, only provide records.

Colleen

**From:** Devin Dinapoli [mailto:ddinapoli@rinconconsultants.com]

**Sent:** Thursday, June 15, 2017 3:12 PM **To:** Colleen Paine < <u>CPaine@aqmd.gov</u>> **Subject:** RE: public records request

Hi Colleen,

Thanks for following up! Generally with the APCDs that I have worked with for these California Department of Education checklists, they have been able to give me a quick "there are 7 permitted sites within ¼ mile of your site and none of them are expected to impact school inhabitants".

I'm in the field today, I'll take a look at the FINDS website in the office tomorrow.

#### Devin DiNapoli

From: Colleen Paine [mailto:CPaine@aqmd.gov]

Sent: Thursday, June 15, 2017 1:59 PM

**To:** Devin Dinapoli

Subject: RE: public records request

Mr. Dinapoli,

I'm following up on my email sent yesterday (see below). Were you able to conduct a perimeter search and retrieve the facilities? Please let me know if I can be of any assistance.

Regards, Colleen Paine

Public Records 909 396 2594

From: Colleen Paine

**Sent:** Wednesday, June 14, 2017 10:10 AM

To: 'DDINAPOLI@RINCONCONSULTANTS.COM' <DDINAPOLI@RINCONCONSULTANTS.COM>

**Subject:** public records request

Mr. Dinapoli,

#### PR - PR Request - 6/13/2017 - - - DEVIN DINAPOLI

We received your request on the link above for facilities in a ¼ mile radius from a school. We need specific facilities or addresses in order to search for records. You can use our FIND feature of our website to perform a radius search, then submit a request for each facility your search produces. Your request can ask for permits, notices of violation, complaints, site inspections, or other identifiable records. The Public Records Department can't determine if a facility would adversely affect school inhabitants.

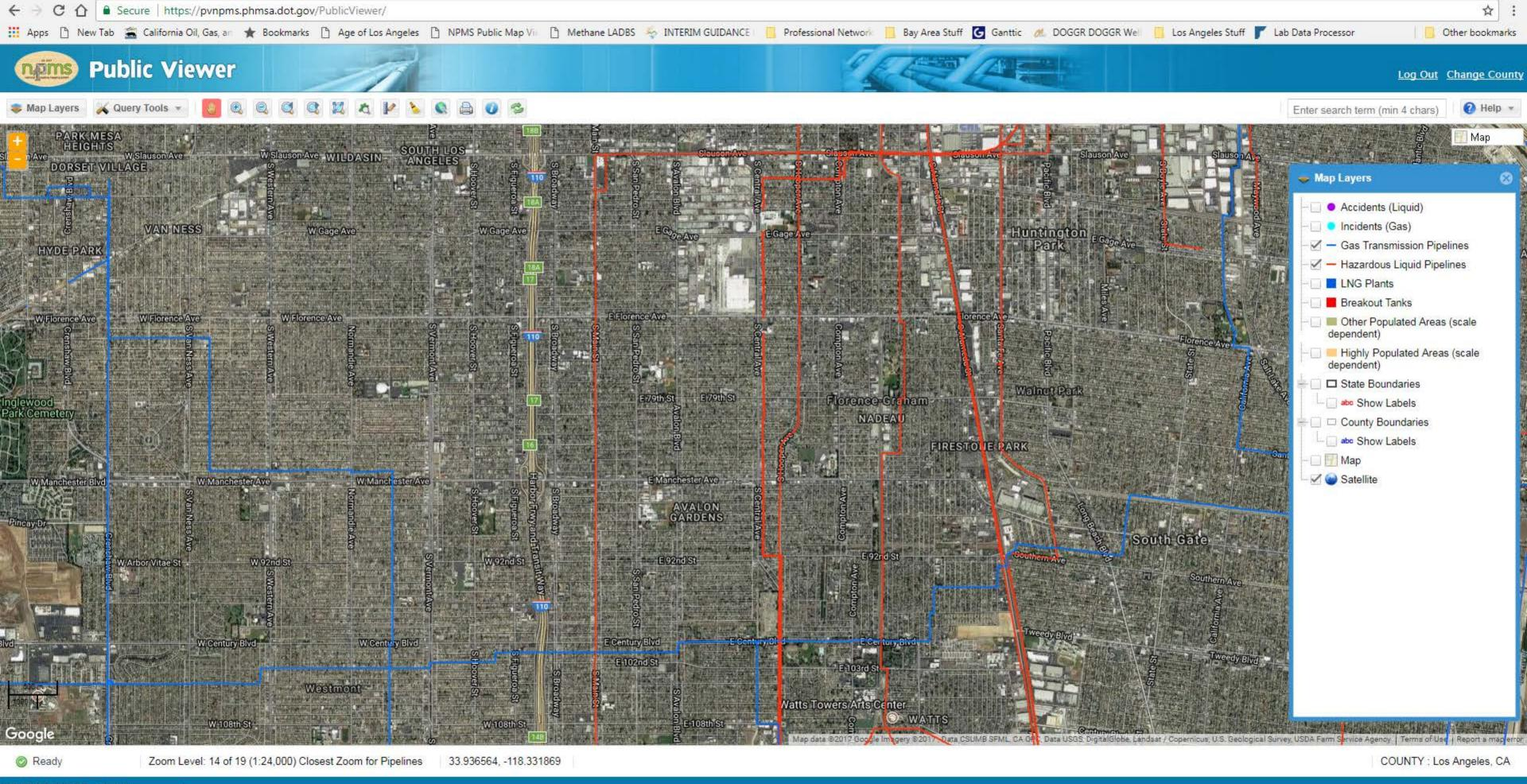
Here is a link to FIND: <a href="http://www3.aqmd.gov/webappl/fim/prog/search.aspx">http://www3.aqmd.gov/webappl/fim/prog/search.aspx</a>

Near the top of the page you will see "<u>Click here</u> for a detailed map search.". On the left side of the page that opens, choose "Querying" and fill in the address and distance you are searching. Click on the blue dots to reveal the facility that is located there.

You can view equipment lists, permits, and notices to comply, and violations in FIND on our website as well. If you want additional information, please submit one request per facility.

Regards,

Colleen Paine Public Records 909 396 2594





**Luis Ramirez**Pipeline Planning Assistant

9400 Oakdale Blvd Chatsworth, CA 91311

LRamirez5@semprautilities.com

June 28, 2017

Rincon Consultants, Inc. 250 East 1st Street, Suite 301 Los Angeles, California 90012

**Email:** Devin Dinapoli - ddinapoli@rinconconsultants.com

**Subject:** Requesting Information on Pipelines in Los Angeles

I am requesting information on any pipelines within 1,500-feet of a property at 7812 McKinley Avenue, Los Angeles, California. The site is an elementary

school, and I am asking in order to adhere to the California

**DCF:** 0803-17NC590

The Transmission Department of SoCalGas does not operate any facilities within your proposed improvement. However, SoCalGas **Northwest** Distribution Region may maintain and operate facilities within your project scope.

To assure no conflict with the **Northwest** Distribution's pipeline system, please e-mail them at **NorthwestDistributionUtilityRequest@semprautilities.com**.

Sincerely,

Luis Ramirez
Pipeline Planning Assistant
LRamirez5@semprautilities.com

June 28, 2017





July 19, 2017

To whom it may concern,


Enclosed is a copy of our Atlas Sheets with the approximate locations of our gas mains for you to post to your proposed project plans. There also may be service laterals coming from mains that are not identified on the plans. The dimensions and locations of the mains are believed to be reasonably correct but are not guaranteed.

The depths of our facilities vary and can only be confirmed by pot holing, or some other acceptable method of taking elevations.

It is extremely important that you furnish us with "signed" final plans, before construction, including profiles and subsequent plan revisions as soon as they are available. A minimum of twelve (12) weeks is needed to analyze the plans and design alterations for any conflicting facilities. Depending on the magnitude of the work involved, additional time may be required to clear the conflict.

Underground Service Alert (USA), (800) 442-4133 or (800) 227-2600, must be notified 48 hours prior to commencing work. Please keep us informed of construction schedules, pre-construction meetings, etc., so that we can schedule our work accordingly. If no action is taken on this project within 24 months, plans will be discarded.

Gamaliel Vazquez Planning Associate



From: Nguyen, Terry
To: Devin Dinapoli
Cc: Gardiner, Denise
Subject: 7812McKinley Ave

**Date:** Wednesday, June 28, 2017 11:36:23 AM

Attachments: W100-207.pdf

W098-207.pdf

Hi Devon,

Attached are LADWP Water Service Maps 100-2017 and 98-207. The school is located on map 100-207. Our water pipelines, shown in orange on these maps, are at the 386-foot system elevation zone. Copied herein is Denise Gardiner, Harbor District Engineer, which the area of interest is located in. Denise can direct you to more info if needed.

Hope this is helpful,

#### Terry

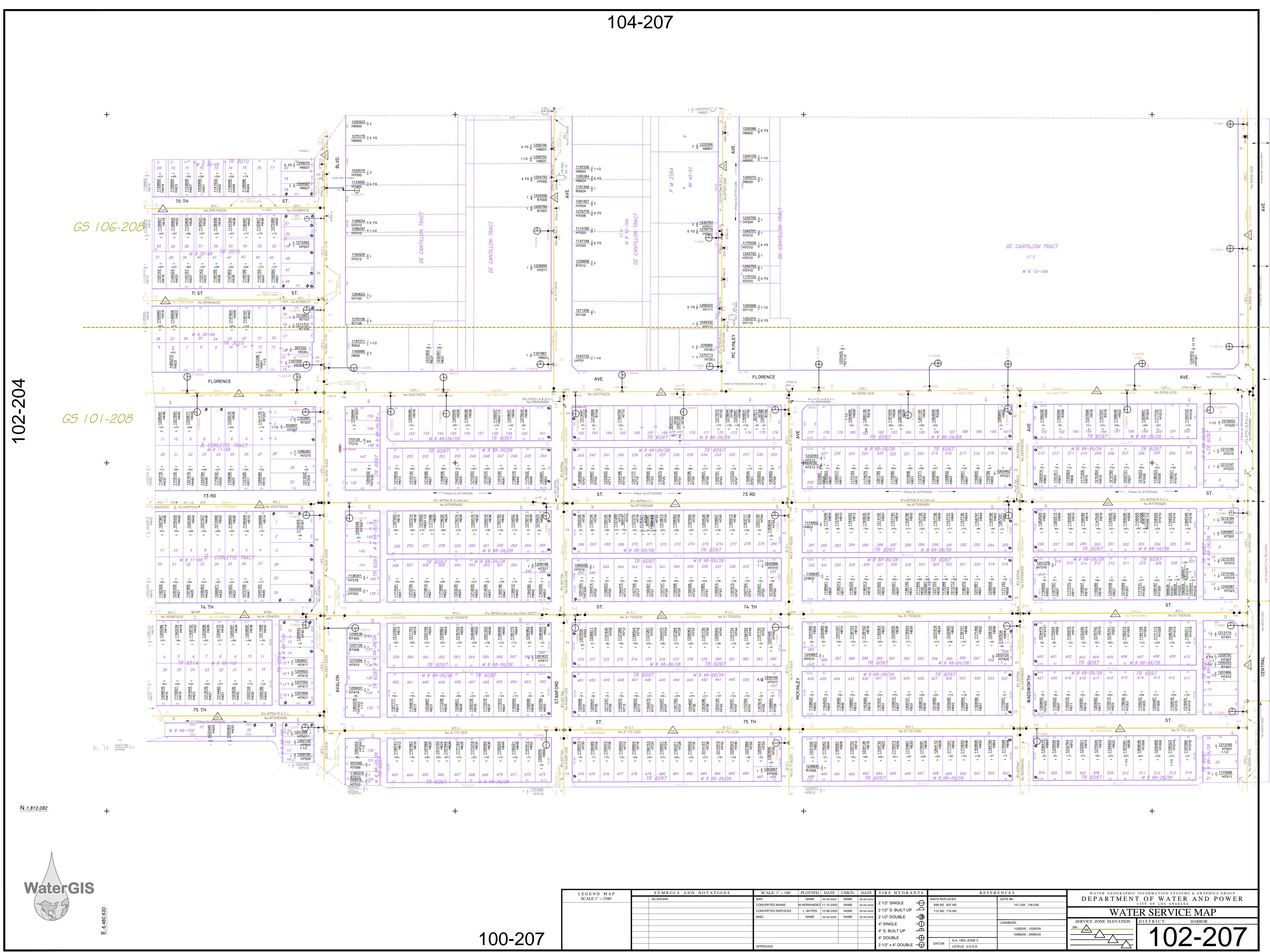
Terry Nguyen, PE

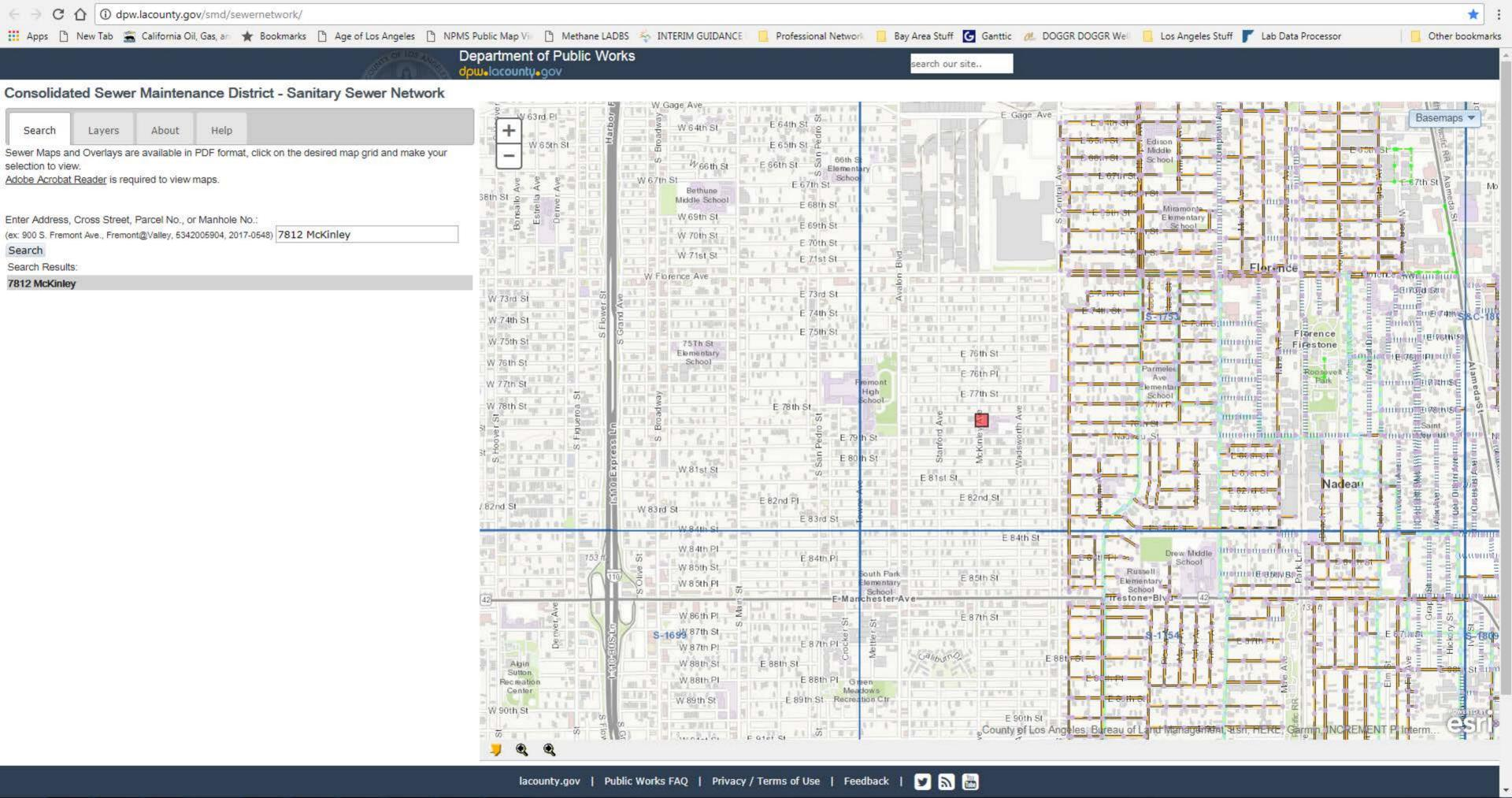
Civil Engineering Associate LADWP Water Recycling Planning 213.367.4238 terry.nguyen@ladwp.com

------Confidentiality Notice-----This electronic message transmission contains information from the Los Angeles Department of Water and Power, which may be confidential. If you are not the intended recipient, be aware that any disclosure, copying, distribution or use of the content of this information is prohibited. If you have received this communication in error, please notify us immediately by e-mail and delete the original message and any attachment without reading or saving in any manner.









#### Consolidated Sewer Maintenance District - Sanitary Sewer Network

Search Layers About Help

Sewer Maps and Overlays are available in PDF format, click on the desired map grid and make your selection to view.

Adobe Acrobat Reader is required to view maps.

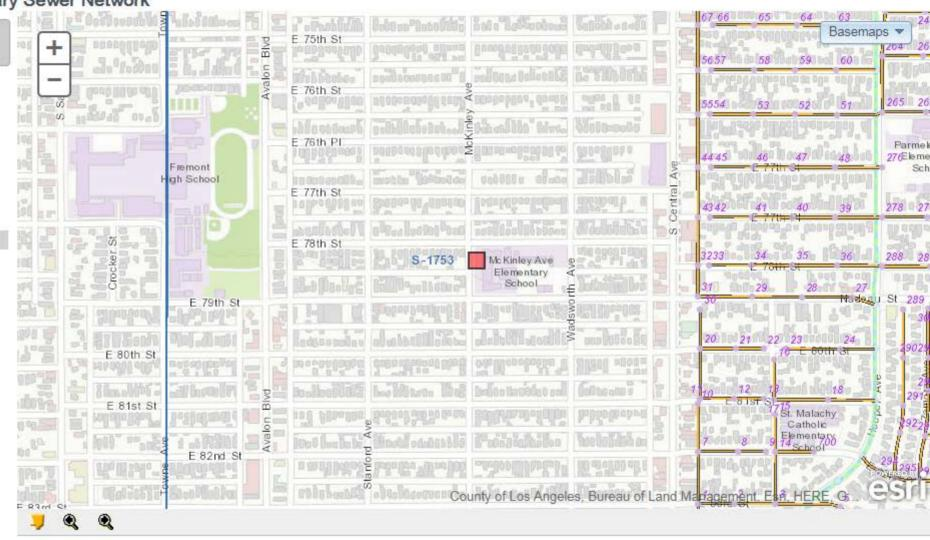
Enter Address, Cross Street, Parcel No., or Manhole No.:

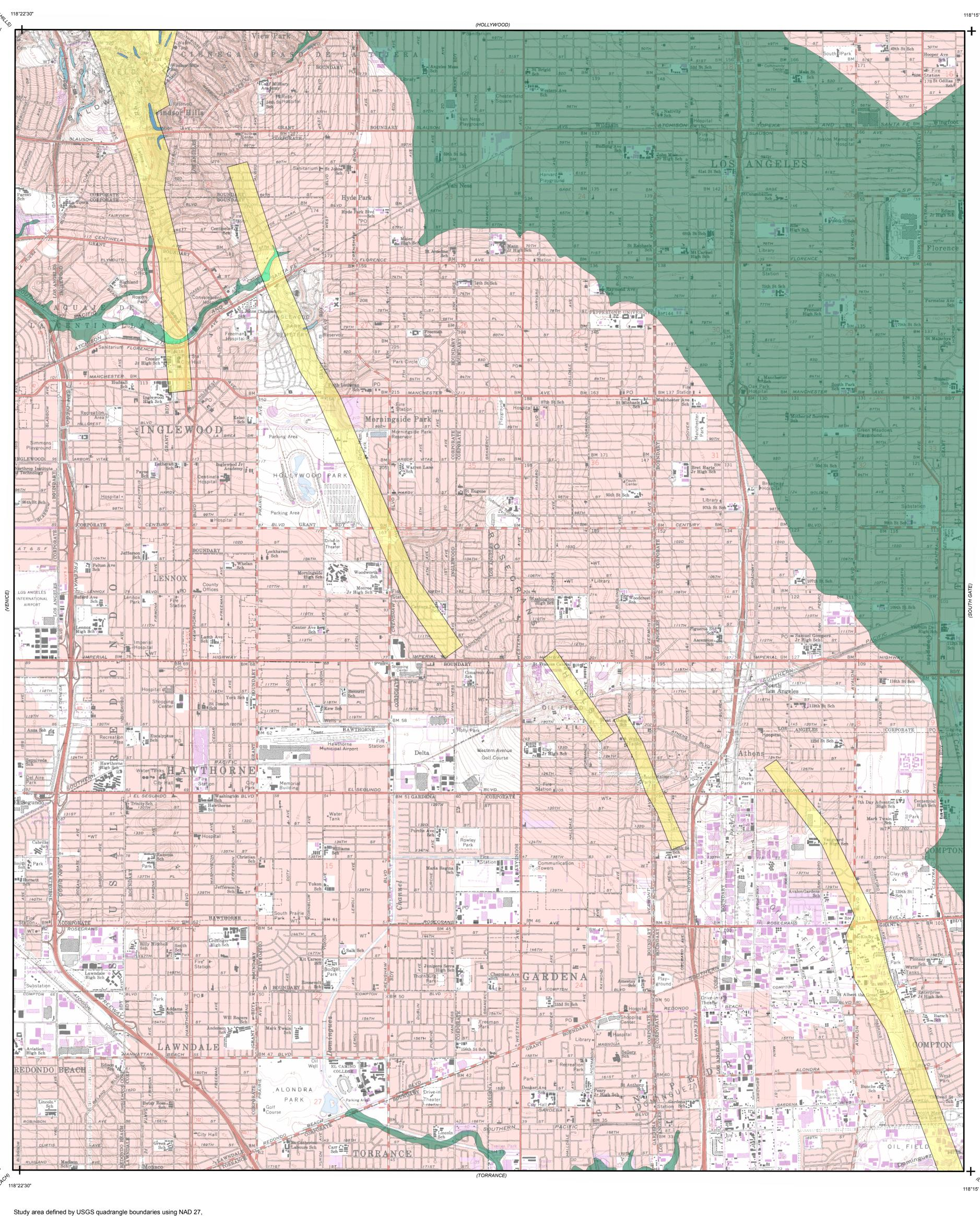
(ex: 900 S. Fremont Ave., Fremont@Valley, 5342005904, 2017-0548)
7812 mckinley Search

Search Results:

search Results

7812 mckinley





## Earthquake Zones of Required Investigation Inglewood Quadrangle

## California Geological Survey

This Map Shows Both Alquist-Priolo Earthquake Fault Zones and **Seismic Hazard Zones Issued for the Inglewood Quadrangle** 

This map shows the location of Alquist-Priolo (AP) Earthquake Fault Zones and Seismic Hazard Zones, collectively referred to here as Earthquake Zones of Required Investigation. The Geographic Information System (GIS) digital files of these regulatory zones released by the California Geological Survey (CGS) are the "Official Maps." GIS files are available at the CGS website http://maps.conservation.ca.gov/cgs/informationwarehouse/. These zones

will assist cities and counties in fulfilling their responsibilities for protecting the public from the effects of surface fault rupture and earthquake-triggered ground failure as required by the AP Earthquake Fault Zoning Act (Public Resources Code Sections 2621-2630) and the Seismic Hazards Mapping Act (Public Resources Code Sections 2690-2699.6). For information

regarding the general approach and recommended methods for preparing these zones, see CGS Special Publication 42, Fault-Rupture Hazard Zones in California, and CGS Special Publication 118, Recommended Criteria for Delineating Seismic Hazard Zones in California. For information regarding the scope and recommended methods to be used in conducting required site investigations refer to CGS Special Publication 42, Appendix C Guidelines for Evaluating the Hazard of Surface Rupture, and CGS Special Publication 117A, Guidelines for Evaluating and Mitigating Seismic Hazards in California. For a general description of the AP and Seismic Hazards Mapping acts, the zonation programs, and related information, please refer to the website at www.conservation.ca.gov/cgs/.

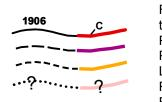
Earthquake-Induced Landslide Zones

### MAP EXPLANATION

#### **ALQUIST-PRIOLO EARTHQUAKE FAULT ZONES**

# **Earthquake Fault Zones**

Zone boundaries are delineated by straight-line segments; the boundaries define the zone encompassing active faults that constitute a potential hazard to structures from surface faulting or fault creep such that avoidance as described in Public Resources Code Section 2621.5(a) would be required.



Faults considered to have been active during Holocene time and to have potential for surface rupture: Solid Line in Black or Red where Accurately Located; Long Dash in Black or Solid Line in Purple where Approximately Located; Short Dash in Black or Solid Line in Orange where Inferred; Dotted Line in Black or Solid Line in Rose where Concealed; Query (?) indicates additional uncertainty. Evidence of historic offset indicated by year of earthquakeassociated event or C for displacement caused by fault creep.



Areas where historical occurrence of liquefaction, or local geological, geotechnical and ground water conditions indicate a potential for permanent ground displacements such that mitigation as defined in Public Resources Code Section 2693(c) would be required.

SEISMIC HAZARD ZONES

EARTHQUAKE FAULT ZONES AND SEISMIC HAZARD ZONES

INGLEWOOD 7.5 MINUTE QUADRANGLE



Areas where previous occurrence of landslide movement, or local topographic, geological, geotechnical and subsurface water conditions indicate a potential for permanent ground displacements such that mitigation as defined in Public Resources Code Section 2693(c) would

#### OVERLAPPING ALQUIST-PRIOLO AND SEISMIC HAZARD ZONES



Overlap of Earthquake Fault Zone and Liquefaction Zone Areas that are covered by both Earthquake Fault Zone and Liquefaction



Overlap of Earthquake Fault Zone and Earthquake-Induced Landslide Zone Areas that are covered by both Earthquake Fault Zone and Earthquake-

Note: Mitigation methods differ for each zone -AP Act only allows avoidance; Seismic Hazard Mapping Act allows mitigation by engineering/geotechnical design as well as avoidance.

**ADDITIONAL INFORMATION** 

For additional information on the zones of required investigation presented on this map, the data and methodology used to prepare them, and additional references consulted, please refer to the following:

The Northern Newport-Inglewood Fault Zone, in the Long Beach, Inglewood, Hollywood, and Beverly Hills Quadrangles, Ventura County, California. California Geological Survey, Fault Evaluation Report FER-173. http://gmw.conservation.ca.gov/SHP/EZRIM/Reports/FER/173/

For more information on the Alquist-Priolo Earthquake Fault Zoning Act please refer to: http://www.conservation.ca.gov/cgs/rghm/ap/Pages/main.aspx

Seismic Hazard Zone Report for the InIglewood 7.5-minute Quadrangle, Los Angeles County, California. California Geological Survey, Seismic Hazard Zone Report 027. http://gmw.conservation.ca.gov/SHP/EZRIM/Reports/SHZR/SHZR\_027\_Inglewood.pdf

For more information on the Seismic Hazards Mapping Act please refer to:

http://www.conservation.ca.gov/cgs/shzp/Pages/SHMPpgminfo.aspx Click the link below to learn how to take greater advantage of the GeoPDF format of this map after downloading. http://gmw.conservation.ca.gov/SHP/EZRIM/Docs/TerragoUserGuide.pdf

## INGLEWOOD QUADRANGLE

## **EARTHQUAKE FAULT ZONES**

## Delineated in compliance with Chapter 7.5 Division 2 of the California Public Resources Code

(Alquist-Priolo Earthquake Fault Zoning Act)

## **REVISED OFFICIAL MAP**

Released: July 1, 1986

STATE GEOLOGIST

## **SEISMIC HAZARD ZONES**

Delineated in compliance with Chapter 7.8 Division 2 of the California Public Resources Code (Seismic Hazards Mapping Act)

### **OFFICIAL MAP**

Released: March 25, 1999

#### **IMPORTANT** PLEASE NOTE THE FOLLOWING FOR ZONES SHOWN ON THIS MAP

1) This map may not show all faults that have the potential for surface fault rupture, either within the Earthquake Fault Zones or outside their boundaries. Additionally, this map may not show all areas that have the potential for liquefaction, landsliding, strong earthquake ground shaking or other earthquake and geologic hazards. Also, a single earthquake capable of causing liquefaction or triggering landside failure will not uniformly affect the entire

### 2) Faults shown are the basis for establishing the boundaries of the Earthquake Fault Zones.

3) The identification and location of these faults are based on the best available data. However, the quality of data used is varied. Traces have been depicted as accurately as possible at a map scale of 1:24,000.

4) Liquefaction zones may also contain areas susceptible to the effects of earthquake-induced landslides. This situation typically exists at or near the toes of existing landslides, downslope from rockfall or debris flow source areas, or adjacent to steep stream banks.

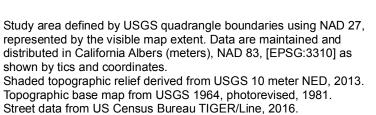
5) Landslide zones on this map were determined, in part, by adapting methods first developed by the U.S. Geological Survey (USGS). Landslide hazard maps prepared by the USGS typically use experimental approaches to assess earthquake-induced and other types of landslide hazards. Although aspects of these new methodologies may be incorporated in future CGS seismic hazard zone maps, USGS maps should not be used as substitutes for

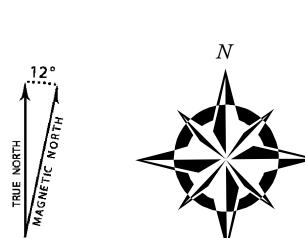
these Official SEISMIC HAZARD ZONES maps. 6) USGS base map standards provide that 90 percent of cultural features be located within 40 feet (horizontal accuracy) at the scale of this map. The identification and location of liquefaction and earthquake-induced landslide zones are based on available data. However, the quality of data used is varied. The zone boundaries

depicted have been drawn as accurately as possible at this scale. 7) Information on this map is not sufficient to serve as a substitute for the geologic and geotechnical site investigations required under Chapters 7.5 and 7.8 of Division 2 of the California Public Resources Code. 8) Seismic Hazard Zones identified on this map may include developed land where delineated hazards have

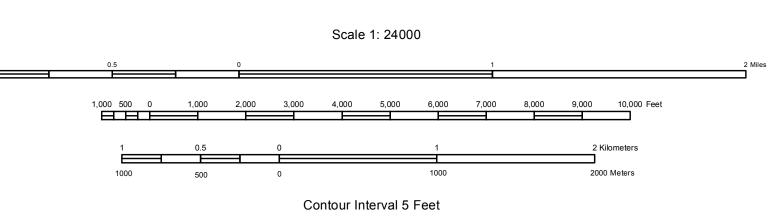
already been mitigated to city or county standards. Check with your local building/planning department for

information regarding the location of such mitigated areas. 9) DISCLAIMER: The State of California and the Department of Conservation make no representations or warranties regarding the accuracy of the data from which these maps were derived. Neither the State nor the Department shall be liable under any circumstances for any direct, indirect, special, incidental or consequential damages with respect to any claim by any user or any third party on account of or arising from the use of this map.





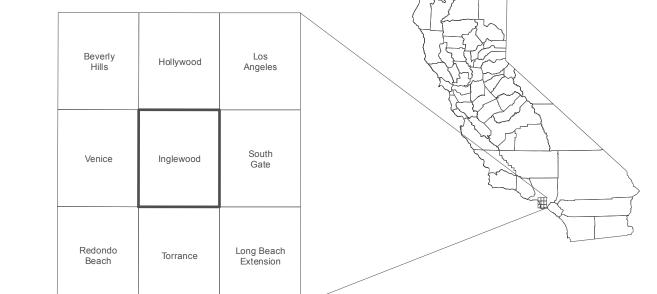
Declination, 2016

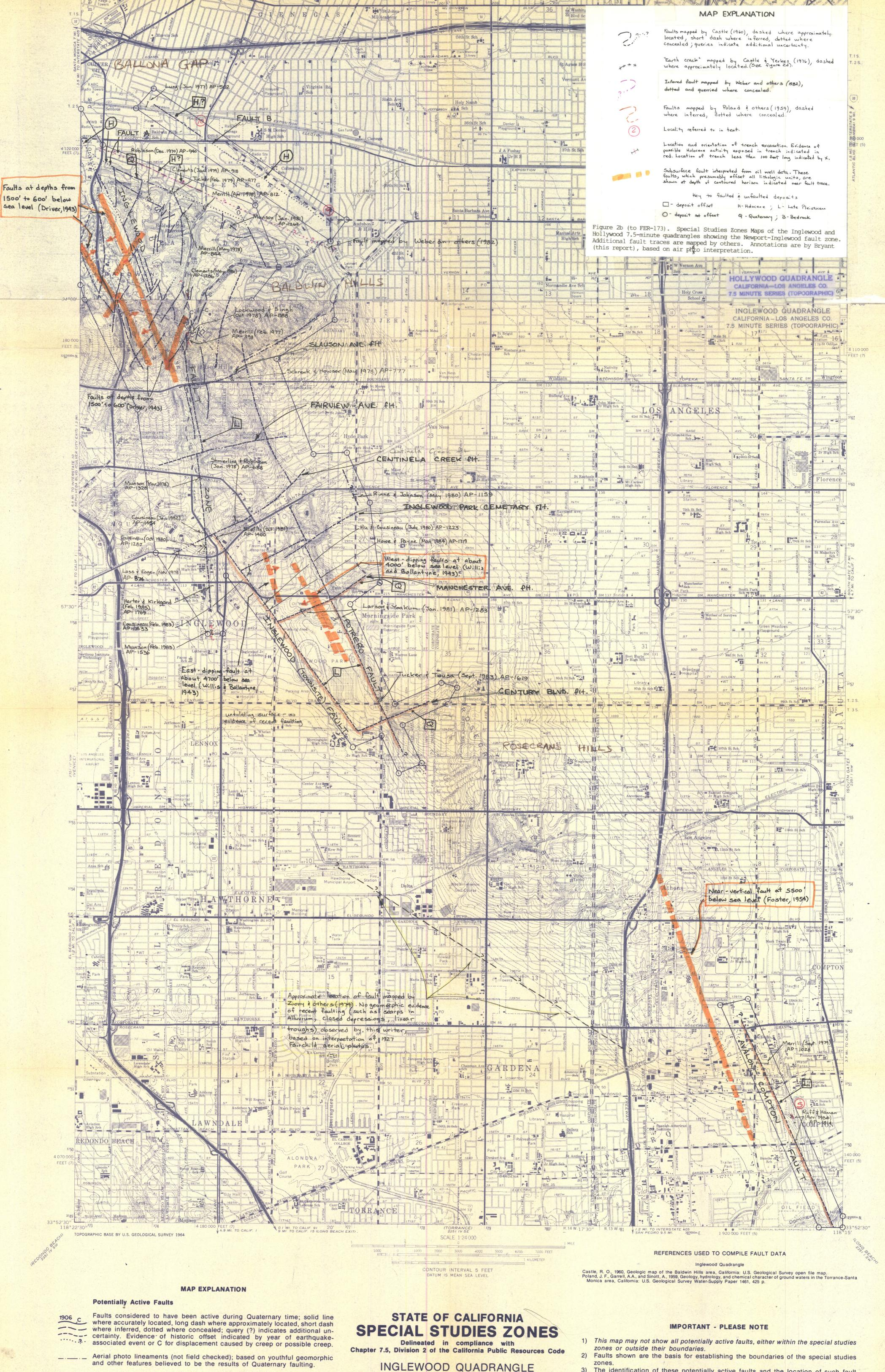




California Geological Survey Geologic Information and Publications 801 K Street, MS 14-34 Sacramento, CA 95814-3532 www.conservation.ca.gov/cgs







173-13

and other features believed to be the results of Quaternary faulting.

Special Studies Zone Boundaries

These are delineated as straight-line segments that connect encircled turning

points so as to define special studies zone segments. --- Seaward projection of zone boundary.

OFFICIAL MAP Effective: January 1, 1976 J. ε. Lay p. Acting State Geologist

- 3) The identification of these potentially active faults and the location of such fault traces are based on the best available data. Traces have been drawn as accurately as possible at this map scale, however, the quality of data used is highly varied. The
- 4) Fault information on this map is not sufficient to serve as a substitute for information developed by the special studies that may be required under Chapter 7.5, Division 2, Section 2623 of the California Public Resources Code.

faults shown have not been field checked during this map compilation.

