

12 References/Sources Used in Document Preparation

12.1 Summary

- Bay Area Council Economic Institute. 2008. *California High-Speed Rail: Economic Benefits and Impacts in the San Francisco Bay Area*. October 2008. www.bayareaeconomy.org/files/pdf/CaliforniaHigh-SpeedRailOct2008Web.pdf (accessed December 14, 2016).
- California Department of Finance (CDOF). 2014. Report P-2: State and County Population Projections by Race/Ethnicity and Age: 2010 through 2060 (by year). www.dof.ca.gov/research/demographic/reports/projections/ (accessed December 14, 2016).
- California Department of Forestry and Fire Protection (CAL FIRE). 2004. California Counties. (GIS shapefile: CA_County24_poly) (accessed September 2015).
- California Department of Transportation (Caltrans). 2009. *Updated Route 99 Corridor Business Plan*. Volume I. www.stancog.org/pdf/sr-99-business-plan-update-vol-l-sept.2009.pdf (accessed December 14, 2016).
- ——. 2014. *California County-Level Economic Forecast 2014–2040.* Prepared by The California Economic Forecast. September 2014.
- California High-Speed Rail Authority (Authority). 2010. Bay Area to Central Valley High-Speed Train Revised Final Program EIR. August. Sacramento, CA.
- ——. 2012. Bay Area to Central Valley High-Speed Train (HST) Partially Revised Final Program Environmental Impact Report (EIR). Sacramento, CA. April 2012.
- 2016a. Ridership and Revenue Forecasting, 2016 Business Plan: Technical Supporting Document. Prepared by Cambridge Systematics, Inc. April 22, 2016. http://hsr.ca.gov/docs/about/business_plans/2016_Business_Plan_Ridersihp_Revenue_Forecast.pdf (accessed August 5, 2016).
- ——. 2016b. Connecting and Transforming California, 2016 Business Plan. May 1, 2016. http://hsr.ca.gov/docs/about/business_plans/2016_BusinessPlan.pdf (accessed August 5, 2016).
- ———. 2016c. Merced to Fresno: Central Valley Wye, Record Set, Design Baseline Engineering Report. September 2016.
- ——. 2016d. Merced to Fresno Project Section: Central Valley Wye Supplemental EIR/EIS Capital Cost Estimate Report. October 2016.
- ———. 2018. California-High Speed Rail Authorty Draft 2018 Business Plan. Sacramento, CA. March 2018.
 https://www.hsr.ca.gov/docs/about/business_plans/Draft_2018_Business_Plan.pdf (accessed July, 2018)
- California High-Speed Rail Authority and Federal Railroad Administration (Authority and FRA). 2005. Final Program Environmental Impact Report/Environmental Impact Statement (EIR/EIS) for the Proposed California High-Speed Train System. Sacramento, CA and Washington, DC. August.
- ——. 2008. San Francisco Bay Area to Central Valley High-Speed Train (HST) Final Program Environmental Impact Report (EIR)/Environmental Impact Statement (EIS). Sacramento, CA and Washington, DC.
- ——. 2012. Merced to Fresno Section Final Environmental Impact Report (EIR)/Environmental Impact Statement (EIS). Sacramento, CA, and Washington, DC. April 2012.

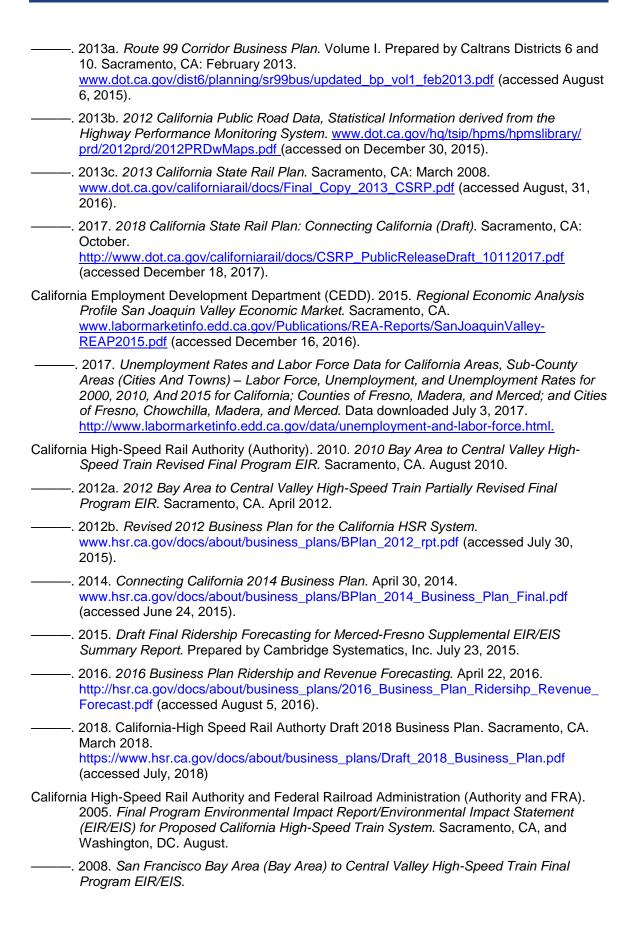


- ———. 2016. Merced to Fresno Section: Wye Alternatives Supplemental Checkpoint B Summary Report: Third Report Addendum to the September 10, 2013 Checkpoint B Summary Report. August 2016.
- Environmental Systems Research Institute (ESRI). 2013. Streetmap USA 10.2. (GIS shapefiles: railroads.sdc, highway.sdc) (accessed May 29, 2013).
- ESRI/National Geographic. 2015. National Geographic World Map (Streaming). http://goto.arcgisonline.com/maps/NatGeo_Corld_Map (accessed September 2015).
- U.S. Census Bureau. 2010. (SF-1) P-1. Total Population. 2010.

12.2 Chapter 1, Introduction and Purpose, Need, and Objectives

- Amtrak. 2013. *National Fact Sheet FY 2013*. Prepared by Amtrak Media Relations. www.amtrak.com/ccurl/826/406/Amtrak-National-Fact-Sheet-FY2013-rev.pdf (accessed January 2014).
- -----. 2016. www.amtrak.com/train-schedules-timetables (accessed August 31, 2016).
- Bay Area Council Economic Institute. 2008. *California High-Speed Rail: Economic Benefits and Impacts in the San Francisco Bay Area*. October 2008. www.bayareaeconomy.org/media/files/pdf/CaliforniaHigh-SpeedRailOct2008Web.pdf (accessed December 20, 2016).
- Bureau of Transportation Statistics (BTS). 2015. On-Time Performance Flight Delays at a Glance. Fresno, CA: Fresno Yosemite International (January–December 2014). www.transtats.bts.gov/ (accessed August 6, 2015).
- California Air Resources Board (CARB). 2008. *Inventory. Climate Change Scoping Plan: A Framework for Change*. Pursuant to AB 32, the California Global Warming Solutions Act of 2006. December 2008. www.arb.ca.gov/cc/scopingplan/document/adopted_scoping_plan.pdf.
- ———. 2010. Attachment 4, Approved Regional Greenhouse Gas Emission Reduction Targets, to Executive Order No. G-11-024. www.arb.ca.gov/cc/sb375/final_targets.pdf.
- ——. 2016. California Greenhouse Gas Emission Inventory 2016 Edition. June 2016. <u>https://www.arb.ca.gov/cc/inventory/data/data.htm</u> (accessed August 31, 2016).
- California Department of Finance (CDOF). 2014. Report P-1: State and County Population Projections by County, by Race/Ethnicity, and by Major Age Groups, 2010-2060 (by decade). December 2014. www.dof.ca.gov/Forecasting/Demographics/Projections/ (accessed August 8, 2016).
- California Department of Food and Agriculture (CDFA). 2015. *California Agricultural Statistics Review*, 2014-2015.[cited on p 1-9] https://www.cdfa.ca.gov/statistics/PDFs/2015Report.pdf (accessed September 12, 2016).
- California Department of Transportation (Caltrans). 2008. Route 99 Corridor System Management Plan. Sacramento, CA: October 2008. www.dot.ca.gov/dist10/divisions/Planning/advancedplanning/docs/FinalSR-99MercedWEB11708.pdf (accessed August 31, 2016).
- ———. 2009. Updated Route 99 Corridor Business Plan. Volume I. www.stancog.org/pdf/sr-99-business-plan-update-vol-l-sept.2009.pdf (accessed July 30, 2015).
- 2012. 2012 California Public Road Data: Statistical Data derived from the Highway Performance Monitoring System.
 www.dot.ca.gov/hq/tsip/hpms/hpmslibrary/prd/2012prd/2012PRD_Updated.pdf (accessed December 12, 2016).









- California Highway Patrol. 2012. 2012 Annual Report of Fatal and Injury Motor Vehicle Traffic Collisions. Table 8A, Collisions by County, City, and Road Classification 2012. Statewide Integrated Traffic Records System (SWITRS). www.chp.ca.gov/ linformationManagementDivisionSite/Documents/2012-sec8.pdf (accessed July 24, 2015).
- Cambridge Systematics, Inc. 2013. San Joaquin Valley Interregional Goods Movement Plan Final Report. Prepared for San Joaquin Valley Regional Transportation Planning Agencies. August 2013. www.camsys.com/pubs/2013-07-25%20final%20report.pdf (accessed July 23, 2015).
- City of San Jose. 2015. Annual Status on the Airport Master Plan. Memorandum to Honorable Mayor and City Council. March 25, 2015.
- Cowan, Tadlock. 2005. *California's San Joaquin Valley: A Region in Transition*. Congressional Research Service, The Library of Congress. December 12.
- Federal Aviation Administration (FAA). 2010. Passenger Boarding (Enplanement) and All Cargo Data for U.S. Airports. www.faa.gov/airports/planning_capacity/passenger_allcargo_stats/passenger/ (accessed July 27, 2015).
- ———. 2015. Calendar Year 2015 Enplanements by State.
 https://www.faa.gov/airports/planning_capacity/passenger_allcargo_stats/passenger/med-ia/cy15-commercial-service-enplanements.pdf (accessed December 22, 2016).
- Madera County Transportation Commission (MCTC). 2014. *Draft Environmental Impact Report for the 2014 Regional Transportation Plan and Sustainable Communities Strategy*. Madera, California. May 1. www.maderactc.org/wp-content/uploads/2014/07/MCTC-2014-Final-RTP-SCS.pdf.
- Merced County Association of Governments (MCAG). 2014. 2014–2040 Regional Transportation Plan and Sustainable Communities Strategy for Merced County. Conformity Analysis. Merced, CA. September 25.
- National Oceanic and Atmospheric Administration (NOAA). No date. *When Fog Appears...Do You Know What to Do?* Provided by the National Weather Service, San Joaquin Valley. Hanford CA.
- Port of Oakland. 2006. *Oakland International Airport Master Plan.* Executive Summary, Table E.1. March 2006.
- San Joaquin Joint Powers Authority. 2015. 2015 Business Plan Update.
 www.acerail.com/About/Regional-Governance-for-San-Joaquin-Rail-Service (accessed November 2015).



- SH&E. 2011. *Regional Airport System Planning Analysis*, 2011 Update. Prepared for the Regional Airport Planning Committee. September.
- Thompson, Edward. 2009. *Agricultural Land Loss and Conservation*. American Farmland Trust. July 2009. www.cdfa.ca.gov/agvision/docs/Agricultural Loss and Conservation.pdf (accessed December 30, 2015).
- United Airlines. 2016. United Airlines One-Way Airfare from SFO to Fresno and SFO to LAX. Chicago, IL: United Airlines 2016. www.united.com/ (accessed December 22, 2016).
- U.S. Census Bureau. 2010. (SF-1) P-1. Total Population. 2010.
- U.S. Department of Commerce. 2016. *CA1 Personal Income Summary: Personal Income, Population, Per Capita Personal Income* (accessed December 22, 2016).
- U.S. Department of Transportation (U.S. DOT). 2017. Bureau of Transportation Statistics. Top Domestic Routes November 2015 – October 2016. www.transtats.bts.gov/ (accessed January 2017).

12.3 Chapter 2, Alternatives

- Amtrak. 2013. Amtrak Fact Sheet, Fiscal Year 2013 State of California. www.amtrak.com/pdf/factsheets/CALIFORNIA13.pdf (accessed_January 6, 2016).
- BNSF Railway (BNSF) and Union Pacific Railroad (UPRR). 2016. *Guidelines for Railroad Grade Separation Projects*. https://www.up.com/cs/groups/public/documents/document/pdf rr grade sep projects.pdf (accessed September 1, 2016).
- Bureau of Transportation Statistics, Research and Innovative Technology Administration. 2014. *The Nation's Freight*. Washington, DC. www.bts.gov/publications/freight_in_america/html/nations_freight.html (accessed October 22, 2015).
- California Department of Finance (CDOF). 2014. Report P-2: State and County Population Projections by Race/Ethnicity and Age: 2010 through 2060 (by year). www.dof.ca.gov/research/demographic/reports/projections/ (accessed October 28, 2015).
- California Department of Forestry and Fire Protection (CAL FIRE). 2004. California Counties. (GIS shapefile: CA_County24_poly) (accessed September 2015).
- California Department of Transportation (Caltrans). 2008a. San Joaquin Corridor Strategic Plan. Sacramento, CA. January 2008. http://149.136.20.80/rail/dor/assets/File/Report_Files/ DRAFT_Report_Template-011008.pdf (accessed January 2010).
- 2008b. California State Rail Plan 2007/8–2017/18. Sacramento, CA.
 2009. Route 99 Corridor Business Plan. Sacramento, CA. September 2009.
 2013a. 2013 California State Rail Plan. May 2013.

 http://californiastaterailplan.dot.ca.gov/docs/Final_2013_San_Joaquin_SDP.pdf
 (accessed September 14, 2015).
 2013b. San Joaquin Corridor Service Development Plan. May 2013.
 2014. California County-Level Economic Forecast 2014–2040. Prepared by The California Economic Forecast. September 2014.
- California Employment Development Department (CEDD). 2017. Annual Averages
 Unemployment Rate and Labor Force.
 http://www.labormarketinfo.edd.ca.gov/data/unemployment-and-labor-force.html
 (accessed July 3, 2017).



California Geological Survey. 2012. Aggregate Sustainability in California Map. www.conservation.ca.gov/cgs/information/publications/ms/Documents/MS_52_2012.pdf (accessed August 26, 2016). California High-Speed Rail Authority (Authority). 2009. Alternatives Analysis Methods for Project-Level EIR/EIS, Version 3. Sacramento, CA and Washington, DC. www.cahighspeedrail.ca.gov/library.asp?p=8300. -. 2010. Bay Area to Central Valley High-Speed Train Revised Final Program EIR. August. Sacramento, CA. -. 2011. Urban Design Guidelines, California High-Speed Train Project. Sacramento, CA. March 2011. 2012. Bay Area to Central Valley High-Speed Train (HST) Partially Revised Final Program Environmental Impact Report (EIR). Sacramento, CA. April 2012. -. 2016a. Connecting and Transforming California, 2016 Business Plan. May 1, 2016. http://hsr.ca.gov/docs/about/business_plans/2016_BusinessPlan.pdf (accessed August 5, 2016). 2016b. Ridership and Revenue Forecasting, 2016 Business Plan Technical Supporting Document. April 8, 2016. http://hsr.ca.gov/docs/about/business plans/2016 Business Plan Ridersihp Revenue Forecast.pdf (accessed August 5, 2016). California High-Speed Rail Authority and Federal Railroad Administration (Authority and FRA). 2005. Final Program Environmental Impact Report/Environmental Impact Statement (EIR/EIS) for the Proposed California High-Speed Train System. Sacramento, CA and Washington, DC. August. 2008. San Francisco Bay Area to Central Valley High-Speed Train (HST) Final Program Environmental Impact Report (EIR)/Environmental Impact Statement (EIS). Sacramento, CA and Washington, DC. . 2010a. Merced to Fresno Section Preliminary Alternatives Analysis Report. April 2010. www.hsr.ca.gov/docs/programs/statewide rail/proj sections/Merced Fresno/Merced Fresno_Preliminary_Alternatives_Analysis_Report_4_8_10.pdf (accessed January 6, 2016). 2010b. Merced to Fresno Section Supplemental Alternatives Analysis Report. August 2010. www.hsr.ca.gov/docs/programs/statewide_rail/proj_sections/Merced_Fresno/ Merced_Fresno_Supplemental_Alternatives_Analysis_Report_8_5_10.pdf (accessed January 6, 2016). 2010c. San Jose to Merced Section Preliminary Alternatives Analysis Report. June 2010. www.hsr.ca.gov/docs/programs/statewide_rail/proi_sections/SanJose_Merced/San_Jose to_Merced_Preliminary_Alternatives_Analysis_Report_3_6_2_10.pdf (accessed January 6, 2016). -. 2011a. Merced to Fresno Section Supplemental Alternatives Analysis Report. May 2011. www.hsr.ca.gov/docs/programs/statewide_rail/proj_sections/Merced_Fresno/Merced_to_ Fresno_Supplemental_AA_Report_5_5_11.pdf. 2011b. San Jose to Merced Section Supplemental Alternatives Analysis Report. July 2011. www.hsr.ca.gov/docs/programs/statewide_rail/proj_sections/SanJose_Merced/

San_Jose_to_Merced_Supplemental_Alternatives_Analysis_Report_5_6_12.pdf

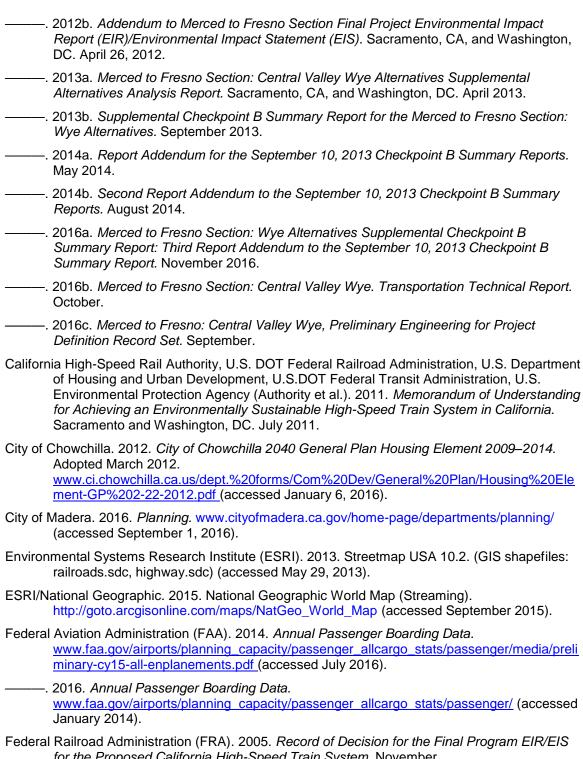
2012a. Merced to Fresno Section California High-Speed Train (HST) Final Project Environmental Impact Report/Environmental Impact Statement (EIR/EIS) and Final Section 4(f) Statement and Draft General Conformity Determination. Sacramento, CA,

September 2018

(accessed January 6, 2016).

and Washington, DC. April 2012.





- for the Proposed California High-Speed Train System. November.
- Federal Railroad Administration, California High-Speed Rail Authority, U.S. Environmental Protection Agency, and U.S. Army Corps of Engineers. (FRA et al.). 2010. Memorandum of Understanding: National Environmental Policy Act (42 U.S.C. § 4321 et seq.) and Clean Water Act Section 404 (33 U.S.C. § 1344) and Rivers and Harbors Act Section 14 (33 U.S.C. § 408) Integration Process for the California High-Speed Train Program. Washington, DC: FRA, November 2010. www.hsr.ca.gov/docs/programs/eir_memos/ Proj Guidelines NEPA404 408MOU.pdf (accessed January 6, 2016).



- Federal Railroad Administration Office of Safety Analysis (FRA Office of Safety Analysis). 2010. Office of Safety Analysis Home Page. Washington, DC. http://safetydata.fra.dot.gov/OfficeofSafety/publicsite/crossing/xingqryloc.aspx (accessed October 25, 2010).
- Madera County Planning Department. 2012. Fairmead Colony Area Plan Draft Alternative D. www.madera-county.com/index.php/county-forms/category/52-fairmead-colony-area-plan (accessed January 6, 2016).
- Madera County Planning Department. 2015. County of Madera 2016-2024 Housing Element Update. Public Hearing Draft. February 2015.
- Madera County Transportation Commission (MCTC). 2014. Final 2014 Regional Transportation Plan and Sustainable Communities Strategy. Adopted July 11, 2014. www.maderactc.org/rtpscs/ (accessed October 30, 2015).
- Merced County. 2008. *The Villages of Laguna San Luis*. http://ca-mercedcounty.civicplus.com/pdfs/planning/cplan/completed/laguna/laguna_san_luis_community_plan.pdf (accessed October 28, 2015).
- Merced County Association of Governments (MCAG). 2009. Goods Movement Report. Merced, CA.
- ——. 2014. Regional Transportation Plan 2014-2040, Sustainable Communities Strategy for Merced County. Adopted September 2014.
- Merced County Planning Department. 2010. *Merced County General Plan Housing Element*. Adopted June 22, 2010. <u>www.co.merced.ca.us/DocumentCenter/Home/View/3475</u>.
- ——. 2016. Environmental Documents. www.co.merced.ca.us/index.aspx?nid=414 (accessed September 1, 2016).
- Mintier Harnish, Carol Whiteside Consulting, Mogavero Notestine Associates, and The Rios Company. 2010. San Joaquin Valley Blueprint Planning Process, Summary Report. http://www.valleyblueprint.org/files/SJVBR Summary Final 2010-09-22.pdf (accessed March 31, 2017).
- Pacific Gas and Electric (PG&E). 2016. California High Speed Train Project Technical Study Report, Evaluation of Proposed Traction Power Substation Interconnections for Sites 4–13. May 14.
- San Joaquin Joint Powers Authority. 2015. 2015 Business Plan Update.
 www.acerail.com/About/Regional-Governance-for-San-Joaquin-Rail-Service (accessed November 2015).
- Sulouff, D.H. 2011. Chief, Bridge Section, U.S. Coast Guard Island, Alameda, California.

 Memorandum regarding California High-Speed Rail Project, Merced to Bakersfield Section. Alameda, CA, to US Department of Transportation, and Federal Railroad Administration, Attention David Valenstein. June 21, 2011.
- U.S. Census Bureau. 2010. (SF-1) P-1. Total Population. 2010.

12.4 Chapter 3, Affected Environment, Environmental Consequences, and Mitigation Measures

12.4.1 Section 3.1, Introduction

California High-Speed Rail Authority and Federal Railroad Administration (Authority and FRA).

2012. Merced to Fresno Section California High-Speed Train Final Project Environmental Impact Report/Environmental Impact Statement, CA, and Washington, DC. April 2012



Pacific Gas and Electric (PG&E). 2016. California High Speed Train Project – Technical Study Report, Evaluation of Proposed Traction Power Substation Interconnections for Sites 6–13. May 14, 2016.

12.4.2 Section 3.2, Transportation

- Airport-Data.com. 2013. *United States Airport Finder*. www.airport-data.com/airport-finder.html. (accessed December 2014).
- California Department of Education (CDE). 2016. *California School Directory*. www.cde.ca.gov/re/sd/index.asp (accessed August 28, 2016).
- California Department of Finance (CDOF). 2013. Demographic Research Unit. Report P-1 (County), State and County Population Projections, July 1, 2010-2060, (5-year increments). January 1, 2013.
- California Department of Transportation (Caltrans). 2013a. Caltrans Traffic Operations Data, as of December 2014.
 2013b. 2013 California State Rail Plan. May 2013.
- www.dot.ca.gov/californiarail/docs/Final_Copy_2013_CSRP.pdf.
 2014a. Caltrans Traffic Operations Data, as of December 2014.
 www.dot.ca.gov/trafficops/census/ (accessed November 3, 2016).
- ——. 2014b. California Manual on Uniform Traffic Control Devices. www.dot.ca.gov/trafficops/camutcd/.
- ——. 2015. Truck Networks on California State Highways. www.dot.ca.gov/trafficops/trucks/truck-network-map.html (accessed September 7, 2016).
- 2016. Transportation Concept Report, State Route 152, District 06, July 2016. www.dot.ca.gov/d6/planning/tcrs/sr152tcr/sr152tcr.pdf (accessed December 20, 2016).
- ———. 2017. 2018 California State Rail Plan: Connecting California (Draft). Sacramento, CA: October.
 http://www.dot.ca.gov/californiarail/docs/CSRP_PublicReleaseDraft_10112017.pdf (accessed December 18, 2017).
- California High-Speed Rail Authority and Federal Railroad Administration (Authority and FRA). 2005. Final Program Environmental Impact Report/Environmental Impact Statement (EIR/EIS) for the Proposed California High-Speed Train System. Sacramento, CA and Washington, DC. August.
- ———. 2008. Bay Area to Central Valley High-Speed Train (HST) Final Program Environmental Impact Report/Environmental Impact Statement (EIR/EIS). Sacramento, CA and Washington, DC. May.
- ——. 2012. Merced to Fresno Section California High-Speed Train Final Project Environmental Impact Report/Environmental Impact Statement. Sacramento, CA, and Washington, DC. April 2012.
- ——. 2014. California High-Speed Rail Project Environmental Impact Report/Environmental Impact Statement Environmental Methodology Guidelines Version 5. June 2014.
- ——. 2016. Merced to Fresno Section: Central Valley Wye Transportation Technical Report. July.
- City of Chowchilla. 2011. City of Chowchilla 2040 General Plan. Adopted May 2, 2011. Prepared by Valley Planning Consultants Inc. (VPC). Chowchilla, CA. http://www.ci.chowchilla.ca.us/154/Chowchilla-2040-General-Plan



- City of Merced. 2012. Merced Vision 2030 General Plan. Adopted January 3, 2012; reflects amendments through August 21, 2015. www.cityofmerced.org/depts/cd/planning/merced vision 2030 general plan.asp (accessed August 23, 2016). -. 2013. City of Merced 2013 Bicycle Transportation Plan. www.cityofmerced.org/civicax/filebank/blobdload.aspx?BlobID=1332. City of Waterford. No date. City of Waterford Bicycle Route/Points of Interest Map. http://50.87.249.78/~cityofw9/wp-content/uploads/2010/09/Bike-Routes1.pdf (accessed September 7, 2016). 2006. Waterford Vision 2025 General Plan. Adopted October 26, 2006. http://cityofwaterford.org/departments/planning/general-plan/ (accessed August 23, 2016). Federal Aviation Administration. 2013. Airport Data and Contact Information. www.faa.gov/airports/airport_safety/airportdata_5010/ (accessed October 16, 2013). Florida Department of Transportation (FDOT). 2013. 2013 Quality/Level of Service Handbook. www.fdot.gov/planning/systems/programs/sm/los/pdfs/2013%20QLOS%20Handbook.pdf. Fresno County. 2003. Revised Public Review Draft Background Report. Adopted October 3, 2000. http://www.co.fresno.ca.us/home/showdocument?id=8398 (accessed September 6, 2016). Madera County. 1995. Madera County 1995 General Plan Document. www.maderacounty.com/index.php/forms-and-documents/category/46-general-plan-documentmaterials. —. 2014. Final 2014 Regional Transportation Plan and Sustainable Communities Strategy. www.maderactc.org/wp-content/uploads/2014/07/MCTC-2014-Final-RTP-SCS.pdf (accessed October 2, 2015). 2015. Draft Madera Countywide Airport Land Use Compatibility Plan. Airport Land Use Commission. July 2015 Public Review Draft. Madera County Planning Department. 2012. Fairmead Colony Area Plan, Draft Alternative D. March 2012. www.madera-county.com/index.php/county-forms/category/282-05may?...2628. Madera County Transportation Commission (MCTC). 2004. Madera County 2004 Regional Bicycle Transportation Plan. January 2004. http://maderactc.comcastbiz.net/pdf files/2004BikePlanFinal.pdf (accessed October 2, 2015). Merced County. 2013. 2030 Merced County General Plan. www.co.merced.ca.us/DocumentCenter/Home/View/6766 Merced County Association of Governments (MCAG). 2008. Merced County Regional Bicycle Transportation Plan. October 2008. www.mcagov.org/pdfs/2009/FinalRegBP.pdf
- Mintier Harnish, Environmental Planning Partners, Inc., KD Anderson, EPS, and Nolte. 2013. 2030 Merced County General Plan Background Report. December 2013. www.co.merced.ca.us/DocumentCenter/Home/View/6768. (accessed September 23, 2016).

 2014. 2014-2040 Regional Transportation Plan/Sustainable Communities Strategy for Merced County. September 25, 2014. www.mcagov.org/DocumentCenter/View/314.

-. 2009. Goods Movement Report. Merced, CA.



- Parsons. 2011. California High-Speed Train Project- San Jose to Merced Section, Alternatives Analysis Report. September 2011.
- 2013. California High-Speed Rail Project, Merced to Fresno Section: Wye Alternatives Roadway Design SR 152 Intersection Control Evaluation. October 10.
- Stanislaus County Airport Land Use Commission. 2015. Stanislaus County Airport Land Use Compatibility Plan (May 2014 Draft).
- Stanislaus County. 2016. Stanislaus County General Plan. Adopted August 23, 2016. www.stancounty.com/planning/pl/general-plan.shtm (accessed November 1, 2016).
- Transit Joint Powers Authority for Merced County, 2012. Final Short Range Transit Plan 2012-2017.
 - www.dot.ca.gov/hg/tpp/offices/orip/Grants/final products/2012/10MercedCountyTransitT heBusSRTP.pdf (accessed October 2, 2015).
- Transportation Research Board. 2010. Highway Capacity Manual.
- University of California Merced (UC Merced). 2016. CatTracks. http://cattracks.ucmerced.edu/ (accessed November 28, 2016).
- U.S. Department of Transportation (U.S. DOT). 2013. National Transportation Atlas Database, Polyline.
 - www.rita.dot.gov/bts/sites/rita.dot.gov.bts/files/publications/national transportation atlas database/2013/polyline.html (accessed November 2, 2016).

12.4.3 Section 3.3, Air Quality and Global Climate Change California Air Resources Board (CARB). 2004. California State Implementation Plan (SIP): 2004 Revisions to the Carbon Monoxide Maintenance Plan. July 22, 2004. www.arb.ca.gov/planning/sip/co/final 2004 co plan update.pdf (accessed February 16, 2015). —. 2005. Air Quality and Land Use Handbook: A Community Health Perspective. www.arb.ca.gov/ch/handbook.pdf (accessed October 3, 2016). 2008. Inventory. Climate Change Scoping Plan: A Framework for Change. Pursuant to AB 32, the California Global Warming Solutions Act of 2006. December 2008. -. 2013. California Toxics Inventory. https://www.arb.ca.gov/toxics/cti/cti.htm. (accessed October 3, 2016). 2014a. 2012 San Joaquin Valley PM_{2.5} Attainment Plan. Last reviewed: November 14, 2014. (accessed February 20, 2015). 2014b. California's 2000-2012 Greenhouse Gas Emissions Inventory. www.arb.ca.gov/cc/inventory/doc/methods 00-12/ghg inventory 00-12 technical support document.pdf (accessed September 8, 2016). —. 2016a. Ambient Air Quality Standards. Last Updated: May 4, 2016. www.arb.ca.gov/research/aags/aags2.pdf (accessed May 11, 2016). -. 2016b. California State Implementation Plans. www.arb.ca.gov/planning/sip/sip.htm (accessed October 3, 2016). 2016c. California Air Basin Map. www.arb.ca.gov/ei/maps/statemap/abmap.htm (accessed November 18, 2016).

 2016d. Mobile Source Emissions Inventory—Categories (Off-Road Motor Vehicles). Last Updated: February 3, 2016. www.arb.ca.gov/msei/categories.htm (accessed September

http://www.arb.ca.gov/adam/topfour/topfour1.php (accessed August 3, 2016).

California High-Speed Rail Authority

8, 2016).

2016e. iADAM: Air Quality Data Statistics.



- 2016f. California Greenhouse Gas Inventory for 2000–2014: By Category as Defined in the 2008 Scoping Plan.
 www.arb.ca.gov/cc/inventory/data/tables/ghg_inventory_scopingplan_2000-14.pdf (accessed August 2, 2016).
- California Department of Conservation, Division of Mines and Geology (CDMG). 2000. A General Location Guide for Ultramafic Rocks in California Areas More Likely to Contain Naturally Occurring Asbestos. ftp://ftp.consrv.ca.gov/pub/dmg/pubs/ofr/ofr_2000-019.pdf.
- California Energy Commission. 2017. *Clean Energy & Pollution Reduction Act SB 350 Overview.* www.energy.ca.gov/sb350/. April 29, 2015. (accessed June 30, 2017).
- California Environmental Protection Agency and California Air Resources Board (Cal-EPA and CARB). 2005. *Air Quality and Land Use Handbook: A Community Health Perspective*. www.arb.ca.gov/ch/handbook.pdf (accessed February 13, 2015).
- California High-Speed Rail Authority (Authority). 2016a. Connecting and Transforming California: 2016 Business Plan. May 1.

 www.hsr.ca.gov/docs/brdmeetings/2016/brdmtg_042116_Draft_Revised_2016_Business_Plan.pdf (accessed July 28, 2016).
- ——. 2016b. *Merced to Fresno Section: Central Valley Wye Basis of Quantities Report.* Chapter 8, Page 8-10.
- ——. 2017. Central Valley Wye—Air Quality Quantities.
- ——. No date. Memorandum: CVY Approach for Air Quality using Tier 4 Equipment Requirement Recommendation.
- California High-Speed Rail Authority and Federal Railroad Administration (Authority and FRA). 2005. Final Program Environmental Impact Report/Environmental Impact Statement for the Proposed California High-Speed Train System. Sacramento, CA, and Washington, DC. August 2005.
- ——. 2012. Merced to Fresno Section California High-Speed Train (HST) Final Project Environmental Impact Report/Environmental Impact Statement (EIR/EIS) and Final Section 4(f) Statement and Draft General Conformity Determination. Sacramento, CA, and Washington, DC. April 2012.
- ——. 2016. Merced to Fresno Section: Central Valley Wye Air Quality and Global Climate Change Technical Report. December 2016.
- California Natural Resources Agency 2009. *Initial Statement of Reasons for Regulatory Action:*Proposed Amendments to the State CEQA Guidelines Addressing Analysis and

 Mitigation of Greenhouse Gas Emissions Pursuant to SB97. July.

 http://resources.ca.gov/ceqa/docs/Initial_Statement_of_Reasons.pdf (accessed October 4, 2016).
- California Office of Environmental Health Hazards. 2015. Air Toxics Hot Spots Program: Risk Assessment Guidelines Guidance Manual for Preparation of Health Risk Assessments. February 2015. http://oehha.ca.gov/media/downloads/crnr/2015guidancemanual.pdf (accessed October 3, 2016).
- California Office of the Governor. 2015. Governor Brown Establishes Most Ambitious Greenhouse Gas Reduction Target in North America. https://www.gov.ca.gov/news.php?id=18938. April 29, 2015. (accessed June 30, 2017).
- City of Chowchilla. 2011. City of Chowchilla 2040 General Plan. Adopted May 2, 2011. 2040 General Plan.

 www.ci.chowchilla.ca.us/dept.%20forms/Com%20Dev/General%20Plan/Land%20Use%2
 0Element.pdf (accessed October 4, 2016)



- City of Merced. 2015. *Merced Vision 2030 General Plan*. Adopted January 3, 2012; reflects amendments through August 21, 2015. https://www.cityofmerced.org/depts/cd/planning/merced_vision_2030_general_plan.asp (accessed November 1, 2016).
- City of Waterford. 2006. *Waterford Vision 2025 General Plan*. Adopted October 26, 2006. http://cityofwaterford.org/departments/planning/general-plan/ (accessed November 1, 2016).
- Council on Environmental Quality (CEQ). 2016. Final Guidance for Federal Departments and Agencies on Consideration of Greenhouse Gas Emissions and the Effects of Climate Change in National Environmental Policy Act Reviews.

 www.whitehouse.gov/sites/whitehouse.gov/files/documents/nepa_final_ghg_guidance.pdf (accessed August 16, 2016).
- Federal Aviation Administration (FAA). 2015. Emissions and Dispersion Modeling System (EDMS) Version 5.1.4.1. www.faa.gov/about/office_org/headquarters_offices/apl/research/models/edms_model/.
- Federal Highway Administration (FHWA). 2011. A Methodology for Evaluating Mobile Source Air Toxic Emissions among Transportation Project Alternatives.

 www.fhwa.dot.gov/environment/air_quality/air_toxics/research_and_analysis/mobile_source_air_toxics/msatemissions.cfm (accessed October 3, 2016).
- ———. 2016. Memorandum: Updated Interim Guidance Update on Mobile Source Air Toxic Analysis in NEPA Documents. October 18. http://www.fhwa.dot.gov/environment/air_quality/air_toxics/policy_and_guidance/msat/20 16msat.pdf (accessed: July 12, 2017).
- Fresno County. 2003. Fresno County General Plan. Adopted October 3, 2000; reflects amendments through March 25, 2003. http://www.co.fresno.ca.us/DepartmentPage.aspx?id=68048 (accessed November 1, 2016).
- Intergovernmental Panel on Climate Change (IPCC). 1997. Stabilization of Atmospheric Greenhouse Gases: Physical, Biological, and Socio-Economic Implications. IPCC Technical Paper III. Geneva, Switzerland. February 1997.
- ——. 2001. Climate Change 2001: The Scientific Basis. Contribution of Working Group I to the Third Assessment Report of the Intergovernmental Panel on Climate Change; Technical Summary; Section C: The Forcing Agents That Cause Climate Change; C1; Table 1. Observed Changes in Globally Well-Mixed Greenhouse Gas Concentrations and Radiative Forcing. www.ipcc.ch/ipccreports/tar/wg1/016.htm#c1 (accessed September 5, 2017).
- ——. 2013. Climate Change 2013: The Physical Science Basis. Contribution of Working Group I to the Fifth Assessment Report of the Intergovernmental Panel on Climate Change; Chapter 8, Anthropogenic and Natural Radiative Forcing, Table 8-7. https://www.ipcc.ch/pdf/assessment-report/ar5/wg1/WG1AR5_Chapter08_FINAL.pdf (accessed June 30, 2017).
- Madera County. 1995. *Madera County General Plan*. October 24. Madera, CA. www.madera-county.com/index.php/county-forms/category/46-general-plan-document-materials?download=6386:general-plan-policy-document (accessed August 2017).
- ——. 2010. *Madera County General Plan Air Quality Element (2010)*. <u>www.madera-county.com/index.php/county-forms/category/46-general-plan-document-materials</u>.
- Madera County Transportation Commission (MCTC). 2010. *Madera County Transportation Commission*. Madera, CA.www.maderactc.com/ (accessed May 20, 2015).



 2014. Final 2014 Regional Transportation Plan and Sustainable Communities Strategy (RTP & SCS). Madera, CA. July 11. www.maderactc.org/wpcontent/uploads/2014/07/MCTC-2014-Final-RTP-SCS.pdf? (accessed March 1, 2010). Merced County. 2013. 2030 Merced County General Plan. Adopted December 10, 2013. www.co.merced.ca.us/DocumentCenter/Home/View/6766 (accessed October 3, 2016). Merced County Association of Governments (MCAG). 2014. Regional Transportation Plan 2014-2040 Sustainable Communities Strategy for Merced County. Adopted September 25. www.mcagov.org/DocumentCenter/View/314 (accessed December 19, 2016). Reed, Glenn. 2015. Senior Air Quality Specialist, San Joaquin Valley Unified Air Pollution Control District. Personal communication regarding significant impact levels for PM₁₀ with Shannon Hatcher, ICF, September 17, 2015. San Joaquin Valley Air Pollution Control District (SJVAPCD). 2002. Guide for Assessing and Mitigating Air Quality Impacts. Adopted August 20, 1998, revised January 10, 2002. www.valleyair.org/transportation/CEQA%20Rules/GAMAQI%20Jan%202002%20Rev.pdf (accessed February 16, 2015). -. 2004. Extreme Ozone Attainment Demonstration Plan. October 8, 2004. www.valleyair.org/Air_Quality_Plans/docs/final_one_hour_adopted/Entire%20Plan-Amended%20Oct2005.pdf (accessed February 16, 2015). —. 2007a. 2007 Ozone Plan. April 30, 2007. www.valleyair.org/Air Quality Plans/docs/AQ Ozone 2007 Adopted/2007 8HourOzone CompletePlan.pdf (accessed February 16, 2015). -. 2007b. 2007 PM₁₀ Maintenance Plan and Request for Redesignation. September 20, 2007. www.valleyair.org/Air_Quality_Plans/docs/Maintenance%20Plan10-25-07.pdf (accessed February 16, 2015). -. 2009a. Frequently Asked Questions. www.valleyair.org/General_info/Frequently_Asked_Questions.htm#About%20The%20Air %20Pollution%20Problem (accessed February 16, 2015). 2009b. Final Staff Report—Addressing Greenhouse Gas Emissions Impacts under the California Environmental Quality Act. December 17, 2009. 2012. 2012 PM_{2.5} Plan. December 20, 2012. www.valleyair.org/Air_Quality_Plans/PM25Plan2012/CompletedPlanbookmarked.pdf (accessed February 16, 2015). -. 2013. 2013 Plan for the Revoked 1-Hour Ozone Standard. September, 2013. www.valleyair.org/Air_Quality_Plans/OzoneOneHourPlan2013/AdoptedPlan.pdf (accessed October 3, 2016). -. 2015. 2015 Plan for the 1997 PM_{2.5} Standard. April 16, 2015. www.valleyair.org/Air_Quality_Plans/docs/PM25-2015/2015-PM2.5-Plan-Complete.pdf (accessed May 14, 2015). 2016a. 2016 Plan for the 2008 8-Hour Ozone Standard. www.valleyair.org/air_quality_plans/Ozone-Plan-2016.htm. (accessed October 7, 2016). 2016b. 2016 Moderate Area Plan for the 2012 PM_{2.5} Standard. www.valleyair.org/Air Quality Plans/PM25Plans2016.htm. (accessed October 7, 2016). 2016c. SJVAPCD Governing Board. Item Number 7: Approve Emission Reduction

Agreement with Kern County to Fully Mitigate Construction and Operational Air Quality Impacts From Future Growth in the Oil and Gas Industry in Kern County. August 18,

http://www.valleyair.org/Board_meetings/GB/agenda_minutes/Agenda/2016/August/final/

September 2018

2016.

07.pdf (accessed September 5, 2017).







- ———. 2017. Nonattainment Areas for Criteria Pollutants (Green Book). www.epa.gov/greenbook (accessed September 5, 2017).
- U.S. Environmental Protection Agency, California Air Resources Board, and National Highway Traffic Safety Administration. 2016. *Draft Technical Assessment Report: Midterm Evaluation of Light-Duty Vehicle Greenhouse Gas Emission Standards and Corporate Average Fuel Economy Standards for Model Years* 2022–2025.

 https://nepis.epa.gov/Exe/ZyPDF.cgi/P100OXEO.PDF?Dockey=P100OXEO.PDF (accessed August 2017).
- Western Regional Climate Center (WRCC). No date. *Historical Climate Information, Fresno, California, Normals, Means, and Extremes*. http://www.wrcc.dri.edu/cgi-bin/clilcd.pl?ca93193 (accessed October 5, 2016).

12.4.4 Section 3.4, Noise and Vibration

- California Department of Transportation (Caltrans). 1998. *Technical Noise Supplement: A Technical Noise Supplement to the Traffic Noise Analysis Protocol.* October 1998. http://www.dot.ca.gov/hq/env/noise/pub/Technical%20Noise%20Supplement.pdf (accessed September 26, 2016).
- California Department of Transportation (Caltrans). 2011. *Traffic Noise Analysis Protocol for New Highway Construction, Reconstruction, and Retrofit Barrier Projects.* May 2011. www.dot.ca.gov/hq/env/noise/pub/ca tnap may2011.pdf (accessed September 26, 2016).
- California High-Speed Rail Authority (Authority). 2016a. *Connecting and Transforming California:* 2016 Business Plan. May 1, 2016.
- ——. 2016b. Merced to Fresno: Central Valley Wye, Record Set, Design Baseline Engineering Report. September 2016.
- California High-Speed Rail Authority and Federal Railroad Administration (Authority and FRA). 2005. Statewide Program Environmental Impact Report/Environmental Impact Statement. November 2005.
- ——. 2012a. Merced to Fresno Section Final Environmental Impact Report (EIR)/Environmental Impact Statement (EIS) and Final Section 4(f) Statement and Draft General Conformity Determination. April 2012.
- ——. 2012b. Merced to Fresno Section Noise and Vibration Technical Report. California High-Speed Train Final Project EIR/EIS. Sacramento, CA, and Washington, DC. Prepared by AECOM, CH2M HILL, and Harris Miller & Hanson Inc. April 2012.
- ———. 2014a. Fresno to Bakersfield Section Project EIR/EIS Noise and Vibration Technical Report.
- ———. 2014b. Environmental Methodology Guidelines, Version 5, California High Speed Rail Project Environmental Impact Report/Environmental Impact Statement. June 2014.
- ———. 2016. Merced to Fresno Section: Central Valley Wye Noise and Vibration Technical Report.
- California Public Utilities Commission (CUPC). 2002. Proposed Jefferson-Martin 230 kV

 Transmission Project Proponent's Environmental Assessment. September. p. 15–13.
- ——. 2009. East County Substation Project Environmental Impact Assessment. August. p. 4.10–25.
- ——. 2013. PG&E Windsor Substation Project Initial Study. July. p. 5–114.
- City of Chowchilla. 2011. *City of Chowchilla 2040 General Plan*. Adopted May 2, 2011. Prepared by Valley Planning Consultants Inc. (VPC). Chowchilla, CA.



- City of Merced. 2015. *Merced Vision 2030 General Plan*. Adopted January 3, 2012; reflects amendments through August 21, 2015. Merced, CA.
- City of Waterford. 2006. Waterford Vision 2025 General Plan. Adopted October 26, 2006. Waterford, CA.
- Davis, Joseph. 2017. Owner, Eagle Field Private Airstrip. Personal communication via telephone conversation regarding typical operations at Eagle Field private airstrip with Lily Gilbert, Ascent Environmental, September 5, 2017.
- Federal Highway Administration (FHWA). 2011. *Highway Traffic Noise: Analysis and Abatement Guidance*. December 2011.

 www.fhwa.dot.gov/environment/noise/regulations and guidance/analysis and abatement guidance/revguidance.pdf (accessed September 26, 2015).
- Federal Railroad Administration (FRA). 2012. High Speed Ground Transportation Noise and Vibration Impact Assessment Manual. May 2012.
- Federal Transit Administration (FTA). 2006. *Transit Noise and Vibration Impact Assessment Manual*. May 2006.
- Fresno County. 2003. Fresno County General Plan. Adopted October 3, 2000; reflects amendments through March 25, 2003. Fresno, CA.
- Madera County. 1995. Madera County General Plan. Adopted October 24, 1995. Madera, CA.
- Merced County. 2012. *Merced County General Plan Revised Draft Background Report.*November 30, 2012.
- ———. 2013a. 2030 Merced County General Plan.
 http://www.co.merced.ca.us/index.aspx?NID=2018. Adopted December 10, 2013. Merced, CA.
- ——. 2013b. Vega Solar Project Draft Environmental Impact Report. August 9, 2013. p. 3.10-14.
- Stanislaus County. 2016. *Stanislaus County General Plan.* Adopted August 23, 2016. http://www.stancounty.com/planning/pl/general-plan.shtm (accessed November 1, 2016).

12.4.5 Section 3.5, Electromagnetic Fields and Electromagnetic Interference

- American Conference of Governmental Industrial Hygienists (ACGIH). 1996. Threshold Limit Values for Chemical Substances and Physical Agents, Biological Exposure Indices. Cincinnati. OH.
- American National Standards Institute and Institute of Electrical and Electronics Engineers (ANSI/IEEE). 2006. IEEE Standard for Safety Levels with Respect to Human Exposure to Radio Frequency Electromagnetic Fields, 3 kHz to 300 GHz. IEEE Std C95.1-2005. April 19.
- Barlo, T., and A. Zdunek. 1995. Stray Current Corrosion in Electrified Rail Systems Final Report. May.
- California High-Speed Rail Authority (Authority). 2011. EMT Radio Frequency (RF) Spectrum Acquisition Strategy Technical Memorandum TM 300.03. Prepared by Parsons Brinckerhoff. May 5, 2011.
- ——. 2012. EIR/EIS Assessment of CHST Alignment EMF Footprint (Footprint Report) Technical Memorandum TM 300.07. Prepared by Parsons Brinckerhoff. Sacramento, CA and Venice, CA. February 27, 2012.
- ——. 2014. CHSTP Implementation Stage EMC Program Plan (ISEP), Revision 0. Prepared by Parsons Brinckerhoff. January 26.



- 2016. California High-Speed Rail Authority Acquires Radio Spectrum for Train Communications.
 https://www.hsr.ca.gov/docs/newsroom/2016_High_Speed_Rail_Acquires_Radio_Spectrum_for_Train_Communications_042716.pdf (accessed May 12, 2017).

 California High-Speed Rail Authority and Federal Railroad Administration (Authority and FRA).
 2010a. Measurement Procedure for Assessment of CHSRP Alignment EMI Footprint. TM 3.4.11. Prepared by Parsons Brinckerhoff. March 2010.
- ——. 2010b. California High-Speed Train Project Environmental Impact Report/Environmental Impact Statement—Merced to Fresno Section—Electromagnetic Fields and Electromagnetic Interference Footprint Measurement Report. Prepared by CH2M HILL and AECOM. Sacramento, CA, and, Washington, DC. October. Draft.
- ——. 2011. California High-Speed Train Project Environmental Impact Report/Environmental Impact Statement—San Jose to Merced Section—EMI/RF Baseline Measurements Technical Memorandum. Prepared by Parsons. San Francisco, CA. April. Draft.
- ——. 2012. Merced to Fresno Section Final Environmental Impact Report (EIR)/Environmental Impact Statement (EIS). Sacramento, CA, and Washington, DC. April 2012.
- California Highway Patrol. 2015. Central Division. www.chp.ca.gov/Find-an-Office/Central-Division (accessed April 28, 2015).
- California Public Utilities Commission. 1993. Order instituting investigation on the Commission's own motion to develop policies and procedures for addressing the potential health effects of electric and magnetic fields of utility facilities.
- Cavell, Mertz & Associates, Inc. 2015. FCCInfo. www.fccinfo.com/fccinfo google earth.php (accessed April 29, 2015 and July 28, 2016).
- City of Chowchilla. 2011. City of Chowchilla 2040 General Plan. Adopted May 2, 2011. Prepared by Valley Planning Consultants Inc. (VPC). Chowchilla, CA.
- ——. 2015. Chowchilla Police Department. http://www.ci.chowchilla.ca.us/police_main.htm (accessed April 28, 2015).
- Electric Power Research Institute (EPRI). 2004. Electromagnetic Interference with Implanted Medical Devices, 1997–2003. March 2004.

 http://www.epri.com/abstracts/Pages/ProductAbstract.aspx?ProductId=0000000000100

 5570 (accessed September 11, 2010).
- European Committee for Electrotechnical Standardization (CENELEC). 2006. Railway Applications—Electromagnetic compatibility, Part 4: Emission and immunity of the signaling and telecommunications apparatus. EN Standard 50121-4. July 2006.
- Federal Aviation Administration (FAA). 2014. Advisory Circular 20-158A—The Certification of Aircraft Electrical and Electronic Systems for Operation in the High-Intensity Radiated Fields (HIRF) Environment. May.

 https://www.faa.gov/regulations_policies/advisory_circulars/index.cfm/go/document.information/documentID/1024526 (accessed September 30, 2016).
- Federal Communications Commission, Office of Engineering and Technology (FCC). 1997. Evaluating Compliance with FCC Guidelines for Human Exposure to Radiofrequency Electromagnetic Fields. OET Bulletin 65. Edition 97–01. August.
- ———. 2008. Broadband Opportunities, Wireless Broadband Services. Wireless Broadband Technologies. http://wireless.fcc.gov/outreach/index.htm?job=wireless (accessed April 18, 2012).
- Federal Railroad Administration (FRA). 2006. EMF Monitoring on Amtrak's Northeast Corridor: Post-Electrification. Department of Transportation. Washington, DC. October.



- ———. 2015. USDOT FRA National Rail Network. July 2015. www.arcgis.com/home/item.html?id=93c8bc810064449d9376d68f996ead10 (accessed April 29, 2015).
- Federal Transit Administration. No date. Guidance on the Prevention and Mitigation of Environmental, Health and Safety Impacts of Electromagnetic Fields and Radiation for Electric Transit Systems.
- Field Management Services. 2009. University of Minnesota Central Corridor Light Rail Project EMI Threat Assessment. November 20.
- FireDepartment.net. No date. Fire Department Information. http://www.firedepartment.net/ (Accessed July 28, 2016).
- Golder Associates Inc. 2009. EMF Report: A Review of the Current Scientific Literature on Health Effects of Electric and Magnetic Fields. Submitted to Tom Stoops, Assistant Director, Oregon Department of Energy. November 23.
- Homefacts. No date. Police Stations in the United States. http://www.homefacts.com/policestations.html. (Accessed July 28, 2016).
- International Agency for Research on Cancer (IARC). 2002. IARC Monographs on the Evaluation of Carcinogenic Risks to Humans Volume 80: Non-Ionizing Radiation Part 1: Static and Extremely Low-Frequency Electric and Magnetic Fields.
- International Commission on Non-Ionizing Radiation Protection (ICNIRP). 2010. Guidelines for Limiting Exposure to Time-Varying Electric and Magnetic Fields (1 Hz to 100 kHz).
- Madera County. 1995. Madera County General Plan. Adopted October 24, 1995. Madera, CA. http://www.madera-county.com/index.php/forms-and-documents/category/46-general-plan-document-materials (accessed March 12, 2014).
- ———. 2015. Madera County Fire Department. www.madera-county.com/index.php/departments/links-to-departments/141-fire-department (accessed April 28, 2015).
- McGill University. 2008. McGill Research on EMF and Dairy Cattle: Summary of Findings on Significance of Results. Prepared by Exponent. http://www.eirgrid.com/media/Attachment%203.pdf New York, NY. December 29.
- Merced County. 2013. 2030 Merced County General Plan. Adopted December 10, 2013. http://www.co.merced.ca.us/documents/28/42/2030%20General%20Plan_201408201617 201408.pdf.
- National Cancer Institute (NCI). 2016. Electromagnetic Fields and Cancer.

 https://www.cancer.gov/about-cancer/causes-prevention/risk/radiation/electromagnetic-fields-fact-sheet (accessed September 21, 2016).
- National Institute on Environmental Health and Safety (NIEHS). 2016. Electric and Magnetic Fields. https://www.niehs.nih.gov/health/topics/agents/emf/ (accessed September 21, 2016).
- Savitz, D. A., H. Wachtel, F. A. Barnes, E. M. John, and J. G. Tvrdik. 1988. Case Control Study of Childhood Cancer and Exposure to 60 Hz Magnetic Fields. American Journal of Epidemiology 128:21–38.
- Severson, R. K., W. T. Kaune, D. B. Thomas, L. Heuser, S. Davis, and L. E. Sever. 1988. Acute Nonlymphocytic Leukemia and Residential Exposure to Power Frequency Magnetic Fields. American Journal of Epidemiology 128:10–20. Baltimore, MD.
- University of Michigan. 2009. Central Corridor Light Rail Project, Electromagnetic Interference Threat Assessment. November.



- Western Area Power Administration (WAPA). No date. Electric and Magnetic Fields.

 https://www.wapa.gov/regions/DSW/Environment/Documents/EMFbook.pdf (accessed August 2, 2016).
- World Health Organization (WHO). 2005. Electromagnetic Fields and Public Health: Effects of EMF on the Environment. February 2015. www.who.int/peh-emf/publications/facts/envimpactemf_infosheet.pdf (accessed September 20, 2015).
- ——. 2007. Environmental Health Criteria 238 Extremely Low Frequency Fields.

12.4.6 Section 3.6, Public Utilities and Energy

- AT&T Knowledge Ventures, LLP. 2007. Telephone Exchange Areas of California. Map.
- Bureau of Transportation Statistics. 2010. Average Fuel Efficiency of U.S. Passenger Cars and Trucks. www.bts.gov/publications/national_transportation_statistics/html /table_04_23.html (accessed April 27, 2010).
- Burt, Charles. 2005. Expert Report of Charles M. Burt, Ph.D., P.E on Friant Service Area: Reasonableness of Surface Water Use, Annual Gross Groundwater Pumping Requirement, and Estimated Increased Energy Use under the Spring Run Scenario by 2025. San Luis Obispo, CA. August 18. www.restoresjr.net/program_library/05-Pre-Settlement/ (accessed September 24, 2012).
- California Department of Finance (CDOF). 2013. *Total Population Projections for California and Counties: July 1, 2015 to 2060 in 5-year Increments*. January.
- California Department of Resources Recycling and Recovery (CalRecycle). 2016a. Solid Waste Information System (SWIS) Facility/Site Listing. Merced County, Billy Wright Disposal Site. www.calrecycle.ca.gov/SWFacilities/Directory/24AA0002/ Detail/ (accessed June 17, 2016).
- ———. 2016b. Solid Waste Information System (SWIS) Facility/Site Listing. Merced County, Highway 59 Disposal Site. www.calrecycle.ca.gov/SWFacilities/Directory/24AA0002/Detail/ (accessed June 17, 2016).
- ———. 2016c. Solid Waste Information System (SWIS) Facility/Site Listing. Madera County, Fairmead Disposal Site. www.calrecycle.ca.gov/SWFacilities/Directory/20-AA-0002/Detail/ (accessed June 17, 2016).
- ——. 2016d. Solid Waste Information System (SWIS) Facility/Site Listing. Fresno County, American Avenue Disposal Site. www.calrecycle.ca.gov/SWFacilities/Directory/10-AA-0009/Detail/ (accessed November 1, 2016).
- . 2016e. Solid Waste Information System (SWIS) Facility/Site Listing. Stanislaus County, Fink Road Landfill. www.calrecycle.ca.gov/SWFacilities/Directory/50-AA-0001/Detail/ (accessed November 1, 2016).
- California Department of Toxic Substances Control (DTSC). 2015. Commercial Offsite Hazardous Waste Facilities. www.envirostor.dtsc.ca.gov/public/commercial_offsite.asp (accessed March 17, 2015).
- California Department of Water Resources (DWR). 2013. Draft North of the Delta Offstream Storage Project EIR/EIS. Power Production and Energy. p. 31–7. December 2013.
- California Energy Commission (CEC). 2010. Summer 2010 Electricity Supply and Demand Outlook, Staff Report. CEC-20-2010-003-SD. May 2010.
- ——. 2014a. Demand Analysis Office. *California Energy Demand Updated Forecast*, 2015-2025. December 2014.







www.waterboards.ca.gov/centralvalley/board_decisions/adopted_orders/merced/r5-2014-0139.pdf (accessed October 28, 2016).

- City of Chowchilla. 2011a. *City of Chowchilla 2040 General Plan Update.*www.ci.chowchilla.ca.us/comdev/planning.htm#gen%20plan. Prepared by Valley Planning Consultants Inc. (VPC). Chowchilla, CA.
- 2011b. City of Chowchilla Sphere of Influence Expansion and Municipal Service Review. Prepared for the Madera Local Agency Formation Commission (LAFCo). September. http://madera-county.com/index.php/forms-and-documents/category/433-municipal-service-review-reports?download=3888:final-soi-msr-report-8-15-11-with-corrections.
- ———. 2015. Chowchilla Municipal Code. Chapter 13.04 Water Service. Available at https://www.municode.com/library/ca/chowchilla_city/codes/code_of_ordinances?nodeld =CD_ORD_TIT13PUS (accessed December 1, 2016).
- City of Fresno. 2016. American Avenue Landfill.

 www.fresno.gov/Government/DepartmentDirectory/PublicUtilities/SolidWaste/additional/a
 mericanavelandfill.htm
- City of Merced. No date. *Storm Drains*. www.cityofmerced.org/depts/pw/storm_drains.asp. (accessed October 3, 2016).
- ———. 2015. Merced Vision 2030 General Plan. Merced, CA. Adopted January 3, 2012 and updated August 2015. www.cityofmerced.org/depts/cd/planning/merced vision 2030 general plan.asp.
- Fresno County. 2003. Fresno County General Plan. Adopted October 3, 2000; reflects amendments through March 25, 2003. www.co.fresno.ca.us/DepartmentPage.aspx?id=68048 (accessed September 26, 2016).
- Madera County. 1995. *Madera County General Plan Policy Document*. Madera, CA. Adopted October 24, 1995. www.madera-county.com/rma/planningdept/planning_dept_docs.html (accessed July 2010).
- ———. 2008. Integrated Regional Water Management Plan, Volume 1. Prepared by Boyle Engineering Corporation. April. www.madera-county.com/index.php/forms-and-documents/category/167-the-integrated-regional-water-management-plan-irwmp?download=1918:the-integrated-regional-water-management-plan.
- ———. 2016. Madera County. Madera County Municipal Code. Title 13: Water and Sewers and Title 14 Buildings and Construction. Available at https://www.municode.com/library/ca/madera_county/codes/code_of_ordinances?nodeld=MADERA_CO_MUNICIPAL_CODE (accessed December 1, 2016).
- Madera County Local Agency Formation Commission (Madera County LAFCo). 2007. *Municipal Service Reviews, Eight Public Water Districts Madera County, Final Draft.* Prepared by Urban and Environmental Consulting. Madera, CA. October.
- Merced County. 2013a. 2030 Merced County General Plan. www.co.merced.ca.us/DocumentCenter/Home/View/6766.
- ——. 2013b. Merced Integrated Regional Water Management Plan. Prepared by RMC. August. http://mercedirwmp.org/files/Merced_IRWM_Plan.pdf
- Merced County Local Agency Formation Commission (Merced County LAFCo). 2007. Water and Sewer Providers Municipal Service Review. Prepared by Economic and Planning Systems, Inc.
 - www.lafcomerced.org/pages/pdfs/MSR/urban_sewer_and_water_district_final_msr_report.pdf (accessed October 5, 2012).



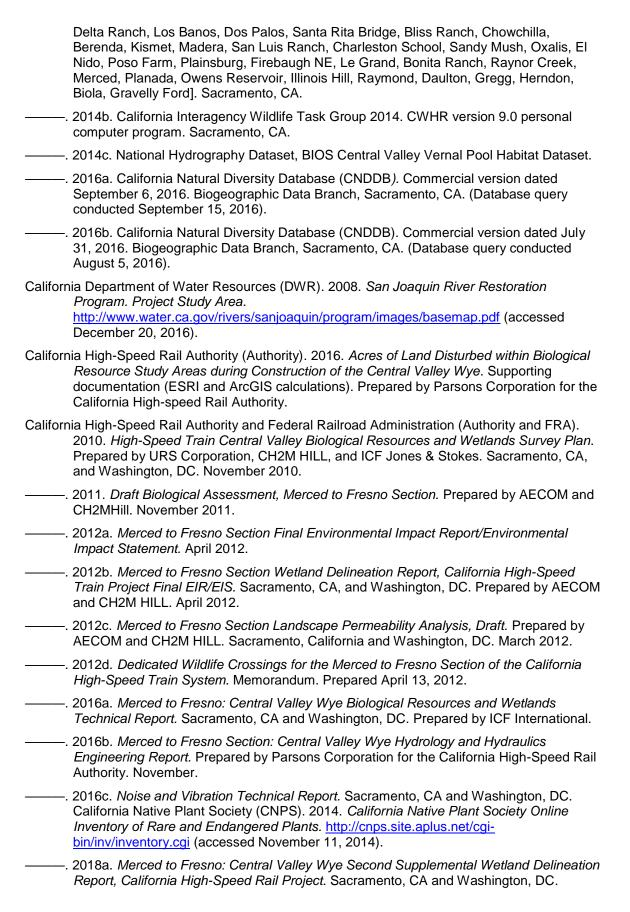
- Merced Storm Water Group. 2007. Storm Water Management Program. April. Submitted to Regional Water Quality Control Board Central Valley Region, Fresno Office. www.co.merced.ca.us/DocumentCenter/Home/View/635.
- Stanislaus County. 2016. Fink Road Sanitary Landfill. www.stancounty.com/er/landfill/ (accessed November 7, 2016).
- U.S. Energy Information Administration. 2016. *California, State Profile and Energy Estimates.* www.eia.gov/state/?sid=CA (accessed July 14, 2016).
- U.S. Environmental Protection Agency (USEPA). 2010. Fuel Economy Impact Analysis of RFG. www.afdc.energy.gov/pdfs/2876.pdf (accessed October 20, 2010).
- U.S. Geological Survey (USGS). 2016a. *USGS National Hydrology Dataset*. http://nhd.usgs.gov/ (accessed November 1, 2016).
- ——. 2016b. USGS California Water Science Center. *The Central Valley: San Joaquin Basin.* http://ca.water.usgs.gov/projects/central-valley/san-joaquin-basin.html (accessed June 29, 2016).

12.4.7 Section 3.7, Biological Resources and Wetlands

- Avian Power Line Interaction Committee (APLIC). 2006. Suggested Practices for Avian Protection on Power Lines: The State of the Art in 2006. Edison Electric Institute, APLIC, and the California Energy Commission. Washington, DC and Sacramento, CA.
- ———. 2012. Reducing Avian Collisions with Power Lines: The State of the Art in 2012. October. Edison Electric Institute and APLIC. Washington, DC.
- Baldwin, B. G., D. H. Goldman, D. J. Keil, R. Patterson, T. J. Rosatti, and D. H. Wilken (eds.). 2012. *The Jepson Manual: Vascular Plants of California*. Second Edition. Berkeley, CA: University of California Press.
- Brinson, M. M. 1993. *A Hydrogeomorphic Classification for Wetlands*. Technical Report WRP-DE-4, U.S. Army Engineer Waterways Experiment Station, Vicksburg, MS.
- CalFish. 2014. A California Cooperative Anadromous Fish and Habitat Data Program.

 Anadromous Fish Distribution.

 www.calfish.org/ProgramsData/Species/AnadromousFishDistribution.aspx (accessed January 12, 2015).
- California Department of Fish and Game (CDFG). 1988. *A Guide to Wildlife Habitats of California*. Edited by Kenneth E. Mayer and William F. Laudenslayer, Jr. (eds.). Available: https://www.wildlife.ca.gov/Data/CWHR/Wildlife-Habitats.
- ——. 1994. Staff Report Regarding Mitigation for Impacts on Swainson's Hawks (Buteo swainsoni) in the Central Valley of California. Sacramento, CA. November 8, 1994.
- ———. 2004. Approved Survey Methodology for the Blunt-Nosed Leopard Lizard. San Joaquin Valley Southern Sierra Region. Habitat Conservation Planning. Fresno, CA.
- ———. 2009. Protocols for Surveying and Evaluating Impacts on Special-Status Native Plant Populations and Natural Communities. California Natural Resources Agency. November 24, 2009.
- ———. 2010. Hierarchical List of Natural Communities with Holland Types, Sept. 2010. Last updated: September 2010. https://nrm.dfg.ca.gov/FileHandler.ashx?DocumentID=24716&inline (accessed December 16, 2016).
- ——. 2012. Staff Report on Burrowing Owl Mitigation. Sacramento, CA. March 7, 2012.
- California Department of Fish and Wildlife (CDFW). 2014a. California Natural Diversity Database, RareFind 3, Version 3.1.0. (November 1, 2014). [Quadrangles searched: Turner Ranch,





- California Native Plant Society (CNPS). 2016. *Inventory of Rare and Endangered Plants* (online edition, v8-02). California Native Plant Society, Sacramento, CA. www.rareplants.cnps.org (accessed August 4, 2016).
- California Wetlands Monitoring Workgroup (CWMW). 2013a. California Rapid Assessment Method (CRAM) for Wetlands, Version 6.1 pp. 67.
- ——. 2013b. California Rapid Assessment Method (CRAM) for Wetlands, Riverine Wetlands Field Book, Version 6.1 pp. 45.
- ———. 2013c. California Rapid Assessment Method (CRAM) for Wetlands, Depressional Wetlands Field Book, Version 6.1 pp. 43.
- ———. 2013d. California Rapid Assessment Method (CRAM) for Wetlands, Individual Vernal Pool Field Book, Version 6.1 pp. 30.
- ——. 2013e. California Rapid Assessment Method (CRAM) for Wetlands, Vernal Pool Systems Field Book, Version 6.1 pp. 41.
- CH2M HILL. 2003. Upper San Joaquin River Conceptual Restoration Plan Phase 1 planning document. Prepared for San Joaquin River Resource Management Coalition. Sacramento, CA. August 2003.
- ——. 2005. Upper San Joaquin River Conceptual Restoration Plan Phase 2 Report. December 2005.
- City of Chowchilla. 2011. *The City of Chowchilla 2040 General Plan*. May. Chowchilla, CA. http://www.ci.chowchilla.ca.us/comdev/com_econ_development.htm (accessed January 8, 2015).
- City of Merced. 2015. *Merced Vision 2030 General Plan*. Adopted January 3, 2012; reflects amendments through August 21, 2015. (accessed November 8, 2016).
- City of Waterford. 2006. Waterford Vision 2025 General Plan. Adopted October 26, 2006. http://cityofwaterford.org/departments/planning/general-plan (accessed August 16, 2016).
- Constable, J. L., B. L. Cypher, S. E. Phillips, and P. A. Kelly. 2009. *Conservation of San Joaquin Kit Foxes in Western Merced County, California*. Prepared for the Bureau of Reclamation, South-Central California Area Office. Fresno, CA.
- Cowardin, L. M., V. Carter, F. C. Golet, and E. T. LaRoe. 1979. Classification of Wetlands and Deepwater Habitats of the United States. Prepared for U.S. Department of the Interior, Fish and Wildlife Service, Washington, DC, Jamestown, ND. Northern Prairie Wildlife Research Center Online. http://pubs.er.usgs.gov/publication/2000109 (Version 04DEC1998).
- Cypher, B. L., S. E. Phillips, and P. A. Kelly. 2007. *Habitat Suitability and Potential Corridors for San Joaquin Kit Fox in the San Luis Unit—Fresno, Kings, and Merced Counties, California*. Prepared for the U.S. Bureau of Reclamation South-Central California Area Office and the U.S. Fish and Wildlife Service Endangered Species Program.
- Federal Railroad Administration (FRA). 2005. *High-Speed Ground Transportation Noise and Vibration Impact Assessment.*
- Fresno County. 2003. Fresno County General Plan. Adopted October 3, 2000; reflects amendments through March 25, 2003. http://www.co.fresno.ca.us/DepartmentPage.aspx?id=68048 (accessed August 16, 2016).
- Gogol-Prokurat, M. 2014. Essential Connectivity Areas California Essential Habitat Connectivity [CEHC] [ds620]. Biogeographic Information and Observation System (BIOS), California Department of Fish and Wildlife. https://map.dfg.ca.gov/bios (accessed December 20, 2016).



- Hickman, James C. (ed.). 1993. The Jepson Manual. Berkeley, CA: University of California Press.
- Holland, Robert F. 1986. *Preliminary Descriptions of the Terrestrial Natural Communities of California*. California Department of Fish and Game, Sacramento, CA.
- Huber, P. 2007. *Biogeographic Information and Observation System (BIOS), Wildlife Corridors San Joaquin Valley [ds423]*. California Department of Fish and Game. Sacramento, CA. http://bios.dfg.ca.gov/ (accessed December 16, 2014).
- Lichter, J. M., and P. A. Lindsey. 1994. The Use of Surface Treatments for the Prevention of Soil Compaction During Site Construction.
- Madera County. 1995. *Madera County 1995 General Plan Document*. <u>www.madera-county.com/index.php/forms-and-documents/category/46-general-plan-document-materials</u>.
- Merced County. 2013. 2030 Merced County General Plan. Prepared by Merced County. Adopted by Merced County Board of Supervisors Resolution No. 2013-147, December 10, 2013. www.co.merced.ca.us/DocumentCenter/Home/View/6766.
- Moyle, P. B. 2002. *Inland Fishes of California*. Berkeley and Los Angeles, CA: University of California Press.
- National Marine Fisheries Service (NMFS). 2012. *Biological and Conference Opinion, High Speed Train: Merced–Fresno. Southwest Region.* File No. 151422SWR2011SA00573 (TN/2011/05794). April 17, 2012.
- ———. 2015. 2015 Technical Memorandum Regarding the Accounting of San Joaquin River Spring-Run Chinook Salmon at the Central Valley Project and State Water Project Sacramento-San Joaquin Delta Fish Collection Facilities. Memorandum dated January 15, 2015.
- ——. 2016. June 16, 2016 Meeting Summary. Memorandum to Serge Stanich (Authority) from Katie Schmidt (NMFS). June 16, 2016.
- Natural Resources Conservation Service (NRCS). 2012. Soil Survey Geographic (SSURGO) Database for Madera and Merced Counties, California [Online]. U.S. Department of Agriculture. http://websoilsurvey.sc.egov.usda.gov/App/WebSoilSurvey.aspx (accessed November 1, 2016).
- Pacific Fisheries Management Council (PFMC). 2003. Review of 2002 Ocean Salmon Fisheries (document prepared for the Council and its advisory entities). Pacific Fishery Management Council. Portland, OR.
- ——. 2014. Appendix A to the Pacific Coast Salmon Fishery Management Plan a Modified by Amendment 18 to the Pacific Coast Salmon Plan, Identification and Description of Essential Fish Habitat Adverse Impacts and Recommended Conservation Measures for Salmon. Pacific Fishery Management Council. Portland, OR.
- Pacific Gas and Electric Company (PG&E). 2007. *PG&E San Joaquin Valley Operation & Maintenance Habitat Conservation Plan.* Habitat and Species Protection Program. San Francisco, CA. Prepared by Jones & Stokes, Sacramento, CA. https://www.fws.gov/ecos/ajax/docs/plan_documents/thcp/thcp_838.pdf (accessed December 16, 2016).
- Penrod, K., R. Hunter, and M. Merrifield. 2001. *Missing Linkages: Restoring Connectivity to the California Landscape*. Conference Proceedings, November 2, 2000, San Diego Zoo, San Diego, California. Co-sponsored by the California Wilderness Society, The Nature Conservancy, U.S. Geological Conservancy, U.S. Geological Survey, Center for Reproduction of Endangered Species, and California State Parks.



- Rustigian-Romsos, H. 2010. *Natural Landscape Blocks California Essential Habitat Connectivity (CEHC)* [ds621]. Biogeographic Information and Observation System (BIOS), California Department of Fish and Wildlife. https://map.dfg.ca.gov/bios (accessed October 12, 2016).
- San Joaquin River Restoration Program (SJRRP). 2016. Field Activity Advisory: Adult Spring-run Chinook Salmon Migration and Habitat Study. http://www.restoresjr.net/wp-content/uploads/20160629_FAA_SJR_AdultHoldingFINAL_v2.pdf. (accessed: September 30, 2016).
- San Joaquin Valley Regional Planning Agencies (SJVRPA). 2009. 2009 2010 Work Program. Prepared by San Joaquin Valley Regional Policy Council Members and Staff. October 2009.
- Spencer, W. D., P. Beier, K. Penrod, K. Winters, C. Paulman, H. Rustigian-Romsos, J. Strittholt, M. Parisi, and A. Pettler. 2010. California Essential Habitat Connectivity Project: A Strategy for Conserving a Connected California. Prepared for California Department of Transportation, California Department of Fish and Game, and Federal Highways Administration. February 2010.
- Stanislaus County. 2016. Stanislaus County General Plan. Adopted August 23, 2016. http://www.stancounty.com/planning/pl/general-plan.shtm (accessed August 30, 2016).
- Swainson's Hawk Technical Advisory Committee (SHTAC). 2000. Recommended Timing and Methodology for Swainson's Hawk Nesting Surveys in California's Central Valley. May 31, 2000.
- University of California. 2015. California Fish Website. Fish Species by Location.

 http://calfish.ucdavis.edu/location/?ds=697&reportnumber=1294&catcol=4703&categorysearch=Merced (accessed January 12, 2015).
- U.S. Army Corps of Engineers (USACE). 1987. *Corps of Engineers Wetland Delineation Manual*. Technical Report Y-87-1, Department of the Army Environmental Laboratory., U.S. Army Corps of Engineers Waterways Experiment Station, Wetlands Research Program, Vicksburg, MS.
- ———. 2005. Regulatory Guidance Letter No. 05-05: Ordinary High Water Mark Identification. December 7, 2005. www.usace.army.mil/Portals/2/docs/civilworks/RGLS/rgl05-05.pdf (accessed December 16, 2016).
- ——. 2008a. Regional Supplement to the Corps of Engineers Wetland Delineation Manual: Arid West Region. Wetlands Regulatory Assistance Program, Washington, DC.
- 2008b. A Field Guide to the Identification of the Ordinary High Water Mark (OHWM) in the Arid West Region of the Western United States. U.S. Army Corps of Engineers Cold Regions Research and Engineering Laboratory. By R. W. Lichvar and S. M. McColley. Hanover, NH. ERDC/CRREL TR-08-12.
- ——. 2016. Regulatory Guidance Letter No. 16-01: Jurisdictional Determinations. October
- U.S. Bureau of Reclamation (USBR). 2010 *Draft Fisheries Management Plan: A Framework for Adaptive Management in the San Joaquin River Restoration Program*. San Joaquin River Restoration Program Fisheries Management Work Group. November 2010.
- ———. 2013. Salmon Conservation & Research Facility. Permanent Flow Delivery. Appraisal study report. Central Valley Project. Friant, California. May. Denver, CO. http://www.restoresjr.net/download/program-documents/program-docs-2013/2013MaySalmonConsReseachFacPermFlowDelAppraisalStudyReport.pdf (accessed December 16, 2016).



U.S. Bureau of Reclamation and California Department of Water Resources (USBR and DWR). 2011. Draft Program Environmental Impact Statement/Environmental Impact Report for the San Joaquin River Restoration Program. 2012. Final Program Environmental Impact Statement/Environmental Impact Report. July 2012. http://www.usbr.gov/mp/nepa/nepa_projdetails.cfm?Project_ID=2940 (accessed November 3, 2016). USDA Farm Service Agency. 2010. National Agriculture Imagery Program (NAIP). https://gdg.sc.egov.usda.gov/ (accessed June 23, 2016). -. 2012. National Agriculture Imagery Program (NAIP). https://gdg.sc.egov.usda.gov/ (accessed June 23, 2016). 2014. National Agriculture Imagery Program (NAIP), https://gdg.sc.egov.usda.gov/ (accessed June 23, 2016). U.S. Fish and Wildlife Service (USFWS). 1996. Guidelines for Conducting and Reporting Botanical Inventories for Federally Listed, Proposed and Candidate Plants. (September 23). https://www.fws.gov/sacramento/es/Survey-Protocols-Guidelines/Documents/Listed plant survey guidelines.pdf (accessed December 16, 2016). -. 1998. Recovery Plan for Upland Species of the San Joaquin Valley, California. U.S. Fish and Wildlife Service, Region 1, Portland, OR. 319 pp. 1999a. San Joaquin Kit Fox Protocol for the Northern Range. Sacramento Fish and Wildlife Service, CA. June 1999. -. 1999b. Conservation Guidelines for the Valley Elderberry Longhorn Beetle. Sacramento Fish and Wildlife Office, CA. July 9, 1999. -. 2005. Recovery Plan for Vernal Pool Ecosystems of California and Southern Oregon. U.S. Fish and Wildlife Service, Region 1, Portland, OR. December 15, 2005 2008. Birds of Conservation Concern 2008. Division of Migratory Bird Management. Arlington, VA. 85 pp. www.fws.gov/migratorybirds/. —. 2010. San Joaquin Kit Fox (Vulpes macrotis mutica) 5-Year Review: Summary and Evaluation. Sacramento Fish and Wildlife Office, CA. -. 2011. Standardized Recommendations for Protection of the San Joaquin Kit Fox Prior to or During Ground Disturbance. Sacramento Fish and Wildlife Office, CA. -. 2012 Biological Opinion on the California High-Speed Train System: Merced to Fresno Section Project, Merced, Madera, and Fresno Counties. File No. 08ESMF00-2012-F-0248. September 14, 2012. —. 2014a. National Wetlands Inventory (NWI). www.fws.gov/Wetlands/Data/Data-Download.html (accessed November 1, 2016). 2014b. Programmatic Biological Opinion for Issuance of Permits under Section 404 of the Clean Water Act and Section 10 of the Rivers and Harbors Act, including Authorizations under 22 Nationwide Permits, for Projects that May Affect the Threatened Central California Tiger Salamander in Alameda, Contra Costa, San Mateo, Santa Clara, and Solano Counties, California. December 11, 2014. 32 pp. —. 2015. U.S. Critical Habitat Data. https://ecos.fws.gov/ecp/report/table/critical-habitat.html (accessed April 25, 2015). 2016. Habitat Conservation Plan Regional Summary Report: Region 8. http://ecos.fws.gov/ecp0/conservationPlan/region/summary?region=8&type=HCP (accessed September 28, 2016).



- ———. 2017. Official Species List, California High Speed Rail System: Merced to Fresno Section Central Valley Wye. Sacramento Fish and Wildlife Office, CA. Event Code 08ESMF00-2017-E-00613. Last updated December 21.
- U.S. Fish and Wildlife Service (USFWS) and California Department of Fish and Game (CDFG). 2003. Interim Guidance on Site Assessment and Field Surveys for Determining Presence or a Negative Finding of the California Tiger Salamander. October. Available: https://nrm.dfg.ca.gov/FileHandler.ashx?DocumentID=83915 (accessed December 9, 2016).
- Westervelt Ecological Services (WES). 2016. Dutchman Creek Conservation Easement. http://www.wesmitigation.com/cabanks/dutchman-creek-conservation-bank/. Digitized parcel data. (accessed February, 2016)
- Western Regional Climate Center (WRCC). 2016. General Climate Summary Tables for Merced Municipal Airport, California (Station 045532). http://www.wrcc.dri.edu (accessed December 16, 2016).

12.4.8 Section 3.8, Hydrology and Water Resources

- Agency for Toxic Substances and Disease Registry (ATSDR). 2011 March 3. *CCA-Treated Wood Factsheet*. http://www.atsdr.cdc.gov/toxfaqs/FS.asp?id=1202&tid=3 (accessed September 29, 2016).
- Burkhardt, M., L. Rossi, and M. Boller. 2008. *Release of Various Substances to the Environment by Regular Railway Operation*. www.researchgate.net/publication/37457664_Release of various substances to the environment by regular railway operation/links/00463 51f96becc332e000000 (accessed January 15, 2015).
- California Department of Fish and Game (CDFG). 2009. *Lake and Streambed Alteration Program, Lake or Streambed Alteration Agreement*. www.dfg.ca.gov/habcon/1600/ (accessed October 7, 2010).
- California Department of Water Resources (DWR). 2003. Flood Control Projects and Agencies. Revised October. www.water.ca.gov/floodmgmt/docs/map_fld_ctrl_prjagns.pdf (accessed January 9, 2015).
- 2004a. San Joaquin Valley Groundwater Basin, Chowchilla Subbasin. In *California's Groundwater: Bulletin 118*. Updated February 27, 2004.
 www.water.ca.gov/pubs/groundwater/bulletin_118/basindescriptions/5-22.05.pdf (accessed January 7, 2015).
- 2004b. San Joaquin Valley Groundwater Basin, Madera Subbasin. In *California's Groundwater: Bulletin 118*. Updated February 27, 2004.
 <u>www.water.ca.gov/pubs/groundwater/bulletin 118/basindescriptions/5-22.06.pdf</u> (accessed January 7, 2015).
- 2004c. San Joaquin Valley Groundwater Basin, Merced Subbasin. In *California's Groundwater: Bulletin 118*. Updated February 27, 2004.
 <u>www.water.ca.gov/pubs/groundwater/bulletin_118/basindescriptions/5-22.04.pdf</u> (accessed January 7, 2015).
- ______. 2004d. San Joaquin Valley Groundwater Basin, Modesto Subbasin. In California's Groundwater Bulletin 118. Updated February 27, 2004.
 <u>http://www.water.ca.gov/groundwater/bulletin118/basindescriptions/5-22.02.pdf</u>
 (accessed October 20, 2016).
- ——. 2006a. San Joaquin Valley Groundwater Basin, Delta-Mendota Subbasin. In *California's Groundwater: Bulletin 118*. Updated January 20, 2006.
 <u>www.water.ca.gov/pubs/groundwater/bulletin_118/basindescriptions/5-22.07.pdf</u> (accessed January 7, 2015).







- Central Valley Flood Protection Board (CVFPB). 2011. Designated Floodways. November 22. www.cvfpb.ca.gov/maps/DesignatedFloodways.doc (accessed December 15, 2015). -. 2016. Maps. www.cvfpb.ca.gov/maps/ (accessed March 25, 2015). Central Valley Regional Water Quality Control Board (Central Valley RWQCB). 2016. The Water Quality Control Plan (Basin Plan) for the California Regional Water Quality Control Board Central Valley Region. Fourth Edition, Revised April 2016 (with approved amendments). The Sacramento River Basin and San Joaquin River Basin. Sacramento, CA. September 15, 1998. www.waterboards.ca.gov/centralvalley/water_issues/basin_plans/sacsjr.pdf (accessed December 5, 2016). City of Chowchilla. 2010. General Plan Update 2040 Draft Environmental Impact Report. Chapter 4.9 Hydrology and Water Quality, www.ci.chowchilla.ca.us/dept,%20forms/Com%20Dev/ General%20Plan%20Update/2040%20GP%20RC%20DEIR/Volume%201/4.9%20Hydrol ogy%20and%20Water%20Quality%20.pdf (accessed December 30, 2014). 2011. City of Chowchilla 2040 General Plan. Adopted May 2. Open Space Element, Public Facilities and Services Element and Public Safety Element. www.ci.chowchilla.ca.us/dept.%20forms/Com%20Dev/General%20Plan/Table%20of%20 Contents.pdf (accessed April 8, 2015). City of Chowchilla, Chowchilla Water District, City of Madera, Madera County, Madera Irrigation District, South-East Madera County United. 2014. Draft Madera Regional Groundwater Management Plan. November. www.madera-county.com/index.php/countyforms/category/633-groundwater-management-plan?download=5668:draft-maderaregional-groundwater-management-plan (accessed January 21, 2015). City of Madera. 2016. Madera – Sewer Maintenance. http://www.cityofmadera.ca.gov/city-ofmadera/departments/public-works/sewage/ (accessed May 25, 2016). City of Merced. 2015. Merced Vision 2030 General Plan. Adopted January 3, 2012; reflects amendments through August 21, 2015. Merced, CA. City of Merced. No date. City of Merced – Storm Drains. www.cityofmerced.org/depts/pw/storm_drains.asp (accessed November 14, 2016). City of Waterford. 2006. Waterford Vision 2025 General Plan. http://cityofwaterford.org/departments/planning/general-plan/ (accessed October 28, 2016). Environmental Systems Research Institute (ESRI). 2013. Streetmap USA 10.2. (GIS shapefiles: railroads.sdc, highway.sdc) (accessed May 29, 2013). ESRI/National Geographic. 2015. National Geographic World Map (Streaming). http://goto.arcgisonline.com/maps/NatGeo_World_Map (accessed September 2015). Farmland Mapping and Monitoring Program (FMMP). 2014. Madera County and Merced County layers. www.conservation.ca.gov/dlrp/fmmp/products/Pages/Index.aspx, (accessed 2014).
- ———. 2008b. Flood Insurance Rate Map Panels Madera County. Effective September 26, 2008.

Federal Emergency Management Agency (FEMA). 2008a. Flood Insurance Rate Map Panels -

- ——. 2009. Guidelines and Specifications for Flood Hazard Mapping Partners. November 2009.
- ——. 2011. Floodplain Management Regulations.

Merced County. Effective December 2, 2008.

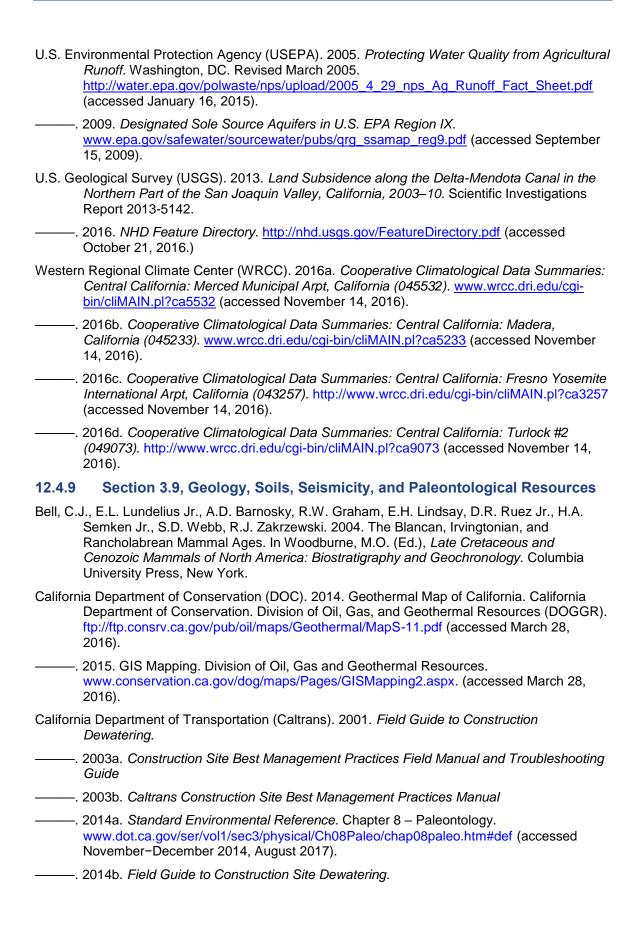


- Fresno County. 2003. Fresno County General Plan. http://www2.co.fresno.ca.us/4510/4360/ General_Plan/GP_Final_policy_doc/adopt_amend_credit_new.pdf (accessed October 28, 2016).
- Madera County. 1995. *Madera County General Plan*. Adopted October 24. Madera, CA. http://www.madera-county.com/index.php/forms-and-documents/category/46-general-plan-document-materials (accessed May 28, 2013).
- ———. 2013. Madera County Storm Water Management Plan. Prepared by Provost & Pritchard Consulting Group. February.
 <u>www.ebidboard.com/docs/1503/060066/Final%20Madera%20Co%20SWMP.pdf</u>
 (accessed May 28, 2013).
- Madera County Planning Department. 2012. Fairmead Colony Area Plan.
- Merced County. 2013. 2030 Merced County General Plan. Adopted December 10.
- Merced Storm Water Group (MSWG). 2007. Storm Water Management Program.

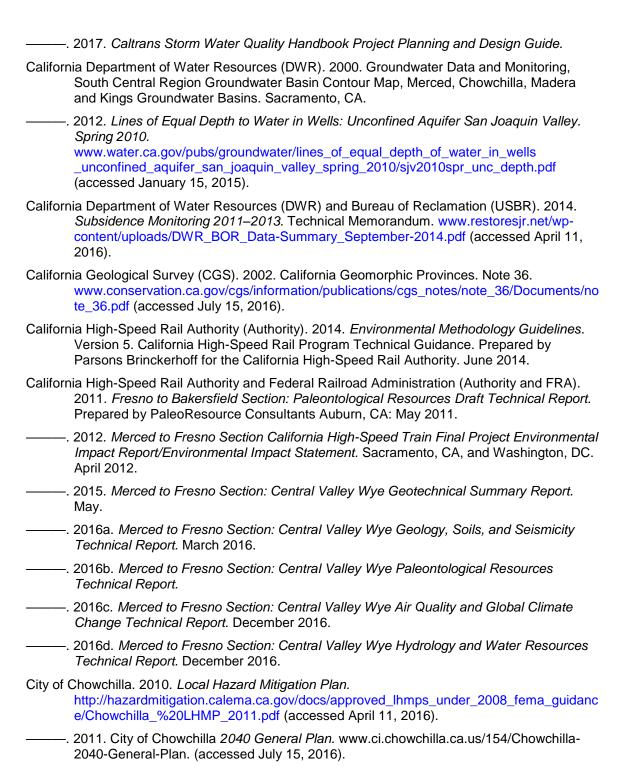
 www.waterboards.ca.gov/water_issues/programs/stormwater/swmp/merced_swmp.pdf
 (accessed May 28, 2013).
- National Map. 2013. National Elevation Dataset.
- Pacific Gas and Electric (PG&E). 2016. California High Speed Train Project Technical Study Report, Evaluation of Proposed Traction Power Substation Interconnections for Sites 4–13. May 14.
- San Joaquin River Exchange Contractors Water Authority (SJRECWA). 2012. Appendix D: Groundwater Conditions and Water Transfers in the Exchange Contractor's Service Area West of the San Joaquin River. In Water Transfer Program for the San Joaquin River Exchange Contractors Water Authority, 2014-2038.
- Stanislaus County. 2016. Stanislaus County General Plan. Adopted August 23, 2016. http://www.stancounty.com/planning/pl/general-plan.shtm (accessed August 30, 2016).
- State Water Resources Control Board (SWRCB). 2014. Designation of the California High Speed Rail Authority under the Phase II Permit.

 <a href="http://www.waterboards.ca.gov/water_issues/programs/tmdl/integrated2010.shtml?wbid=card=card=2010.shtml?wbid=2010.shtml?wbid=2010.
- ———. 2015. 2012 Integrated Report (Clean Water Act Section 303(d) List / 305(b) Report). July 30, 2015. www.waterboards.ca.gov/water_issues/programs/tmdl/integrated2012.shtml (accessed February 29, 2016).
- U.S. Bureau of Reclamation (USBR). 2008. *Draft Environmental Assessment Annexation of Subordinate Lands in Chowchilla Water District.* EA-07-44. May. Mid Pacific Region, South Central California Area Office. Fresno, CA.
- ——. 2014. San Joaquin River Restoration Flows and Seepage Update. San Joaquin River Restoration Program (SJRRP) Update. December. www.restoresjr.net/wp-content/uploads/General Outreach/Program Updates/20141202Update web ADA.pdf.
- U.S. Bureau of Reclamation and California Department of Water Resources (USBR and DWR). 2012. San Joaquin River Restoration Program Programmatic Environmental Impact Statement/Environmental Impact Report. July. www.restoresjr.net/ (accessed January 20, 2015).
- U.S. Department of Health and Human Services (USDHHS). 2001. *Toxicological Profile for Pentacholorophenol*. September.
- U.S. Department of Health and Human Services (USDHHS), Public Health Service, and Agency for Toxic Substances and Disease Registry (ATSDR). 2002 (September). *Toxicological Profile for Wood Creosote, Coal Tar Creosote, Coal Tar, Coal Tar Pitch, and Coal Tar Pitch Volatiles*.









- City of Merced. 2015. City of Merced Local Hazard Mitigation Plan.

 www.cityofmerced.org/depts/cd/planning/draft_local_hazard_mitigation_plan/draft_documents.asp. (accessed April 11, 2016).
- Clinkenbeard, J P. 1999. *Mineral Land Classification of Merced County, California*. DMG Open File Report 99-08. California Department of Conservation Division of Mines and Geology. Sacramento, CA.



- ——. 2012. Aggregate Sustainability in California. California Department of Conservation, California Geological Survey. (Map Sheet 52.) www.conservation.ca.gov/cgs/information/publications/ms/Documents/MS_52.pdf (accessed July 21, 2016).
- Ding, Duowen. 2017. *Understanding Ground Subsidence Caused by Dewatering: A Theoretical Approach.* May 25. EBA Engineering News. Available: www.ebaengineering.com/news/dewatering-approach. Accessed: October 25, 2017.
- Dundas, R.G., H.G. Gregory, and J.C. Chatters. 2010. Ground Sloths Megalonyx wheatleyi, Nothrotheriops shastensis and Paramylodon harlani from the Middle Irvingtonian Fairmead Landfill Locality, Madera County, California. Geological Society of America Abstracts, 2010 GSA Denver Annual Meeting. https://gsa.confex.com/gsa/2010AM/finalprogram/abstract_180558.htm (accessed November 2014).
- Dundas, R.G., F.J. Harmsen, and J. Wakabayashi. 2009. "Mammuthus and Camelops from Pleistocene Strata along the CALTRANS State Route 180 West Project, Fresno, California (abs)." Geological Society of America Abstracts with Programs 41:7:109.
- Dundas, R.G., R.B. Smith, and K.L. Verosub. 1996. "The Fairmead Landfill Locality (Pleistocene, Irvingtonian), Madera County: Preliminary Report and Significance." *PaleoBios* 17:2–4:50–58.
- Esmaili, R., S.A. Anvar, N. Talebbeydokhti, and F. Zareian. 2012. "Seismic performance evaluation of concrete gravity dams—A case study of Pine Flat Dam." In *Proceedings of the Fifteenth World Conference on Earthquake Engineering*. 1996. (accessed March 29, 2016).
- Faunt, C.C. 2009. *Groundwater Availability of the Central Valley Aquifer, California*. (U.S. Geological Survey Professional Paper 1766.) https://pubs.er.usgs.gov/publication/pp1766 (accessed March 29, 2016).
- Fresno County. 2000. Fresno County General Plan. Adopted October 3, 2000; reflects amendments through March 25, 2003. www.co.fresno.ca.us/home/showdocument?id=18117 (accessed September 12, 2016)
- Galloway, D.L., and F.S. Riley. 1999. "San Joaquin Valley, California—Largest human alteration of the Earth's surface." In *Land Subsidence in the United States*, Galloway, D.L., Jones, D.R., and Ingebritsen, S.E., eds. (USGS Circular 1182.) http://pubs.usgs.gov/circ/circ1182/. (accessed July 15, 2016).
- Google Earth Pro. 2016. Elevation Dataset. (accessed November 29, 2016).
- Harden, Deborah. 1998. California Geology. Upper Saddle River, NY: Prentice-Hall, Inc.
- Harmsen, F., R.G. Dundas, and J. Wakabayashi. 2008. Paleontological Mitigation Report, State Route 180 West, Segment 2 Project, Fresno County 06-FRE-180 KP R86.0/R89.8 (PM R53.3/R55.8). September 2008. Prepared for California Department of Transportation, District 6, Fresno, CA. www.dundaspaleolab.com/images/FRE-180WestPMR.pdf (accessed March 2012).
- Hilton, R.P., D.C. Dailey, and H.G. McDonald. 2000. "A Late Pleistocene Biota from the ARCO Arena Site, Sacramento, California." *Paleobios* 20:1:7–12.
- Hutchison, J.H. 1987. "Moles of the *Scapanus latimanus* Group (Talpidae, Insectivora) from the Pliocene and Pleistocene of California." *Contributions in Science No. 286.* Los Angeles, California: Los Angeles County Museum of Natural History.
- Ireland, R.L. 1986. Land Subsidence in the San Joaquin Valley, California, as of 1983. (USGS Water-Resources Investigations Report 85-4196.) https://pubs.er.usgs.gov/publication/wri854196. (accessed July 15, 2016).



- Ireland, R.L., J.F. Poland, and F.S. Riley. 1984. *Land Subsidence in the San Joaquin Valley, California as of 1980.* (USGS Professional Paper 437-I.)
- Jennings, C.W., and R.G. Strand. 1958. *Geologic Atlas of California Santa Cruz Sheet.*California Geological Survey, Geologic Atlas of California Map No.020. 1:125,000 scale. http://quake.ca.gov/gmaps/GAM/santacruz/santacruz.html (accessed November 17, 2016)
- Knudsen, K.L., J.D. J. Bott, M.O. Woods, and T.L. McGuire. 2009. *Development of a Liquefaction Hazard Screening Tool for Caltrans Bridge Sites*. Technical Council on Lifeline Earthquake Engineering Conference (TCLEE). Available: http://ascelibrary.org/doi/abs/10.1061/41050(357)55. Accessed: August 31, 2017.
- Lettis, W.R. 1982. Late Cenozoic Stratigraphy and Structure of the Western Margin of the San Joaquin Valley, California. (Open-File Report 82-526.) Reston, VA: U.S. Geological Survey.
- Lofgren, B. E. 1969. "Field Measurement of Aquifer-System Compaction, San Joaquin Valley, California, USA." In Tison, L. J. (ed.), *Land Subsidence*, Volume 1: International Association of Science and Hydrology, Publication 88, pp. 272–284.
- Madera County. 1995. *Madera County General Plan, Policy Document*. www.madera-county.com/index.php/county-forms/category/46-general-plan-document-materials?download=6386:general-plan-policy-document. (accessed July 15, 2016).
- ——. 2011. Local Hazard Mitigation Plan, Madera County, California. Figure c-14, Dam failure and inundation areas for state-jurisdictional and federal dams. February 2011.
- Marchand, D.E. 1976. Preliminary Geologic Maps Showing Quaternary Deposits of the Chowchilla Area (Santa Rita Bridge, Bliss Ranch, Chowchilla, Berenda, and Kismet 7-1/2' quadrangles), Eastern San Joaquin Valley, Merced and Madera Counties, California, scale 1:24,000. (U.S. Geological Survey Open-File Report 76-839.) http://ngmdb.usgs.gov/Prodesc/proddesc_15443.htm (accessed March 2011).
- Marchand, D.E., and A. Allwardt. 1978. Preliminary Geologic Map Showing Quaternary Geologic Deposits of the Northeastern San Joaquin Valley, California, scale 1:125,000. (U.S. Geological Survey Miscellaneous Field Studies MF-945.) http://ngmdb.usgs.gov/Prodesc/proddesc_6783.htm (accessed June 2016).
- ——. 1981. Late Cenozoic Stratigraphic Units, Northeastern San Joaquin Valley, California (Geological Survey Bulletin 1470). U.S. Department of the Interior, U.S. Geological Survey. United States Government Printing Office, Washington, DC. https://pubs.usgs.gov/bul/1470/report.pdf (accessed November 30, 2016).
- Merced County. 2000. *General Plan Safety Element*. http://co.merced.ca.us/DocumentCenter/Home/View/221. (accessed April 11, 2016).
- ——. 2011. Fairmead Colony Area Plan (Fairmead Neighborhood Mobility and Revitalization Strategy). www.madera-county.com/index.php/county-forms/category/52-fairmeadcolony-area-plan. (accessed August 18, 2017).
- ——. 2013. 2030 Merced County General Plan. www.co.merced.ca.us/DocumentView.aspx?DID=6766. (accessed July 15, 2016).
- Miller, R.V. and L. Busch. 2013. *Update of Mineral Land Classification: Aggregate Materials In The North San Francisco Bay Production-Consumption Region, Sonoma, Napa, Marin, and Southwestern Solano Counties, California. Special Report 205.* California Geological Survey, Department of Conservation. ftp://ftp.consrv.ca.gov/pub/dmg/pubs/sr/SR_205/SR%20205%20North%20Bay%20Report_Final.pdf (accessed June 16, 2017).



- Morberg, Mark. 2017. U.S. Bureau of Reclamation. Personal communication via telephone conversation regarding Subsidence Coordination Group with Diana Roberts, ICF, July 5, 2017.
- Natural Resources Conservation Service (NRCS). 2006. Soil Survey of Fresno County, California, Western Part. In cooperation with the Regents of the University of California (Agricultural Experiment Station) and United States Department of the Interior, Bureau of Land Management.
- ——. 2007. Soil Survey Geographic (SSURGO) database for Merced County, California, Western Part. Fort Worth, Texas. http://websoilsurvey.sc.egov.usda.gov/[websoilsurvey.sc.egov.usda.gov. (accessed December 17, 2007).
- ———. 2008. Soil Survey Geographic (SSURGO) database for Merced Area, California. Fort Worth, Texas. http://websoilsurvey.sc.egov.usda.gov/[websoilsurvey.sc.egov.usda.gov. (accessed March 31, 2008).
- ——. 2010. Soil Survey Geographic (SSURGO) database for Madera Area, California. Fort Worth, Texas. http://websoilsurvey.sc.egov.usda.gov/[websoilsurvey.sc.egov.usda.gov. (accessed October 26, 2010).
- ——. 2016. Web Soil Survey. http://websoilsurvey.sc.egov.usda.gov/App/WebSoilSurvey.aspx. (accessed July 13, 2016).
- ——. No date(a). Calculated Coefficients of Linear Extensibility. www.nrcs.usda.gov/wps/portal/nrcs/detail/soils/survey/office/ssr10/tr/?cid=nrcs144p2_07 4840 (accessed August 25, 2017).
- No date(b). NSSH part 618 (subpart A): Soil properties and qualities. www.nrcs.usda.gov/wps/portal/nrcs/detail/soils/survey/?cid=nrcs142p2_054223. (accessed August 25, 2017).
- Ngo, M.M., J.A. Canchola, and R.G. Dundas. 2010. "Avifauna of the Middle Irvingtonian Fairmead Landfill Locality, Madera County, California." *Geological Society of America Abstracts*, 2010 GSA Denver Annual Meeting. gsa.confex.com/gsa/2010AM/finalprogram/abstract_181387.htm (accessed November 2014).
- Norris, R.M., and R.W. Webb. 1990. *Geology of California*. 2nd edition. New York: John Wiley and Sons.
- Pescara, M., G.M. Gaspari, and L. Repetto. 2011. "Design of underground structures under seismic conditions: a long deep tunnel and a metro tunnel." ETH Zurich—15. Dec. 2011 *Colloquium on Seismic Design of Tunnels*. www.ethz.ch/content/dam/ethz/special-interest/baug/igt/tunneling-dam/kolloquien/2011/pescara.pdf (accessed August 4, 2017).
- Piper, A.M., H.S. Gale, H.E. Thomas, T.W. Robinson. 1939. *Geology and Ground-Water Hydrology of the Mokelumne Area, California. Water-Supply Paper 780.* United States Department of the Interior. Geological Survey. Washington, DC.
- Sierra College Natural History Museum. 2012. Database Search: Results of Vertebrate Collections Search for San Jose to Merced Section of California High-Speed Train System. Rocklin, CA. Prepared for Infrastructure Engineering Corporation, Menlo Park, CA.
- Sneed, M., J. Brandt, and M. Solt. 2013. Land Subsidence along the Delta-Mendota Canal in the Northern Part of the San Joaquin Valley, California, 2003–10. (U.S. Geological Survey Scientific Investigations Report 2013–5142). http://pubs.usgs.gov/sir/2013/5142/(accessed March 29, 2016).
- Society of Vertebrate Paleontology (SVP) Conformable Impact Mitigation Guidelines Committee. 1995. "Assessment and Mitigation of Adverse Impacts to Nonrenewable Paleontologic





- https://volcanoes.usgs.gov/volcanoes/long_valley/. Last modified: March 16, 2016. (accessed August 1, 2016).

 Wagner, D.L., E.J. Bortugno, and R.D. McJunkin. 1991. Geologic Map of the San Francisco San Jose Quadrangle, scale 1: 250,000. Regional Geologic Map Series, Map No. 5A.
- Sacramento, CA: California Geological Survey.

 Wentworth, C. M., M.C. Blake, Jr., R.J. McLaughlin, and R.W. Graymer. 1999. Preliminary Geologic Map of the San Jose 30 x 60-Minute Quadrangle. (U.S. Geological Survey Open-File Report 98-795.) http://pubs.usgs.gov/of/1998/of98-795/. (accessed March

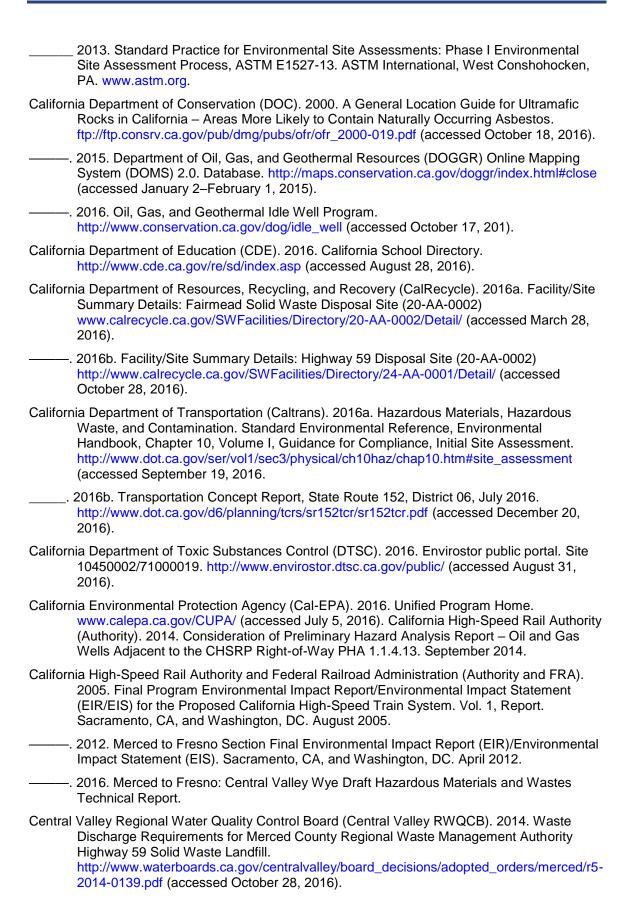
12.4.10 Section 3.10, Hazardous Materials and Wastes

-. 2016. Volcano Hazards Program. Long Valley Caldera.

- Agency for Toxic Substances and Disease Registry (ATSDR). 2011. CCA-Treated Wood Factsheet. March 3. http://www.atsdr.cdc.gov/toxfaqs/FS.asp?id=1202&tid=3 (accessed September 29, 2016).
- American Society for Testing and Materials International (ASTM). 2011. Standard Practice for Environmental Site Assessments: Phase II Environmental Site Assessment Process, ASTM E1903-11. ASTM International, West Conshohocken, PA. www.astm.org.

2011).







- City of Chowchilla. 2011a. Local Hazard Mitigation Plan. http://hazardmitigation.calema.ca.gov/docs/approved_lhmps_under_2008_fema_guidance/Chowchilla %20LHMP 2011.pdf. 2011.
- ——. 2011b. City of Chowchilla 2040 General Plan. Adopted May 2, 2011. Prepared by Valley Planning Consultants Inc. (VPC). Chowchilla, CA.
- City of Merced. 2015. Merced Vision 2030 General Plan. Adopted January 3, 2012; reflects amendments through August 21, 2015. https://www.cityofmerced.org/depts/cd/planning/merced_vision_2030_general_plan.asp (accessed September 12, 2016).
- City of Waterford. 2006. Waterford Vision 2025 General Plan. Adopted October 26, 2006. http://cityofwaterford.org/departments/planning/general-plan/ (accessed September 12, 2016).
- Environmental Data Resources (EDR). 2016. EDR DataMapTM Environmental DataMapTMArea Study, High Speed Rail- Road 11 Alternative. July 15.
- Fresno County. 2003. Fresno County General Plan. Adopted October 3, 2000; reflects amendments through March 25, 2003. http://www.co.fresno.ca.us/DepartmentPage.aspx?id=68048 (accessed September 12, 2016).
- General Electric Company. 2016. Second Quarter 2016 Groundwater Monitoring and Remediation Report: Former Kendall Site, Merced, California. Prepared by Amec Foster Wheeler Environment & Infrastructure, Inc.
- Madera County. 1995. Madera County General Plan. Adopted October 24, 1995. Madera, CA. http://www.madera-county.com/index.php/forms-and-documents/category/46-general-plan-document-materials. (accessed March 12, 2014).
- ——. 2010. Madera County Operational Area Emergency Operations Plan. http://www.madera-county.com/index.php/emergency-operations-plan. January 2010.
- ——. 2011. Madera County, California Local Hazard Mitigation Plan. Final Plan. February 2011.
- Merced County. 2013a. 2030 Merced County General Plan. Adopted December 10, 2013. http://www.co.merced.ca.us/documents/28/42/2030%20General%20Plan_201408201617 201408.pdf.
- ———. 2013b. County of Merced Emergency Operations Plan. Prepared by Howell Consulting. December 2013.
 http://www.co.merced.ca.us/BoardAgenda/2013/MG189171/AS189204/AS189214/AI189 266/DO188949/all pages.pdf.
- ———. 2014. Merced County Multi-Jurisdictional Local Hazard Mitigation Plan. Prepared by Howell Consulting. August 2014. http://www.mercedhazmit.com/.
- Merced County Regional Waste Management Authority (MCRWMA). 2016. First Semi-Annual 2016 Monitoring Summary for Highway 59 Landfill, Merced County, California. Prepared by EBA Engineering.
- State Water Resources Control Board (SWRCB). 2016. GeoTracker public portal. Sites SL185092894, L10002455947, SLT5FS204438, J09CA079400/T0601938335. http://geotracker.waterboards.ca.gov/ (accessed August 31, 2016).
- U.S. Department of Health and Human Services (USDHHS). 2001. Toxicological Profile for Pentachlorophenol.
- ——. 2002. Toxicological Profile for Wood Creosote, Coal Tar Creosote, Coal Tar, Coal Tar Pitch, and Coal Tar Pitch Volatiles.



- U.S. Environmental Protection Agency (USEPA). 2009a. Lead: Renovation, Repair, and Painting. Washington, DC. http://www.epa.gov/lead/pubs/renovation.htm.
- ——. 2009b. Pollution Prevention and Toxics: Asbestos. Washington, DC. http://www.epa.gov/lead/pubs/renovation.htm.
- Van Gosen, B.S., and J.P. Clinkenbeard. 2011. Reported Historic Asbestos Mines, Historic Asbestos Prospects, and Other Natural Occurrences of Asbestos in California: U.S. Geological Survey Open-File Report 2011-1188. http://pubs.usgs.gov/of/2011/1188/ (accessed March 29, 2016).

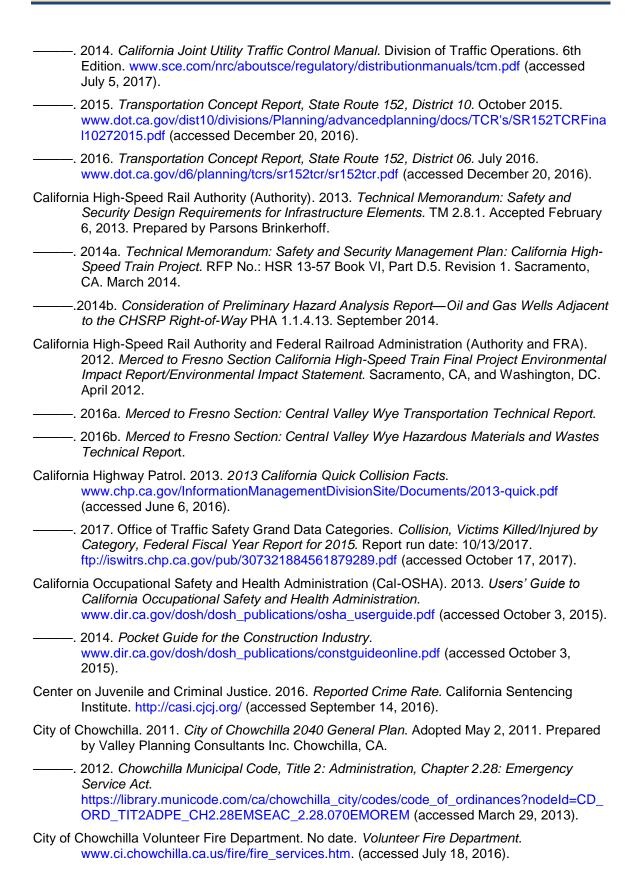
12.4.11 Section 3.11, Safety and Security

- Airport-Data.com. 2013. *United States Airport Finder*. www.airport-data.com/airportfinder.html (accessed October 16, 2013).
- Anderson, Lisa. 2010. Battalion Chief, Madera County Fire Department, Madera, CA. Personal communication via telephone regarding emergency response procedures with Colleen Roberts, CH2M HILL, May 27, 2010.
- Biesenthal, Jeff. 2016. Fire Captain, Madera County Fire Department, Station #3, Madera, CA. Personal communication via phone conversation regarding emergency response times with Laura Johnson, ICF International, November 10, 2016.
- Botti, Tony. 2016. Fresno County Sheriff's Department. Personal communication via email and telephone conversation regarding the Sherriff's Department response times with Lily Gilbert, Ascent Environmental, September 29, 2016.
- Brown, Larry. 2016. Fresno County Fire Protection District/CAL FIRE. Personal communication via email regarding fire station and response time information with Lily Gilbert, Ascent Environmental, September 29, 2016.
- California Department of Education (CDE). 2013. *California School Directory*. www.cde.ca.gov/re/sd/ (accessed March 2013).
- ——. 2016. California School Directory. www.cde.ca.gov/re/sd/ (accessed September 2016).
- California Department of Forestry and Fire Protection (CAL FIRE). 2007a. Map—Draft Fire Hazard Severity Zones in LRA (Local Resource Area), Merced County. Fire and Resource Assessment Program. September 21.
- ——. 2007b. Map—Draft Fire Hazard Severity Zones in LRA (Local Resource Area), Madera County. Fire and Resource Assessment Program. September 20.
- ——. 2010. 2010 Strategic Fire Plan for California. Sacramento, CA. June.
- ———. 2012. Fire Hazard Severity Zone Development.

 www.fire.ca.gov/fire_prevention/fire_prevention_wildland_zones_development.

 (accessed June 2016).
- California Department of Public Health (CDPH). 2016. *Valley Fever Fact Sheet*. https://www.cdph.ca.gov/Programs/CID/DCDC/Pages/Coccidioidomycosis.aspx (accessed: July 2016).
- California Department of Transportation (Caltrans). 2011. *California Airport Land Use Planning Handbook*. Division of Aeronautics. October 2011. http://dot.ca.gov/hq/planning/aeronaut/documents/alucp/AirportLandUsePlanningHandbook.pdf (accessed June 14, 2016).
- ———. 2012. California Manual on Uniform Traffic Control Devices. Temporary Traffic Control. 2012 Edition. www.watchbook.org/caltrans4/docs/CAMUTCD.pdf (accessed July 3, 2017).







City of Merced. 2015a. Merced Vision 2030 General Plan. Adopted January 3, 2012; reflects amendments through August 21, 2015. www.cityofmerced.org/depts/cd/planning/merced vision 2030 general plan.asp (accessed September 26, 2016). 2015b. City of Merced Draft Local Hazard Mitigation Plan. Adopted March 16, 2015. www.cityofmerced.org/depts/cd/planning/draft local hazard mitigation plan/draft docum ents.asp (accessed September 26, 2016). City of Oakdale. 1996. Oakdale Municipal Airport Master Plan 1995-2015. http://media.wix.com/ugd/49e361 9c9892626a934832817b3a9eb1f920d8.pdf (accessed September 27, 2016). City of Waterford. 2006. Waterford Vision 2025 General Plan. Adopted October 26, 2006. http://cityofwaterford.org/departments/planning/general-plan/ (accessed September 27, 2016). 2011a. Draft Local Hazard Mitigation Plan. http://cityofwaterford.org/wpcontent/uploads/2010/09/HMP-Policy-draft.pdf (accessed September 26, 2016). 2011b. City of Waterford Emergency Operations Plan. http://50.87.249.78/~cityofw9/wpcontent/uploads/2011/11/EOP-Final-Combined-11-7-11-2.pdf (accessed September 26, 2016). Doering, John. 2016. Stanislaus County Counsel. Personal communication via email regarding station and response time information with Lily Gilbert, Ascent Environmental, October 10, 2016. Eber, Lance. 2016. Merced Police Department, Merced, CA. Personal communication via telephone conversation regarding police department response times with Lily Gilbert, Ascent Environmental, September 28, 2016. Federal Aviation Administration (FAA). 2013. Airport Data and Contact Information. www.faa.gov/airports/airport safety/airportdata 5010/ (accessed October 16, 2013). Federal Bureau of Investigation (FBI). 2015. National Uniform Crime Reporting Program. Table 11, Crime in the United States, Offenses Known to Law Enforcement by State, Tribal, and Other Agencies, 2014. www.fbi.gov/about-us/cjis/ucr/crime-in-the-u.s/2014/crime-inthe-u.s.-2014/tables/table-11/table-11pieces/Table_11_Offenses_Known_to_Law_Enforcement_California_by_State_Tribal_an d_Other_Agencies_2014.xls (accessed July 8, 2016). Federal Railroad Administration (FRA). 2014. Section 9.12 - Definitions. Federal Railroad Administration Office of Safety Analysis Web Site. http://safetydata.fra.dot.gov/OfficeofSafety/publicsite/Definitions.aspx (accessed March 3, 2014). 2016a. Table 1.11: One Year Accident/Incident Overview by State/Region/County. Madera County. 2011-2015. Office of Safety Analysis. http://safetydata.fra.dot.gov/OfficeofSafety/ (accessed December 21, 2016). -. 2016b. Table 1.11: One Year Accident/Incident Overview by State/Region. Merced County. 2011-2015. Office of Safety Analysis. http://safetydata.fra.dot.gov/OfficeofSafety/ (accessed December 21, 2016). -. 2016c. Table 2.07: Trespasser Casualties. All States. 2015. Office of Safety Analysis.

http://safetydata.fra.dot.gov/OfficeofSafety/ (accessed December 21, 2016).

http://safetydata.fra.dot.gov/OfficeofSafety/ (accessed December 21, 2016)

.2016d. Table 2.08: Highway-Rail Crossings. All States. 2015. Office of Safety Analysis.



- ——. 2016e. Tables 5.11 and 5.12 [Highway-Rail Crossing Inventory] Query by Location. Office of Safety Analysis. http://safetydata.fra.dot.gov/OfficeofSafety/ (accessed July 19, 2016).
- FireDepartment.net. No date. Oakdale Rural Fire Protection District. Available: www.firedepartment.net/directory/california/stanislaus-county/oakdale/oakdale-rural-fire-protection-district (accessed November 7, 2016).
- Fresno County. 2003. Fresno County General Plan. Adopted October 3, 2000; reflects amendments through March 25, 2003. www.co.fresno.ca.us/DepartmentPage.aspx?id=68048 (accessed September 26, 2016).
- ———. 2009. Fresno County Multi-Hazard Mitigation Plan. http://hazardmitigation.calema.ca.gov/docs/approved_lhmps_under_2008_fema_guidanc e/Fresno MHMP.pdf (accessed September 26, 2016).
- Galpini, Cassidy. 2016. Chowchilla Police Department, Chowchilla, CA. Personal communication via telephone regarding police department response times with Merin Swenson, ICF International, July 12, 2016.
- Giardini, Steve. 2016. City of Madera Fire Department. Personal communication via telephone regarding fire department equipment with Merin Swenson, ICF International, July 18, 2016.
- Henry, Shawn. 2016. City of Merced Fire Department. Personal communication via telephone regarding fire department equipment with Merin Swenson, ICF International, July 18, 2016.
- Higginbotham, Carissa. 2016. Stanislaus Consolidated Fire Department. Personal communication via email regarding fire department response times and equipment list with Lily Gilbert, Ascent Environmental, October 14, 2016.
- Koerperich, Nancy. 2016. Merced County Fire Department. Personal communication via telephone regarding fire department equipment with Merin Swenson, ICF International, July 18, 2016.
- Madera County. 1989. Madera County Municipal Code, Title 18: Zoning, Chapter 18.88.040: Public Utilities.

 www.municode.com/library/ca/madera_county/codes/code_of_ordinances?nodeld=TIT18
 ZO_CH18.88LAUSRE_18.88.040PUUT (accessed October 20, 2016).
- ——.1995. *Madera County General Plan*. Adopted October 24, 1995. Madera, CA. www.madera-county.com/rma/planningdept/planning_dept_docs.html (accessed July 2010).
- ———. 2010. Operational Area Emergency Operations Plan. www.maderacounty.com/index.php/emergency-operations-plan (accessed June 18, 2013).
- ———. 2013. Madera County Municipal Code, Chapter 2.78: Emergency Services and Disaster. https://library.municode.com/ca/madera_county/codes/code_of_ordinances?nodeId=TIT2 ADPE_CH2.78EMSEDI_2.78.140EX (accessed March 21, 2014).
- Madera County Airport Land Use Commission. 2015. *Madera Countywide Airport Land Use Compatibility Plan*. Madera, CA. September 29. www.madera-county.com/index.php/county-forms/category/49-madera-county-reports-and-documents?download=5187:airport-land-use-compatibility-plan-madera-county-airports (accessed July 14, 2016).
- Madera County Fire Department. No date. Website. Fire Prevention and Suppression. www.madera-county.com/index.php/departments/links-to-departments/141-fire-department (accessed July 18, 2016).



- Madera County Planning Department. 2012. Fairmead Colony Area Plan, Draft. www.madera-county.com/index.php/forms-and-documents/category/52-fairmead-colony-area-plan?download=1171:1331679965documentuploadexhdfairmeadcolonyareaplanalternatived (accessed December 30, 2014).
- Madera County Transportation Commission (MCTC). 2004. *Madera County 2004 Regional Bicycle Transportation Plan*. January 2004. http://www.maderactc.org/wp-content/uploads/2015/07/2004BikePlanFinal.pdf (accessed April 4, 2013).
- Marrison, Tim. 2016. City of Los Banos Fire Department. Personal communication via telephone regarding fire department equipment with Merin Swenson, ICF International, July 18, 2016.
- Merced County. 2013a. 2030 Merced County General Plan. Merced, CA. Adopted December 10, 2013.
- ———. 2013b. County of Merced Emergency Operations Plan. www.co.merced.ca.us/BoardAgenda/2013/MG189171/AS189204/AS189214/AI189266/D O188949/all_pages.pdf (accessed June 13, 2016).
- ———. 2013c. Merced County Municipal Code, Title 2 Administration, Chapter 2.72, Office of Emergency Services and Operational Area Council. www.qcode.us/codes/mercedcounty/ (accessed March 21, 2014).
- Merced County Association of Governments (MCAG). 2008. *Merced County Regional Bicycle Transportation Plan.* Adopted 21, 2008. www.mcagov.org /pdfs/2009/FinalRegBP.pdf (accessed April 4, 2013).
- Moore, Hank. 2009. Fire Marshal, Merced County Fire Department, Merced, CA. Personal communication via phone conversation regarding emergency procedures with Colleen Roberts, CH2M HILL, December 1, 2009.
- National Fire Protection Association (NFPA). 2010. NFPA 130—Standard for Fixed Guideway Transit and Passenger Rail Systems. 2010 Edition. Quincy, MA.
- ———. 2016. NFPA 1710—Standard for the Organization and Deployment of Fire Suppression Operations, Emergency Medical Operations, and Special Operations to the Public by Career Fire Departments. 2016 Edition. Quincy, MA.
- National Wildfire Coordination Group. 2016. Interagency Helicopter Operations Guide. June.
- Oakdale Rural Fire Protection District (ORFPD). 2009. Fire Master Plan for the Oakdale Rural Fire Protection District. Volume 1.
- Pogue, Tyson. 2016. Commander, Madera County Sheriff's Department, Madera, CA. Personal communication via email conversation regarding police department response times with Laura Johnson, ICF International, December 2, 2016.
- St. Marie, Richard. 2016. Merced County Sheriff's Office, Merced, CA. Personal communication via telephone conversation regarding police department response times with Merin Swenson, ICF International, July 12, 2016.
- Stanislaus County. 2015. Stanislaus County Emergency Operations Plan. www.stanoes.com/pdf/sc-eop.pdf (accessed September 26, 2016).
- ———. 2016. Draft Local Hazard Mitigation Plan. Adopted January 12, 2006; reflects amendments through September 2016.
 www.stanoes.com/pdf/lhmp/LocalHazardMitigationPlan.pdf (accessed September 26, 2016).
- Stanislaus County Airport Land Use Commission. 2016. Stanislaus County Airport Land Use Compatibility Plan. Adopted October 6. www.stancounty.com/planning/agenda-aluc/Draft_ALUCP.pdf (accessed November 10, 2016).



12.4.12 Section 3.12, Socioeconomics and Communities

- Associated Right of Way Services, Inc. (ARWS). 2015. *Relocation Impacts Analysis Memorandum*. November 18, 2015.
- ——. 2016. Preliminary Potential Relocation Impacts Analysis. September 16, 2016.
- Bertaut, Carol, and Laurie Pounder. 2009. "The Financial Crisis and U.S. Cross-Border Financial Flows." *Federal Reserve Bulletin*. November 2009.
- California Board of Equalization (CBOE). 2015. 2013-2014 Annual Report. Statistical Table, Table 14, General Property Tax Levies as Compiled for Computation of the Average Tax Rate. www.boe.ca.gov/annual/2013-14/table_14/table14_2013-14.pdf (accessed April 6, 2015).
- California Department of Conservation (DOC). 2012. Farmland Mapping and Monitoring Program Spatial Data, Madera, Merced, Fresno and Stanislaus County. Sacramento
- ——. 2014. Farmland Mapping and Monitoring Program Spatial Data, Madera, Merced, Fresno, and Stanislaus Counties. Sacramento.
- ———. 2015. Farmland Mapping and Monitoring Program Spatial Data, Madera, Merced, Fresno, and Stanislaus Counties. Sacramento.
- California Department of Corrections and Rehabilitation (CDCR). 2013a. *Prison Facilities Valley State Prison (VSP)*. www.cdcr.ca.gov/Facilities_Locator/VSPW-Institution_Stats.html (accessed October 3, 2013).
- ——. 2013b. Prison Facilities Central California Women's Facility (CCWF). www.cdcr.ca.gov/Facilities_Locator/CCWF.html (accessed October 3, 2013).
- California Department of Education. 2015. *DataQuest Reports: District Enrollment*. http://dq.cde.ca.gov/dataquest/ (accessed May 27, 2015).
- California Department of Finance (CDOF). 2014. Report P-2: State and County Population Projections by Race/Ethnicity and Age: 2010 through 2060 (by year). www.dof.ca.gov/research/demographic/reports/projections/ (accessed October 28, 2015).
- California Department of Food and Agriculture (CDFA). 2012. *California Agricultural Statistics Review 2012-2013*. www.cdfa.ca.gov/Statistics/PDFs/2013/FinalDraft2012-2013.pdf (accessed April 8, 2013). Sacramento, CA.
- ——. 2015. California Agricultural Statistics Review, 2014–2015. Sacramento, CA. www.cdfa.ca.gov/Statistics/PDFs/2015Report.pdf.
- California Department of Forestry and Fire Protection (CAL FIRE). 2004. California Counties. (GIS shapefile: CA_County24_poly) (accessed September 2015).
- California Department of Transportation (Caltrans). 1997. *Environmental Handbook Volume 4: Community Impacts Assessment*. Sacramento, CA. www.dot.ca.gov/ser/vol4/envhb4.pdf (accessed November 2016).
- ———. 2011. Environmental Handbook Volume 4: Community Impacts Assessment. Sacramento, CA. October 2011. www.dot.ca.gov/ser/vol4/downloads/vol4_entire.pdf (accessed September 2013).
- California Employment Development Department (CEDD). 2009. Labor Market Info, Industry Employment and Labor Force, by Annual Average, 2009. www.labormarketinfo.edd.ca.gov.
- ———. 2015. Industry Employment & Labor Force by Annual Average, March 2014
 Benchmark, released October 16, 2015 for Madera MSA (Madera County) and Merced MSA (Merced County).



- California High-Speed Rail Authority (Authority). 2012a. Title VI, Limited English Proficiency & Environmental Justice. Annual Accomplishments Report. Sacramento, CA. Federal Fiscal Year 2012. www.hsr.ca.gov/docs/programs/title_VI/Title%20VI%20Annual%20Accomplishiments%20 Report%202012.pdf. -. 2012b. Limited English Proficiency Plan. Sacramento, CA. April 2012. www.cahighspeedrail.ca.gov/WorkArea/DownloadAsset.aspx?id=13345 (accessed February 8, 2013). California High-Speed Rail Authority and Federal Railroad Administration (Authority and FRA). 2008. Final Bay Area to Central Valley High-Speed Train (HST) Program Environmental Impact Report/Environmental Impact Statement (EIR/EIS). Sacramento, CA, and Washington, DC, May 2008, Revised 2010. www.cahighspeedrail.ca.gov/ba_cv_program_eir.aspx. —. 2012. Merced to Fresno Section California High-Speed Train Final Project Environmental Impact Report/Environmental Impact Statement. Sacramento, CA, and Washington, DC. April 2012. 2016a. Merced to Fresno Section: Central Valley Wye Community Impact Assessment. 2016b. Merced to Fresno Section: Central Valley Wye Draft Relocation Impact Report (DRIR). —. 2016c. Merced to Fresno Section: Central Valley Wye Transportation Technical Report. 2016d. Merced to Fresno Section: Central Valley Wye Capital Cost Estimate Report. -. 2016e. Merced to Fresno Section: Central Valley Wye Right-of-Way Cost Overview Engineering Report. City of Chowchilla. 2011. City of Chowchilla 2040 General Plan. Adopted May 2, 2011. Prepared by Valley Planning Consultants Inc. Chowchilla, CA. 2012. City of Chowchilla Proposed Budget FY 2012 – 2013. www.ci.chowchilla.ca.us/dept.%20forms/Finance/City%20of%20Chowchilla%20Proposed %20FY%202012-13%20Budget.pdf (accessed April 10, 2013). 2017. City of Chowchilla 2040 General Plan Housing Element 2016 - 2024. Available at: http://www.ci.chowchilla.ca.us/DocumentCenter/View/440. Adopted April 2017. City of Merced. 2015. Merced Vision 2030 General Plan. Adopted January 3, 2012; reflects amendments through August 21, 2015. City of Waterford. 2006. Waterford Vision 2025 General Plan. Adopted October 26, 2006. http://cityofwaterford.org/departments/planning/general-plan/ (accessed August 16, 2016). Cowan, Tadlock. 2005. California's San Joaquin Valley: A Region in Transition. Congressional Research Service, The Library of Congress. December 12. EdSource. 2009. The Basics of California's School Finance System. Mountain View, CA. January 2009. www.edsource.org/pub_QA_FinanceSyst06.html.
- Environmental Systems Research Institute (ESRI). 2013. Streetmap USA 10.2. (GIS shapefiles: railroads.sdc, highway.sdc) (accessed May 29, 2013).

-. 2011. California's Fiscal Crisis: What does it mean for schools? May 2011.

ESRI/National Geographic. 2015. National Geographic World Map (Streaming). http://goto.arcgisonline.com/maps/NatGeo_World_Map (accessed September 2015).

www.edsource.org/pub11-fiscal-crisis-brief.html.



- Federal Railroad Administration (FRA). 2005. *High-Speed Ground Transportation: Noise and Vibration Impact Assessment.* Washington, DC: U.S. Department of Transportation. October 2005. www.fra.dot.gov/downloads/RRDev/final_nv.pdf.
- Fresno County. 2000. Fresno County General Plan. Adopted October 3, 2000; reflects amendments through March 25, 2003. www.co.fresno.ca.us/home/showdocument?id=18117 (accessed August 2, 2016)
- Howell, Alaia. 2012. "100 Years of Fairmead." *The Madera Tribune*. May. www.maderacountyedc.com/mcedc_may2012/fairmead.pdf (accessed April 25, 2013).
- Kovalcik and Sottnik. 1971. The Effect of Noise on the Milk Efficiency of Cows. Zivocisna Vyroba.
- Loopnet. 2015. Find Your Next Commercial Property. www.loopnet.com (accessed January 2015).
- Madera County. 1995. *Madera County General Plan*. Madera, CA. Adopted October 24, 1995. www.madera-county.com/index.php/county-forms/category/46-general-plan-document-materials (accessed March 12, 2014).
- ——. 2012. Recommended Proposed Budget for the Fiscal Year Ending June 30, 2013. Adopted August, 20 2012. www.madera-county.com/index.php/i-want-to/view/this-years-budget?download=2355:2012-13-adopted-budget (accessed April 10, 2013).
- ———. 2013. 2013 Agricultural Crop Report. www.maderacounty.com/index.php/publications/crop-reports?download=5546:madera-county-2013agricultural-crop-report (accessed December 15, 2014).
- ——. 2014. *Madera County 2014 Regional Transportation Plan and Sustainable Communities Strategy*. https://www.arb.ca.gov/cc/sb375/mctc_2014_final_rtp_scs_june_2014.pdf.
- ——. 2015a. Williamson Act and Farmland Security Zone Spatial Data. Assessor's Office.
- ———. 2015b. Madera County General Plan: 2016-2024 Housing Element Update. Madera, CA. Adopted November 3, 2015. http://www.madera-county.com/index.php/county-forms/category/46-general-plan-document-materials.
- Mancini et al. 1988. Effects of Aircraft Noise and Sonic Booms on Domestic Animals and Wildlife: A Literature Synthesis. U.S. Fish and Wildlife Service National Ecology Research Center, Ft. Collins, CO. www.fs.fed.us/t-d/programs/im/sound_measure/Manci_et_al_1988.pdf (accessed November 2016).
- Merced County. 2010. *Merced County General Plan: Housing Element*. Adopted June 22, 2010. www.co.merced.ca.us/DocumentCenter/Home/View/3475.
- ———. 2012. Final Budget Fiscal Year July 2012 June 2013. www.co.merced.ca.us/archives/76/FY_12_13_Final_Budget.pdf (accessed April 10, 2013).
- ———. 2013. 2030 Merced County General Plan. Merced, CA. Adopted December 10, 2013. www.co.merced.ca.us/index.aspx?NID=2018.
- ——. 2014. 2014 Merced County Regional Transportation Plan. www.mcagov.org/209/2014-Regional-Transportation-Plan.
- ——. 2015. Williamson Act Spatial Data. www.co.merced.ca.us/index.aspx?NID=1624 (accessed July 2015).
- Merced County Assessor Office. 2016. GIS Department Parcel Data (February 1, 2016).
- Parcelquest. 2016. 58 Counties. 13 Million Parcels. All of California. Up to Date. Online. www.parcelquest.com/ (accessed November 2016).
- Redfin. 2015. Home Real Estate Database Search. www.redfin.com (accessed August 2015).



- Showcase. 2015. Commercial Real Estate Database Search. www.showcase.com (accessed August 2015).
- Stanislaus County. 2016. Stanislaus County General Plan. Adopted August 23, 2016. www.stancounty.com/planning/pl/general-plan.shtm (accessed February 27, 2018).
- U.S. Census Bureau. 2000a. (SF-1) DP-1 Profile of General Demographic Characteristics. 2000. http://factfinder.census.gov (accessed September 9, 2013).
- ——. 2000b. (SF-1) P012. Sex by Age. 2000. http://factfinder.census.gov (accessed September 9, 2013).
- ——. 2000c. (SF-1) P013. Median Age by Sex. 2000. http://factfinder.census.gov (accessed September 9, 2013).
- ———. 2000d. (SF-1) QT-P10. Households and Families. 2000. http://factfinder.census.gov (accessed September 9, 2013).
- ——. 2000e. (SF-3) P020. Household Language by Linguistic Isolation. 2000. http://factfinder.census.gov (accessed September 9, 2013).
- ———. 2000f. (SF-1) P004. Hispanic or Latino, And Not Hispanic of Latino By Race. 2000. http://factfinder.census.gov (accessed September 9, 2013).
- ——. 2000g. (SF-3) P053. Median Household Income in 1999 (Dollars). 2000. http://factfinder.census.gov (accessed September 9, 2013).
- ——. 2010. (SF-1) P1. Total Population. 2010. http://factfinder.census.gov (accessed September 9, 2013).
- U.S. Census Bureau American Community Survey (U.S. Census Bureau ACS). 2010–2014a. S0101. Age and Sex. 2010-2014.
- ——. 2010–2014b. S1101. Households and Families. 2010–2014. http://factfinder.census.gov (accessed October 12, 2016).
- ———. 2010–2014c. B16002. Household Language By Households in Which No One 14 And Over Speaks English Only or Speaks a Language Other than English at Home And Speaks English "Very Well." http://factfinder.census.gov (accessed September 19, 2016).
- ——. 2010–2014d. S1810. Disability Characteristics. http://factfinder.census.gov (accessed September 19, 2016).
- ——. 2010–2014e. B03002. Hispanic or Latino Origin by Race. http://factfinder.census.gov (accessed September 19, 2016).
- ———. 2010–2014f. B19013. Median Household Income in Past 12 Months (in 2011) Inflation-Adjusted Dollars. http://factfinder.census.gov (accessed September 19, 2016).
- ——. 2010–2014g. B17021. Poverty Status of Individuals in Past 12 Months by Living Arrangement. http://factfinder.census.gov (accessed September 19, 2016).
- ——. 2010–2014h. DP04. Selected Housing Characteristics. http://factfinder.census.gov (accessed September 19, 2016).
- ———. 2010–2014i. DP03. Selected Economic Characteristics. 2010–2014. http://factfinder.census.gov (accessed October 12, 2016).
- U.S. Department of Labor, Bureau of Labor Statistics. 2015. Local Area Unemployment Statistics Map. June 2015. http://data.bls.gov/map/MapToolServlet. (accessed August 7, 2015).
- U.S. Geological Survey (USGS). 2013. Geographic Names Information System. https://nhd.usgs.gov/gnis.html. (accessed December 2016).
- Zillow. 2015. Real Estate Database Search. www.zillow.com. (accessed January 2015).



12.4.13 Section 3.13, Land Use and Development

- American Farmland Trust. 2013. Saving Farmland, Growing Cities.

 https://4aa2dc132bb150caf1aa7bb737f4349b47aa42dce777a72d5264.ssl.cf5.rackcdn.com/FINALSJVREPORTPDF114-13.pdf (accessed September 16, 2015).
- California Department of Conservation (DOC). 2008. Farmland Mapping and Monitoring Program Spatial Data, Madera, Merced, Fresno, and Stanislaus Counties. Sacramento, CA.
- ———. 2012. Farmland Mapping and Monitoring Program Spatial Data, Madera and Merced Counties. Sacramento, CA.
- ——. 2014. Farmland Mapping and Monitoring Program Spatial Data, Madera and Merced Counties. Sacramento, CA.
- California Department of Forestry and Fire Protection (CAL FIRE). 2004. California Counties. (GIS shapefile: CA_County24_poly) (accessed September 2015).
- California High-Speed Rail Authority (Authority). 2016. Merced to Fresno: Central Valley Wye, Record Set, Design Baseline Engineering Report. September 2016.
- California High-Speed Rail Authority and Federal Railroad Administration (Authority and FRA). 2012. Merced to Fresno Section California High-Speed Train Final Project Environmental Impact Report/Environmental Impact Statement. Sacramento, CA, and Washington, DC. April 2012.
- ———. 2016. Merced to Fresno Section: Central Valley Wye Transportation Technical Report. September 2016.
- City of Chowchilla. 2011. *City of Chowchilla 2040 General Plan*. Adopted May 2, 2011. Prepared by Valley Planning Consultants Inc. Chowchilla, CA.
- City of Merced. 2015. *Merced Vision 2030 General Plan*. Adopted January 3, 2012; reflects amendments through August 21, 2015. www.cityofmerced.org/depts/cd/planning/merced_vision_2030_general_plan.asp (accessed August 23, 2016).
- City of Waterford. 2006. *Waterford Vision 2025 General Plan*. Adopted October 26, 2006. http://cityofwaterford.org/departments/planning/general-plan/ (accessed August 16, 2016).
- Environmental Systems Research Institute (ESRI). 2013. Streetmap USA 10.2. (GIS shapefiles: railroads.sdc, highway.sdc) (accessed May 29, 2013).
- ——. 2015. Streetmap USA 10.2.5. (GIS shapefiles: railroads.sdc, highway.sdc) (accessed April 4, 2015).
- ESRI/National Geographic. 2015. National Geographic World Map (Streaming). http://goto.arcgisonline.com/maps/NatGeo_World_Map (accessed September 2015).
- Fresno County. 2003. Fresno County General Plan. Adopted October 3, 2000; reflects amendments through March 25, 2003. http://www.co.fresno.ca.us/DepartmentPage.aspx?id=68048 (accessed August 16, 2016).
- Fresno County Assessor's Office. 2015. GIS Department Parcel Data (October 18, 2015).
- Hicks, Janene. 2016. Permit Technician. City of Chowchilla, California. Personal Communication with Kristin Salamack, ICF. September 29, 2016.
- Madera County. 1995. *Madera County General Plan*. Adopted October 24, 1995. www.madera-county.com/index.php/forms-and-documents/category/46-general-plan-document-materials (accessed March 12, 2014).



 2015a. Madera Countywide Airport Land Use Compatibility Plan. Airport Land Use Commission. July 2015 Public Review Draft. 2015b. Williamson Act and Farmland Security Zone Spatial Data. Assessor's Office. Madera County Local Agency Formation Commission, 2011, City of Chowchilla Sphere of Influence Expansion and Municipal Service Review. Prepared for the Madera Local Agency Formation Commission (LAFCo). September. https://www.maderacounty.com/home/showdocument?id=3832. Madera County Planning Department. 2012. Fairmead Colony Area Plan. Draft, Alternative D, March 2012. file:///C:/Users/32605/Downloads/1331679965 document upload exhdfairmeadcolonyar eaplanalternatived%20(1).pdf (accessed June 10, 2015). Madera County Transportation Commission (MCTC). 2014. Madera County 2014 Regional Transportation Plan. Madera, CA. July. http://maderactc.comcastbiz.net/public.html (accessed June 9, 2016) Merced County, 2013. 2030 Merced County General Plan. Adopted December 10, 2013. www.co.merced.ca.us/DocumentCenter/Home/View/6766 (accessed March 12, 2014). Merced County Assessor's Office. 2014. Merced County Parcel Maps. GIS Shapefiles, dated October 24, 2014. Merced, CA. Merced County Association of Governments (MCAG). 2014. 2014 Regional Transportation Plan for Merced County. Merced, CA. September. www.mcagov.org/209/2014-Regional-Transportation-Plan (accessed June 9, 2016). Natural Resources Conservation Service (NRCS). 2015. Results and Findings of Land Evaluation and Site Assessment Pursuant to the Farmland Protection Policy Act for the California High-Speed Rail Merced to Fresno Section: Central Valley Wye. Stanislaus County. 2016. Stanislaus County General Plan. Adopted August 23, 2016. http://www.stancounty.com/planning/pl/general-plan.shtm (accessed August 30, 2016). 12.4.14 Section 3.14, Agricultural Farmland American Farmland Trust. 2013. Saving Farmland, Growing Cities. https://4aa2dc132bb150caf1aa-7bb737f4349b47aa42dce777a72d5264.ssl.cf5.rackcdn.com/FINALSJVREPORTPDF1-14-13.pdf (accessed September 16, 2015). Associated Right of Way Services, Inc. (ARWS). 2016a. Remainder Analysis (Step 2): Important Farmland Viability, SR 152 North to Road 13, SR 152 North to Road 19, Avenue 21 to Road 13. July 1, 2016. -. 2016b. Remainder Analysis (Step 2): Important Farmland Viability Supplement, SR 152 North to Road 13, SR 152 North to Road 19, Avenue 21 to Road 13, September 7, 2016. —. 2016c. Remainder Analysis (Step 2): Important Farmland Viability, SR 152 North to Road 11. October 12, 2016. California Air Resources Board (CARB). 2015. Sustainable Communities.

www.arb.ca.gov/cc/sb375/sb375.htm (accessed October 15, 2015).

California Department of Conservation (DOC). 2008. Farmland Mapping and Monitoring Program Spatial Data, Madera, Merced, Fresno, and Stanislaus Counties. Sacramento.
 ——. 2010. The California Land Conservation (Williamson) Act Status Report 2010.

2013. The California Land Conservation (Williamson) Act Status Report 2012.

California High-Speed Rail Authority

Sacramento, CA. November 2010.

Sacramento, CA. October 2013.







- www.hsr.ca.gov/Programs/Green Practices/agricultural conservation.html (accessed May 18, 2016).
 2013. Private Property and High-Speed Rail (accessed December 2, 2015).
 2016. Memorandum: Updated Methodology for Evaluation of Agricultural Farmland Impacts. August 12, 2016.
 California High-Speed Rail Authority and Federal Railroad Administration (Authority and FRA). 2005. Final Program Environmental Impact Report/Environmental Impact Statement (EIR/EIS) for the Proposed California High-Speed Train System. Vol. 1, Report. Sacramento, CA, and Washington, DC. August.
 2012. Merced to Fresno Section Final Environmental Impact Report (EIR)/Environmental Impact Statement (EIS). Sacramento, CA, and Washington, DC. April 2012.
 2016a. Merced to Fresno: Central Valley Wye, Utility Engineering Report. September.
- 2016b. Merced to Fresno Section: Central Valley Wye Transportation Technical Report.
 2016c. Merced to Fresno Section: Central Valley Wye Air Quality and Global Climate Change Technical Report.
- City of Chowchilla. 2011. City of Chowchilla 2040 General Plan, Open Space and Conservation Element.

 www.ci.chowchilla.ca.us/dept.%20forms/Com%20Dev/General%20Plan/Open%20Space
 %20and%20Conservation%20Element.pdf (accessed December 31, 2014).
- City of Merced. 2015. *Merced Vision 2030 General Plan*. Adopted January 3, 2012; reflects amendments through August 21, 2015. https://www.cityofmerced.org/depts/cd/planning/merced-vision-2030-general-plan.asp (accessed August 2016).
- City of Waterford. 2006. Waterford Vision 2025 General Plan, Adopted October 26, 2006. Open Space and Conservation Element.

 http://50.87.249.78/~cityofw9/wpcontent/uploads/2013/05/8-OS_Consv.pdf (accessed August 2016).
- Federal Railroad Administration (FRA). 1999. Assessment of Potential Aerodynamic Effects on Personnel and Equipment in Proximity to High-Speed Train Operations. Safety of High-Speed Ground Transportation Systems. Washington, DC. December 1999. http://ntl.bts.gov/lib/42000/42700/42744/ord9911.pdf (accessed May 19, 2016).
- Fresno County. 2003. Fresno County General Plan. Adopted October 3, 2000; reflects amendments through March 25, 2003. http://www.co.fresno.ca.us/DepartmentPage.aspx?id=68048 (accessed August 2016).
- ——. 2016. Williamson Act and Farmland Security Zone Spatial Data. Provided via email by Anthony Garcia, Fresno County Public Works and Planning Department, GIS Technician (October 2016).
- Gage, Terry. 2016. Executive Director, California Agricultural Aircraft Association. Telephone interview regarding aerial application restrictions with Diana Roberts, Environmental Planner, ICF International, August 31, 2016.
- Green InfoNetwork. 2015. California Conservation Easement Database. Updated April 2015. http://www.calands.org/cced (accessed August 2016).
- Madera County. 1995. *Madera County General Plan, Policy Document*. www.madera-county.com/index.php/forms-and-documents/category/46-general-plan-document-materials (accessed December 31, 2014).
- Madera County. 2015. Williamson Act and Farmland Security Zone Spatial Data. Assessor's Office.



- Madera County Transportation Commission (MCTC). 2014a. Final 2014 Regional Transportation Plan and Sustainable Communities Strategy (RTP & SCS). www.maderactc.org/wp-content/uploads/2014/07/MCTC-2014-Final-RTP-SCS.pdf (accessed February 4, 2015).
- ———. 2014b. Draft Program Environmental Impact Report for the 2014 Regional Transportation Plan and Sustainable Communities Strategy. Table 3-3. www.maderactc.org/wp-content/uploads/2013/04/MCTC-2014-RTP-SCS-Draft-PEIR.pdf (accessed September 3, 2015).
- Merced County. 2013. 2030 Merced County General Plan.

 http://www.co.merced.ca.us/DocumentCenter/Home/View/6766 (accessed December 31, 2014).
- ——. 2015. Williamson Act Spatial Data. <u>www.co.merced.ca.us/index.aspx?NID=1624</u> (accessed July 2015).
- Merced County Association of Governments (MCAG). 2014. 2014–2040 Regional Transportation Plan Sustainable Communities Strategy for Merced County. www.mcagov.org/DocumentCenter/View/314 (accessed February 4, 2015).
- National Conservation Easement Database. 2015. National Conservation Easement Database. http://conservationeasement.us/search/edit/69582 (accessed 2015).
- Natural Resources Conservation Service (NRCS). 2015a. Soil Surveys Used in Compilation of California Important Farmland Maps.

 http://www.conservation.ca.gov/dlrp/fmmp/mccu/Documents/web%20table%20of%20surveys.xls (accessed 2015).
- ——. 2015b. Results and Findings of Land Evaluation and Site Assessment Pursuant to the Farmland Protection Policy Act for the California High-Speed Rail Merced to Fresno Section: Central Valley Wye.
- Neppert and Sanderson. 1977. Comparison of Modeled and Measured Results and Theory of High-Speed Train Aerodynamics. Berlin, Germany. April 1977.
- Stanislaus County. 2016a. *Stanislaus County General Plan.* Adopted August 23, 2016. http://www.stancounty.com/planning/pl/general-plan.shtm (accessed August 2016/March 2018).
- ——. 2016b. Williamson Act Spatial Data. Provided via email by Bill Parker, ICF International, Senior GIS Associate (July, 2016).

12.4.15 Section 3.15, Parks and Recreation

- Barnes, Terry. 2015. Principal, Fairmead Elementary School, Fairmead, CA. Personal communication via telephone regarding information on public use of the school play areas for the Merced to Fresno Section: Central Valley Wye Supplemental EIR/EIS with Peter Feldman, ICF International, January 2015.
- California Department of Forestry and Fire Protection (CAL FIRE). 2004. California Counties. (GIS shapefile: CA_County24_poly) (accessed September–October 2015).
- California High Speed Rail Authority (Authority) and Federal Railroad Administration (FRA). 2005. Final Program Environmental Impact Report/Environmental Impact Statement (EIR/EIS) for the Proposed California High-Speed Train System. Sacramento, CA, and Washington, DC. August.
- ——. 2008. San Francisco Bay Area to Central Valley High-Speed Train (HST) Final Program Environmental Impact Report (EIR)/Environmental Impact Statement (EIS). Sacramento, CA and Washington, DC.
- ——. 2012a. Merced to Fresno Section California High-Speed Train Final Project Environmental Impact Report/Environmental Impact Statement. Sacramento, CA, and





- ESRI/National Geographic. 2015. National Geographic World Map (Streaming). http://goto.arcgisonline.com/maps/NatGeo_World_Map (accessed October 2015).
- Federal Railroad Administration (FRA). 2012. *High-Speed Ground Transportation Noise and Vibration Impact Assessment*. September 2012. www.fra.dot.gov/Elib/Document/2680 (accessed March 21, 2014)
- Fresno County. 2000. Fresno County General Plan. Adopted October 3, 2000.http://www.co.fresno.ca.us/home/showdocument?id=18117 (accessed August 2, 2016)
- Fresno County Assessor Office. 2015. GIS Department Parcel Data (October 18, 2015).
- Google Earth. 2015. Central Valley Wye, September 2015 Environmental Footprint. 37°07′26.73″ N and 120°22′47.23″W. April 12, 2015. (accessed September 26, 2015).
- Hull, Josh. 2015. Recovery Division Chief, U.S. Fish and Wildlife Service, Sacramento, CA. Personal communication via letter regarding wildlife or waterfowl refuges for the Merced to Fresno Section: Central Valley Wye Supplemental EIR/EIS with Peter Feldman, ICF International, February 25, 2015.



- Lopez, Richard. 2016. Superintendent, Merced River School District. Personal communication via email regarding public use of Washington Elementary School recreation facilities with Lily Gilbert, Ascent Environmental, August 8, 2016.
- Madera County. 1995. *Madera County General Plan*. Adopted October 24, 1995. Madera, CA. www.madera-county.com/rma/planningdept/planning_dept_docs.html (accessed December 3, 2014).
- ———. 2013. Madera County Code Municipal Code. https://library.municode.com/index.aspx?clientId=16466 (accessed March 21, 2014).
- Madera County Assessor Office. 2015. GIS Department Parcel Data (October 13, 2015).
- Martin, Charles. 2015. Superintendent, Chowchilla Elementary School District, Chowchilla, CA. Personal communication via letter regarding general information on the Fairmead play areas and joint use agreement with Madera County for the Merced to Fresno Section: Central Valley Wye Supplemental EIR/EIS with Peter Feldman, ICF International, February 25, 2015.
- Merced County. 2013a. Merced County Municipal Code, Chapter 2.72, Office of Emergency Services and Operational Area Council. www.qcode.us/codes/mercedcounty/ (accessed March 21, 2014).
- ——. 2013b. 2030 Merced County General Plan. www.co.merced.ca.us/DocumentCenter/Home/View/6766 (accessed December 8, 2014).
- ——. 2013c. 2030 Merced County General Plan Update Final EIR. October 2013.
- ——. 2014. Community & Regional Parks. www.co.merced.ca.us/index.aspx?NID=959 (accessed December 1, 2014).
- Merced County Assessor Office. 2016. GIS Department Parcel Data. (accessed February 1, 2016).
- Olson, John. 2016. Assistant Superintendent, Merced Union High School District. Personal communication via email regarding public use of El Capitan High School recreation facilities with Lily Gilbert, Ascent Environmental, on August 2, 2016.
- Rodriguez, Jaissel. 2017. Community Action Partnership of Madera County. Personal communication via phone regarding public use of Fairmead Head Start Childcare Center recreation facilities with Randall Coleman, ICF, on August 2, 2017.
- Roman, Joe. 2015. Parks and Facilities Supervisor, City of Chowchilla Department of Public Works, Chowchilla, CA. Personal communication via letter regarding planned recreational resources for the Merced to Fresno Section: Central Valley Wye Supplemental EIR/EIS with Peter Feldman, ICF International, February 25, 2015.
- Seay, Mary Ann. 2015. Director of Parks and Community Services, Madera County Resource Management Agency, Madera County, CA. Personal communication via letter regarding general information on Madera County recreation lands for the Merced to Fresno Section: Central Valley Wye Supplemental EIR/EIS with Peter Feldman, ICF International, February 25, 2015.
- Segura, Irene. 2016. Staff, City of Merced, Parks and Community Services. Personal communication via phone regarding public use of the Richard Bernasconi Neighborhood Park with Lily Gilbert, Ascent Environmental, on September 20, 2016.
- Stanislaus County. 2016. *Stanislaus County General Plan.* Adopted August 23, 2016. www.stancounty.com/planning/pl/general-plan.shtm (accessed August 2016/March 2018).
- Stanislaus County Assessor Office. 2016. GIS Department Parcel Data (February 3, 2016).

12.4.16 Section 3.16, Aesthetics and Visual Resources



- Architecture 21. 2016. Original photography shot from 2010 to 2016 during fieldwork in the Central Valley Wye RSA and simulations prepared from 2013 to 2016.
- California Department of Forestry and Fire Protection (CAL FIRE). 2004. California Counties. (GIS shapefile: CA_County24_poly) (accessed September–October 2015).
- California Department of Transportation (Caltrans). 2009. *California Scenic Highway Program*. www.dot.ca.gov/hq/LandArch/scenic_highways/scenic_hwy.htm. (accessed February 22, 2010). Sacramento, CA.
- California High-Speed Rail Authority and Federal Railroad Administration (Authority and FRA). 2012. Merced to Fresno Section California High-Speed Train Final Project Environmental Impact Report/Environmental Impact Statement. Sacramento, CA, and Washington, DC. April 2012.
- ——. 2016. Merced to Fresno Section: Central Valley Wye Aesthetics and Visual Quality Technical Report.
- City of Chowchilla. 2011. *City of Chowchilla 2040 General Plan.* Adopted May 2, 2011. Prepared by Valley Planning Consultants Inc. (VPC). Chowchilla, CA.
- City of Merced. 2012. *Merced Vision 2030 General Plan*. Adopted January 3, 2012; reflects amendments through August 21, 2015. www.cityofmerced.org/depts/cd/planning/merced_vision_2030_general_plan.asp (accessed August 23, 2016).
- Environmental Systems Research Institute (ESRI). 2013. Streetmap USA 10.2. (GIS shapefiles: railroads.sdc, highway.sdc) (accessed May 29, 2013).
- ESRI/National Geographic. 2015. National Geographic World Map (Streaming). http://goto.arcgisonline.com/maps/NatGeo_World_Map (accessed October 2015).
- Federal Highway Administration (FHWA). 1988. Visual Impact Assessment for Highway Projects.
- Fresno County. 2003. Fresno County General Plan. Adopted October 3, 2000; reflects amendments through March 25, 2003. www.co.fresno.ca.us/DepartmentPage.aspx?id=68048 (accessed August 15, 2016).
- Google Streetview. 2016a. @37.1126873,-120.3492013. Google Streetview, June 2013. July 7, 2016. Google Streetview image from June 2013, accessed July 7, 2016.
- ——. 2016b. @37.2136554,-120.3640188. Google Streetview, June 2015. February 29, 2016. Google Streetview image from June 2015, accessed February 2016.
- Madera County. 1995. *Madera County General Plan.* Adopted October 24, 1995. Madera, CA. www.madera-county.com/rma/planningdept/planning_dept_docs.html (accessed July 2010).
- Merced County. 2013. 2030 Merced County General Plan. www.co.merced.ca.us/documents/28/42/2030%20General%20Plan_2014082016172014 08.pdf. Prepared by Merced County. Adopted December 10, 2013.
- San Joaquin Valley Regional Planning Agencies. 2009. San Joaquin Valley Blueprint Update. www.valleyblueprint.org (accessed December 14, 2016).
- Stanislaus County. 2016. *Stanislaus County General Plan.* Adopted August 23, 2016. www.stancounty.com/planning/pl/general-plan.shtm (accessed August 2016/March 2018).
- U.S. Census Bureau. 2010. (SF-1) P-1. Total Population. 2010.



12.4.17 Section 3.17, Cultural Resources

- Birnbaum, Charles and Christine Capella Peters. 1996. The Secretary of the Interior's Standards for the Treatment of Historic Properties with Guidelines for the Treatment of Cultural Landscapes. U.S. Department of the Interior, National Park Service.
- California Department of Forestry and Fire Protection (CAL FIRE). 2004. California Counties. (GIS shapefile: CA_County24_poly) (accessed September–October 2015).

California High-Speed Rail Authority and Federal Railroad Administration (Authority and FRA).

- 2005. Final Program EIR/EIS for the Proposed California High-Speed Train System.
 2011. Programmatic Agreement among the Federal Railroad Administration, the Advisory Council on Historic Preservation, the California State Historic Preservation Officer, and the California High-Speed Rail Authority Regarding Compliance with Section 106 of the National Historic Preservation Act as it Pertains to the California High-Speed Train Project.
- ——. 2012a. Merced to Fresno Section California High-Speed Train Final Project Environmental Impact Report/Environmental Impact Statement. Sacramento, CA, and Washington, DC. April 2012.
- ——. 2012b. California High-Speed Train Merced to Fresno Historic Architectural Survey Report (HASR).
- ———. 2012c. California High-Speed Train Merced to Fresno Historic Property Survey Report (HPSR).
- ——. 2012d. California High-Speed Train Merced to Fresno Section: Memorandum of Agreement for the Treatment of Adverse Effects on Historic Properties under Section 106 of the National Historic Preservation Act.
- ———. 2013. California High-Speed Train Merced to Fresno Section: Amended Memorandum of Agreement for the Treatment of Adverse Effects on Historic Properties under Section 106 of the National Historic Preservation Act.
- ——. 2016a. California High-Speed Rail Merced to Fresno Section: Central Valley Wye Electrical Interconnections and Network Upgrades Historic Architectural Survey Report, Addendum 1.
- ——. 2016b. California High-Speed Rail Merced to Fresno Section: Central Valley Wye Archaeological Survey Report (ASR).
- ——. 2016c. California High-Speed Rail Merced to Fresno Section: Central Valley Wye Archaeological Survey Report Addendum 1 Electrical Interconnections and Network Upgrades (Site 6 and 7).
- ——. 2016d. California High-Speed Rail Merced to Fresno Section: Central Valley Wye Historic Architectural Survey Report (HASR).
- ———. 2017. California High-Speed Train Merced to Fresno Section: Amended Memorandum of Agreement for the Treatment of Adverse Effects on Historic Properties under Section 106 of the National Historic Preservation Act.
- City of Chowchilla. 2011. *City of Chowchilla 2040 General Plan*. Open Space Element, Public Facilities and Services Element, and Public Safety Element. Adopted May 2, 2011. Prepared by Valley Planning Consultants Inc. Chowchilla, CA.
- City of Merced. 2015. *Merced Vision 2030 General Plan.* Adopted January 3, 2012; reflects amendments through August 21, 2015. www.cityofmerced.org/depts/cd/planning/merced_vision_2030_general_plan.asp



- City of Waterford. 2006. *Waterford Vision 2025 General Plan.* Adopted October 26, 2006. http://cityofwaterford.org/departments/planning/general-plan/.
- Environmental Systems Research Institute (ESRI). 2013. Streetmap USA 10.2. (GIS shapefiles: railroads.sdc, highway.sdc) (accessed May 29, 2013).
- ESRI/National Geographic. 2015. National Geographic World Map (Streaming). http://goto.arcgisonline.com/maps/NatGeo_World_Map (accessed September 2015).
- Fresno County. 2000. Fresno County General Plan. Adopted October 3, 2000; reflects amendments through March 25, 2003. http://www.co.fresno.ca.us/home/showdocument?id=18117
- Google Earth. 2015. Central Valley Wye, September 2015 Environmental Footprint. 37°07′26.73″ N and 120°22′47.23″W. April 12, 2015. (accessed September 26, 2015).
- Heizer, R.F. 1978. *Handbook of North American Indians*. Volume 8: California. Washington, DC: Smithsonian Institution.
- Madera County. 1995. *Madera County General Plan*. www.madera-county.com/index.php/county-forms/category/46-general-plan-document-materials?download=6386:general-plan-policy-document (accessed January 2015).
- Merced County. 2013. 2030 Merced County General Plan. www.co.merced.ca.us/index.aspx?NID=100 (accessed January 2015).
- Office of Historic Preservation (OHP). 2012. SHPO response re: Section 106 Consultation for the Merced to Fresno Section High-Speed Train Project. March 13, 2012.
- ——. 2016. SHPO response re: Request for review and comment, Archaeological Survey Report (ASR) and Historic Architectural Survey Report (HASR) for the Central Valley Wye, and the ASR Addendum No. 1 and HASR Addendum No. 1 for the Central Valley Wye-Electrical Interconnections and Upgrades, Merced to Fresno Section High-Speed Train Project, Merced and Madera Counties, California. November 18, 2016.
- ———. 2017. SHPO response re: Review of Additional Documentation Regarding SR 152 and Roads Proposed for Possible Closure for the Central Valley Wye Historical Architectural Survey Report (HASR), Merced to Fresno Section High-Speed Train Project, Merced and Madera Counties, California. January 24, 2017.
- Rosenthal, J. S., G. G. White, and M. Q. Sutton. 2007. *The Central Valley: A View from the Catbird's Seat. California Prehistory: Colonization, Culture, and Complexity.* Terry L. Jones and Kathryn A. Klar, eds. Lanham, MD: AltaMira Press.
- Stanislaus County. 2016. *Stanislaus County General Plan.* Adopted August 23, 2016. www.stancounty.com/planning/pl/general-plan.shtm.

12.4.18 Section 3.18, Regional Growth

- California Department of Finance (CDOF), Demographic Research Unit. 2012a. Table E-4
 Population Estimates for Cities, Counties, and the State, 2001-2010, with 2000 & 2010
 Census Counts. Sacramento, California, November 2012.
 http://www.dof.ca.gov/Forecasting/Demographics/Estimates/E-4/2001-10/.
- _____. 2012b. Table E-8 Historical Population and Housing Estimates for Cities, Counties, and the State, 2000-2010. Sacramento, California, November 2012. http://www.dof.ca.gov/Forecasting/Demographics/Estimates/E-8/2000-10/.
- _____. 2014. Table P-1 (Total Populations) State and County Population Projections July 1, 2010-2060 (5-year increments). Sacramento, California, December 2014. http://www.dof.ca.gov/Forecasting/Demographics/Projections/.







California High-Speed Rail Authority and Federal Railroad Administration (Authority and FRA). 2012. Merced to Fresno California High-Speed Train Final Project Environmental Impact Report/Environmental Impact Statement. April 2012. California Office of Planning and Research. 1978. Urban Strategy for California. February 1978. https://www.opr.ca.gov/docs/urban_strategy.pdf. 2015. A Strategy for California @ 50 Million, The Governor's Environmental Goals and Policy Report (EGPR). November 2015. https://www.opr.ca.gov/docs/EGPR_Nov_2015.pdf. City of Chowchilla. 2011. 2040 General Plan. Adopted May 2, 2011. http://www.ci.chowchilla.ca.us/comdev/com econ development.htm#gen plan. 2017. 2040 General Plan, 2016-2024 Housing Element. Adopted April 2017. http://www.ci.chowchilla.ca.us/DocumentCenter/View/440. City of Fresno. 2014. Fresno General Plan. Prepared by the Development and Resource Management Department and Dyett & Bhatia for the City of Fresno. Adopted December 18, 2014. http://www.fresno.gov/Government/DepartmentDirectory/DARM/AdvancedPlanning/Down loads.htm. 2017. Fresno General Plan, 2015-2023 Housing Element. Adopted by City Council Resolution 2017-107. April 13. City of Madera. 2009. General Plan. Adopted October 7, 2009. http://www.cityofmadera.org/c/document library/get file?uuid=73693e87-e0a2-4ee0ac77-cd786c64c79e&groupId=10128. 2015. 2016-2024 Housing Element Update. Adopted December 2, 2015. http://www.cityofmadera.ca.gov/home/departments/community-development/generalplan/ City of Merced. 2012. Merced Vision 2030 General Plan. Adopted Jan. 3, 2012, amended Land Use Plan Map August 4, 2015. Available at: https://www.cityofmerced.org/depts/cd/planning/merced_vision_2030_general_plan.asp. 2016. Merced Vision 2030 General Plan, Chapter 9 Housing Element. Adopted July 18, 2016. Available at: https://www.cityofmerced.org/civicax/filebank/blobdload.aspx?BlobID=11482. Fresno County. 2000. Fresno County General Plan. Adopted March 25, 2003. http://www.co.fresno.ca.us/home/showdocument?id=18117. Fresno County. 2003. Revised Public Review Draft Background Report. Adopted October 3, 2000. www.co.fresno.ca.us/viewdocument.aspx?id=5696 (accessed September 6, 2016). Fresno County Council of Governments (FCOG). 2014a. 2014 Regional Transportation Plan and Sustainable Communities Strategy. Adopted June 26, 2014. http://www.fresnocog.org/rtp. 2014b. 2014 Fresno County Regional Housing Needs Allocation Plan. Approved July 31, 2014. http://www.fresnocog.org/sites/default/files/publications/RHNA/Cover_letter_and_Final_Fr esno_COG_RHNA_Plan.pdf. 2016. Fresno Multi-Jurisdictional 2015-2023 Housing Element. Adopted April 2016. http://www.fresnocog.org/multi-jurisdictional-housing-element. Madera County, 1995. Madera County General Plan. Adopted Oct. 24, 1995. http://www.maderacounty.com/index.php/county-forms/category/46-general-plan-document-materials.

California High-Speed Rail Authority



- ______. 2015. County of Madera 2016-2024 Housing Element Update. Adopted November 3, 2015. http://madera-county.com/index.php/county-forms/category/46-general-plan-document-materials.
- Madera County Transportation Commission. 2014. 2014 Regional Transportation Plan and Sustainable Communities Strategy. July 11, 2014. http://www.maderactc.org/wp-content/uploads/2014/07/MCTC-2014-Final-RTP-SCS.pdf.
- Merced County. 2013. 2030 Merced County General Plan. Adopted December 10, 2013. http://www.co.merced.ca.us/index.aspx?NID=100.
- _____. 2016. Merced County Housing Element Update. Adopted July 12, 2016. http://www.co.merced.ca.us/DocumentCenter/View/12119.
- Merced County Association of Governments. 2014. *Regional Transportation Plan, 2014-2040, Sustainable Communities Strategy for Merced County*. Adopted September 25, 2014 and Amendment 1 adopted May 19, 2016. http://www.mcagov.org/209/2014-Regional-Transportation-Plan.
- Mintier Harnish, Carol Whiteside Consulting, Mogavero Notestine Associates, and The Rios Company. 2010. San Joaquin Valley Blueprint Planning Process, Summary Report. September 2010. http://www.valleyblueprint.org/news/2010/10/13/blueprint-roadmap-summary-final-report.html.
- Parsons Brinckerhoff. 2015. California High-Speed Rail and the Central Valley Economy.

 Prepared in association with Oliveira Advisory Services. January 2015.

 http://www.hsr.ca.gov/docs/Newsroom/reports/2015/
 FINAL_FULL_CENTRAL_VALLEY_ECONOMIC_STUDY_REPORT_020515.pdf.
- U.S. Census Bureau. 2010. (SF-1) P-1. Total Population. 2010.

12.4.19 Section 3.19, Cumulative Impacts

- California Department of Finance (CDOF). 2014. Table P-1 (Total Populations) State and County Population Projections July 1, 2010-2060 (5-year increments). Sacramento, California, December 2014.

 www.dof.ca.gov/Forecasting/Demographics/Projections/www.dof.ca.gov/Forecasting/Demographics/Projections/.
- California High-Speed Rail Authority and Federal Railroad Administration (Authority and FRA). 2012. California High-Speed Train Project EIR/EIS, Merced to Fresno Section Paleontological Resources Technical Report. April 2012.
- City of Chowchilla. 2011. *City of Chowchilla 2040 General Plan.* Adopted May 2, 2011. Prepared by Valley Planning Consultants Inc. (VPC). Chowchilla, CA.
- City of Madera. 2009. *General Plan*. Adopted October 7, 2009. www.cityofmadera.org/c/document_library/get_file?uuid=73693e87-e0a2-4ee0-ac77-cd786c64c79e&groupId=10128.
- City of Merced. 2011. Merced Vision 2030 General Plan Draft Program EIR. Adopted July 20, 2011. Prepared by Quad Knopf, Inc. www.lafcomerced.org/pdfs/Meetings/2016/06-15/Draft_Program_EIR_Merced_Vision_2030_General_Plan_August%202010.pdf
- City of Merced. 2015. *Merced Vision 2030 General Plan*. Adopted January 3, 2012; reflects amendments through August 21, 2015. Merced, CA. https://www.cityofmerced.org/depts/cd/planning/merced_vision_2030_general_plan.asp
- City of Waterford. 2006. Waterford Vision 2025 General Plan Program Environmental Impact Report. Adopted October 26, 2006. Prepared by Waterford Planning Department. http://cityofwaterford.org/departments/planning/general-plan/ (accessed December 19, 2016).



- Council on Environmental Quality. 1997. Considering Cumulative Effects Under the National Environmental Policy Act. Washington, DC. January.
- Federal Railroad Administration (FRA). 2012. High Speed Ground Transportation Noise and Vibration Impact Assessment Manual. May 2012.
- Fresno County. 2000. Fresno County General Plan Update. Draft Environmental Impact Report February 2000. www.co.fresno.ca.us/DepartmentPage.aspx?id=68045 (accessed December 20, 2016).
- Fresno County Council of Governments. 2014. Regional Transportation Plan and Sustainable Communities Strategy, Draft Program Environmental Impact Report. March 21, 2014. www.fresnocog.org/sites/default/files/publications/RTP/Final_RTP/Fresno_COG_2014_R TP_Draft_PEIR.pdf (accessed December 20, 2016).
- Madera County. 1995. *Madera County General Plan.* Adopted October 24, 1995. Madera, CA. www.madera-county.com/index.php/forms-and-documents/category/46-general-plan-document-materials (accessed March 12, 2014 and December 20, 2016).
- Madera County Planning Department. 2012. Fairmead Colony Area Plan. Draft, Alternative D, March 2012. http://www.fairmead.org/wp-content/uploads/2011/10/Fairmead-Colony-Area-Plan.pdf (accessed June 10, 2015)
- Madera County Building Inspection Division. 2007. *Madera County Public Facilities Fee Notice*. Adopted February 13, 2007. www.madera-county.com/index.php/building-documents?download=686:publicfacilitiesfeeqa (accessed December 21, 2016).
- Madera County Transportation Commission (MCTC). 2014a. Final 2014 Regional Transportation Plan and Sustainable Communities Strategy (RTP & SCS). www.maderactc.org/wp-content/uploads/2014/07/MCTC-2014-Final-RTP-SCS.pdf Adopted July 11, 2014. Accessed December 22, 2016.
- _____. 2014b. Draft Program Environmental Impact Report for the 2014 Regional Transportation Plan and Sustainable Communities Strategy. Table 3-3. www.maderactc.org/wpcontent/uploads/2013/04/MCTC-2014-RTP-SCS-Draft-PEIR.pdf (accessed September 3, 2015).
- Merced County. 2012. 2030 Merced County General Plan Draft Program Environmental Impact Report. November 2012.

 www.co.merced.ca.us/pdfs/planning/generalplan/DraftGP/DEIR/22_ceqa_mcgpu_eir_20 12_11_23f.pdf (accessed December 19, 2016).
- ———. 2013. 2030 Merced County General Plan. Adopted December 10, 2013. www.co.merced.ca.us/documents/28/42/2030%20General%20Plan_2014082016172014 08.pdf (accessed December 19, 2014).
- Merced County Association of Governments (MCAG). 2014. 2014 Regional Transportation Plan (Draft EIR) www.mcagov.org/DocumentCenter/View/284 (accessed December 20, 2016).
- Merced County Department of Planning and Community Development. Highway 99 Truck Stop Project at Harvey Pettit Road. December 2012. www.co.merced.ca.us/pdfs/env_docs/initial_studies/Harvey_Pettit_IS-MND_121112F.pdf (accessed July 2015).
- Merced County Department of Public Works. No date. *Guide to Building Permits & Inspections in Merced County (unincorporated areas)*.

 www.co.merced.ca.us/DocumentCenter/Home/View/3586 (accessed December 21, 2016).
- Stanislaus Council of Governments. 2014. 2014 Regional Transportation Plan/Sustainable Communities Strategy, Draft Programmatic Environmental Impact Report. March 2014. Prepared by Rincon Consultants, Inc. www.stancog.org/pdf/rtp/draft-2014-rtpscs-peir.pdf (accessed December 20, 2016).



Stanislaus County. 2016. Stanislaus County General Plan and Airport Land Use Compatibility Plan Update Draft Program Environmental Impact Report. Adopted July, 2016. Prepared by ICF International. www.stancounty.com/planning/pl/gp/current/DraftEIR.pdf (accessed December 20, 2016).

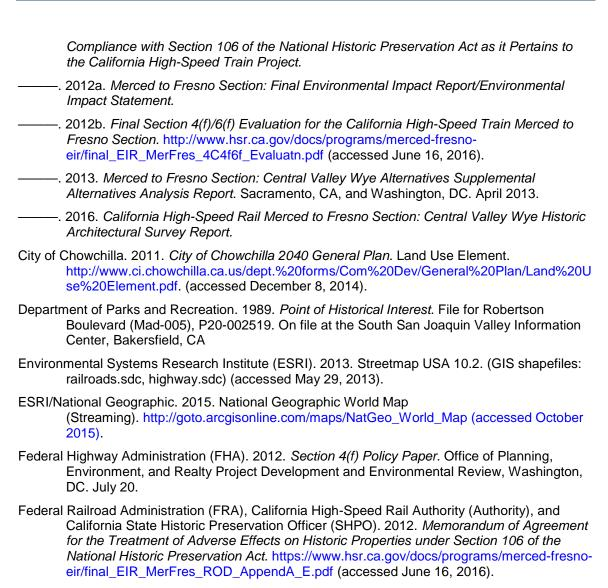
12.5 Chapter 4, Section 4(f) and Section 6(f) Evaluations

- Barnes, Terry. 2015. Principal, Fairmead Elementary School, Fairmead, CA. Personal communication via telephone regarding information on public use of the school play areas for the Merced to Fresno Section: Central Valley Wye Supplemental EIR/EIS with Peter Feldman, ICF International, January 2015.
- California Department of Forestry and Fire Protection (CAL FIRE). 2004. California Counties. (GIS shapefile: CA_County24_poly) (accessed September–October 2015).
- California High Speed-Rail Authority (Authority). 2010. Bay Area to Central Valley High-Speed Train Revised Final Program EIR.

 http://www.hsr.ca.gov/docs/programs/bay_area_eir/BayCValley10

 EIR vol1 complete.pdf (accessed June 16, 2016).
- ——. 2012a. 2012 Bay Area to Central Valley High-Speed Train Partially Revised Final Program EIR. http://www.hsr.ca.gov/docs/programs/bay_area_eir/BayCValley12_EIR_ Main_Text.pdf (accessed June 16, 2016).
- ——. 2012b. California High-Speed Train Project, Design Criteria. December 2012, Rev. 0.1 https://www.hsr.ca.gov/docs/programs/construction/HSR_13_06_B3_PtC_Sub1_CHSTP _Design_Criteria.pdf (accessed June 16, 2016).
- California High Speed-Rail Authority (Authority) and Federal Railroad Administration (Authority and FRA). 2005. Final Program Environmental Impact Report/Environmental Impact Statement (EIR/EIS) for the Proposed California High-Speed Train System. Sacramento, CA, and Washington, DC. August.
- ——. 2008. San Francisco Bay Area to Central Valley High-Speed Train (HST) Final Program Environmental Impact Report (EIR)/Environmental Impact Statement (EIS). Sacramento, CA, and Washington, DC.
- ———. 2010a. Merced to Fresno Section Preliminary Alternatives Analysis Report. April 2010. http://www.hsr.ca.gov/docs/programs/statewide_rail/proj_sections/Merced_Fresno/Merced_Fresno Preliminary Alternatives Analysis Report 4 8 10.pdf.
- ———. 2010b. Merced to Fresno Section Supplemental Alternatives Analysis Report. August 2010. http://www.hsr.ca.gov/docs/programs/statewide_rail/proj_sections/Merced_Fresno/Merced_Fresno_Supplemental_Alternatives_Analysis_Report_8_5_10.pdf.
- ——. 2010c. San Jose to Merced Section Preliminary Alternatives Analysis Report. June 2010. http://www.hsr.ca.gov/docs/programs/statewide_rail/proj_sections/SanJose_Merced/San_Jose_to_Merced_Preliminary_Alternatives_Analysis_Report_3_6_2_10.pdf.
- ——. 2011a. Merced to Fresno Section Supplemental Alternatives Analysis Report. May 2011. http://www.hsr.ca.gov/docs/programs/statewide_rail/proj_sections/Merced_Fresno/Merced to Fresno Supplemental AA Report 5 5 11.pdf.
- 2011b. San Jose to Merced Section Supplemental Alternatives Analysis Report. http://www.hsr.ca.gov/docs/programs/statewide_rail/proj_sections/SanJose_Merced/San_Jose_to_Merced_Supplemental_Alternatives_Analysis_Report_5_6_12.pdf. July 2011.
- ———. 2011c. Section 106 Programmatic Agreement among the Federal Railroad Administration, the Advisory Council on Historical Preservation, the California State Historic Preservation Officer, and the California High-Speed Rail Authority Regarding





- Google Earth. 2015. Central Valley Wye, September 2015 Environmental Footprint. 37°07'26.73" N and 120°22'47.23"W. (accessed September 26, 2015).
- ——. 2016a. Electrical Interconnections and Network Upgrades, September 2016 Environmental Footprint. 37°26′15.21″ N and 120°33′54.06″W. (accessed September 13, 2016).
- ——. 2016b. Electrical Interconnections and Network Upgrades, September 2016 Environmental Footprint. 37°28′56.01″ N and 120°28′12.06″W. (accessed September 13, 2016).
- ——. 2016c. Electrical Interconnections and Network Upgrades, September 2016 Environmental Footprint. 37°19'44.19" N and 120°26'08.58"W. (accessed September 13, 2016).
- Land and Water Conservation Fund (LWCF). No date. *Project List by County and Summary Reports*. http://waso-lwcf.ncrc.nps.gov/public/index.cfm (accessed June 16, 2016 and July 28, 2016).
- Martin, Misty. 2016. Bert Crane Ranches. Personal communication via phone regarding general information on the China Cabin Ranch Wetland Preserve with Lily Gilbert, Ascent Environmental, August 2, 2016.



Office of Historic Preservation (OHP). 2012. SHPO response re: Section 106 Consultation for the Merced to Fresno Section High-Speed Train Project. March 13, 2012. 2016. SHPO response re: Request for review and comment, Archaeological Survey Report (ASR) and Historic Architectural Survey Report (HASR) for the Central Valley Wye, and the ASR Addendum No. 1 and HASR Addendum No. 1 for the Central Valley Wye-Electrical Interconnections and Upgrades, Merced to Fresno Section High-Speed Train Project, Merced and Madera Counties, California. November 18, 2016. 2017. SHPO response re: Review of Additional Documentation Regarding SR 152 and Roads Proposed for Possible Closure for the Central Valley Wye Historical Architectural Survey Report (HASR), Merced to Fresno Section High-Speed Train Project, Merced and Madera Counties, California. January 24, 2017. U.S. Fish and Wildlife Service (USFWS). 2013. Grasslands Wildlife Management Area. https://www.fws.gov/refuge/Merced/grasslands.html 12.6 **Chapter 5, Environmental Justice** California Department of Forestry and Fire Protection (CAL FIRE). 2004. California Counties. (GIS shapefile: CA_County24_poly) (accessed September 2015). California Department of Transportation (Caltrans). 2015. Transportation Concept Report, State Route 152, District 10. October 2015. www.dot.ca.gov/dist10/divisions/Planning/advancedplanning/docs/TCR's/SR152TCRFina 110272015.pdf (accessed December 29, 2016). 2016. Transportation Concept Report, State Route 152, District 06. July 2016. www.dot.ca.gov/d6/planning/tcrs/sr152tcr/sr152tcr.pdf (accessed December 29, 2016). California High-Speed Rail Authority (Authority). 2012a. Environmental Justice Guidance. Sacramento, CA, August 2012. www.hsr.ca.gov/docs/programs/title_VI/CHSRA%20EJ%20Guidance%208-14-2012.pdf (accessed February 8, 2013). 2012b. Title VI, Limited English Proficiency & Environmental Justice. Annual Accomplishments Report. www.hsr.ca.gov/docs/programs/title_VI/Title%20VI%20Annual%20Accomplishiments%20 Report%202012.pdf. Sacramento, CA. Federal Fiscal Year 2012. -. 2012c. Limited English Proficiency Plan. Sacramento, CA. April 2012. www.cahighspeedrail.ca.gov/WorkArea/DownloadAsset.aspx?id=13345. (accessed February 8, 2013). California High-Speed Rail Authority (Authority) and Federal Railroad Administration (Authority and FRA). 2012. Merced to Fresno Section California High-Speed Train Final Project Environmental Impact Report/Environmental Impact Statement. Sacramento, CA, and Washington, DC. April 2012. . 2014a. Report Addendum for the September 10, 2013 Checkpoint B Summary Report in Support of the San Jose to Merced Section and Merced to Fresno Section: Wye Alternatives Section 404(b) (1) Analysis and Draft Subsequent Environmental Impact Report/Supplemental Environmental Impact Statement. May 2014. 2014b. Second Report Addendum to the September 10, 2013 Checkpoint B Summary Reports in Support of the San Jose to Merced Section and Merced to Fresno Section: Wye Alternatives Section 404(b) (1) Analysis and Draft Subsequent Environmental Impact Report/Supplemental Environmental Impact Statement. August 2014. 2016a. Merced to Fresno Section: Central Valley Wye Community Impact Assessment Technical Report.



- ——. 2016b. Third Report Addendum to the September 10, 2013 Supplemental Checkpoint B Summary Report in Support of the San Jose to Merced Section and Merced to Fresno Section: Wye Alternatives Section 404(b) (1) Analysis and Draft Supplemental Environmental Impact Report/Supplemental Environmental Impact Statement. November 2016.
- ——. 2016c. Merced to Fresno Section: Central Valley Wye Noise and Vibration Technical Report. December 2016.
- Carroll, D., A. Georges, and R. Saltz. 2011. Changing Characteristics of U.S. Farm Workers: 21 Years of Findings from the National Agricultural Workers Survey. Presentation: Immigration Reform and Agriculture Conference: Implications for Farmers, Farm Workers and Communities. Washington, DC. May 12. https://migrationfiles.ucdavis.edu/uploads/cf/files/2011-may/carroll-changing-characteristics.pdf (accessed December 19, 2016).
- Chowchilla Elementary School District. 2016. Chowchilla Elementary School District 2017-2037 Long Range Facilities Master Plan.
- City of Chowchilla. 2011. *City of Chowchilla 2040 General Plan*. Adopted May 2, 2011. Prepared by Valley Planning Consultants Inc. Chowchilla, CA.
- Collins, Chris. 2010. "A tiny town in decay: Can Fairmead be revived?" *Merced Sun-Star.* May 5, 2010. www.mercedsunstar.com/news/local/article3251440.html (accessed December 19, 2016).
- Congressional Research Service. 2009. Farm Labor Shortages and Immigration Policy. November 9, 2009.
- Environmental Systems Research Institute (ESRI). 2013. Streetmap USA 10.2. (GIS shapefiles: railroads.sdc, highway.sdc) (accessed May 29, 2013).
- ESRI/National Geographic. 2015. National Geographic World Map (Streaming). http://goto.arcgisonline.com/maps/NatGeo_World_Map (accessed September 2015).
- Howell, Alaia. 2012. "100 Years of Fairmead." *The Madera Tribune*. May. www.maderacountyedc.com/mcedc_may2012/fairmead.pdf (accessed April 25, 2013).
- Kantor, Shawn. 2008. The Economic Impact of the California High-Speed Rail in the Sacramento/Central Valley Area. September. University of California, Merced.
- Local Government Commission. 2011. Fairmead Neighborhood Mobility and Revitalization Strategy: A Report to the Unincorporated Community of Fairmead, located in Madera County. Prepared by Optics Design, Inc. January 6, 2011.
- Madera County. 2011. Fairmead Colony Area Plan. Draft May 2011. Prepared by Madera County Planning Department. www.madera-county.com/index.php/county-forms/category/52-fairmead-colony-area-plan (accessed December 7, 2016).
- National Center for Farmworker Health. 2015. *Migratory & Seasonal Farmworker Population Estimates: 2012 Crop Production Worker Estimates.* www.ncfh.org/populationestimates.html (accessed on June 9, 2015).
- Romero, Ezra David. 2015. "All Tapped out in a Tiny California Town." NPR. May 2, 2015. www.npr.org/2015/05/02/403719502/all-tapped-out-in-a-tiny-california-town (accessed December 19, 2016).
- U.S. Census Bureau. 2010. TIGER/Line Shapefiles: Block Groups, California. www.census.gov/cgi-bin/geo/shapefiles/index.php?year=2010&layergroup=Block+Groups.
- ——. 2015. TIGER/Line Shapefiles: Places, California. www.census.gov/cgi-bin/geo/shapefiles/index.php?year=2015&layergroup=Places. December 19, 2016.



U.S. C	ensus Bureau American Community Survey (U.S. Census Bureau ACS). 2010-2014a. B01001. Sex by Age. 2010-2014.
	2010-2014b. B17021. Poverty Status in the Past 12 Months. 2010-2014.
	2010-2014c. B19013. Median Household Income in the Past 12 Months (In 2014 Inflation-Adjusted Dollars). 2010-2014.
-	2010-2014d. B03002. Hispanic or Latino Origin by Race. 2010-2014.
	2010-2014e. B16002. Household Language by Household Limited English Speaking Status. 2010-2014.
	2010-2014f. B22010. Receipt of Food Stamps/SNAP in the Past 12 Months By Disability Status for Households. 2010-2014.
12.7	Chapter 6, Project Costs and Operations
Califor	nia High-Speed Rail Authority (Authority). 2016a. <i>Merced to Fresno Project Section:</i> Central Valley Wye Supplemental EIR/EIS Capital Cost Estimate Report. October 2016.
	2016b. Merced to Fresno Project Section: Central Valley Wye Right-of-Way Cost Overview Engineering Report, Preliminary Engineering for Project Definition Record Set. November 2016.
	 2016c. Connecting and Transforming California: 2016 Business Plan. May 1, 2016. http://hsr.ca.gov/docs/about/business_plans/2016_BusinessPlan.pdf (accessed August 5, 2016).
U.S. D	repartment of Transportation (U.S. DOT). 2011. High-Speed Intercity Passenger Rail Program (HSIPR) Best Practices: Operating Costs Estimation. June 2011. www.oig.dot.gov/sites/default/files/files/OIG-HSR-Best-Practice-Operating-Cost-Report.pdf (accessed August 10, 2017).
12.8	Chapter 7, Other CEQA/NEPA Considerations
No references.	
12.9	Chapter 8, Preferred Alternative
California High-Speed Rail Authority and Federal Railroad Administration (Authority and FRA). 2012. Merced to Fresno Section California High-Speed Train Final Project Environmental Impact Report/Environmental Impact Statement. Sacramento, CA, and Washington, De April 2012.	
	2013a. Merced to Fresno Section: Central Valley Wye Alternatives Supplemental Alternatives Analysis Report. Sacramento, CA, and Washington, DC. April 2013.
	 2013b. Supplemental Checkpoint B Summary Report in Support of the Merced to Fresno Section: Wye Alternatives Section 404(b)(1) Analysis and Draft Subsequent Environmental Impact Report/Supplemental Environmental Impact Statement. September 2013.
	2014a. Report Addendum for the September 10, 2013 Checkpoint B Summary Report in Support of the San Jose to Merced Section and Merced to Fresno Section: Wye Alternatives Section 404(b) (1) Analysis and Draft Subsequent Environmental Impact Report/Supplemental Environmental Impact Statement. May 2014.
	2014b. Second Report Addendum to the September 10, 2013 Checkpoint B Summary Reports in Support of the San Jose to Merced Section and Merced to Fresno Section: Wye Alternatives Section 404(b) (1) Analysis and Draft Subsequent Environmental Impact Report/Supplemental Environmental Impact Statement. August 2014.



- ———. 2016a. Third Report Addendum to the September 10, 2013 Supplemental Checkpoint B Summary Report in Support of the San Jose to Merced Section and Merced to Fresno Section: Wye Alternatives Section 404(b) (1) Analysis and Draft Supplemental Environmental Impact Report/Supplemental Environmental Impact Statement. November 2016.
- ——. 2016b. California High-Speed Rail Authority, Capital Cost Estimate Report, Merced to Fresno: Central Valley Wye Supplemental EIR/EIS. October.
- California Department of Forestry and Fire Protection (CAL FIRE). 2004. California Counties. (GIS shapefile: CA_County24_poly) (accessed September 2015).
- California Department of Transportation (Caltrans). 2015. *Transportation Concept Report, State Route 152, District 10.* October 2015. www.dot.ca.gov/dist10/divisions/Planning/advancedplanning/docs/TCR's/SR152TCRFina I10272015.pdf (accessed December 20, 2016).
- ——. 2016. Transportation Concept Report, State Route 152, District 06. July 2016. www.dot.ca.gov/d6/planning/tcrs/sr152tcr/sr152tcr.pdf (accessed December 20, 2016).
- City of Chowchilla. 2011. *City of Chowchilla 2040 General Plan*. Adopted May 2, 2011. Prepared by Valley Planning Consultants Inc. Chowchilla, CA.
- Environmental Systems Research Institute (ESRI). 2013. Streetmap USA 10.2. (GIS shapefiles: railroads.sdc, highway.sdc) (accessed May 29, 2013).
- ESRI/National Geographic. 2015. National Geographic World Map (Streaming). http://goto.arcgisonline.com/maps/NatGeo World Map (accessed September 2015).
- Federal Railroad Administration, California High-Speed Rail Authority, U.S. Environmental Protection Agency, and U.S. Army Corps of Engineers. (FRA et al.). 2010. Memorandum of Understanding: National Environmental Policy Act (42 U.S.C. § 4321 et seq.) and Clean Water Act Section 404 (33 U.S.C. § 1344) and Rivers and Harbors Act Section 14 (33 U.S.C. § 408) Integration Process for the California High-Speed Train Program. Washington, DC. November 2010.

 www.hsr.ca.gov/docs/programs/eir_memos/Proj_Guidelines_NEPA404_408MOU.pdf (accessed January 6, 2016).
- Madera County Planning Department. 2012. Fairmead Colony Area Plan. Draft, Alternative D, March 2012. file:///C:/Users/32605/Downloads/1331679965_document_upload_exhdfairmeadcolonyar eaplanalternatived%20(1).pdf (accessed June 10, 2015).
- Parsons. 2012. California High-Speed Rail Traffic Counts in Santa Clara and Merced Counties. June 14.

12.10 Chapter 9, Public and Agency Involvement

- California High-Speed Rail Authority and Federal Railroad Administration (Authority and FRA). 2012. Merced to Fresno Section California High-Speed Train Final Project Environmental Impact Report/Environmental Impact Statement. Sacramento, CA, and Washington, DC. April 2012.
- ——. 2013a. Merced to Fresno Section: Central Valley Wye Alternatives Supplemental Alternatives Analysis Report. Sacramento, CA, and Washington, DC. April 2013.
- ——. 2013b. Supplemental Checkpoint B Summary Report in Support of the Merced to Fresno Section: Wye Alternatives Section 404(b)(1) Analysis and Draft Subsequent Environmental Impact Report/Supplemental Environmental Impact Statement. September 2013.



