APPENDIX 5B

Phase 1 ESA (Rancho Bonito)

EARTH STRATA GEOTECHNICAL SERVICES, INC.

PHASE I ENVIRONMENTAL SITE ASSESSMENT

Of a

UNDEVELOPED PROPERTY
ASSESSOR PARCEL NUMBERS
360-350-006
MENIFEE, CALIFORNIA 92584

Prepared for:

Mr. Dan Brose, Sherman and Garbani, LLC 31103 Rancho Viejo Road San Juan Capistrano, California 92675

Prepared by:

Earth Strata Geotechnical Services 42217 Rio Nedo Road, Ste A-104 Temecula, California 92590

> (951) 461-4028 www.earth-strata.com

E-S Project #P151015-60A

Issue Date: December 16, 2015

TABLE OF CONTENTS

I.	EXECUTIVE SUMMARY & RECOMMENDATIONS	5
II.	SECTION II.	6
III.	SCOPE OF WORK & LIMITATIONS	6
	Purpose	6
IV.	GENERAL SITE DESCRIPTION	8
	A. Client Provided Information B. Adjoining and Adjacent Properties C. USGS Topographic Map D. General Hydrogeologic Characteristics	9 9
V.	HISTORICAL REVIEW	11
	A. Aerial Photograph Review B. Building Permit Review C. Sanborn Fire Insurance Map Review D. City Street Directory Review E. Historical Topographic Map Review F. Interviews G. Recorded Land Title Records H. Data Gaps	
VI.	AGENCY RECORDS REVIEW	14
	A. Review of Federally Reported Environmental Data B. Review of State-Reported Environmental Data C. Local Agency Records Search D. Tribal Records Search	19 26
VII.	SITE VISIT OBSERVATIONS	27
	A. Site Structure Characteristics B. Wastewater and Stormwater Management C. Potable Water Supply E. Business Operations Description	27 27
VIII.	HAZARDOUS MATERIAL/WASTE OBSERVATIONS	28
	A. Hazardous Materials Handling and Storage B. Wastestream Generation, Storage and Disposal C. Solid Waste Disposal D. Aboveground Storage Tanks (ASTs) E. Underground Storage Tanks (USTs)	28 28 28
IX.	OTHER POTENTIAL ISSUES OF CONCERN	29
	A. PCB-Containing Exterior Electrical Transformers B. Other PCB-Containing Interior or Exterior Equipment C. Suspect Asbestos-Containing Materials (ACMs) D. Lead-Based Paint (LBP)	29 29

	E. Lead in Drinking Water	29
	F. Air Quality	
	G. Radon	30
	H. Railroad RightS-of-Way	30
X.	ADJOINING PROPERTY OBSERVATIONS	31
	A. Adjoining Properties Materials Storage	31
	B. Adjoining Properties Wastestream Disposal	31
XI.	STATEMENT OF THE ENVIRONMENTAL PROFESSIONALS	32
	Statement of Quality Assurance	32
	Statement of Quality Control	
	~	

Appendices:

- A. Site Maps and Site Photographs
- B. Topographic Maps
- C. Aerial Photo Decade Report
- D. Regulatory Database Search and Radius Map Report
- E. File Review Information
- F. Site Questionnaire

PHASE I ESA EXECUTIVE SUMMARY OVERVIEW Undeveloped Property Sherman and Garbani Road; Menifee, CA

Section Topic	No RECs Identified	Non-REC Issue Identified	RECs Identified	Comments
Historical Usage		>		Historical Agriculture possible pesticides
Regulatory Database Review (on-site)	~			
Regulatory Database Review (nearby sites)	•			
On-site Operations	•			
Haz. Mat. Handling	~			
Haz. Waste Handling	~			
USTs/ ASTs	,			
ACMs	~			
LBP	>			
PCBs	~			
Radon	•			
Other	~			

SECTION I. EXECUTIVE SUMMARY & RECOMMENDATIONS

Earth Strata Geotechnical Services. (E-S) was retained by Mr. Dan Brose to perform a Phase I Environmental Site Assessment (Phase I ESA or Assessment) of a site located on the south side of Garbani Road, between Sherman Road to the west, and Haun Road to the east, in Menifee, California. At the time of the December 14, 2015 site visit, the subject property consisted of one rural undeveloped parcel, totaling approximately 17.94 Acres. The subject site located within a residential and undeveloped vacant area.

This Phase I ESA was performed in accordance with the scope and limitations of the *American Society for Testing and Materials (ASTM) Phase I ESA Standard E1527-2013* (equivalent to the USEPA's All Appropriate Inquiry [AAI] Standard), the scope of work defined in this report, as well as the signed service agreement. The following summarizes E-S's independent conclusions and best professional judgment based upon information available to us during the course of this Assessment.

During the site visit, the E-S Assessor was not accompanied by anyone because the site is undeveloped. Due to the site being undeveloped and vacant the "Key Site Manager" was identified as Metz and A, LLC.

As defined by ASTM E1527-2005, the Key Site Manager is that person having good knowledge of the uses and physical characteristics of the subject property, and in a position to provide reasonably accurate information for the Key Site Manager Environmental Questionnaire. The questioner was performed by E-S and can be found in appendix F.

Based upon the limited site reconnaissance, historical review, regulatory records review, and other information detailed within this report, this Assessment did not identify any evidence of ASTM Recognized Environmental Conditions (RECs) or other issues in connection with the subject property.

RECOMMENDATIONS

Based on the results of this Phase I ESA, no further investigation is recommended for this Site.

An Executive Summary Overview is also included in the previous section. However, when making any decisions concerning the findings of this Assessment, please also refer to the entirety of this report, which may present other items of interest that are not discussed in the Executive Summary, or further details regarding the above items. In addition, please refer to the Data Gaps section (IV-H) of this report regarding information that may have been unavailable or incomplete which may have a bearing on the findings or usage of this report.

SECTION II. SCOPE OF WORK & LIMITATIONS

PURPOSE

The primary goal of this Phase I Environmental Site Assessment is to assist the client in satisfying one of the requirements to qualify for the "innocent landowner, contiguous property owner, or bona fide prospective purchaser limitations on CERCLA liability" (42 U.S.C. § 9601 et. seq.). Qualification for these limitations is predicated on the assumption that "...the defendant must have undertaken, at the time of acquisition, all appropriate inquiry into the previous ownership and uses of the property consistent with good commercial or customary practice in an effort to minimize liability...." The secondary goal of this Assessment is to provide information that will assist in evaluating the risk of potential significant value impairment of the security interest due to environmental impacts.

PROTOCOL

The American Society for Testing and Materials (ASTM) Phase I ESA Standard E1527-2013 is the most current method used in attempting to perform the due diligence required to achieve the above purpose. The E1527-2013 Standard was created by the ASTM "...in an effort to define good commercial and customary practice in the United States of America for conducting an environmental site assessment...." and is equivalent to the USEPA's All Appropriate Inquiry [AAI] Standard issued November 1, 2013. The ASTM Standard E1527-2013 is the revised E1527-2005 and is intended to identify recognized environmental conditions (RECs) in connection with a given property. The term recognized environmental conditions is not intended to include "de minimus" conditions that generally do not present a material risk of harm or that are unlikely to be the subject of enforcement actions by governmental agencies. Other conditions or issues that are beyond the ASTM scope may also be discussed in this report, as detailed within each section.

SCOPE OF WORK

Utilizing ASTM Standard E1527-2013, as well as the scope of work discussed below and in the work authorization document, this Assessment involved: A site reconnaissance of the subject property, limited observations of adjoining properties, a review of the historical usage of the subject property, and a review of relevant documentation provided by various public and private sources (including the client and/or owner of the subject property) to identify conditions indicative of releases or threatened releases of hazardous substances, as defined in CERCLA Section 101 (14) U.S.C. § 312.1(c) evaluate the presence or likely existence of:

Recognized environmental conditions, specified by ASTM E1527-2013 as: "the presence or likely presence of any hazardous substances or petroleum products on a property under conditions that indicate an existing release, a past release, or a material threat of a release of any hazardous substances or petroleum products

into structures on the property or into the ground, groundwater or surface water of the property."

♦ A brief evaluation and assessment of potential environmental issues which may not rise to the level of recognized environmental conditions, such as: obviously improper hazardous material or waste handling, suspect asbestos-containing materials, lead-based paint, polychlorinated bi-phenyls, and radon gas.

LIMITATIONS

As discussed in ASTM E1527-2013, no Phase I ESA can completely eliminate uncertainty regarding the potential for RECs in connection with a subject property. This investigation is simply intended to reduce uncertainty within reasonable limits of time and cost.

Refer to Section VI-A for a brief discussion of some (but not necessarily all) specific limitations to E-S's subject property observations at the time of the site visit. observations contained within this Assessment are based upon conditions readily observable during the site visit. These observations are typically unable to address conditions of areas not inspected, hidden from view, subsurface soil, groundwater, underground storage tanks, neighboring properties, and the like, unless specifically mentioned. It is not the purpose of this Assessment to determine the actual presence, or degree or extent of contamination (if any) at the subject property. Unless specifically noted within this report, this Assessment does not include observations, testing, coring, or sampling analysis to address groundwater, soil, or extraneous materials contamination (including mold, bio-hazardous or radiologic issues) in or on the subject property. E-S also is not providing geological interpretations or recommendations. Potential Vapor Intrusion issues from on or off-site sources are not evaluated. Electromagnetic issues (e.g., proximity to high-voltage power lines) are also not This Assessment does not include or address reasonably ascertainable included. environmental liens recorded against the subject property, unless stated.

E-S makes no warranties or guarantees as to the accuracy or completeness of information obtained from or compiled by others. Information may also exist which was beyond the scope of this investigation, or was not provided to E-S that may have an impact on the conclusions of this Assessment. This Assessment does not attempt to address past or forecast future site conditions. E-S also cannot forecast or be responsible for changes in regulatory guidelines or protocols, industry standards or the like, which may affect the conclusions and/or future usage of this report.

This Assessment has been conducted and prepared in accordance with generally accepted practices and procedures exercised by reputable professionals under similar circumstances. E-S makes no other warranties or guarantees, either expressed or implied, as to the findings, opinions, or recommendations contained in the report, or as to the existence or non-existence of RECs or other issues at the subject property.

SECTION III. GENERAL SITE DESCRIPTION

Earth Strata Geotechnical Services (E-S)) was retained by Mr. Dan Brose to perform a Phase I Environmental Site Assessment (Phase I ESA or Assessment) of a site located on the south side of Garbani Road, between Sherman Road to the west, and Haun Road to the east, in Menifee, California. At the time of the December 14, 2015 site visit, the subject property consisted of one rural undeveloped parcel, totaling approximately 17.94 Acres. The subject site located within a residential and undeveloped vacant area.

During the site visit, the property is vacant and undeveloped. Power lines run along Haun Road and water mains run along Garbani Road and marked on the edge of the property with two 8-inch cans for access. Residential properties are situated across Garbani Road to the north, one residence is located across Sherman Road to west and vacant properties are situated to the east across Haun road and to the south adjacent to the property. The subject property location is shown on various Figures in the appendices.

Exceptions to ASTM E 1527-05

A key site manager was not interviewed because the subject site is undeveloped, non-usage of the site was established through other data sources in the report, regulatory violations were not identified for the subject site or the adjoining properties in the EDR database, and recognized environmental conditions were not observed during the visual survey. A local agency official was not interviewed because regulatory violations were not identified for the subject site or the adjoining properties in the EDR database.

A. CLIENT PROVIDED INFORMATION

As discussed in ASTM E1527-2013, the user (e.g., Client) is required to perform certain tasks or provide certain information to E-S in order to identify potential RECs. Tasks or information to be provided by the Client include: 1) review of judicial and title records for environmental liens, environmental deed restrictions or activity and use limitations (AULs); 2) provide specialized, actual, commonly known or reasonably ascertainable knowledge regarding the property; and, 3) identify reasons for a significantly lower purchase price (if applicable).

The Client has not provided or reported to E-S any information which indicates the subject property is being sold, purchased or valued at a significantly reduced price due to outstanding environmental issues. Nor has the Client or Key Site Manager provided or reported to E-S information indicating a specific knowledge of RECs, historic RECs, Environmental Liens, Activity and Use Limitations, or Environmental Deed Restrictions related to the subject property.

However, E-S was not privy to the original purchase price versus valuation metrics of the property by the current owner/seller, and therefore cannot evaluate this parameter. The Client/User of this report may wish to perform such an evaluation.

B. ADJOINING AND ADJACENT PROPERTIES

As discussed in ASTM E1527-2013, an adjoining property is any real property whose border is contiguous or partially contiguous with the subject property, or would be if the properties were not separated by a roadway, street or other public thoroughfare. For the purposes of this report, an adjacent property is any real property located within approximately one block or less of the subject property's border.

Specifically, the subject property is bordered by the following:

North: Immediately by Garbani Road and residential properties.

East: Immediately by Haun Road and vacant properties.

South: Immediately by vacant property.

West: Immediately by a Sherman Road and one residence.

C. USGS TOPOGRAPHIC MAP

The subject property's physical setting was researched employing a United States Geological Survey (USGS) 7.5 Minute Topographic Quadrangle (Quad) Map relevant to the subject property. The USGS 7.5 Minute Quad Map has an approximate scale of 1 inch to 2,000 feet, and shows physical features such as wetlands, roadways, mines, and buildings. The USGS 7.5 Minute Quad Map was used as the Standard Physical Setting Source, and is sufficient as a single reference.

The Perris, California Quad Map shows no physical features that are likely to environmentally impact the subject property. The subject property is identified as a rural residential developed, rectangular property. No mines, aboveground storage tanks, or wetlands were depicted in the immediate area of the subject property; however there is an intermittent wash to the west and to the east. The elevation of the subject property is approximately 1488 feet above mean sea level with a gentle topographic gradient to the southeast (USGS Murrieta 7.5' Quadrangle). A copy of the map can be found in the appendix.

D. GENERAL HYDROGEOLOGIC CHARACTERISTICS

The subject property is within the San Jacinto Groundwater Basin, underlying the San Jacinto water shed. The San Jacinto Groundwater Basin underlies several valleys in the southwestern portion of Riverside County. The basin is bounded on the southeast by the Vandeventer Flat Groundwater Basin and otherwise bounded by impermeable rocks of the San Jacinto Mountains. The valley is drained by the South Fork of the San Jacinto River and receives an average annual precipitation ranging from about 14 to 28 inches. (California Department of Water Resources (DWR). 1975. *California's Ground Water*. Bulletin 118.).

Groundwater in the basin is found in Quaternary age younger and older alluvium that consists of clay, silt, sand, and gravel. Alluvial deposits may reach as about 100 feet in thickness, but are more commonly less than about 45 feet thick. Groundwater is also produced from residuum and from fractured crystalline rocks below the basin. (California Department of Water Resources (DWR). 1975. *California's Ground Water*. Bulletin 118.).

Recharge of this basin is likely from percolation of precipitation and runoff, and subsurface flow from San Jacinto Mountains. Water levels reported for wells drilled in the late 1980s and early 1990s ranged to 100 feet below ground level.

Site-specific groundwater information for the subject property was unavailable.

SECTION IV. HISTORICAL REVIEW

The site historical review is used to develop an understanding of the previous uses of the subject property and surrounding area in an effort to identify the likelihood of past uses, or activities having environmentally impacted, the subject property. The historical review consisted of a search of various public and private Standard Historical Sources, as detailed in the sections below.

As defined by ASTM E1527-2013, a Standard Historical Source is considered complete if the information contained within the source identifies all uses of the subject property from the time the property was first used for residential, agricultural, commercial, industrial or governmental purposes. Ideally, the information should be available in either five-year intervals or site milestone events (i.e., initial construction activities, demolition activities, etc.). However, available public and private historical sources do not always fulfill this goal, in which case, the closest approximation is made based upon the sources readily available at the time of historical review.

<u>Historical Review Summary</u>: From the historical information review discussed below, E-S concludes that the subject property has never been developed and used primarily for agriculture up until the late 1960s. No dry cleaners, gasoline stations, major landfills, military bases, or heavy industrial businesses were identified on the subject property. Currently the site is vacant and undeveloped.

A. AERIAL PHOTOGRAPH REVIEW

Aerial photographs were reviewed by E-S to evaluate past land-use patterns of the subject property and vicinity. The photos were supplied by Google Earth Pro. Copies of representative aerial photographs can be found in the appendix. This review revealed the following:

1938 to Present:

The subject property is in a rural area, and appears to be used for agriculture from 1938 to the 1960's with tilled fields. The property has never been developed with any type of structure. The surrounding areas has increasingly become developed with multiple and single residence homes. Haun Road appears to be paved in 2002; the residential development to the north has begun in 2005.

B. BUILDING PERMIT REVIEW

In an effort to evaluate the development history of the subject property, E-S reviewed the Riverside County, Department of Planning website (http://www3.tlma.co.riverside.ca.us/). Review of this information indicated the Assessor's Parcel Numbers for the subject property is 360-350-006. The recorded lot size for all of the above is approximately 17.94 acres. The legal description is not available, Thomas Bros. page 868, grid D/E 6, Township and Range is T6SR3W SEC 15. No other information significant to this report was obtained from the Assessor's data. The data can also be found in the appendix E.

C. SANBORN FIRE INSURANCE MAP REVIEW

E-S did requested Sanborn Fire Insurance Maps for the subject property. No maps are available and no significant additional information was revealed after review.

D. CITY STREET DIRECTORY REVIEW

E-S did not request a "City Street Directory" for the area of the subject property due to the rural location.

E. HISTORICAL TOPOGRAPHIC MAP REVIEW

Historical topographic maps were provided by the USGA and reviewed by E-S. No significant additional information was revealed after review.

F. INTERVIEWS

As specified in ASTM E1527-2013, interviews will be conducted with parties including present land owners and occupants, past land owners and occupants, and adjoining property owners, as appropriate and as available. E-S did not interview a Key Site Manager, however Mission Pacific Land Company was able to answer questions and fill out the questionnaire. No significant additional information was revealed after the interview.

During the site visit, the E-S Assessor was not accompanied by the Key Site Manager due to the rural vacant state of the properties.

G. RECORDED LAND TITLE RECORDS

As specified in ASTM E1527-2013, recorded land titles are records usually maintained by the municipal or county recorder of deeds which detail ownership fees, leases, land contracts, easements, and other encumbrances attached to or recorded against the subject property. Due to state land trust regulations and laws, land-title records typically only provide trust names, owner's names, or easement holders, and not information concerning previous uses or occupants of the subject property. Therefore, this Assessment has relied upon other standard historical information sources which are typically more informative than recorded land titles. The Client also has not provided an environmental liens/activity usage limitation search for E-S's review, or requested that such a search be performed by E-S. According to the ASTM E1527-2013 guidelines, it is the responsibility of the User of this report to perform such a review.

A title report was not provided, however a search was conducted on-line at the Riverside County Land information site (http://www3.tlma.co.riverside.ca.us/pa/rclis/index.html). Such a report typically does not list all documents related to the subject property, simply those that the title insurer wants to exclude from coverage and/or that are of potential interest to the transaction. Title reports may also be one method to evaluate the environmental liens search required by the ASTM E1527-2013 standard, which is required to be performed by the report User. A liens/use limitations search by the User is required by the ASTM/AAI standard 180 days or less prior to acquisition of a property, but a general review of the above title report was performed by E-S.

No obvious issues that would significantly environmentally impact the subject property were noted from this review. In addition, no environmental liens, environmental deed restrictions, nor activity and or use limitations related to environmental issues were specifically listed. Please note that E-S has not reviewed the underlying documents related to the items listed in the title report, and the purpose of the items was only generally ascertained based on their listed document name. E-S also did not review the title report for potential non-environmental issues that may affect the property, and is not providing a legal opinion as to the contents of the report. If more in-depth information is desired regarding the contents of the title report, appropriate legal counsel or a title professional should be consulted.

H. DATA GAPS

As specified in ASTM E1527-2013, data gaps are defined as "a lack or inability to obtain information required by the standards and practices listed in the regulation despite good faith efforts by the Environmental Professional or prospective landowner to gather such information". Data failure occurs when historical research does not identify standard historical sources that are "reasonably ascertainable" and "likely to provide useful information to identify prior uses of the property". Per ASTM E1527-13, the assessment must document data failure and give reasons why historical sources were not available or excluded (if applicable). Based on E-S's research, no significant data gaps were identified for the subject site.

SECTION V. AGENCY RECORDS REVIEW

In an effort to evaluate whether the subject property and/or nearby sites have reported USTs, hazardous waste generation, or hazardous material releases, regulatory information from the federal, state, and local agencies listed below were reviewed. The database report was compiled by a third-party database provider and is reportedly the most recent database information available from each agency. A copy of the database report is included in the appendix. According to the database provider, their search of the various databases conforms to ASTM E1527-2013 Standards. However, the accuracy of the information provided by the agencies is not without error or omission, and the information listed is limited to that which was reported to or gathered by that agency. A limited discussion of the number of sites identified, and of their potential impact to the subject property, follows this page. In addition, E-S may request state and/or local regulatory agency information for the subject property, targeting those agencies most likely to provide information useful for this Assessment. The primary databases reviewed and their general search range criteria are below:

Federal Database	Search Range
USEPA NPL/Superfund databases:	Target Property to 1.0 mile
USEPA CERCLIS databases:	Target Property to 0.5 mile
USEPA RCRIS facilities databases	
Corrective Action Sites:	1.0 mile
TSD Facilities:	0.5 mile
Generators:	0.25 mile
USEPA ERNS database:	Target Property
US Engineering Controls:	0.5 mile
US Institutional Controls:	0.5 mile
US DOD/FUDS databases:	1.0 mile
US Brownfields:	0.5 mile
State/Local Database	Search Range
State Superfund databases:	
Hist Cal-Sites:	1.0 mile
CA Bond Exp. Plan	1.0 mile
State Landfills database:	0.5 mile
State Cortese	0.5 mile
State/Local LUST databases:	0.5 mile
State Spills databases:	
SLIC:	0.5 mile
CHMIRS:	Target Property
State/Local UST/AST databases:	0.25 mile
State Liens database:	Target Property
State Deed database:	0.5 mile
State VCP database:	0.5 mile
State EnviroStor/Response databases:	1.0 mile
State HAZNET database:	Target Property
Local Haz-Mat/Cleanup databases:	Target Property

E-S's Agency Records Request/Search Range:

County of Riverside Department of Environmental Health/Subject Property

Cal-EPA-Department of Toxic Substances Control/Subject Property

California Department of Water Resources/Subject Property

A. REVIEW OF FEDERALLY REPORTED ENVIRONMENTAL DATA

The review of the federal environmental databases listed below attempts to identify environmental problem sites, activities, and occurrences from the records of the U.S. Environmental Protection Agency (USEPA). The detailed listing, and a map showing the location of the sites relative to the subject property, is included in the appendix.

National Priorities List (NPL) of Superfund Sites:

The NPL is the USEPA's database of hazardous waste sites currently identified and targeted for priority cleanup action under the Superfund program. This search includes Proposed NPL sites, Delisted NPL sites, and NPL Recovery sites. NPL sites may encompass relatively large areas. As such, polygon coverage for the site boundaries (for a majority of the NPL sites), as produced by the EPA may be provided. A search of the NPL database identified the following number of Superfund sites within the specified database search range:

Number of Sites	Number Listed at Subject Property
None	None

National Priorities List Liens (NPL Liens):

The NPL Liens database contains a list of filed notices of Federal Superfund Liens. Under the authority granted the USEPA by CERCLA of 1980, the USEPA has the authority to file liens against real property in order to recover remedial action expenditures or when the property owner received notification of potential liability. A search of the NPL Liens database identified the following number of sites within the specified database search range:

Number of Sites	Number Listed at Subject Property
None	None

Comprehensive Environmental Response, Compensation and Liability Act (CERCLA) of 1980:

Mandated as part of the 1980 Superfund Act, the CERCLIS (Comprehensive Environmental Response, Compensation and Liability Information System) list is an EPA compilation of the sites investigated, or currently being investigated, for a release or potential release of a regulated hazardous substance under the CERCLA regulations. A search of the CERCLIS and CERCLIS-NFRAP (no further remedial action planned) databases identified the following number of sites within the specified database search range:

Number of Sites	Number Listed at Subject Property
None	None

RCRIS Corrective Action (RCRIS-CA) Sites:

The RCRIS-CA report contains information pertaining to hazardous waste handling facilities which have conducted, or are currently conducting corrective actions, as regulated by the Resource Conservation and Recovery Act. A search of the RCRIS-CA list identified the following number of sites within the specified database search range:

Number of Sites	Number Listed at Subject Property
None	None

Resource Conservation and Recovery Act Information System (RCRIS) Treatment, Storage, and Disposal (TSD) Facilities:

The RCRA program identifies and tracks hazardous waste from generation source to the point of ultimate disposal. The RCRIS-TSD facilities database is the composite of reporting facilities that transport, store, or dispose of controlled or hazardous waste. Identification on this list does not indicate that a site has impacted the environment. A search of the RCRIS-TSD database identified the following number of facilities within the specified database search range:

Number of Sites	Number Listed at Subject Property
None	None

RCRIS Generator Facilities:

The RCRIS program identifies and tracks hazardous waste from generation source to the point of ultimate disposal. The RCRIS generator facilities database (large and small quantity generators and various derivations) is the composite of reporting facilities that generate hazardous waste. Identification on these lists does not indicate that a site has impacted the environment. A search of the RCRIS facilities databases identified the following number of sites within the specified database search range:

Number of Sites	Number Listed at Subject Property
None	None

Emergency Response Notification System (ERNS):

The ERNS database is the historical record of releases of hazardous substances reported to the USEPA. A search of the ERNS database identified the following number of releases within the specified database search range:

Number of Sites	Number Listed at
	Subject Property
None	None

EPA Engineering and Institutional Controls (US ENG/INST CONTROL) Sites:

These databases include listings of sites with engineering or institutional controls in place. Engineering controls include various forms of caps, building foundations, liners, and treatment methods to create pathway elimination for regulated substances to enter environmental media or effect human health. Institutional controls include administrative measures, such as groundwater use restrictions, construction restrictions, property use restrictions, and post remediation care requirements intended to prevent exposure to contaminants remaining on site. Deed restrictions are required as part of the institutional controls. A search of the US ENG/INST CONTROL database(s) identified the following number of sites within the specified database search range:

Number of Sites	Number Listed at Subject Property
None	None

Department of Defense (DOD) Sites:

The Unites States Geological Survey (USGS) maintains the DOD database, which consists of federally owned or administered lands, administered by the DOD, that have an area equal to or greater than 640 acres of the United States, Puerto Rico, and the US Virgin Islands. A search of the DOD database identified the following number of sites within the specified database search range:

Number of Sites	Number Listed at Subject Property
None	None

Formerly Used Defense Sites (FUDS):

The U.S. Army Corps of Engineers database contains a listing of locations of Formerly Used Defense Sites (FUDS) where the U.S. Army Corps of Engineers is actively working or will take necessary cleanup actions. A search of the FUDS database identified the following number of sites within the specified database search range:

Number of Sites	Number Listed at Subject Property
None	None

US Brownfields Sites (Brownfields):

The US Brownfields site includes brownfields properties addressed by Cooperative Agreement Recipients (CAR) and brownfields properties addressed by Targeted Brownfields Assessments (TBA). EPA's TBA program is designed to help states, tribes, and municipalities minimize the uncertainties of contamination often associated with brownfields. Cooperative Agreement Recipients (states, political subdivisions, territories, and Indian tribes) become Brownfields Cleanup Revolving Loan Fund (BCRLF) cooperative agreement recipients when they enter into BCRLF cooperative agreements with the USEPA. EPA selects BCRLF cooperative agreement recipients based on a proposal and application process. BCRLF cooperative agreement recipients must use EPA funds provided through BCRLF cooperative agreement for specified brownfields-related cleanup activities. A search of the Brownfields database identified the following number of sites within the specified database search range:

Number of Sites	Number Listed at Subject Property
None	None

CERCLA Lien Information (LIENS 2):

A Federal Superfund Lien can exist by operation of law at any site or property at which EPA has spent Superfund monies. These monies are spent to investigate and address releases and threatened releases of contamination. CERCLIS provides information as to the identity of these sites and properties. A search of the LEINS 2 database identified the following number of sites within the specified database search range:

Number of Sites	Number Listed at Subject Property
None	None

Facility Index System (FINDS) sites:

The FINDS Report is a computerized inventory of all facilities that are regulated or tracked by the U.S. Environmental Protection Agency. These facilities are assigned a unique identification number that serves as a cross-reference for databases in the EPA's program system. Identification on this database does not indicate that a site has impacted the environment. A search of the FINDS database identified the following number of sites within the specified database search range:

Number of Sites	Number Listed at Subject Property
None	None

B. REVIEW OF STATE-REPORTED ENVIRONMENTAL DATA

Results of the state regulatory records search follow. Each section begins with a general description of the databases searched and the corresponding responsible state or local agency. The detailed listing, and a map showing the location of the sites relative to the subject property, is included in the appendix.

State Hazardous Waste Site (SHWS) Databases:

State Hazardous Waste Site records are the states' equivalent to CERCLIS. The Department of Toxic Substances Control (DTSC) Hist Cal-Sites database contains potential or confirmed hazardous substance release properties. The Calsites database was created by the Department of Toxic Substances and Control (DTSC), but DTSC no longer up-dates the Calsites database. The Calsites database was replaced by the EnviroStor database (see EnviroStor section below). The CA Bond Expenditure Plan database contains the Department of Health

Services site-specific expenditure plan, which is the basis for an appropriation of Hazardous Substance Cleanup Bond Act funds. A search of the State Hazardous Waste Site database(s) identified the following number of sites within the specified database search range:

Number of Sites	Number Listed at Subject Property
None	None

Solid Waste Facilities, Landfills and Recycling Facilities:

The State Solid Waste Facilities and Landfills and Recycling databases include an inventory of active, closed, and inactive solid waste disposal facilities, landfills, refuse transfer stations, and recycling facilities (non-landfill sites). A search of these databases identified the following number of sites within the specified database search range:

Number of Sites	Number Listed at Subject Property
None	None

Historical Cortese Database:

The Historical Cortese list contains hazardous waste and substance sites compiled pursuant to Assembly Bill 3750 (Cortese, Chapter 1048, Statutes of 1986). The information included in this list was compiled with information from the California DTSC, the State Water Resources Control Board, and the California Waste Management Board. This database contains primarily LUST sites, although other types of sites may be included. A search of the Cortese database identified the following number of sites within the specified search range:

Number of Sites	Number Listed at Subject Property
None	None

Leaking Underground Storage Tanks (LUSTs):

State and/or local agencies maintain inventories of LUSTs (also known as LTANKS) in a statewide database. A search of the LUST database identified the following number of reported LUST sites within the specified search range:

Number of Sites	Number Listed at Subject Property
Two	None

State/Local Spills Databases:

The Spills, Leaks, Investigations, and Cleanup (SLIC) Cost Recovery Listing program is designed to protect and restore water quality from spills, leaks, and similar discharges. The database(s) included in this section are the states' equivalent to the ERNS report and generally contain information for reported hazardous material/waste surface or groundwater contamination release investigations reported in that state or locality. The California Hazardous Material Incident Report System (CHMIRS) database contains information on reported hazardous waste material incidents (accidental releases or spills). A search of these databases identified the following number of sites within the specified database search range:

Number of Sites	Number Listed at Subject Property
None	None

Underground Storage Tanks (USTs)/Aboveground Storage Tanks (ASTs):

USTs are regulated under Subtitle I of the RCRA (as well as various state regulations), and must be registered with the State Underground Storage Tank Program. These are registered USTs only, and identification on this list(s) does not necessarily indicate that the site has impacted the environment. This search includes review of the Active UST Facilities (UST) database, Facility Inventory Database (CA FID UST), Hazardous Substance Storage Container Database (HIST UST), and SWEEPS UST Listing database (SWEEPS UST). Also potentially included in this section are sites identified on historic UST databases that are no longer maintained. The AST database is the State Water Resources Control Board's Hazardous Substance Storage Container Database for registered ASTs. A search of these UST and AST databases identified the following number of sites within the specified search range:

Number of Sites	Number Listed at
	Subject Property
None	None

Environmental Liens Listing (LIENS):

The Department of Toxic Substances Control's (DTSC) LIENS database includes a listing of property locations with environmental liens for California where DTSC is a lien holder. A search of the LIENS database identified the following number of sites within the specified database search range:

Number of Sites	Number Listed at Subject Property
None	None

Deed Restriction Listing (DEED):

The Department of Toxic Substances Control's (DTSC) DEED database includes a listing of Site Mitigation and Brownfields Reuse Program (SMBRP) Facility Sites with Deed Restrictions and Hazardous Waste Management Program Facility Sites with Deed/Land Use Restrictions. The SMBRP list includes sites cleaned up under the program's oversight and generally does not include current or former hazardous waste facilities that required a hazardous waste facility permit. The list represents deed restrictions that are active, and some sites have multiple deed restrictions. The DTSC Hazardous Waste Management Program (HWMP) has developed a list of current or former hazardous waste facilities that have a recorded land use restriction at the local county recorder's office. The land use restrictions on this list were required by the DTSC HWMP as a result of the presence of hazardous substances that remain on site after the facility (or part of the facility) has been closed or cleaned up. The types of land use restriction include deed notice, deed restriction, or a land use restriction that binds current and future owners. A search of the DEED database identified the following number of sites within the specified database search range:

Number of Sites	Number Listed at Subject Property
None	None

Voluntary Cleanup Program (VCP):

The Department of Toxic Substances Control's (DTSC) VCP database contains low threat level properties with either confirmed or unconfirmed releases and the project proponents have requested that DTSC oversee the investigation and/or cleanup activities and have agreed to provide coverage for DTSC's costs. A search of the VCP database identified the following number of sites within the specified database search range:

Number of Sites	Number Listed at Subject Property
None	None

State Response/EnviroStor Databases:

The Department of Toxic Substances Control's (DTSC) RESPONSE database identifies confirmed release sites where DTSC is involved in remediation, either in a lead or oversight capacity. These confirmed release sites are generally highpriority and high potential risk. The DTSC's Site Mitigation and Brownfields Reuse Program's (SMBRPs) EnviroStor database identifies sites that have reported contamination or sites for which there may be reason to investigate further. The database includes the following site types: Federal Superfund Sites (National Priorities List (NPL)); State Response, including Military Facilities and State Superfund; Voluntary Cleanup; and School sites. EnviroStor provides similar information to the information that was available in Cal-Sites, and provides additional site information, including, but not limited to, identification of formerly-contaminated properties that have been released for reuse, properties where environmental deed restrictions have been recorded to prevent inappropriate land uses, and risk characterization information that is used to assess potential impacts to public health and the environment at contaminated sites. A search of the Response and EnviroStor databases identified the following number of sites within the specified database search range:

Number of Sites	Number Listed at Subject Property
None	None

State and/or Local Agency Generators (HAZNET):

The HAZNET data is extracted from copies of hazardous waste manifests kept by the Cal-EPA, DTSC. These manifests track hazardous wastes from generation source to the point of ultimate disposal. Permit data is generally culled from local agency database(s) for hazardous material handlers and generators. Identification on these lists does not indicate that a site has impacted the environment and the data has not always been verified for accuracy by the DTSC or local agencies. A search of the HAZNET and Permit data identified the following number of reported sites within the specified database search range:

Number of Sites	Number Listed at Subject Property
None	None

National Pollutant Discharge Elimination System (NPDES) Database:

The National Pollutant Discharge Elimination System (NPDES) includes sites that have had or have a permit for the discharge of wastewater or stormwater issued by the Regional Water Quality Control Board or a local agency (e.g., Public Works Department). The NPDES data identified the following number of reported sites within the specified database search range:

Number of Sites	Number Listed at Subject Property
None	None

State and/or Local Agency Air Emissions Database (EMI):

The EMI data is extracted from permits for air emissions kept by the state or local air resources agency. Identification on these lists does not indicate that a site has impacted the environment. A search of the EMI database identified the following number of reported sites within the specified database search range:

Number of Sites	Number Listed at Subject Property
None	None

Notify 65 Database:

Notify 65 listings generally indicate that some type of release and/or groundwater impact have occurred which was required to be reported under Proposition 65 rules. A search of the Notify 65 data identified the following number of reported sites within the specified database search range:

Number of Sites	Number Listed at Subject Property
None	None

EDR Historical Auto Stations, Historical Cleaners, & Manufactured Gas Plants Databases:

These databases include former gas stations, auto repair shops, dry cleaners, Laundromats, and manufactured gas plants that are typically no longer active. Identification on these databases does not necessarily indicate that such activities actually occurred at that site or that a site has impacted the environment. A search of these databases identified the following number of sites within the specified database search range:

Type of Site	Number of Sites	Number Listed at Subject Property
Historical Auto Stations	None	None
Historical Cleaners	None	None
Historical Manufactured Gas	None	None

Orphan Unplottable Sites:

"Orphan" sites are those which could not be plotted by the database provider using conventional geo-coding methods, typically because the information provided in the original government database was unclear, incorrect or missing. A listing of orphan sites (if any) appears at the end of the database, immediately after the last plottable site description.

E-S reviewed the orphan list for sites with the same name as the subject property (if applicable) and/or the same or similar property address. This review is inherently limited by the incomplete and/or possibly incorrect data reported in the orphan listings. For orphans apparently not related to the subject property, only those obviously located adjoining or within a short distance that may affect the property are discussed. Orphan sites which are also listed in the plotted section are not re-discussed. E-S's review of the orphan list revealed no obvious sites of concern listed at or adjoining the subject property.

C. LOCAL AGENCY RECORDS SEARCH

The following is a discussion of the results of E-S's written records requests, online regulatory database review, and/or personal/telephone contacts (as applicable) made to state and/or local government agencies in an effort to obtain potential information relevant to the subject property:

County of Riverside Environmental Department:

E-S contacted the County of Riverside Environmental Health in an effort to evaluate whether hazardous material incidents, USTs, and/or LUSTs have been reported at the subject property address. Because the property does not have a physical address, there is no way to track hazardous material incidents through the County of Riverside Environmental Department.

California EPA - Department of Toxic Substances Control (DTSC):

E-S also reviewed CalEPA-DTSC's Hazardous Waste Tracking System (HWTS) online database (http://hwts.dtsc.ca.gov) in an effort to identify potential hazardous waste generation/disposal activities associated with the subject property address. A search was not performed, because the property does not have a physical address, there is no way to track hazardous waste generators through Department of Toxic Waste.

California Department of Water Resources:

E-S contacted the California Department of Water Resources in an effort to evaluate whether any state listed water wells or water resources are located on the subject property address. No water wells are located on the property.

D. TRIBAL RECORDS SEARCH

According ASTM E1527-2005, records for local and tribal records shall be checked to satisfy all appropriate inquiry for this assessment. The following is a discussion of the results of E-S's written records requests, online regulatory database review, and/or personal/telephone contacts (as applicable) made to tribal governmental agencies in an effort to obtain potential information relevant to the subject property:

The subject property is not located on tribal property and therefore no inquiry was necessary.

SECTION VI. SITE VISIT OBSERVATIONS

A. SITE STRUCTURE CHARACTERISTICS

At the time of the site visit, the subject property consisted of several undeveloped parcels of land, totaling approximately 17.94 Acres. The property is vacant undeveloped land. No pesticides, sumps, clarifiers, swales, or surface impoundments potentially containing hazardous materials were observed on the subject property. Weather conditions at the time of the site visit consisted of clear skies, with temperatures in the 60s.

Specific observations of note from the site visit included:

During the site visit, no water wells were observed, however a water line was identified on the north edge of the property and runs east to west. Several power poles with mounted transformers were observe along Haun Road, along the east edge of property line and appeared in good condition.

B. WASTEWATER AND STORMWATER MANAGEMENT

No wastewater was observed at the subject site.

Storm water and surface run-off from the subject property and adjacent properties inter the natural storm water and flood control conveyance systems.

C. POTABLE WATER SUPPLY

The subject property does not currently utilizes water, Eastern Municipal Water District will supply for residential.

E. BUSINESS OPERATIONS DESCRIPTION

According to the Riverside County Department of Planning, the subject property zone is Residential (VRES). E-S's research indicates no dry cleaners, gasoline stations, military bases, or major manufacturing operations have occupied the subject property.

SECTION VII. HAZARDOUS MATERIAL/WASTE OBSERVATIONS

A. HAZARDOUS MATERIALS HANDLING AND STORAGE

No hazardous materials were observed at the subject property. No significant staining or spillage was observed in any of the areas inspected. No other significant hazardous materials handling or storage were observed on the subject property during the site visit.

B. WASTESTREAM GENERATION, STORAGE AND DISPOSAL

During the inspection, no hazardous waste generation, storage, or improper hazardous waste disposal was observed on the subject property. Stained or discolored sinks, drains, catch basins, drip pads, or sumps were not observed. Additionally, significant spills or staining were not observed at the subject property.

C. SOLID WASTE DISPOSAL

During the inspection, no solid waste generation, storage, or improper solid waste disposal was observed on the subject property.

D. ABOVEGROUND STORAGE TANKS (ASTs)

Visual or physical indicators of current or former ASTs were not observed at the subject property during the site visit.

E. UNDERGROUND STORAGE TANKS (USTs)

As discussed in the Section V (Agency Records Review) of this report, no USTs were reported at the subject property. In addition, no visual or physical evidence of current or past USTs were discovered during the site visit in the readily visible areas of the property. In particular, E-S searched for: fill pipes, vent pipes, man-ways, manholes, access covers, and or concrete pads not homogeneous with surrounding surfaces, concrete built-up areas potentially indicating pump islands, abandoned pumping equipment, or fuel pumps.

SECTION VIII. OTHER POTENTIAL ISSUES OF CONCERN

A. PCB-CONTAINING EXTERIOR ELECTRICAL TRANSFORMERS

No pole-mounted electrical transformers were observed on the subject property

B. OTHER PCB-CONTAINING INTERIOR OR EXTERIOR EQUIPMENT

During the on-site inspection, no evidence was observed of any equipment likely containing PCB-contaminated fluid (e.g., interior electric transformers, hydraulic elevators, hydraulic hoists/lifts, hydraulic loading dock ramps, other fluid containing equipment, etc.).

C. SUSPECT ASBESTOS-CONTAINING MATERIALS (ACMs)

Due to the vacant nature of the property with no buildings, no observations of asbestos-containing materials (ACMs) were identified.

D. LEAD-BASED PAINT (LBP)

Due to the vacant nature of the property currently being undeveloped, no observations of lead-based paint (LBP) was observed.

E. LEAD IN DRINKING WATER

Federal regulations limit lead in publicly supplied water to no more than 15 parts per billion (ppb), however, the most common source of lead in tap water is from interior plumbing systems (piping, connections, faucets, etc.). Children are the most susceptible to possible health effects from consuming lead-tainted drinking water. Due to the nature of the property being undeveloped, no observations of these sources were observed. The presence or absence of elevated lead concentrations in the water can only be confirmed through laboratory testing, and such analysis is beyond the scope of this Assessment.

F. AIR QUALITY

Unusual smells, noxious odors, or visual emissions were not observed during the inspection of the subject property. However, these observations are general in nature and should not be construed as an air quality assessment.

G. RADON

According to the USEPA, the general area of the site has a predicted average indoor screening level of less than the EPA guideline action level of 4.0 picoCuries per liter of air (EPA Radon Zone Level of 2 or 3). Therefore, based upon the reported subsurface characteristics of the area, the subject property exhibits a low potential for high-level radon exposure.

H. RAILROAD RIGHTS-OF-WAY

There are several potential environmental risks associated with railroad rights-of-way, including the usage of herbicides, pesticides, petroleum materials and related heavy metals (e.g. arsenic) to maintain the tracks, as well as the potential spillage of hazardous materials from railcars. During the site visit, railroad rights-of-way features were not observed anywhere near the subject property.

SECTION IX. ADJOINING PROPERTY OBSERVATIONS

As discussed below, based upon limited observations of the adjoining properties from publicly accessible locations, as well as a review of federal, state, and local environmental databases, none of the adjoining properties appeared to have significantly environmentally impacted the subject property at this time.

A. ADJOINING PROPERTIES MATERIALS STORAGE

Visual observations of the portions of the adjoining properties visible from the subject property or public roadways did not indicate the exterior storage of hazardous materials or wastes. No indications of spillage or staining were observed in the observable exterior areas of these sites. Additionally, no obvious indications of improper hazardous material storage or unusual or suspicious materials handling or storage practices were observed.

B. ADJOINING PROPERTIES WASTESTREAM DISPOSAL

No unusual or suspicious waste stream disposal activities were observed on the portions of the adjoining properties visible from the subject property or public roadways.

SECTION X. STATEMENT OF THE ENVIRONMENTAL PROFESSIONALS

This Assessment has been performed for the exclusive use and benefit of the addressee(s) identified on the cover of this report, or agents directly specified by it (them), for the transaction at issue concerning the subject property described in this report. This Assessment shall not be used or relied upon by others without the prior written consent of Earth Strata Geotechnical Services. and of the addressee(s) named on the cover of this report.

STATEMENT OF QUALITY ASSURANCE

I declare that, to the best of my professional knowledge and belief, I meet the definition of an Environmental Professional as defined in § 312.10 of 40 CFR 312 and 12.13.2. I have the specific qualifications based on education, training, and experience to assess a property of the nature, history, and setting of the subject property. I have developed and performed the all appropriate inquiries in conformance with the standards and practices set forth in 40 CFR Part 312. The conclusions contained within this Assessment are based upon site conditions I readily observed and were reasonably ascertainable and present at the time of the site visit. The findings and conclusions represent my best professional opinion and judgment. In addition, the conclusions and recommendations stated in this report are based upon personal observations made by E-S and upon information provided by others. I have no reason to suspect or believe that the information provided is inaccurate.

STATEMENT OF QUALITY CONTROL

The objective of this Phase I ESA was to ascertain the potential presence or absence of RECs that could impact the subject property, as delineated in the scope of services and limitations identified in this report and in the service agreement. The procedure was to perform reasonable steps in accordance with the existing regulations, currently available technology, and generally accepted environmental consulting practices, in order to accomplish the stated objective.

Signature of Professional Geologist – William T. Doyle, #05148:

Signature/Environmental Assessor

Acronyms and Abbreviations

Below are several abbreviations that E-S uses to describe various projects.

ACM Asbestos-containing material
AQMD Air Quality Management District
AST aboveground storage tank

ASTM American Society for Testing and Materials

bgs Below Ground Surface

BTEX Benzene-toluene-ethylbenzene-xylene

CERCLA Comprehensive Environmental Response, Compensation, and Liability Act of 1980
CERCLIS Comprehensive Environmental Response, Compensation and Liability Information System

CFR Code of Federal Regulations

CHMIRS California Hazardous Material Incident Report System

COC's Chemicals of Concern
CDL Clandestine Drug Labs

DEP Department of Environmental Protection

DOD Department of Defense DOE Department of Energy

DTSC Department of Toxic Substance Control
EDR Environmental Data Resources, Inc.
ERNS Emergency Response Notification System

ESA Environmental Site Assessment

FINDS Facility Index System
FUDS Formerly Used Defense Sites

HMIRS Hazardous Materials Information Reporting System

ICIS Integrated Compliance Information System

LBP Lead Based Paint

LDL Laboratory Detection Limit LEL Lower Explosion Limit

LUCIS Land Use Control Information System
LUST leaking underground storage tank
MCL Maximum Contaminant Level
MLTS Material License Tracking System

mg/L Milligrams per liter
MSDS Material Safety Data Sheet
MTBE Methyl Tertiary Butyl Ether

NFA No Further Action
NPL National Priority List
ODI Open Dump Inventory

PADS PCB Activity Database System
PCB Poly Chlorinated Biphenyl
PEL Permissible Exposure Limit

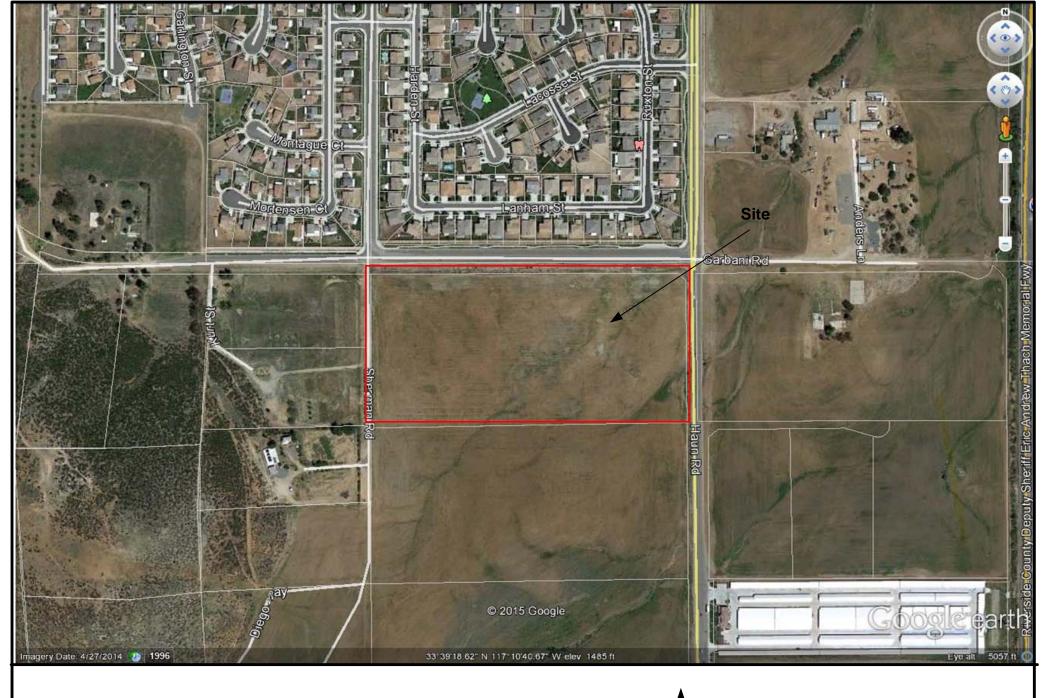
Ppb Parts per billion RAP Remedial Action Plan

RCRA Resource Conservation and Recovery Act
REC Recognized environmental condition
RWQCB Regional Water Quality Control Board

SVE Soil Vapor Extraction
Ug/L Micrograms per Liter
UST Underground storage tank
VOC Volatile Organic Compound

APPENDIX

A




Aerial Map





Corner of Haun Road and Garbani Road looking south at power poles.



Corner of Garbani and Sherman Roads looking northeast, access cans along water line on right side of photo.



Waterline and mark out.



Corner of Garbani and Sherman roads looking southeast.



Sherman Road looking south.



Haun Road looking west.

APPENDIX

В

EDR Historical Topographic Map Report

Environmental Data Resources, Inc.s (EDR) Historical Topographic Map Report is designed to assist professionals in evaluating potential liability on a target property resulting from past activities. EDRs Historical Topographic Map Report includes a search of a collection of public and private color historical topographic maps, dating back to the early 1900s.

Thank you for your business.Please contact EDR at 1-800-352-0050 with any questions or comments.

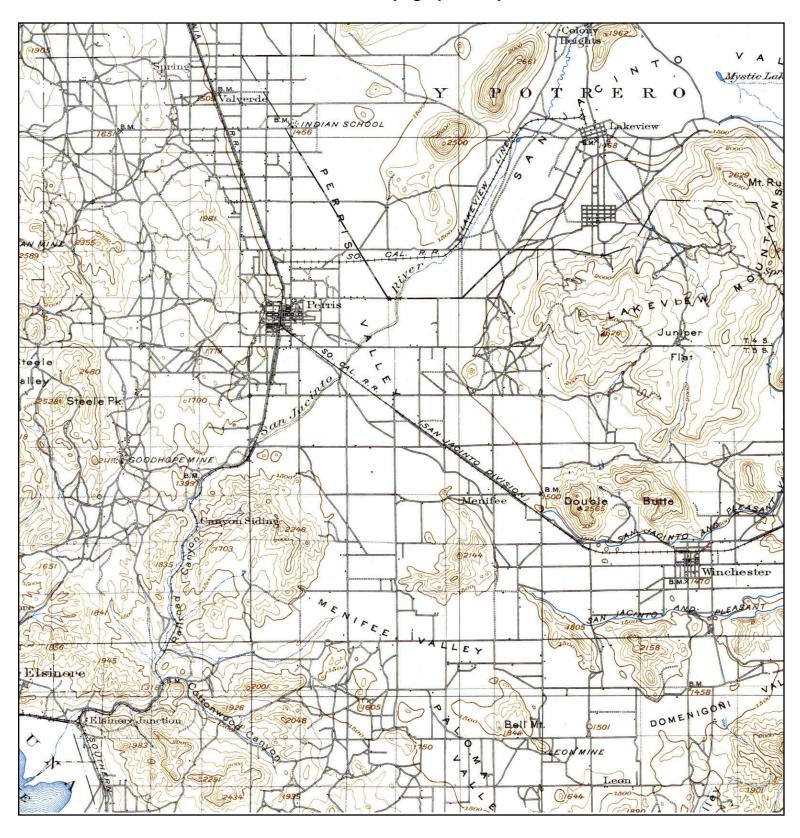
Disclaimer - Copyright and Trademark Notice

This Report contains certain information obtained from a variety of public and other sources reasonably available to Environmental Data Resources, Inc. It cannot be concluded from this Report that coverage information for the target and surrounding properties does not exist from other sources. NO WARRANTY EXPRESSED OR IMPLIED, IS MADE WHATSOEVER IN CONNECTION WITH THIS REPORT. ENVIRONMENTAL DATA RESOURCES, INC. SPECIFICALLY DISCLAIMS THE MAKING OF ANY SUCH WARRANTIES, INCLUDING WITHOUT LIMITATION, MERCHANTABILITY OR FITNESS FOR A PARTICULAR USE OR PURPOSE. ALL RISK IS ASSUMED BY THE USER. IN NO EVENT SHALL ENVIRONMENTAL DATA RESOURCES, INC. BE LIABLE TO ANYONE, WHETHER ARISING OUT OF ERRORS OR OMISSIONS, NEGLIGENCE, ACCIDENT OR ANY OTHER CAUSE, FOR ANY LOSS OF DAMAGE, INCLUDING, WITHOUT LIMITATION, SPECIAL, INCIDENTAL, CONSEQUENTIAL, OR EXEMPLARY DAMAGES. ANY LIABILITY ON THE PART OF ENVIRONMENTAL DATA RESOURCES, INC. IS STRICTLY LIMITED TO A REFUND OF THE AMOUNT PAID FOR THIS REPORT. Purchaser accepts this Report AS IS. Any analyses, estimates, ratings, environmental risk levels or risk codes provided in this Report are provided for illustrative purposes only, and are not intended to provide, nor should they be interpreted as providing any facts regarding, or prediction or forecast of, any environmental risk for any property. Only a Phase I Environmental Site Assessment performed by an environmental professional can provide information regarding the environmental risk for any property. Additionally, the information provided in this Report is not to be construed as legal advice.

Copyright 2013 by Environmental Data Resources, Inc. All rights reserved. Reproduction in any media or format, in whole or in part, of any report or map of Environmental Data Resources, Inc., or its affiliates, is prohibited without prior written permission.

EDR and its logos (including Sanborn and Sanborn Map) are trademarks of Environmental Data Resources, Inc. or its affiliates. All other trademarks used herein are the property of their respective owners.

Historical Topographic Map





TARGET QUAD

NAME: ELSINORE MAP YEAR: 1901

SERIES: 30

SCALE: 1:125000

SITE NAME: Lumber Yard

ADDRESS: Watson Road

Sun City, CA 92585 LAT/LONG: 33.7493 / -117.188 CLIENT: Rainwater Consulting

CONTACT: Tim Doyle
INQUIRY#: 3761215.4
RESEARCH DATE: 10/17/2013

Historical Topographic Map





TARGET QUAD

NAME: SOUTHERN CA SHEET 1

MAP YEAR: 1901

SERIES: 60

SCALE: 1:250000

SITE NAME: Lumber Yard ADDRESS: Watson Road

ESS: Watson Road Sun City, CA 92585

LAT/LONG: 33.7493 / -117.188

CLIENT: Rainwater Consulting

CONTACT: Tim Doyle INQUIRY#: 3761215.4 RESEARCH DATE: 10/17/2013

APPENDIX

 \mathbf{C}

Sherman and Garbani Road

Garbani Road Menifee, CA 92584

Inquiry Number: 4483961.5

December 09, 2015

The EDR Aerial Photo Decade Package



EDR Aerial Photo Decade Package

Environmental Data Resources, Inc. (EDR) Aerial Photo Decade Package is a screening tool designed to assist environmental professionals in evaluating potential liability on a target property resulting from past activities. EDR's professional researchers provide digitally reproduced historical aerial photographs, and when available, provide one photo per decade.

When delivered electronically by EDR, the aerial photo images included with this report are for ONE TIME USE ONLY. Further reproduction of these aerial photo images is prohibited without permission from EDR. For more information contact your EDR Account Executive.

Thank you for your business.
Please contact EDR at 1-800-352-0050
with any questions or comments.

Disclaimer - Copyright and Trademark Notice

This Report contains certain information obtained from a variety of public and other sources reasonably available to Environmental Data Resources, Inc. It cannot be concluded from this Report that coverage information for the target and surrounding properties does not exist from other sources. NO WARRANTY EXPRESSED OR IMPLIED, IS MADE WHATSOEVER IN CONNECTION WITH THIS REPORT. ENVIRONMENTAL DATA RESOURCES, INC. SPECIFICALLY DISCLAIMS THE MAKING OF ANY SUCH WARRANTIES, INCLUDING WITHOUT LIMITATION, MERCHANTABILITY OR FITNESS FOR A PARTICULAR USE OR PURPOSE. ALL RISK IS ASSUMED BY THE USER. IN NO EVENT SHALL ENVIRONMENTAL DATA RESOURCES, INC. BE LIABLE TO ANYONE, WHETHER ARISING OUT OF ERRORS OR OMISSIONS, NEGLIGENCE, ACCIDENT OR ANY OTHER CAUSE, FOR ANY LOSS OF DAMAGE, INCLUDING, WITHOUT LIMITATION, SPECIAL, INCIDENTAL, CONSEQUENTIAL, OR EXEMPLARY DAMAGES. ANY LIABILITY ON THE PART OF ENVIRONMENTAL DATA RESOURCES, INC. IS STRICTLY LIMITED TO A REFUND OF THE AMOUNT PAID FOR THIS REPORT. Purchaser accepts this Report AS IS. Any analyses, estimates, ratings, environmental risk levels or risk codes provided in this Report are provided for illustrative purposes only, and are not intended to provide, nor should they be interpreted as providing any facts regarding, or prediction or forecast of, any environmental risk for any property. Only a Phase I Environmental Site Assessment performed by an environmental professional can provide information regarding the environmental risk for any property. Additionally, the information provided in this Report is not to be construed as legal advice.

Copyright 2015 by Environmental Data Resources, Inc., All rights reserved. Reproduction in any media or format, in whole or in part, of any report or map of Environmental Data Resources, Inc., or its affiliates, is prohibited without prior written permission.

EDR and its logos (including Sanborn and Sanborn Map) are trademarks of Environmental Data Resources, Inc. or its affiliates. All other trademarks used herein are the property of their respective owners.

Date EDR Searched Historical Sources:

Aerial Photography December 09, 2015

Target Property:


Garbani Road

Menifee, CA 92584

<u>Year</u>	<u>Scale</u>	<u>Details</u>	<u>Source</u>
1938	Aerial Photograph. Scale: 1"=500'	Flight Year: 1938	USGS
1953	Aerial Photograph. Scale: 1"=500'	Flight Year: 1953	USGS
1961	Aerial Photograph. Scale: 1"=500'	Flight Year: 1961	USGS
1967	Aerial Photograph. Scale: 1"=500'	Flight Year: 1967	USGS
1978	Aerial Photograph. Scale: 1"=500'	Flight Year: 1978	USGS
1985	Aerial Photograph. Scale: 1"=500'	Flight Year: 1985	USGS
1989 1996	Aerial Photograph. Scale: 1"=500' Aerial Photograph. Scale: 1"=500'	Flight Year: 1989 Flight Year: 1996	USGS
2002	Aerial Photograph. Scale: 1"=500'	/DOQQ - acquisition dates: 2002	USGS/DOQQ
2005	Aerial Photograph. Scale: 1"=500'	Flight Year: 2005	USDA/NAIP
2006	Aerial Photograph. Scale: 1"=500'	Flight Year: 2006	USDA/NAIP
2009	Aerial Photograph. Scale: 1"=500'	Flight Year: 2009	USDA/NAIP
2010	Aerial Photograph. Scale: 1"=500'	Flight Year: 2010	USDA/NAIP
2012	Aerial Photograph. Scale: 1"=500'	Flight Year: 2012	USDA/NAIP





























APPENDIX

D

Sherman and Garbani Road

Garbani Road Menifee, CA 92584

Inquiry Number: 4483961.2s

December 04, 2015

The EDR Radius Map™ Report with GeoCheck®

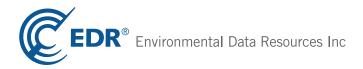


TABLE OF CONTENTS

SECTION	PAGE
Executive Summary	ES1
Overview Map.	2
Detail Map.	 3
Map Findings Summary.	4
Map Findings.	
Orphan Summary	
Government Records Searched/Data Currency Tracking	GR-1
GEOCHECK ADDENDUM	
Physical Setting Source Addendum	A-1
Physical Setting Source Summary	A-2
Physical Setting SSURGO Soil Map.	A-5
Physical Setting Source Map	A-16
Physical Setting Source Map Findings.	A-18
Physical Setting Source Records Searched	PSGR-1

Thank you for your business.Please contact EDR at 1-800-352-0050 with any questions or comments.

Disclaimer - Copyright and Trademark Notice

This Report contains certain information obtained from a variety of public and other sources reasonably available to Environmental Data Resources, Inc. It cannot be concluded from this Report that coverage information for the target and surrounding properties does not exist from other sources. NO WARRANTY EXPRESSED OR IMPLIED, IS MADE WHATSOEVER IN CONNECTION WITH THIS REPORT. ENVIRONMENTAL DATA RESOURCES, INC. SPECIFICALLY DISCLAIMS THE MAKING OF ANY SUCH WARRANTIES, INCLUDING WITHOUT LIMITATION, MERCHANTABILITY OR FITNESS FOR A PARTICULAR USE OR PURPOSE. ALL RISK IS ASSUMED BY THE USER. IN NO EVENT SHALL ENVIRONMENTAL DATA RESOURCES, INC. BE LIABLE TO ANYONE, WHETHER ARISING OUT OF ERRORS OR OMISSIONS, NEGLIGENCE, ACCIDENT OR ANY OTHER CAUSE, FOR ANY LOSS OF DAMAGE, INCLUDING, WITHOUT LIMITATION, SPECIAL, INCIDENTAL, CONSEQUENTIAL, OR EXEMPLARY DAMAGES. ANY LIABILITY ON THE PART OF ENVIRONMENTAL DATA RESOURCES, INC. IS STRICTLY LIMITED TO A REFUND OF THE AMOUNT PAID FOR THIS REPORT. Purchaser accepts this Report "AS IS". Any analyses, estimates, ratings, environmental risk levels or risk codes provided in this Report are provided for illustrative purposes only, and are not intended to provide, nor should they be interpreted as providing any facts regarding, or prediction or forecast of, any environmental risk for any property. Only a Phase I Environmental Site Assessment performed by an environmental professional can provide information regarding the environmental risk for any property. Additionally, the information provided in this Report is not to be construed as legal advice.

Copyright 2015 by Environmental Data Resources, Inc. All rights reserved. Reproduction in any media or format, in whole or in part, of any report or map of Environmental Data Resources, Inc., or its affiliates, is prohibited without prior written permission.

EDR and its logos (including Sanborn and Sanborn Map) are trademarks of Environmental Data Resources, Inc. or its affiliates. All other trademarks used herein are the property of their respective owners.

A search of available environmental records was conducted by Environmental Data Resources, Inc (EDR). The report was designed to assist parties seeking to meet the search requirements of EPA's Standards and Practices for All Appropriate Inquiries (40 CFR Part 312), the ASTM Standard Practice for Environmental Site Assessments (E 1527-13) or custom requirements developed for the evaluation of environmental risk associated with a parcel of real estate.

TARGET PROPERTY INFORMATION

ADDRESS

GARBANI ROAD MENIFEE, CA 92584

COORDINATES

Latitude (North): 33.6550000 - 33° 39' 18.00" Longitude (West): 117.1779000 - 117° 10' 40.44"

Universal Tranverse Mercator: Zone 11 UTM X (Meters): 483504.8 UTM Y (Meters): 3723725.0

Elevation: 1488 ft. above sea level

USGS TOPOGRAPHIC MAP ASSOCIATED WITH TARGET PROPERTY

Target Property Map: 5641314 ROMOLAND, CA

Version Date: 2012

AERIAL PHOTOGRAPHY IN THIS REPORT

Portions of Photo from: 20120519 Source: USDA

MAPPED SITES SUMMARY

Target Property Address: GARBANI ROAD MENIFEE, CA 92584

Click on Map ID to see full detail.

MAP				RELATIVE	DIST (ft. & mi.)
ID	SITE NAME	ADDRESS	DATABASE ACRONYMS	ELEVATION	DIRECTION
A1	GTE-MURRIETA PLANT Y	32477 HAUN RD	LUST	Higher	1818, 0.344, SSE
A2	GTE MURRIETA PLANT Y	32477 HAUN RD	LUST, SWEEPS UST, CA FID UST, HIST CORTESE	Higher	1818, 0.344, SSE

TARGET PROPERTY SEARCH RESULTS

The target property was not listed in any of the databases searched by EDR.

DATABASES WITH NO MAPPED SITES

No mapped sites were found in EDR's search of available ("reasonably ascertainable ") government records either on the target property or within the search radius around the target property for the following databases:

STANDARD ENVIRONMENTAL RECORDS

Federal	NPI	site	list
i cuci ai	/1/ L	SILE	II3t

NPL	National Priority List
Proposed NPL	Proposed National Priority List Sites
NPL LIENS	Federal Superfund Liens

Federal Delisted NPL site list

Delisted NPL...... National Priority List Deletions

Federal CERCLIS list

FEDERAL FACILITY	Federal Facility Site Information listing
CERCLIS	Comprehensive Environmental Response, Compensation, and Liability Information System

Federal CERCLIS NFRAP site List

CERCLIS-NFRAP..... CERCLIS No Further Remedial Action Planned

Federal RCRA CORRACTS facilities list

CORRACTS..... Corrective Action Report

Federal RCRA non-CORRACTS TSD facilities list

RCRA-TSDF..... RCRA - Treatment, Storage and Disposal

Federal RCRA generators list

RCRA-LQG	RCRA - Large Quantity Generators
RCRA-SQG	RCRA - Small Quantity Generators
RCRA-CESQG	RCRA - Conditionally Exempt Small Quantity Generator

Federal institutional controls / engineering controls registries

LUCIS	Land Use Control Information System
US ENG CONTROLS	Engineering Controls Sites List

US INST CONTROL..... Sites with Institutional Controls

Federal ERNS list

ERNS..... Emergency Response Notification System

State- and tribal - equivalent NPL

RESPONSE...... State Response Sites

State- and tribal - equivalent CERCLIS

ENVIROSTOR..... EnviroStor Database

State and tribal landfill and/or solid waste disposal site lists

SWF/LF..... Solid Waste Information System

State and tribal leaking storage tank lists

INDIAN LUST..... Leaking Underground Storage Tanks on Indian Land

SLIC Statewide SLIC Cases

State and tribal registered storage tank lists

FEMA UST..... Underground Storage Tank Listing

UST..... Active UST Facilities

Aboveground Petroleum Storage Tank Facilities

INDIAN UST..... Underground Storage Tanks on Indian Land

State and tribal voluntary cleanup sites

VCP...... Voluntary Cleanup Program Properties

INDIAN VCP..... Voluntary Cleanup Priority Listing

State and tribal Brownfields sites

BROWNFIELDS..... Considered Brownfieds Sites Listing

ADDITIONAL ENVIRONMENTAL RECORDS

Local Brownfield lists

US BROWNFIELDS..... A Listing of Brownfields Sites

Local Lists of Landfill / Solid Waste Disposal Sites

WMUDS/SWAT..... Waste Management Unit Database

SWRCY..... Recycler Database

HAULERS Registered Waste Tire Haulers Listing

INDIAN ODI...... Report on the Status of Open Dumps on Indian Lands

Local Lists of Hazardous waste / Contaminated Sites

US HIST CDL..... National Clandestine Laboratory Register

Local Lists of Registered Storage Tanks

SWEEPS UST Listing

HIST UST..... Hazardous Substance Storage Container Database

CA FID UST..... Facility Inventory Database

Local Land Records

LIENS...... Environmental Liens Listing
LIENS 2...... CERCLA Lien Information
DEED...... Deed Restriction Listing

Records of Emergency Release Reports

MCS...... Military Cleanup Sites Listing SPILLS 90...... SPILLS 90 data from FirstSearch

Other Ascertainable Records

RCRA NonGen / NLR...... RCRA - Non Generators / No Longer Regulated

FUDS Formerly Used Defense Sites
DOD Department of Defense Sites

SCRD DRYCLEANERS..... State Coalition for Remediation of Drycleaners Listing

US FIN ASSUR_____ Financial Assurance Information

EPA WATCH LIST..... EPA WATCH LIST

2020 COR ACTION.......... 2020 Corrective Action Program List

TSCA..... Toxic Substances Control Act

TRIS...... Toxic Chemical Release Inventory System

RAATS......RCRA Administrative Action Tracking System

ICIS..... Integrated Compliance Information System

Act)/TSCA (Toxic Substances Control Act)

COAL ASH EPA..... Coal Combustion Residues Surface Impoundments List

PCB TRANSFORMER...... PCB Transformer Registration Database

RADINFO...... Radiation Information Database

HIST FTTS..... FIFRA/TSCA Tracking System Administrative Case Listing

DOT OPS..... Incident and Accident Data

CONSENT..... Superfund (CERCLA) Consent Decrees

INDIAN RESERV..... Indian Reservations

UMTRA..... Uranium Mill Tailings Sites

LEAD SMELTERS..... Lead Smelter Sites

US AIRS...... Aerometric Information Retrieval System Facility Subsystem

US MINES..... Mines Master Index File

FINDS......Facility Index System/Facility Registry System

CA BOND EXP. PLAN..... Bond Expenditure Plan

CUPA Listings______ CUPA Resources List
DRYCLEANERS_____ Cleaner Facilities
EMI_____ Emissions Inventory Data

ENF..... Enforcement Action Listing

Financial Assurance Information Listing HAZNET..... Facility and Manifest Data

HWP..... EnviroStor Permitted Facilities Listing

HWT...... Registered Hazardous Waste Transporter Database

MINES..... Mines Site Location Listing

MWMP..... Medical Waste Management Program Listing

NPDES Permits Listing

PEST LIC...... Pesticide Regulation Licenses Listing

PROC...... Certified Processors Database

Notify 65..... Proposition 65 Records

UIC...... UIC Listing

WASTEWATER PITS..... Oil Wastewater Pits Listing WDS..... Waste Discharge System

WIP..... Well Investigation Program Case List

EDR HIGH RISK HISTORICAL RECORDS

EDR Exclusive Records

EDR MGP..... EDR Proprietary Manufactured Gas Plants
EDR Hist Auto... EDR Exclusive Historic Gas Stations
EDR Hist Cleaner. EDR Exclusive Historic Dry Cleaners

EDR RECOVERED GOVERNMENT ARCHIVES

Exclusive Recovered Govt. Archives

RGA LF..... Recovered Government Archive Solid Waste Facilities List

RGA LUST...... Recovered Government Archive Leaking Underground Storage Tank

SURROUNDING SITES: SEARCH RESULTS

Surrounding sites were identified in the following databases.

Elevations have been determined from the USGS Digital Elevation Model and should be evaluated on a relative (not an absolute) basis. Relative elevation information between sites of close proximity should be field verified. Sites with an elevation equal to or higher than the target property have been differentiated below from sites with an elevation lower than the target property.

Page numbers and map identification numbers refer to the EDR Radius Map report where detailed data on individual sites can be reviewed.

Sites listed in bold italics are in multiple databases.

Unmappable (orphan) sites are not considered in the foregoing analysis.

STANDARD ENVIRONMENTAL RECORDS

State and tribal leaking storage tank lists

LUST: The Leaking Underground Storage Tank Incident Reports contain an inventory of reported leaking underground storage tank incidents. The data come from the State Water Resources Control Board Leaking Underground Storage Tank Information System.

A review of the LUST list, as provided by EDR, and dated 10/21/2015 has revealed that there are 2 LUST sites within approximately 0.5 miles of the target property.

Equal/Higher Elevation	Address	Direction / Distance	Map ID	Page
GTE-MURRIETA PLANT Y Facility Id: 971216 Global Id: T0606500529 Facility Status: 9 Status: Completed - Case Closed	32477 HAUN RD	SSE 1/4 - 1/2 (0.344 mi.)	A1	8
GTE MURRIETA PLANT Y Facility Status: Case Closed Global ID: T0606500529	32477 HAUN RD	SSE 1/4 - 1/2 (0.344 mi.)	A2	10

ADDITIONAL ENVIRONMENTAL RECORDS

Other Ascertainable Records

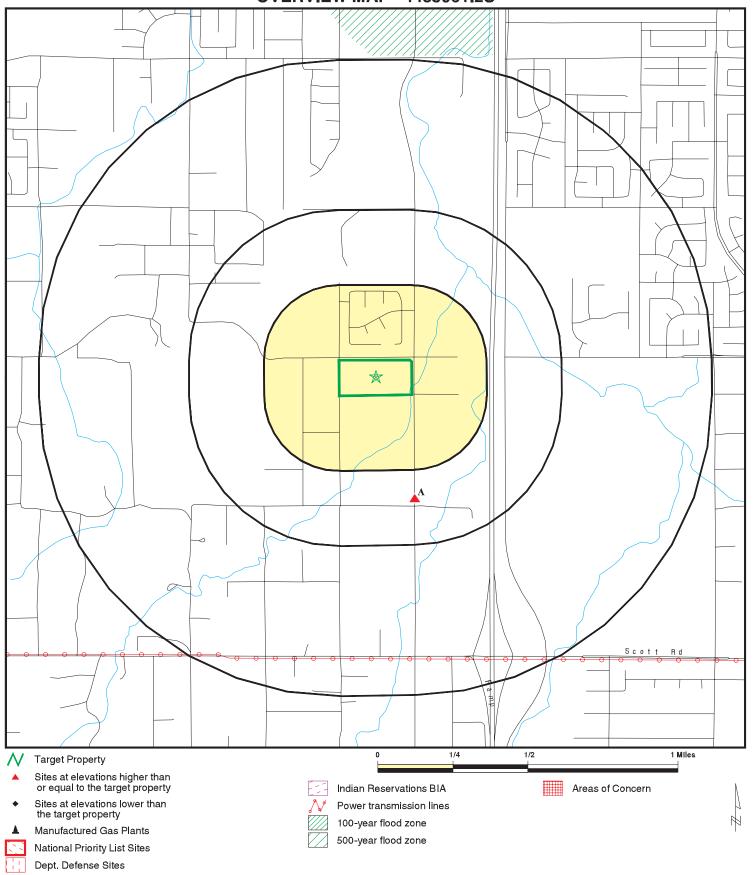
HIST CORTESE: The sites for the list are designated by the State Water Resource Control Board [LUST], the Integrated Waste Board [SWF/LS], and the Department of Toxic Substances Control [CALSITES]. This listing is no longer updated by the state agency.

A review of the HIST CORTESE list, as provided by EDR, and dated 04/01/2001 has revealed that there is 1 HIST CORTESE site within approximately 0.5 miles of the target property.

Equal/Higher Elevation	Address	Direction / Distance	Map ID	Page
GTE MURRIETA PLANT Y Reg Id: 083303193T	32477 HAUN RD	SSE 1/4 - 1/2 (0.344 mi.)	A2	10

There were no unmapped sites in this report.

OVERVIEW MAP - 4483961.2S



This report includes Interactive Map Layers to display and/or hide map information. The legend includes only those icons for the default map view.

SITE NAME: Sherman and Garbani Road

ADDRESS: Garbani Road

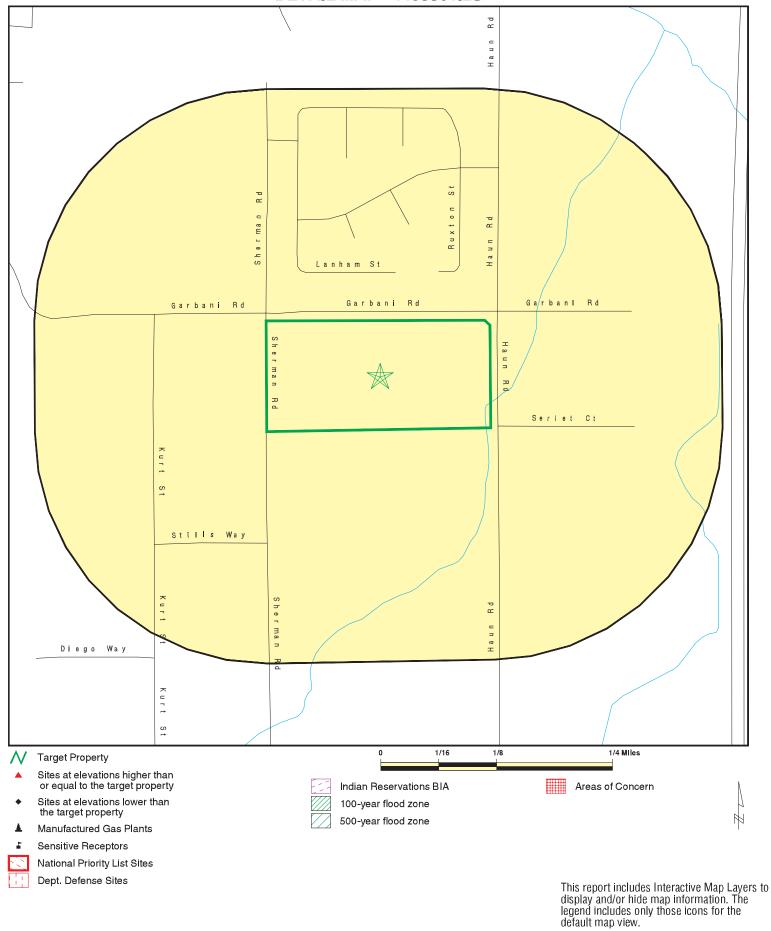
Menifee CA 92584 LAT/LONG: 33.655 / 117.1779 CLIENT: Rainwater Consulting CONTACT: Tim Doyle

INQUIRY #: 4483961.2s

DATE: December 04, 2015 3:27 pm

Copyright © 2015 EDR, Inc. © 2010 Tele Atlas Rel. 07/2009.

DETAIL MAP - 4483961.2S



SITE NAME: Sherman and Garbani Road
ADDRESS: Garbani Road
Menifee CA 92584
LAT/LONG: 33.655 / 117.1779

CLIENT: Rainwater Consulting
CONTACT: Tim Doyle
INQUIRY #: 4483961.2s
DATE: December 04, 2015 3:31 pm

Database	Search Distance (Miles)	Target Property	< 1/8	1/8 - 1/4	1/4 - 1/2	1/2 - 1	> 1	Total Plotted	
STANDARD ENVIRONMEN	TAL RECORDS								
Federal NPL site list									
NPL Proposed NPL NPL LIENS	1.000 1.000 TP		0 0 NR	0 0 NR	0 0 NR	0 0 NR	NR NR NR	0 0 0	
Federal Delisted NPL sit	e list								
Delisted NPL	1.000		0	0	0	0	NR	0	
Federal CERCLIS list									
FEDERAL FACILITY CERCLIS	0.500 0.500		0 0	0 0	0 0	NR NR	NR NR	0 0	
Federal CERCLIS NFRA	P site List								
CERCLIS-NFRAP	0.500		0	0	0	NR	NR	0	
Federal RCRA CORRACTS facilities list									
CORRACTS	1.000		0	0	0	0	NR	0	
Federal RCRA non-COR	RACTS TSD fa	acilities list							
RCRA-TSDF	0.500		0	0	0	NR	NR	0	
Federal RCRA generators list									
RCRA-LQG RCRA-SQG RCRA-CESQG	0.250 0.250 0.250		0 0 0	0 0 0	NR NR NR	NR NR NR	NR NR NR	0 0 0	
Federal institutional controls / engineering controls registries									
LUCIS US ENG CONTROLS US INST CONTROL	0.500 0.500 0.500		0 0 0	0 0 0	0 0 0	NR NR NR	NR NR NR	0 0 0	
Federal ERNS list									
ERNS	TP		NR	NR	NR	NR	NR	0	
State- and tribal - equiva	alent NPL								
RESPONSE	1.000		0	0	0	0	NR	0	
State- and tribal - equivalent CERCLIS									
ENVIROSTOR	1.000		0	0	0	0	NR	0	
State and tribal landfill and/or solid waste disposal site lists									
SWF/LF	0.500		0	0	0	NR	NR	0	
State and tribal leaking	storage tank l	ists							
LUST	0.500		0	0	2	NR	NR	2	

Database	Search Distance (Miles)	Target Property	< 1/8	1/8 - 1/4	1/4 - 1/2	1/2 - 1	<u>> 1</u>	Total Plotted	
INDIAN LUST SLIC	0.500 0.500		0 0	0 0	0 0	NR NR	NR NR	0 0	
State and tribal registere	d storage tar	ık lists							
FEMA UST UST AST INDIAN UST	0.250 0.250 0.250 0.250		0 0 0 0	0 0 0 0	NR NR NR NR	NR NR NR NR	NR NR NR NR	0 0 0 0	
State and tribal voluntary	cleanup site	es							
VCP INDIAN VCP	0.500 0.500		0	0 0	0 0	NR NR	NR NR	0 0	
State and tribal Brownfie	lds sites								
BROWNFIELDS	0.500		0	0	0	NR	NR	0	
ADDITIONAL ENVIRONMENTAL RECORDS									
Local Brownfield lists									
US BROWNFIELDS	0.500		0	0	0	NR	NR	0	
Local Lists of Landfill / S Waste Disposal Sites	olid								
WMUDS/SWAT SWRCY HAULERS INDIAN ODI ODI DEBRIS REGION 9	0.500 0.500 TP 0.500 0.500 0.500		0 0 NR 0 0	0 0 NR 0 0	0 0 NR 0 0	NR NR NR NR NR	NR NR NR NR NR NR	0 0 0 0 0	
Local Lists of Hazardous waste / Contaminated Sites									
US HIST CDL HIST Cal-Sites SCH CDL Toxic Pits US CDL	TP 1.000 0.250 TP 1.000 TP		NR 0 0 NR 0 NR	NR 0 0 NR 0 NR	NR 0 NR NR 0 NR	NR 0 NR NR 0 NR	NR NR NR NR NR	0 0 0 0 0	
Local Lists of Registered Storage Tanks									
SWEEPS UST HIST UST CA FID UST	0.250 0.250 0.250		0 0 0	0 0 0	NR NR NR	NR NR NR	NR NR NR	0 0 0	
Local Land Records									
LIENS LIENS 2 DEED	TP TP 0.500		NR NR 0	NR NR 0	NR NR 0	NR NR NR	NR NR NR	0 0 0	
Records of Emergency R	elease Repo	rts							
HMIRS	TP		NR	NR	NR	NR	NR	0	

Database	Search Distance (Miles)	Target Property	< 1/8	1/8 - 1/4	1/4 - 1/2	<u>1/2 - 1</u>	> 1	Total Plotted
CHMIRS	TP		NR	NR	NR	NR	NR	0
LDS MCS	TP TP		NR NR	NR NR	NR NR	NR NR	NR NR	0 0
SPILLS 90	TP		NR	NR	NR	NR	NR	0
Other Ascertainable Red								Ü
RCRA NonGen / NLR	0.250		0	0	NR	NR	NR	0
FUDS	1.000		0	0	0	0	NR	0
DOD	1.000		0	Ö	Ö	Ö	NR	0
SCRD DRYCLEANERS	0.500		Ö	Ö	Ö	NR	NR	Ö
US FIN ASSUR	TP		NR	NR	NR	NR	NR	0
EPA WATCH LIST	TP		NR	NR	NR	NR	NR	0
2020 COR ACTION	0.250		0	0	NR	NR	NR	0
TSCA	TP		NR	NR	NR	NR	NR	0
TRIS	TP		NR	NR	NR	NR	NR	0
SSTS ROD	TP 1.000		NR 0	NR 0	NR 0	NR 0	NR NR	0 0
RMP	TP		NR	NR	NR	NR	NR	0
RAATS	TP		NR	NR	NR	NR	NR	0
PRP	TP		NR	NR	NR	NR	NR	ŏ
PADS	TP		NR	NR	NR	NR	NR	Ō
ICIS	TP		NR	NR	NR	NR	NR	0
FTTS	TP		NR	NR	NR	NR	NR	0
MLTS	TP		NR	NR	NR	NR	NR	0
COAL ASH DOE	TP		NR	NR	NR	NR	NR	0
COAL ASH EPA	0.500		0	0	0	NR	NR	0
PCB TRANSFORMER	TP TP		NR NR	NR NR	NR NR	NR NR	NR NR	0 0
RADINFO HIST FTTS	TP		NR NR	NR NR	NR NR	NR NR	NR NR	0
DOT OPS	TP		NR	NR	NR	NR	NR	0
CONSENT	1.000		0	0	0	0	NR	0
INDIAN RESERV	1.000		Ő	Ö	Ö	Ö	NR	Ö
UMTRA	0.500		0	0	0	NR	NR	0
LEAD SMELTERS	TP		NR	NR	NR	NR	NR	0
US AIRS	TP		NR	NR	NR	NR	NR	0
US MINES	0.250		0	0	NR	NR	NR	0
FINDS	TP		NR	NR	NR	NR	NR	0
CA BOND EXP. PLAN	1.000		0	0	0	0	NR	0
Cortese CUPA Listings	0.500 0.250		0 0	0 0	0 NR	NR NR	NR NR	0 0
DRYCLEANERS	0.250		0	0	NR NR	NR	NR	0
EMI	TP		NR	NR	NR	NR	NR	0
ENF	TP		NR	NR	NR	NR	NR	Ö
Financial Assurance	TP		NR	NR	NR	NR	NR	0
HAZNET	TP		NR	NR	NR	NR	NR	0
HIST CORTESE	0.500		0	0	1	NR	NR	1
HWP	1.000		0	0	0	0	NR	0
HWT	0.250		0	0	NR	NR	NR	0
MINES	TP		NR	NR	NR	NR	NR	0
MWMP	0.250 TP		0 ND	0 ND	NR NB	NR NB	NR NB	0
NPDES	17		NR	NR	NR	NR	NR	0

Database	Search Distance (Miles)	Target Property	< 1/8	1/8 - 1/4	1/4 - 1/2	1/2 - 1	> 1	Total Plotted	
PEST LIC	TP		NR	NR	NR	NR	NR	0	
PROC	0.500		0	0	0	NR	NR	0	
Notify 65	1.000		0	0	0	0	NR	0	
UIC	TP		NR	NR	NR	NR	NR	0	
WASTEWATER PITS	0.500		0	0	0	NR	NR	0	
WDS	TP		NR	NR	NR	NR	NR	0	
WIP	0.250		0	0	NR	NR	NR	0	
EDR HIGH RISK HISTORIC	AL RECORDS								
EDR Exclusive Records	;								
EDR MGP	1.000		0	0	0	0	NR	0	
EDR Hist Auto	0.125		0	NR	NR	NR	NR	0	
EDR Hist Cleaner	0.125		0	NR	NR	NR	NR	0	
EDR RECOVERED GOVERNMENT ARCHIVES									
Exclusive Recovered G	ovt. Archives								
RGA LF	TP		NR	NR	NR	NR	NR	0	
RGA LUST	TP		NR	NR	NR	NR	NR	0	
- Totals		0	0	0	3	0	0	3	

NOTES:

TP = Target Property

NR = Not Requested at this Search Distance

Sites may be listed in more than one database

Map ID MAP FINDINGS

Direction Distance

Elevation Site Database(s) EPA ID Number

A1 GTE-MURRIETA PLANT YARD LUST S103821084
SSE 32477 HAUN RD N/A

SSE 32477 HAUN RD 1/4-1/2 MURRIETA, CA

0.344 mi.

Actual:

1499 ft.

1818 ft. Site 1 of 2 in cluster A

Relative: LUST: Reg

 Region:
 STATE

 Global Id:
 T0606500529

 Latitude:
 33.6496887109401

 Longitude:
 -117.176332543655

 Case Type:
 LUST Cleanup Site

Status: Completed - Case Closed Status Date: 11/30/1999

Lead Agency: RIVERSIDE COUNTY LOP

Case Worker: SCB

Local Agency: RIVERSIDE COUNTY LOP

RB Case Number: 083303193T LOC Case Number: 971216

File Location: Local Agency Warehouse

Potential Media Affect: Aquifer used for drinking water supply

Potential Contaminants of Concern: Gasoline
Site History: Not reported

Click here to access the California GeoTracker records for this facility:

Contact:

Global Id: T0606500529

Contact Type: Local Agency Caseworker
Contact Name: SHARON BOLTINGHOUSE
Organization Name: RIVERSIDE COUNTY LOP
Address: 3880 LEMON ST SUITE 200

City: RIVERSIDE

Email: sbolting@rivcocha.org

Phone Number: 9519558980

Global Id: T0606500529

Contact Type: Regional Board Caseworker
Contact Name: NANCY OLSON-MARTIN

Organization Name: SANTA ANA RWQCB (REGION 8)
Address: 3737 MAIN STREET, SUITE 500

City: RIVERSIDE

Email: nolson-martin@waterboards.ca.gov

Phone Number: Not reported

Status History:

Global Id: T0606500529

Status: Completed - Case Closed

Status Date: 11/30/1999

Global Id: T0606500529

Status: Open - Case Begin Date

Status Date: 11/18/1997

Global Id: T0606500529

Status: Open - Site Assessment

Status Date: 12/04/1997

Global Id: T0606500529

EDR ID Number

Map ID MAP FINDINGS

Direction Distance

Elevation Site Database(s) EPA ID Number

GTE-MURRIETA PLANT YARD (Continued)

S103821084

EDR ID Number

Status: Open - Site Assessment

Status Date: 05/14/1998

Regulatory Activities:

 Global Id:
 T0606500529

 Action Type:
 ENFORCEMENT

 Date:
 05/07/1998

 Action:
 Meeting

 Global Id:
 T0606500529

 Action Type:
 ENFORCEMENT

 Date:
 08/20/1998

 Action:
 File review

 Global Id:
 T0606500529

 Action Type:
 ENFORCEMENT

 Date:
 11/30/1999

Action: Closure/No Further Action Letter - #RCDEH113099

 Global Id:
 T0606500529

 Action Type:
 ENFORCEMENT

 Date:
 03/05/1998

 Action:
 * No Action

 Global Id:
 T0606500529

 Action Type:
 ENFORCEMENT

 Date:
 03/16/1998

Action: Notice of Responsibility

 Global Id:
 T0606500529

 Action Type:
 ENFORCEMENT

 Date:
 11/29/1999

Action: File review - #RCDEH Upload Site File 5/15/2016

 Global Id:
 T0606500529

 Action Type:
 RESPONSE

 Date:
 08/20/1998

Action: Soil and Water Investigation Report

 Global Id:
 T0606500529

 Action Type:
 RESPONSE

 Date:
 03/05/1998

Action: Tank Removal Report / UST Sampling Report

 Global Id:
 T0606500529

 Action Type:
 RESPONSE

 Date:
 12/04/1997

Action: Unauthorized Release Form

 Global Id:
 T0606500529

 Action Type:
 Other

 Date:
 11/18/1997

 Action:
 Leak Discovery

 Global Id:
 T0606500529

 Action Type:
 REMEDIATION

 Date:
 06/24/1997

MAP FINDINGS Map ID

Direction Distance

EDR ID Number Elevation Site Database(s) **EPA ID Number**

GTE-MURRIETA PLANT YARD (Continued)

S103821084

N/A

Action: Excavation

T0606500529 Global Id: Other Action Type: Date: 12/04/1997 Action: Leak Reported

Global Id: T0606500529 Action Type: **ENFORCEMENT** Date: 07/13/1999

Technical Correspondence / Assistance / Other Action:

RIVERSIDE CO. LUST:

RIVERSIDE Region: Facility ID: 971216 Employee: Malloy Site Closed: Yes

Case Type: Drinking Water Aquifer affected Facility Status: closed/action completed

Casetype Decode: An Aquifer used for Drinking Water supply has been contaminated.

Fstatus Decode: Closed/Action completed

A2 GTE MURRIETA PLANT YARD LUST S101590033 **SWEEPS UST**

SSE **32477 HAUN RD** 1/4-1/2 MURRIETA, CA 92362 0.344 mi.

CA FID UST HIST CORTESE

Site 2 of 2 in cluster A 1818 ft.

LUST REG 8: Relative:

Region: 8 Higher

County: Riverside Actual: Santa Ana Region Regional Board: 1499 ft. Facility Status: Case Closed

Case Number: 083303193T Local Case Num: Not reported Soil only Case Type: Substance: Gasoline Qty Leaked: Not reported

Abate Method: Excavate and Dispose - remove contaminated soil and dispose in

9/22/1997

approved site Cross Street: Not reported

CLOS Enf Type: Not reported Funding: How Discovered: Not reported How Stopped: Not reported Leak Cause: Not reported Leak Source: Not reported T0606500529 Global ID: How Stopped Date: Not reported 7/10/1998 Enter Date: Date Confirmation of Leak Began: Not reported Date Preliminary Assessment Began: Not reported Discover Date: 11/18/1997 **Enforcement Date:** Not reported Close Date: 7/14/1999

Date Prelim Assessment Workplan Submitted:

MAP FINDINGS Map ID

Direction Distance Elevation

Site Database(s) **EPA ID Number**

GTE MURRIETA PLANT YARD (Continued)

S101590033

EDR ID Number

Date Pollution Characterization Began: Not reported Date Remediation Plan Submitted: Not reported Date Remedial Action Underway: Not reported Date Post Remedial Action Monitoring: Not reported 7/10/1998 Enter Date: **GW Qualifies:** Not reported Soil Qualifies: Not reported Operator: Not reported Facility Contact: Not reported Interim: Not reported Oversite Program: LUST Latitude: 33.553886 -117.213921 Longitude: MTBE Date: Not reported Max MTBE GW: Not reported

MTBE Concentration:

Not reported Max MTBE Soil:

MTBE Fuel:

MTBE Tested: MTBE Detected. Site tested for MTBE & MTBE detected

MTBE Class:

Staff: NOM Staff Initials: UNK Lead Agency: Local Agency

Local Agency: 33000L

TEMECULA VALLEY (9-5 Hydr Basin #:

Beneficial: Not reported Priority: Not reported Cleanup Fund Id: Not reported Work Suspended: Not reported

TANKS REMOVED. Summary:

SWEEPS UST:

Status: Active Comp Number: 67035

Number:

Board Of Equalization: 44-018497 10-29-92 Referral Date: Action Date: 10-29-92 Created Date: 02-16-89 Owner Tank Id: 000126

SWRCB Tank Id: 33-000-067035-000001

Tank Status: Capacity: 12000 Active Date: 10-29-92 Tank Use: M.V. FUEL

STG:

REG UNLEADED Content:

Number Of Tanks:

Status: Active Comp Number: 67035 Number:

Board Of Equalization: 44-018497 Referral Date: 10-29-92 Action Date: 10-29-92 Created Date: 02-16-89 000126 Owner Tank Id:

Map ID MAP FINDINGS

Direction Distance

Elevation Site Database(s) EPA ID Number

GTE MURRIETA PLANT YARD (Continued)

SWRCB Tank Id: 33-000-067035-000002

Not reported

Tank Status: A
Capacity: 12000
Active Date: 10-29-92
Tank Use: M.V. FUEL
STG: P
Content: DIESEL

Status: Active Comp Number: 67035 Number: 1

Number Of Tanks:

 Board Of Equalization:
 44-018497

 Referral Date:
 10-29-92

 Action Date:
 10-29-92

 Created Date:
 02-16-89

 Owner Tank Id:
 000126

SWRCB Tank Id: 33-000-067035-000003

Tank Status: A
Capacity: 500
Active Date: 10-29-92
Tank Use: OIL
STG: W

Content: WASTE OIL Number Of Tanks: Not reported

Status: Active Comp Number: 67035 Number: 1

 Board Of Equalization:
 44-018497

 Referral Date:
 10-29-92

 Action Date:
 10-29-92

 Created Date:
 02-16-89

 Owner Tank Id:
 000126

SWRCB Tank Id: 33-000-067035-000004

Tank Status: A
Capacity: 350
Active Date: 10-29-92
Tank Use: HAZARDOUS

STG: P

Content: ANTI-FREEZE Number Of Tanks: Not reported

Status: Active Comp Number: 67035 Number: 1

 Board Of Equalization:
 44-018497

 Referral Date:
 10-29-92

 Action Date:
 10-29-92

 Created Date:
 02-16-89

 Owner Tank Id:
 000126

SWRCB Tank Id: 33-000-067035-000005

Tank Status: A
Capacity: 350
Active Date: 10-29-92
Tank Use: CHEMICAL

STG: F

S101590033

EDR ID Number

Map ID MAP FINDINGS

Direction Distance Elevation

EDR ID Number Site Database(s) **EPA ID Number**

GTE MURRIETA PLANT YARD (Continued)

S101590033

Content: SAFETY CLEAN Number Of Tanks: Not reported

Status: Active Comp Number: 67035 Number:

Board Of Equalization: 44-018497 Referral Date: 10-29-92 Action Date: 10-29-92 Created Date: 02-16-89 000126 Owner Tank Id:

SWRCB Tank Id: 33-000-067035-000006

33002644

Tank Status: Α Capacity: 350 10-29-92 Active Date: UNKNOWN Tank Use: STG:

Not reported Content:

Number Of Tanks: Not reported

CA FID UST: Facility ID:

Regulated By: **UTNKA** Regulated ID: Not reported Not reported Cortese Code: Not reported SIC Code: Facility Phone: 7146276261 Mail To: Not reported P O BOX 725 Mailing Address: Mailing Address 2: Not reported Mailing City,St,Zip: MURRIETA 92362 Contact: Not reported Not reported Contact Phone: Not reported **DUNs Number:** Not reported NPDES Number: EPA ID: Not reported Comments: Not reported Status: Active

HIST CORTESE:

CORTESE Region: Facility County Code: 33 **LTNKA** Reg By: 083303193T Reg Id:

Count: 0 records. ORPHAN SUMMARY

City EDR ID Site Name Site Address Zip Database(s)

NO SITES FOUND

To maintain currency of the following federal and state databases, EDR contacts the appropriate governmental agency on a monthly or quarterly basis, as required.

Number of Days to Update: Provides confirmation that EDR is reporting records that have been updated within 90 days from the date the government agency made the information available to the public.

STANDARD ENVIRONMENTAL RECORDS

Federal NPL site list

NPL: National Priority List

National Priorities List (Superfund). The NPL is a subset of CERCLIS and identifies over 1,200 sites for priority cleanup under the Superfund Program. NPL sites may encompass relatively large areas. As such, EDR provides polygon coverage for over 1,000 NPL site boundaries produced by EPA's Environmental Photographic Interpretation Center (EPIC) and regional EPA offices.

Date of Government Version: 03/26/2015 Source: EPA
Date Data Arrived at EDR: 04/08/2015 Telephone: N/A

Number of Days to Update: 75 Next Scheduled EDR Contact: 01/18/2016
Data Release Frequency: Quarterly

NPL Site Boundaries

Sources

EPA's Environmental Photographic Interpretation Center (EPIC)

Telephone: 202-564-7333

EPA Region 1 EPA Region 6

Telephone 617-918-1143 Telephone: 214-655-6659

EPA Region 3 EPA Region 7

Telephone 215-814-5418 Telephone: 913-551-7247

EPA Region 4 EPA Region 8

Telephone 404-562-8033 Telephone: 303-312-6774

EPA Region 5 EPA Region 9

Telephone 312-886-6686 Telephone: 415-947-4246

EPA Region 10

Telephone 206-553-8665

Proposed NPL: Proposed National Priority List Sites

A site that has been proposed for listing on the National Priorities List through the issuance of a proposed rule in the Federal Register. EPA then accepts public comments on the site, responds to the comments, and places on the NPL those sites that continue to meet the requirements for listing.

Date of Government Version: 03/26/2015 Source: EPA
Date Data Arrived at EDR: 04/08/2015 Telephone: N/A

Number of Days to Update: 75 Next Scheduled EDR Contact: 01/18/2016
Data Release Frequency: Quarterly

NPL LIENS: Federal Superfund Liens

Federal Superfund Liens. Under the authority granted the USEPA by CERCLA of 1980, the USEPA has the authority to file liens against real property in order to recover remedial action expenditures or when the property owner received notification of potential liability. USEPA compiles a listing of filed notices of Superfund Liens.

Date of Government Version: 10/15/1991 Date Data Arrived at EDR: 02/02/1994 Date Made Active in Reports: 03/30/1994

Number of Days to Update: 56

Source: EPA Telephone: 202-564-4267 Last EDR Contact: 08/15/2011

Next Scheduled EDR Contact: 11/28/2011 Data Release Frequency: No Update Planned

Federal Delisted NPL site list

Delisted NPL: National Priority List Deletions

The National Oil and Hazardous Substances Pollution Contingency Plan (NCP) establishes the criteria that the EPA uses to delete sites from the NPL. In accordance with 40 CFR 300.425.(e), sites may be deleted from the NPL where no further response is appropriate.

Date of Government Version: 03/26/2015 Date Data Arrived at EDR: 04/08/2015 Date Made Active in Reports: 06/22/2015

Number of Days to Update: 75

Source: EPA Telephone: N/A

Last EDR Contact: 11/07/2015

Next Scheduled EDR Contact: 01/18/2016 Data Release Frequency: Quarterly

Federal CERCLIS list

FEDERAL FACILITY: Federal Facility Site Information listing

A listing of National Priority List (NPL) and Base Realignment and Closure (BRAC) sites found in the Comprehensive Environmental Response, Compensation and Liability Information System (CERCLIS) Database where EPA Federal Facilities Restoration and Reuse Office is involved in cleanup activities.

Date of Government Version: 03/26/2015 Date Data Arrived at EDR: 04/08/2015 Date Made Active in Reports: 06/11/2015

Number of Days to Update: 64

Source: Environmental Protection Agency

Telephone: 703-603-8704 Last EDR Contact: 10/09/2015

Next Scheduled EDR Contact: 01/18/2016 Data Release Frequency: Varies

CERCLIS: Comprehensive Environmental Response, Compensation, and Liability Information System

CERCLIS contains data on potentially hazardous waste sites that have been reported to the USEPA by states, municipalities, private companies and private persons, pursuant to Section 103 of the Comprehensive Environmental Response, Compensation, and Liability Act (CERCLA). CERCLIS contains sites which are either proposed to or on the National Priorities List (NPL) and sites which are in the screening and assessment phase for possible inclusion on the NPL.

Date of Government Version: 10/25/2013 Date Data Arrived at EDR: 11/11/2013 Date Made Active in Reports: 02/13/2014

Number of Days to Update: 94

Source: EPA Telephone: 703-412-9810 Last EDR Contact: 11/23/2015

Next Scheduled EDR Contact: 03/07/2016 Data Release Frequency: Quarterly

Federal CERCLIS NFRAP site List

CERCLIS-NFRAP: CERCLIS No Further Remedial Action Planned

Archived sites are sites that have been removed and archived from the inventory of CERCLIS sites. Archived status indicates that, to the best of EPA's knowledge, assessment at a site has been completed and that EPA has determined no further steps will be taken to list this site on the National Priorities List (NPL), unless information indicates this decision was not appropriate or other considerations require a recommendation for listing at a later time. This decision does not necessarily mean that there is no hazard associated with a given site; it only means that, based upon available information, the location is not judged to be a potential NPL site.

Date of Government Version: 10/25/2013 Date Data Arrived at EDR: 11/11/2013 Date Made Active in Reports: 02/13/2014

Number of Days to Update: 94

Source: EPA Telephone: 703-412-9810 Last EDR Contact: 11/23/2015

Next Scheduled EDR Contact: 03/07/2016
Data Release Frequency: Quarterly

Federal RCRA CORRACTS facilities list

CORRACTS: Corrective Action Report

CORRACTS identifies hazardous waste handlers with RCRA corrective action activity.

Date of Government Version: 06/09/2015 Date Data Arrived at EDR: 06/26/2015 Date Made Active in Reports: 09/16/2015

Number of Days to Update: 82

Source: EPA

Telephone: 800-424-9346 Last EDR Contact: 09/29/2015

Next Scheduled EDR Contact: 01/11/2016 Data Release Frequency: Quarterly

Federal RCRA non-CORRACTS TSD facilities list

RCRA-TSDF: RCRA - Treatment, Storage and Disposal

RCRAInfo is EPA's comprehensive information system, providing access to data supporting the Resource Conservation and Recovery Act (RCRA) of 1976 and the Hazardous and Solid Waste Amendments (HSWA) of 1984. The database includes selective information on sites which generate, transport, store, treat and/or dispose of hazardous waste as defined by the Resource Conservation and Recovery Act (RCRA). Transporters are individuals or entities that move hazardous waste from the generator offsite to a facility that can recycle, treat, store, or dispose of the waste. TSDFs treat, store, or dispose of the waste.

Date of Government Version: 06/09/2015 Date Data Arrived at EDR: 06/26/2015 Date Made Active in Reports: 09/16/2015

Number of Days to Update: 82

Source: Environmental Protection Agency

Telephone: (415) 495-8895 Last EDR Contact: 09/29/2015

Next Scheduled EDR Contact: 01/11/2016 Data Release Frequency: Quarterly

Federal RCRA generators list

RCRA-LQG: RCRA - Large Quantity Generators

RCRAInfo is EPA's comprehensive information system, providing access to data supporting the Resource Conservation and Recovery Act (RCRA) of 1976 and the Hazardous and Solid Waste Amendments (HSWA) of 1984. The database includes selective information on sites which generate, transport, store, treat and/or dispose of hazardous waste as defined by the Resource Conservation and Recovery Act (RCRA). Large quantity generators (LQGs) generate over 1,000 kilograms (kg) of hazardous waste, or over 1 kg of acutely hazardous waste per month.

Date of Government Version: 06/09/2015 Date Data Arrived at EDR: 06/26/2015 Date Made Active in Reports: 09/16/2015

Number of Days to Update: 82

Source: Environmental Protection Agency

Telephone: (415) 495-8895 Last EDR Contact: 09/29/2015

Next Scheduled EDR Contact: 01/11/2016 Data Release Frequency: Quarterly

RCRA-SQG: RCRA - Small Quantity Generators

RCRAInfo is EPA's comprehensive information system, providing access to data supporting the Resource Conservation and Recovery Act (RCRA) of 1976 and the Hazardous and Solid Waste Amendments (HSWA) of 1984. The database includes selective information on sites which generate, transport, store, treat and/or dispose of hazardous waste as defined by the Resource Conservation and Recovery Act (RCRA). Small quantity generators (SQGs) generate between 100 kg and 1,000 kg of hazardous waste per month.

Date of Government Version: 06/09/2015 Date Data Arrived at EDR: 06/26/2015 Date Made Active in Reports: 09/16/2015

Number of Days to Update: 82

Source: Environmental Protection Agency

Telephone: (415) 495-8895 Last EDR Contact: 09/29/2015

Next Scheduled EDR Contact: 01/11/2016 Data Release Frequency: Quarterly

RCRA-CESQG: RCRA - Conditionally Exempt Small Quantity Generators

RCRAInfo is EPA's comprehensive information system, providing access to data supporting the Resource Conservation and Recovery Act (RCRA) of 1976 and the Hazardous and Solid Waste Amendments (HSWA) of 1984. The database includes selective information on sites which generate, transport, store, treat and/or dispose of hazardous waste as defined by the Resource Conservation and Recovery Act (RCRA). Conditionally exempt small quantity generators (CESQGs) generate less than 100 kg of hazardous waste, or less than 1 kg of acutely hazardous waste per month.

Date of Government Version: 06/09/2015 Date Data Arrived at EDR: 06/26/2015 Date Made Active in Reports: 09/16/2015

Number of Days to Update: 82

Source: Environmental Protection Agency

Telephone: (415) 495-8895 Last EDR Contact: 09/29/2015

Next Scheduled EDR Contact: 01/11/2016 Data Release Frequency: Varies

Federal institutional controls / engineering controls registries

LUCIS: Land Use Control Information System

LUCIS contains records of land use control information pertaining to the former Navy Base Realignment and Closure properties.

Date of Government Version: 05/28/2015 Date Data Arrived at EDR: 05/29/2015 Date Made Active in Reports: 06/11/2015

Number of Days to Update: 13

Source: Department of the Navy Telephone: 843-820-7326 Last EDR Contact: 11/13/2015

Next Scheduled EDR Contact: 02/29/2016 Data Release Frequency: Varies

US ENG CONTROLS: Engineering Controls Sites List

A listing of sites with engineering controls in place. Engineering controls include various forms of caps, building foundations, liners, and treatment methods to create pathway elimination for regulated substances to enter environmental media or effect human health.

Date of Government Version: 09/10/2015 Date Data Arrived at EDR: 09/11/2015 Date Made Active in Reports: 11/03/2015

Number of Days to Update: 53

Source: Environmental Protection Agency

Telephone: 703-603-0695 Last EDR Contact: 11/24/2015

Next Scheduled EDR Contact: 03/14/2016 Data Release Frequency: Varies

US INST CONTROL: Sites with Institutional Controls

A listing of sites with institutional controls in place. Institutional controls include administrative measures, such as groundwater use restrictions, construction restrictions, property use restrictions, and post remediation care requirements intended to prevent exposure to contaminants remaining on site. Deed restrictions are generally required as part of the institutional controls.

Date of Government Version: 09/10/2015 Date Data Arrived at EDR: 09/11/2015 Date Made Active in Reports: 11/03/2015

Number of Days to Update: 53

Source: Environmental Protection Agency

Telephone: 703-603-0695 Last EDR Contact: 11/24/2015

Next Scheduled EDR Contact: 03/14/2016 Data Release Frequency: Varies

Federal ERNS list

ERNS: Emergency Response Notification System

Emergency Response Notification System. ERNS records and stores information on reported releases of oil and hazardous substances.

Date of Government Version: 06/22/2015 Date Data Arrived at EDR: 06/26/2015 Date Made Active in Reports: 09/16/2015

Number of Days to Update: 82

Source: National Response Center, United States Coast Guard

Telephone: 202-267-2180 Last EDR Contact: 09/29/2015

Next Scheduled EDR Contact: 01/11/2016 Data Release Frequency: Annually

State- and tribal - equivalent NPL

RESPONSE: State Response Sites

Identifies confirmed release sites where DTSC is involved in remediation, either in a lead or oversight capacity.

These confirmed release sites are generally high-priority and high potential risk.

Date of Government Version: 08/03/2015 Date Data Arrived at EDR: 08/04/2015 Date Made Active in Reports: 09/03/2015

Number of Days to Update: 30

Source: Department of Toxic Substances Control

Telephone: 916-323-3400 Last EDR Contact: 11/07/2015

Next Scheduled EDR Contact: 02/15/2016 Data Release Frequency: Quarterly

State- and tribal - equivalent CERCLIS

ENVIROSTOR: EnviroStor Database

The Department of Toxic Substances Control's (DTSC's) Site Mitigation and Brownfields Reuse Program's (SMBRP's) EnviroStor database identifes sites that have known contamination or sites for which there may be reasons to investigate further. The database includes the following site types: Federal Superfund sites (National Priorities List (NPL)); State Response, including Military Facilities and State Superfund; Voluntary Cleanup; and School sites. EnviroStor provides similar information to the information that was available in CalSites, and provides additional site information, including, but not limited to, identification of formerly-contaminated properties that have been released for reuse, properties where environmental deed restrictions have been recorded to prevent inappropriate land uses, and risk characterization information that is used to assess potential impacts to public health and the environment at contaminated sites.

Date of Government Version: 08/03/2015 Date Data Arrived at EDR: 08/04/2015 Date Made Active in Reports: 09/03/2015

Number of Days to Update: 30

Source: Department of Toxic Substances Control

Telephone: 916-323-3400 Last EDR Contact: 11/07/2015

Next Scheduled EDR Contact: 02/15/2016 Data Release Frequency: Quarterly

State and tribal landfill and/or solid waste disposal site lists

SWF/LF (SWIS): Solid Waste Information System

Active, Closed and Inactive Landfills. SWF/LF records typically contain an inventory of solid waste disposal facilities or landfills. These may be active or inactive facilities or open dumps that failed to meet RCRA Section 4004 criteria for solid waste landfills or disposal sites.

Date of Government Version: 08/17/2015 Date Data Arrived at EDR: 08/18/2015 Date Made Active in Reports: 09/03/2015

Number of Days to Update: 16

Source: Department of Resources Recycling and Recovery

Telephone: 916-341-6320 Last EDR Contact: 11/18/2015

Next Scheduled EDR Contact: 02/29/2016 Data Release Frequency: Quarterly

State and tribal leaking storage tank lists

LUST REG 1: Active Toxic Site Investigation

Del Norte, Humboldt, Lake, Mendocino, Modoc, Siskiyou, Sonoma, Trinity counties. For more current information, please refer to the State Water Resources Control Board's LUST database.

Date of Government Version: 02/01/2001 Date Data Arrived at EDR: 02/28/2001 Date Made Active in Reports: 03/29/2001

Number of Days to Update: 29

Source: California Regional Water Quality Control Board North Coast (1)

Telephone: 707-570-3769 Last EDR Contact: 08/01/2011

Next Scheduled EDR Contact: 11/14/2011
Data Release Frequency: No Update Planned

LUST REG 9: Leaking Underground Storage Tank Report

Orange, Riverside, San Diego counties. For more current information, please refer to the State Water Resources Control Board's LUST database.

Date of Government Version: 03/01/2001 Date Data Arrived at EDR: 04/23/2001 Date Made Active in Reports: 05/21/2001

Number of Days to Update: 28

Source: California Regional Water Quality Control Board San Diego Region (9)

Telephone: 858-637-5595 Last EDR Contact: 09/26/2011

Next Scheduled EDR Contact: 01/09/2012 Data Release Frequency: No Update Planned

LUST: Geotracker's Leaking Underground Fuel Tank Report

Leaking Underground Storage Tank Incident Reports. LUST records contain an inventory of reported leaking underground storage tank incidents. Not all states maintain these records, and the information stored varies by state. For more information on a particular leaking underground storage tank sites, please contact the appropriate regulatory agency.

Date of Government Version: 10/21/2015 Date Data Arrived at EDR: 10/22/2015 Date Made Active in Reports: 11/05/2015

Number of Days to Update: 14

Source: State Water Resources Control Board Telephone: see region list

Last EDR Contact: 10/22/2015

Next Scheduled EDR Contact: 12/28/2015 Data Release Frequency: Quarterly

LUST REG 7: Leaking Underground Storage Tank Case Listing

Leaking Underground Storage Tank locations. Imperial, Riverside, San Diego, Santa Barbara counties.

Date of Government Version: 02/26/2004 Date Data Arrived at EDR: 02/26/2004 Date Made Active in Reports: 03/24/2004

Number of Days to Update: 27

Source: California Regional Water Quality Control Board Colorado River Basin Region (7)

Telephone: 760-776-8943 Last EDR Contact: 08/01/2011

Next Scheduled EDR Contact: 11/14/2011 Data Release Frequency: No Update Planned

LUST REG 6V: Leaking Underground Storage Tank Case Listing

Leaking Underground Storage Tank locations. Inyo, Kern, Los Angeles, Mono, San Bernardino counties.

Date of Government Version: 06/07/2005 Date Data Arrived at EDR: 06/07/2005 Date Made Active in Reports: 06/29/2005

Number of Days to Update: 22

Source: California Regional Water Quality Control Board Victorville Branch Office (6)

Telephone: 760-241-7365 Last EDR Contact: 09/12/2011

Next Scheduled EDR Contact: 12/26/2011 Data Release Frequency: No Update Planned

LUST REG 6L: Leaking Underground Storage Tank Case Listing

For more current information, please refer to the State Water Resources Control Board's LUST database.

Date of Government Version: 09/09/2003 Date Data Arrived at EDR: 09/10/2003 Date Made Active in Reports: 10/07/2003

Number of Days to Update: 27

Source: California Regional Water Quality Control Board Lahontan Region (6)

Telephone: 530-542-5572 Last EDR Contact: 09/12/2011

Next Scheduled EDR Contact: 12/26/2011 Data Release Frequency: No Update Planned

LUST REG 5: Leaking Underground Storage Tank Database

Leaking Underground Storage Tank locations. Alameda, Alpine, Amador, Butte, Colusa, Contra Costa, Calveras, El Dorado, Fresno, Glenn, Kern, Kings, Lake, Lassen, Madera, Mariposa, Merced, Modoc, Napa, Nevada, Placer, Plumas, Sacramento, San Joaquin, Shasta, Solano, Stanislaus, Sutter, Tehama, Tulare, Tuolumne, Yolo, Yuba counties.

Date of Government Version: 07/01/2008 Date Data Arrived at EDR: 07/22/2008 Date Made Active in Reports: 07/31/2008

Number of Days to Update: 9

Source: California Regional Water Quality Control Board Central Valley Region (5)

Telephone: 916-464-4834 Last EDR Contact: 07/01/2011

Next Scheduled EDR Contact: 10/17/2011 Data Release Frequency: No Update Planned

LUST REG 4: Underground Storage Tank Leak List

Los Angeles, Ventura counties. For more current information, please refer to the State Water Resources Control Board's LUST database.

Date of Government Version: 09/07/2004 Date Data Arrived at EDR: 09/07/2004 Date Made Active in Reports: 10/12/2004

Number of Days to Update: 35

Source: California Regional Water Quality Control Board Los Angeles Region (4)

Telephone: 213-576-6710 Last EDR Contact: 09/06/2011

Next Scheduled EDR Contact: 12/19/2011 Data Release Frequency: No Update Planned

LUST REG 3: Leaking Underground Storage Tank Database

Leaking Underground Storage Tank locations. Monterey, San Benito, San Luis Obispo, Santa Barbara, Santa Cruz counties.

Date of Government Version: 05/19/2003 Date Data Arrived at EDR: 05/19/2003 Date Made Active in Reports: 06/02/2003

Number of Days to Update: 14

Source: California Regional Water Quality Control Board Central Coast Region (3)

Telephone: 805-542-4786 Last EDR Contact: 07/18/2011

Next Scheduled EDR Contact: 10/31/2011 Data Release Frequency: No Update Planned

LUST REG 2: Fuel Leak List

Leaking Underground Storage Tank locations. Alameda, Contra Costa, Marin, Napa, San Francisco, San Mateo, Santa Clara, Solano, Sonoma counties.

Date of Government Version: 09/30/2004 Date Data Arrived at EDR: 10/20/2004 Date Made Active in Reports: 11/19/2004

Number of Days to Update: 30

Source: California Regional Water Quality Control Board San Francisco Bay Region (2)

Telephone: 510-622-2433 Last EDR Contact: 09/19/2011

Next Scheduled EDR Contact: 01/02/2012 Data Release Frequency: Quarterly

LUST REG 8: Leaking Underground Storage Tanks

California Regional Water Quality Control Board Santa Ana Region (8). For more current information, please refer to the State Water Resources Control Board's LUST database.

Date of Government Version: 02/14/2005 Date Data Arrived at EDR: 02/15/2005 Date Made Active in Reports: 03/28/2005

Number of Days to Update: 41

Source: California Regional Water Quality Control Board Santa Ana Region (8)

Telephone: 909-782-4496 Last EDR Contact: 08/15/2011

Next Scheduled EDR Contact: 11/28/2011 Data Release Frequency: Varies

INDIAN LUST R7: Leaking Underground Storage Tanks on Indian Land

LUSTs on Indian land in Iowa, Kansas, and Nebraska

Date of Government Version: 03/30/2015 Date Data Arrived at EDR: 04/28/2015 Date Made Active in Reports: 06/22/2015

Number of Days to Update: 55

Source: EPA Region 7 Telephone: 913-551-7003 Last EDR Contact: 10/08/2015

Next Scheduled EDR Contact: 02/08/2016 Data Release Frequency: Varies

INDIAN LUST R10: Leaking Underground Storage Tanks on Indian Land LUSTs on Indian land in Alaska, Idaho, Oregon and Washington.

Date of Government Version: 07/21/2015 Date Data Arrived at EDR: 07/29/2015 Date Made Active in Reports: 10/13/2015

Number of Days to Update: 76

Source: EPA Region 10 Telephone: 206-553-2857 Last EDR Contact: 10/26/2015

Next Scheduled EDR Contact: 02/08/2016 Data Release Frequency: Quarterly

INDIAN LUST R6: Leaking Underground Storage Tanks on Indian Land

LUSTs on Indian land in New Mexico and Oklahoma.

Date of Government Version: 05/13/2015 Date Data Arrived at EDR: 08/03/2015 Date Made Active in Reports: 10/13/2015

Number of Days to Update: 71

Source: EPA Region 6 Telephone: 214-665-6597 Last EDR Contact: 10/26/2015

Next Scheduled EDR Contact: 02/08/2016 Data Release Frequency: Varies

INDIAN LUST R5: Leaking Underground Storage Tanks on Indian Land

Leaking underground storage tanks located on Indian Land in Michigan, Minnesota and Wisconsin.

Date of Government Version: 07/28/2015 Date Data Arrived at EDR: 08/07/2015 Date Made Active in Reports: 10/13/2015

Number of Days to Update: 67

Source: EPA, Region 5 Telephone: 312-886-7439 Last EDR Contact: 10/26/2015

Next Scheduled EDR Contact: 02/08/2016 Data Release Frequency: Varies

INDIAN LUST R9: Leaking Underground Storage Tanks on Indian Land LUSTs on Indian land in Arizona, California, New Mexico and Nevada

Date of Government Version: 01/08/2015 Date Data Arrived at EDR: 01/08/2015 Date Made Active in Reports: 02/09/2015

Number of Days to Update: 32

Source: Environmental Protection Agency Telephone: 415-972-3372 Last EDR Contact: 10/30/2015

Next Scheduled EDR Contact: 02/08/2016
Data Release Frequency: Quarterly

INDIAN LUST R8: Leaking Underground Storage Tanks on Indian Land

LUSTs on Indian land in Colorado, Montana, North Dakota, South Dakota, Utah and Wyoming.

Date of Government Version: 04/30/2015 Date Data Arrived at EDR: 05/05/2015 Date Made Active in Reports: 06/22/2015

Number of Days to Update: 48

Source: EPA Region 8 Telephone: 303-312-6271 Last EDR Contact: 10/08/2015

Next Scheduled EDR Contact: 02/08/2016 Data Release Frequency: Quarterly

INDIAN LUST R4: Leaking Underground Storage Tanks on Indian Land LUSTs on Indian land in Florida, Mississippi and North Carolina.

Date of Government Version: 07/30/2015 Date Data Arrived at EDR: 08/07/2015 Date Made Active in Reports: 10/13/2015

Number of Days to Update: 67

Source: EPA Region 4 Telephone: 404-562-8677 Last EDR Contact: 10/26/2015

Next Scheduled EDR Contact: 02/08/2016 Data Release Frequency: Semi-Annually

INDIAN LUST R1: Leaking Underground Storage Tanks on Indian Land
A listing of leaking underground storage tank locations on Indian Land.

Date of Government Version: 02/03/2015 Date Data Arrived at EDR: 04/30/2015 Date Made Active in Reports: 06/22/2015

Number of Days to Update: 53

Source: EPA Region 1 Telephone: 617-918-1313 Last EDR Contact: 10/27/2015

Next Scheduled EDR Contact: 02/08/2016 Data Release Frequency: Varies

SLIC: Statewide SLIC Cases

The SLIC (Spills, Leaks, Investigations and Cleanup) program is designed to protect and restore water quality from spills, leaks, and similar discharges.

from spills, leaks, and similar discharges.

Date of Government Version: 10/21/2015 Date Data Arrived at EDR: 10/22/2015 Date Made Active in Reports: 11/06/2015

Number of Days to Update: 15

Source: State Water Resources Control Board

Telephone: 866-480-1028 Last EDR Contact: 10/22/2015

Next Scheduled EDR Contact: 12/28/2015 Data Release Frequency: Varies

SLIC REG 1: Active Toxic Site Investigations

The SLIC (Spills, Leaks, Investigations and Cleanup) program is designed to protect and restore water quality

from spills, leaks, and similar discharges.

Date of Government Version: 04/03/2003 Date Data Arrived at EDR: 04/07/2003 Date Made Active in Reports: 04/25/2003

Number of Days to Update: 18

Source: California Regional Water Quality Control Board, North Coast Region (1)

Telephone: 707-576-2220 Last EDR Contact: 08/01/2011

Next Scheduled EDR Contact: 11/14/2011 Data Release Frequency: No Update Planned

SLIC REG 2: Spills, Leaks, Investigation & Cleanup Cost Recovery Listing

The SLIC (Spills, Leaks, Investigations and Cleanup) program is designed to protect and restore water quality

from spills, leaks, and similar discharges.

Date of Government Version: 09/30/2004 Date Data Arrived at EDR: 10/20/2004 Date Made Active in Reports: 11/19/2004

Number of Days to Update: 30

Source: Regional Water Quality Control Board San Francisco Bay Region (2)

Telephone: 510-286-0457 Last EDR Contact: 09/19/2011

Next Scheduled EDR Contact: 01/02/2012 Data Release Frequency: Quarterly

SLIC REG 3: Spills, Leaks, Investigation & Cleanup Cost Recovery Listing

The SLIC (Spills, Leaks, Investigations and Cleanup) program is designed to protect and restore water quality from spills, leaks, and similar discharges.

Date of Government Version: 05/18/2006 Date Data Arrived at EDR: 05/18/2006 Date Made Active in Reports: 06/15/2006

Number of Days to Update: 28

Source: California Regional Water Quality Control Board Central Coast Region (3)

Telephone: 805-549-3147 Last EDR Contact: 07/18/2011

Next Scheduled EDR Contact: 10/31/2011 Data Release Frequency: Semi-Annually

SLIC REG 4: Spills, Leaks, Investigation & Cleanup Cost Recovery Listing

The SLIC (Spills, Leaks, Investigations and Cleanup) program is designed to protect and restore water quality

from spills, leaks, and similar discharges.

Date of Government Version: 11/17/2004 Date Data Arrived at EDR: 11/18/2004 Date Made Active in Reports: 01/04/2005

Number of Days to Update: 47

Source: Region Water Quality Control Board Los Angeles Region (4)

Telephone: 213-576-6600 Last EDR Contact: 07/01/2011

Next Scheduled EDR Contact: 10/17/2011

Data Release Frequency: Varies

SLIC REG 5: Spills, Leaks, Investigation & Cleanup Cost Recovery Listing

The SLIC (Spills, Leaks, Investigations and Cleanup) program is designed to protect and restore water quality

from spills, leaks, and similar discharges.

Date of Government Version: 04/01/2005 Date Data Arrived at EDR: 04/05/2005 Date Made Active in Reports: 04/21/2005

Number of Days to Update: 16

Source: Regional Water Quality Control Board Central Valley Region (5)

Telephone: 916-464-3291 Last EDR Contact: 09/12/2011

Next Scheduled EDR Contact: 12/26/2011 Data Release Frequency: Semi-Annually

SLIC REG 6V: Spills, Leaks, Investigation & Cleanup Cost Recovery Listing

The SLIC (Spills, Leaks, Investigations and Cleanup) program is designed to protect and restore water quality

from spills, leaks, and similar discharges.

Date of Government Version: 05/24/2005 Date Data Arrived at EDR: 05/25/2005 Date Made Active in Reports: 06/16/2005

Number of Days to Update: 22

Source: Regional Water Quality Control Board, Victorville Branch

Telephone: 619-241-6583 Last EDR Contact: 08/15/2011

Next Scheduled EDR Contact: 11/28/2011 Data Release Frequency: Semi-Annually

SLIC REG 6L: SLIC Sites

The SLIC (Spills, Leaks, Investigations and Cleanup) program is designed to protect and restore water quality

from spills, leaks, and similar discharges.

Date of Government Version: 09/07/2004 Date Data Arrived at EDR: 09/07/2004 Date Made Active in Reports: 10/12/2004

Number of Days to Update: 35

Source: California Regional Water Quality Control Board, Lahontan Region

Telephone: 530-542-5574 Last EDR Contact: 08/15/2011

Next Scheduled EDR Contact: 11/28/2011
Data Release Frequency: No Update Planned

SLIC REG 7: SLIC List

The SLIC (Spills, Leaks, Investigations and Cleanup) program is designed to protect and restore water quality

from spills, leaks, and similar discharges.

Date of Government Version: 11/24/2004 Date Data Arrived at EDR: 11/29/2004 Date Made Active in Reports: 01/04/2005

Number of Days to Update: 36

Source: California Regional Quality Control Board, Colorado River Basin Region

Telephone: 760-346-7491 Last EDR Contact: 08/01/2011

Next Scheduled EDR Contact: 11/14/2011 Data Release Frequency: No Update Planned

SLIC REG 8: Spills, Leaks, Investigation & Cleanup Cost Recovery Listing

The SLIC (Spills, Leaks, Investigations and Cleanup) program is designed to protect and restore water quality

from spills, leaks, and similar discharges.

Date of Government Version: 04/03/2008 Date Data Arrived at EDR: 04/03/2008 Date Made Active in Reports: 04/14/2008

Number of Days to Update: 11

Source: California Region Water Quality Control Board Santa Ana Region (8)

Telephone: 951-782-3298 Last EDR Contact: 09/12/2011

Next Scheduled EDR Contact: 12/26/2011 Data Release Frequency: Semi-Annually

SLIC REG 9: Spills, Leaks, Investigation & Cleanup Cost Recovery Listing

The SLIC (Spills, Leaks, Investigations and Cleanup) program is designed to protect and restore water quality

from spills, leaks, and similar discharges.

Date of Government Version: 09/10/2007 Date Data Arrived at EDR: 09/11/2007 Date Made Active in Reports: 09/28/2007

Number of Days to Update: 17

Source: California Regional Water Quality Control Board San Diego Region (9)

Telephone: 858-467-2980 Last EDR Contact: 08/08/2011

Next Scheduled EDR Contact: 11/21/2011 Data Release Frequency: Annually

State and tribal registered storage tank lists

FEMA UST: Underground Storage Tank Listing

A listing of all FEMA owned underground storage tanks.

Date of Government Version: 01/01/2010
Date Data Arrived at EDR: 02/16/2010
Date Made Active in Reports: 04/12/2010

Number of Days to Update: 55

Source: FEMA

Telephone: 202-646-5797 Last EDR Contact: 10/08/2015

Next Scheduled EDR Contact: 01/25/2016 Data Release Frequency: Varies

UST: Active UST Facilities

Active UST facilities gathered from the local regulatory agencies

Date of Government Version: 10/21/2015 Date Data Arrived at EDR: 10/22/2015 Date Made Active in Reports: 11/19/2015

Number of Days to Update: 28

Source: SWRCB Telephone: 916-341-5851 Last EDR Contact: 10/22/2015

Next Scheduled EDR Contact: 12/28/2015 Data Release Frequency: Semi-Annually

AST: Aboveground Petroleum Storage Tank Facilities

A listing of aboveground storage tank petroleum storage tank locations.

Date of Government Version: 08/01/2009 Date Data Arrived at EDR: 09/10/2009 Date Made Active in Reports: 10/01/2009

Number of Days to Update: 21

Source: California Environmental Protection Agency

Telephone: 916-327-5092 Last EDR Contact: 09/28/2015

Next Scheduled EDR Contact: 01/11/2016 Data Release Frequency: Quarterly

INDIAN UST R8: Underground Storage Tanks on Indian Land

The Indian Underground Storage Tank (UST) database provides information about underground storage tanks on Indian land in EPA Region 8 (Colorado, Montana, North Dakota, South Dakota, Utah, Wyoming and 27 Tribal Nations).

Date of Government Version: 07/28/2015 Date Data Arrived at EDR: 08/14/2015 Date Made Active in Reports: 10/13/2015

Number of Days to Update: 60

Source: EPA Region 8 Telephone: 303-312-6137 Last EDR Contact: 07/22/2015

Next Scheduled EDR Contact: 02/08/2016 Data Release Frequency: Quarterly

INDIAN UST R6: Underground Storage Tanks on Indian Land

The Indian Underground Storage Tank (UST) database provides information about underground storage tanks on Indian land in EPA Region 6 (Louisiana, Arkansas, Oklahoma, New Mexico, Texas and 65 Tribes).

Date of Government Version: 05/13/2015 Date Data Arrived at EDR: 08/03/2015 Date Made Active in Reports: 10/13/2015

Number of Days to Update: 71

Source: EPA Region 6 Telephone: 214-665-7591 Last EDR Contact: 10/26/2015

Next Scheduled EDR Contact: 02/08/2016 Data Release Frequency: Semi-Annually

INDIAN UST R4: Underground Storage Tanks on Indian Land

The Indian Underground Storage Tank (UST) database provides information about underground storage tanks on Indian land in EPA Region 4 (Alabama, Florida, Georgia, Kentucky, Mississippi, North Carolina, South Carolina, Tennessee and Tribal Nations)

Date of Government Version: 07/30/2015 Date Data Arrived at EDR: 08/07/2015 Date Made Active in Reports: 10/13/2015

Number of Days to Update: 67

Source: EPA Region 4 Telephone: 404-562-9424 Last EDR Contact: 10/26/2015

Next Scheduled EDR Contact: 02/08/2016 Data Release Frequency: Semi-Annually

INDIAN UST R7: Underground Storage Tanks on Indian Land

The Indian Underground Storage Tank (UST) database provides information about underground storage tanks on Indian land in EPA Region 7 (Iowa, Kansas, Missouri, Nebraska, and 9 Tribal Nations).

Date of Government Version: 09/23/2014 Date Data Arrived at EDR: 11/25/2014 Date Made Active in Reports: 01/29/2015

Number of Days to Update: 65

Source: EPA Region 7 Telephone: 913-551-7003 Last EDR Contact: 10/26/2015

Next Scheduled EDR Contact: 02/08/2016 Data Release Frequency: Varies

INDIAN UST R5: Underground Storage Tanks on Indian Land

The Indian Underground Storage Tank (UST) database provides information about underground storage tanks on Indian land in EPA Region 5 (Michigan, Minnesota and Wisconsin and Tribal Nations).

Date of Government Version: 07/28/2015 Date Data Arrived at EDR: 08/07/2015 Date Made Active in Reports: 10/13/2015

Number of Days to Update: 67

Source: EPA Region 5 Telephone: 312-886-6136 Last EDR Contact: 10/26/2015

Next Scheduled EDR Contact: 02/08/2016 Data Release Frequency: Varies

INDIAN UST R1: Underground Storage Tanks on Indian Land

The Indian Underground Storage Tank (UST) database provides information about underground storage tanks on Indian land in EPA Region 1 (Connecticut, Maine, Massachusetts, New Hampshire, Rhode Island, Vermont and ten Tribal Nations).

Date of Government Version: 02/03/2015 Date Data Arrived at EDR: 04/30/2015 Date Made Active in Reports: 06/22/2015

Number of Days to Update: 53

Source: EPA, Region 1 Telephone: 617-918-1313 Last EDR Contact: 10/27/2015

Next Scheduled EDR Contact: 02/08/2016 Data Release Frequency: Varies

INDIAN UST R10: Underground Storage Tanks on Indian Land

The Indian Underground Storage Tank (UST) database provides information about underground storage tanks on Indian land in EPA Region 10 (Alaska, Idaho, Oregon, Washington, and Tribal Nations).

Date of Government Version: 07/21/2015 Date Data Arrived at EDR: 07/29/2015 Date Made Active in Reports: 10/13/2015

Number of Days to Update: 76

Source: EPA Region 10 Telephone: 206-553-2857 Last EDR Contact: 10/26/2015

Next Scheduled EDR Contact: 02/08/2016 Data Release Frequency: Quarterly

INDIAN UST R9: Underground Storage Tanks on Indian Land

The Indian Underground Storage Tank (UST) database provides information about underground storage tanks on Indian land in EPA Region 9 (Arizona, California, Hawaii, Nevada, the Pacific Islands, and Tribal Nations).

Date of Government Version: 12/14/2014 Date Data Arrived at EDR: 02/13/2015 Date Made Active in Reports: 03/13/2015

Number of Days to Update: 28

Source: EPA Region 9 Telephone: 415-972-3368 Last EDR Contact: 10/30/2015

Next Scheduled EDR Contact: 02/09/2016 Data Release Frequency: Quarterly

State and tribal voluntary cleanup sites

VCP: Voluntary Cleanup Program Properties

Contains low threat level properties with either confirmed or unconfirmed releases and the project proponents have request that DTSC oversee investigation and/or cleanup activities and have agreed to provide coverage for DTSC's costs.

Date of Government Version: 08/03/2015 Date Data Arrived at EDR: 08/04/2015 Date Made Active in Reports: 09/03/2015

Number of Days to Update: 30

Source: Department of Toxic Substances Control

Telephone: 916-323-3400 Last EDR Contact: 11/07/2015

Next Scheduled EDR Contact: 02/15/2016 Data Release Frequency: Quarterly

INDIAN VCP R1: Voluntary Cleanup Priority Listing

A listing of voluntary cleanup priority sites located on Indian Land located in Region 1.

Date of Government Version: 09/29/2014 Date Data Arrived at EDR: 10/01/2014 Date Made Active in Reports: 11/06/2014

Number of Days to Update: 36

Source: EPA, Region 1 Telephone: 617-918-1102 Last EDR Contact: 09/29/2015

Next Scheduled EDR Contact: 01/11/2016 Data Release Frequency: Varies

INDIAN VCP R7: Voluntary Cleanup Priority Lisitng

A listing of voluntary cleanup priority sites located on Indian Land located in Region 7.

Date of Government Version: 03/20/2008 Date Data Arrived at EDR: 04/22/2008 Date Made Active in Reports: 05/19/2008

Number of Days to Update: 27

Source: EPA, Region 7 Telephone: 913-551-7365 Last EDR Contact: 04/20/2009

Next Scheduled EDR Contact: 07/20/2009 Data Release Frequency: Varies

State and tribal Brownfields sites

BROWNFIELDS: Considered Brownfieds Sites Listing

A listing of sites the SWRCB considers to be Brownfields since these are sites have come to them through the MOA Process.

Date of Government Version: 06/25/2015 Date Data Arrived at EDR: 09/08/2015 Date Made Active in Reports: 10/12/2015

Number of Days to Update: 34

Source: State Water Resources Control Board

Telephone: 916-323-7905 Last EDR Contact: 09/08/2015

Next Scheduled EDR Contact: 12/21/2015 Data Release Frequency: Varies

ADDITIONAL ENVIRONMENTAL RECORDS

Local Brownfield lists

US BROWNFIELDS: A Listing of Brownfields Sites

Brownfields are real property, the expansion, redevelopment, or reuse of which may be complicated by the presence or potential presence of a hazardous substance, pollutant, or contaminant. Cleaning up and reinvesting in these properties takes development pressures off of undeveloped, open land, and both improves and protects the environment. Assessment, Cleanup and Redevelopment Exchange System (ACRES) stores information reported by EPA Brownfields grant recipients on brownfields properties assessed or cleaned up with grant funding as well as information on Targeted Brownfields Assessments performed by EPA Regions. A listing of ACRES Brownfield sites is obtained from Cleanups in My Community. Cleanups in My Community provides information on Brownfields properties for which information is reported back to EPA, as well as areas served by Brownfields grant programs.

Date of Government Version: 06/22/2015 Date Data Arrived at EDR: 06/24/2015 Date Made Active in Reports: 09/02/2015

Number of Days to Update: 70

Source: Environmental Protection Agency

Telephone: 202-566-2777 Last EDR Contact: 09/23/2015

Next Scheduled EDR Contact: 01/04/2016 Data Release Frequency: Semi-Annually

Local Lists of Landfill / Solid Waste Disposal Sites

WMUDS/SWAT: Waste Management Unit Database

Waste Management Unit Database System. WMUDS is used by the State Water Resources Control Board staff and the Regional Water Quality Control Boards for program tracking and inventory of waste management units. WMUDS is composed of the following databases: Facility Information, Scheduled Inspections Information, Waste Management Unit Information, SWAT Program Information, SWAT Report Summary Information, SWAT Report Summary Data, Chapter 15 (formerly Subchapter 15) Information, Chapter 15 Monitoring Parameters, TPCA Program Information, RCRA Program Information, Closure Information, and Interested Parties Information.

Date of Government Version: 04/01/2000
Date Data Arrived at EDR: 04/10/2000
Date Made Active in Reports: 05/10/2000

Number of Days to Update: 30

Source: State Water Resources Control Board

Telephone: 916-227-4448 Last EDR Contact: 11/09/2015

Next Scheduled EDR Contact: 02/22/2016
Data Release Frequency: No Update Planned

SWRCY: Recycler Database

A listing of recycling facilities in California.

Date of Government Version: 09/14/2015 Date Data Arrived at EDR: 09/15/2015 Date Made Active in Reports: 10/14/2015

Number of Days to Update: 29

Source: Department of Conservation Telephone: 916-323-3836 Last EDR Contact: 09/15/2015

Next Scheduled EDR Contact: 12/28/2015 Data Release Frequency: Quarterly

HAULERS: Registered Waste Tire Haulers Listing A listing of registered waste tire haulers.

Date of Government Version: 09/21/2015 Date Data Arrived at EDR: 09/22/2015 Date Made Active in Reports: 11/05/2015

Number of Days to Update: 44

Source: Integrated Waste Management Board

Telephone: 916-341-6422 Last EDR Contact: 11/13/2015

Next Scheduled EDR Contact: 02/29/2016 Data Release Frequency: Varies

INDIAN ODI: Report on the Status of Open Dumps on Indian Lands

Location of open dumps on Indian land.

Date of Government Version: 12/31/1998 Date Data Arrived at EDR: 12/03/2007 Date Made Active in Reports: 01/24/2008

Number of Days to Update: 52

Source: Environmental Protection Agency

Telephone: 703-308-8245 Last EDR Contact: 11/06/2015

Next Scheduled EDR Contact: 02/15/2016 Data Release Frequency: Varies

ODI: Open Dump Inventory

An open dump is defined as a disposal facility that does not comply with one or more of the Part 257 or Part 258 Subtitle D Criteria.

Date of Government Version: 06/30/1985 Date Data Arrived at EDR: 08/09/2004 Date Made Active in Reports: 09/17/2004

Number of Days to Update: 39

Source: Environmental Protection Agency

Telephone: 800-424-9346 Last EDR Contact: 06/09/2004 Next Scheduled EDR Contact: N/A

Data Release Frequency: No Update Planned

DEBRIS REGION 9: Torres Martinez Reservation Illegal Dump Site Locations

A listing of illegal dump sites location on the Torres Martinez Indian Reservation located in eastern Riverside County and northern Imperial County, California.

Date of Government Version: 01/12/2009 Date Data Arrived at EDR: 05/07/2009 Date Made Active in Reports: 09/21/2009

Number of Days to Update: 137

Source: EPA, Region 9 Telephone: 415-947-4219 Last EDR Contact: 10/26/2015

Next Scheduled EDR Contact: 02/08/2016
Data Release Frequency: No Update Planned

Local Lists of Hazardous waste / Contaminated Sites

US HIST CDL: National Clandestine Laboratory Register

A listing of clandestine drug lab locations. The U.S. Department of Justice ("the Department") provides this web site as a public service. It contains addresses of some locations where law enforcement agencies reported they found chemicals or other items that indicated the presence of either clandestine drug laboratories or dumpsites. In most cases, the source of the entries is not the Department, and the Department has not verified the entry and does not guarantee its accuracy. Members of the public must verify the accuracy of all entries by, for example, contacting local law enforcement and local health departments.

Date of Government Version: 08/12/2015 Date Data Arrived at EDR: 09/04/2015 Date Made Active in Reports: 11/03/2015

Number of Days to Update: 60

Source: Drug Enforcement Administration

Telephone: 202-307-1000 Last EDR Contact: 08/31/2015

Next Scheduled EDR Contact: 12/14/2015 Data Release Frequency: No Update Planned

HIST CAL-SITES: Calsites Database

The Calsites database contains potential or confirmed hazardous substance release properties. In 1996, California EPA reevaluated and significantly reduced the number of sites in the Calsites database. No longer updated by the state agency. It has been replaced by ENVIROSTOR.

Date of Government Version: 08/08/2005 Date Data Arrived at EDR: 08/03/2006 Date Made Active in Reports: 08/24/2006

Number of Days to Update: 21

Source: Department of Toxic Substance Control

Telephone: 916-323-3400 Last EDR Contact: 02/23/2009

Next Scheduled EDR Contact: 05/25/2009 Data Release Frequency: No Update Planned

SCH: School Property Evaluation Program

This category contains proposed and existing school sites that are being evaluated by DTSC for possible hazardous materials contamination. In some cases, these properties may be listed in the CalSites category depending on the level of threat to public health and safety or the environment they pose.

Date of Government Version: 08/03/2015 Date Data Arrived at EDR: 08/04/2015 Date Made Active in Reports: 09/03/2015

Number of Days to Update: 30

Source: Department of Toxic Substances Control

Telephone: 916-323-3400 Last EDR Contact: 11/07/2015

Next Scheduled EDR Contact: 02/15/2016
Data Release Frequency: Quarterly

CDL: Clandestine Drug Labs

A listing of drug lab locations. Listing of a location in this database does not indicate that any illegal drug lab materials were or were not present there, and does not constitute a determination that the location either requires or does not require additional cleanup work.

Date of Government Version: 12/31/2014 Date Data Arrived at EDR: 03/10/2015 Date Made Active in Reports: 03/18/2015

Number of Days to Update: 8

Source: Department of Toxic Substances Control

Telephone: 916-255-6504 Last EDR Contact: 10/26/2015

Next Scheduled EDR Contact: 01/25/2016

Data Release Frequency: Varies

TOXIC PITS: Toxic Pits Cleanup Act Sites

Toxic PITS Cleanup Act Sites. TOXIC PITS identifies sites suspected of containing hazardous substances where cleanup has not yet been completed.

Date of Government Version: 07/01/1995 Date Data Arrived at EDR: 08/30/1995 Date Made Active in Reports: 09/26/1995

Number of Days to Update: 27

Source: State Water Resources Control Board

Telephone: 916-227-4364 Last EDR Contact: 01/26/2009

Next Scheduled EDR Contact: 04/27/2009 Data Release Frequency: No Update Planned

US CDL: Clandestine Drug Labs

A listing of clandestine drug lab locations. The U.S. Department of Justice ("the Department") provides this web site as a public service. It contains addresses of some locations where law enforcement agencies reported they found chemicals or other items that indicated the presence of either clandestine drug laboratories or dumpsites. In most cases, the source of the entries is not the Department, and the Department has not verified the entry and does not guarantee its accuracy. Members of the public must verify the accuracy of all entries by, for example, contacting local law enforcement and local health departments.

Date of Government Version: 08/12/2015 Date Data Arrived at EDR: 09/04/2015 Date Made Active in Reports: 11/03/2015

Number of Days to Update: 60

Source: Drug Enforcement Administration

Telephone: 202-307-1000 Last EDR Contact: 11/25/2015

Next Scheduled EDR Contact: 03/14/2016 Data Release Frequency: Quarterly

Local Lists of Registered Storage Tanks

SWEEPS UST: SWEEPS UST Listing

Statewide Environmental Evaluation and Planning System. This underground storage tank listing was updated and maintained by a company contacted by the SWRCB in the early 1990's. The listing is no longer updated or maintained. The local agency is the contact for more information on a site on the SWEEPS list.

Date of Government Version: 06/01/1994 Date Data Arrived at EDR: 07/07/2005 Date Made Active in Reports: 08/11/2005

Number of Days to Update: 35

Source: State Water Resources Control Board

Telephone: N/A

Last EDR Contact: 06/03/2005 Next Scheduled EDR Contact: N/A

Data Release Frequency: No Update Planned

UST MENDOCINO: Mendocino County UST Database

A listing of underground storage tank locations in Mendocino County.

Date of Government Version: 09/23/2009 Date Data Arrived at EDR: 09/23/2009 Date Made Active in Reports: 10/01/2009

Number of Days to Update: 8

Source: Department of Public Health

Telephone: 707-463-4466 Last EDR Contact: 11/23/2015

Next Scheduled EDR Contact: 03/14/2016 Data Release Frequency: Annually

HIST UST: Hazardous Substance Storage Container Database

The Hazardous Substance Storage Container Database is a historical listing of UST sites. Refer to local/county source for current data.

Date of Government Version: 10/15/1990 Date Data Arrived at EDR: 01/25/1991 Date Made Active in Reports: 02/12/1991

Number of Days to Update: 18

Source: State Water Resources Control Board

Telephone: 916-341-5851 Last EDR Contact: 07/26/2001 Next Scheduled EDR Contact: N/A

Data Release Frequency: No Update Planned

CA FID UST: Facility Inventory Database

The Facility Inventory Database (FID) contains a historical listing of active and inactive underground storage tank locations from the State Water Resource Control Board. Refer to local/county source for current data.

Date of Government Version: 10/31/1994 Date Data Arrived at EDR: 09/05/1995 Date Made Active in Reports: 09/29/1995

Number of Days to Update: 24

Source: California Environmental Protection Agency

Telephone: 916-341-5851 Last EDR Contact: 12/28/1998 Next Scheduled EDR Contact: N/A

Data Release Frequency: No Update Planned

Local Land Records

LIENS: Environmental Liens Listing

A listing of property locations with environmental liens for California where DTSC is a lien holder.

Date of Government Version: 09/08/2015 Date Data Arrived at EDR: 09/10/2015 Date Made Active in Reports: 10/12/2015

Number of Days to Update: 32

Source: Department of Toxic Substances Control

Telephone: 916-323-3400 Last EDR Contact: 09/08/2015

Next Scheduled EDR Contact: 12/21/2015 Data Release Frequency: Varies

LIENS 2: CERCLA Lien Information

A Federal CERCLA ('Superfund') lien can exist by operation of law at any site or property at which EPA has spent Superfund monies. These monies are spent to investigate and address releases and threatened releases of contamination. CERCLIS provides information as to the identity of these sites and properties.

Date of Government Version: 02/18/2014 Date Data Arrived at EDR: 03/18/2014 Date Made Active in Reports: 04/24/2014

Number of Days to Update: 37

Source: Environmental Protection Agency

Telephone: 202-564-6023 Last EDR Contact: 10/30/2015

Next Scheduled EDR Contact: 02/08/2016 Data Release Frequency: Varies

DEED: Deed Restriction Listing

Site Mitigation and Brownfields Reuse Program Facility Sites with Deed Restrictions & Hazardous Waste Management Program Facility Sites with Deed / Land Use Restriction. The DTSC Site Mitigation and Brownfields Reuse Program (SMBRP) list includes sites cleaned up under the program's oversight and generally does not include current or former hazardous waste facilities that required a hazardous waste facility permit. The list represents deed restrictions that are active. Some sites have multiple deed restrictions. The DTSC Hazardous Waste Management Program (HWMP) has developed a list of current or former hazardous waste facilities that have a recorded land use restriction at the local county recorder's office. The land use restrictions on this list were required by the DTSC HWMP as a result of the presence of hazardous substances that remain on site after the facility (or part of the facility) has been closed or cleaned up. The types of land use restriction include deed notice, deed restriction, or a land use restriction that binds current and future owners.

Date of Government Version: 09/08/2015 Date Data Arrived at EDR: 09/09/2015 Date Made Active in Reports: 10/13/2015

Number of Days to Update: 34

Source: DTSC and SWRCB Telephone: 916-323-3400 Last EDR Contact: 09/09/2015

Next Scheduled EDR Contact: 12/21/2015 Data Release Frequency: Semi-Annually

Records of Emergency Release Reports

HMIRS: Hazardous Materials Information Reporting System

Hazardous Materials Incident Report System. HMIRS contains hazardous material spill incidents reported to DOT.

Date of Government Version: 06/24/2015 Date Data Arrived at EDR: 06/26/2015 Date Made Active in Reports: 09/02/2015

Number of Days to Update: 68

Source: U.S. Department of Transportation

Telephone: 202-366-4555 Last EDR Contact: 09/29/2015

Next Scheduled EDR Contact: 01/11/2016 Data Release Frequency: Annually

CHMIRS: California Hazardous Material Incident Report System

California Hazardous Material Incident Reporting System. CHMIRS contains information on reported hazardous material incidents (accidental releases or spills).

Date of Government Version: 09/25/2015 Date Data Arrived at EDR: 10/27/2015 Date Made Active in Reports: 11/16/2015

Number of Days to Update: 20

Source: Office of Emergency Services Telephone: 916-845-8400

Last EDR Contact: 10/27/2015

Next Scheduled EDR Contact: 11/09/2015 Data Release Frequency: Varies

LDS: Land Disposal Sites Listing

The Land Disposal program regulates of waste discharge to land for treatment, storage and disposal in waste management

Date of Government Version: 10/21/2015 Date Data Arrived at EDR: 10/22/2015 Date Made Active in Reports: 11/05/2015

Number of Days to Update: 14

Source: State Water Quality Control Board

Telephone: 866-480-1028 Last EDR Contact: 10/22/2015

Next Scheduled EDR Contact: 12/28/2015 Data Release Frequency: Quarterly

MCS: Military Cleanup Sites Listing

The State Water Resources Control Board and nine Regional Water Quality Control Boards partner with the Department of Defense (DoD) through the Defense and State Memorandum of Agreement (DSMOA) to oversee the investigation and remediation of water quality issues at military facilities.

Date of Government Version: 10/21/2015 Date Data Arrived at EDR: 10/22/2015 Date Made Active in Reports: 11/05/2015

Number of Days to Update: 14

Source: State Water Resources Control Board

Telephone: 866-480-1028 Last EDR Contact: 10/22/2015

Next Scheduled EDR Contact: 12/28/2015 Data Release Frequency: Quarterly

SPILLS 90: SPILLS90 data from FirstSearch

Spills 90 includes those spill and release records available exclusively from FirstSearch databases. Typically, they may include chemical, oil and/or hazardous substance spills recorded after 1990. Duplicate records that are already included in EDR incident and release records are not included in Spills 90.

Date of Government Version: 06/06/2012 Date Data Arrived at EDR: 01/03/2013 Date Made Active in Reports: 02/22/2013

Number of Days to Update: 50

Source: FirstSearch Telephone: N/A

Last EDR Contact: 01/03/2013 Next Scheduled EDR Contact: N/A

Data Release Frequency: No Update Planned

Other Ascertainable Records

RCRA NonGen / NLR: RCRA - Non Generators / No Longer Regulated

RCRAInfo is EPA's comprehensive information system, providing access to data supporting the Resource Conservation and Recovery Act (RCRA) of 1976 and the Hazardous and Solid Waste Amendments (HSWA) of 1984. The database includes selective information on sites which generate, transport, store, treat and/or dispose of hazardous waste as defined by the Resource Conservation and Recovery Act (RCRA). Non-Generators do not presently generate hazardous waste.

Date of Government Version: 06/09/2015 Date Data Arrived at EDR: 06/26/2015 Date Made Active in Reports: 09/16/2015

Number of Days to Update: 82

Source: Environmental Protection Agency

Telephone: (415) 495-8895 Last EDR Contact: 09/29/2015

Next Scheduled EDR Contact: 01/11/2016 Data Release Frequency: Varies

FUDS: Formerly Used Defense Sites

The listing includes locations of Formerly Used Defense Sites properties where the US Army Corps of Engineers is actively working or will take necessary cleanup actions.

Date of Government Version: 01/31/2015 Date Data Arrived at EDR: 07/08/2015 Date Made Active in Reports: 10/13/2015

Number of Days to Update: 97

Source: U.S. Army Corps of Engineers

Telephone: 202-528-4285 Last EDR Contact: 09/11/2015

Next Scheduled EDR Contact: 12/21/2015

Data Release Frequency: Varies

DOD: Department of Defense Sites

This data set consists of federally owned or administered lands, administered by the Department of Defense, that have any area equal to or greater than 640 acres of the United States, Puerto Rico, and the U.S. Virgin Islands.

Date of Government Version: 12/31/2005 Date Data Arrived at EDR: 11/10/2006 Date Made Active in Reports: 01/11/2007

Number of Days to Update: 62

Source: USGS Telephone: 888-275-8747

Last EDR Contact: 10/16/2015

Next Scheduled EDR Contact: 01/25/2016 Data Release Frequency: Semi-Annually

FEDLAND: Federal and Indian Lands

Federally and Indian administrated lands of the United States. Lands included are administrated by: Army Corps of Engineers, Bureau of Reclamation, National Wild and Scenic River, National Wildlife Refuge, Public Domain Land, Wilderness, Wilderness Study Area, Wildlife Management Area, Bureau of Indian Affairs, Bureau of Land Management, Department of Justice, Forest Service, Fish and Wildlife Service, National Park Service.

Date of Government Version: 12/31/2005 Date Data Arrived at EDR: 02/06/2006 Date Made Active in Reports: 01/11/2007

Number of Days to Update: 339

Source: U.S. Geological Survey Telephone: 888-275-8747 Last EDR Contact: 10/16/2015

Next Scheduled EDR Contact: 01/25/2016

Data Release Frequency: N/A

SCRD DRYCLEANERS: State Coalition for Remediation of Drycleaners Listing

The State Coalition for Remediation of Drycleaners was established in 1998, with support from the U.S. EPA Office of Superfund Remediation and Technology Innovation. It is comprised of representatives of states with established drycleaner remediation programs. Currently the member states are Alabama, Connecticut, Florida, Illinois, Kansas, Minnesota, Missouri, North Carolina, Oregon, South Carolina, Tennessee, Texas, and Wisconsin.

Date of Government Version: 03/07/2011 Date Data Arrived at EDR: 03/09/2011 Date Made Active in Reports: 05/02/2011

Number of Days to Update: 54

Source: Environmental Protection Agency

Telephone: 615-532-8599 Last EDR Contact: 11/19/2015

Next Scheduled EDR Contact: 02/29/2016 Data Release Frequency: Varies

US FIN ASSUR: Financial Assurance Information

All owners and operators of facilities that treat, store, or dispose of hazardous waste are required to provide proof that they will have sufficient funds to pay for the clean up, closure, and post-closure care of their facilities.

Date of Government Version: 09/01/2015 Date Data Arrived at EDR: 09/03/2015 Date Made Active in Reports: 11/03/2015

Number of Days to Update: 61

Source: Environmental Protection Agency

Telephone: 202-566-1917 Last EDR Contact: 11/13/2015

Next Scheduled EDR Contact: 02/29/2016 Data Release Frequency: Quarterly

EPA WATCH LIST: EPA WATCH LIST

EPA maintains a "Watch List" to facilitate dialogue between EPA, state and local environmental agencies on enforcement matters relating to facilities with alleged violations identified as either significant or high priority. Being on the Watch List does not mean that the facility has actually violated the law only that an investigation by EPA or a state or local environmental agency has led those organizations to allege that an unproven violation has in fact occurred. Being on the Watch List does not represent a higher level of concern regarding the alleged violations that were detected, but instead indicates cases requiring additional dialogue between EPA, state and local agencies - primarily because of the length of time the alleged violation has gone unaddressed or unresolved.

Date of Government Version: 08/30/2013 Date Data Arrived at EDR: 03/21/2014 Date Made Active in Reports: 06/17/2014

Number of Days to Update: 88

Source: Environmental Protection Agency

Telephone: 617-520-3000 Last EDR Contact: 11/10/2015

Next Scheduled EDR Contact: 02/22/2016 Data Release Frequency: Quarterly

2020 COR ACTION: 2020 Corrective Action Program List

The EPA has set ambitious goals for the RCRA Corrective Action program by creating the 2020 Corrective Action Universe. This RCRA cleanup baseline includes facilities expected to need corrective action. The 2020 universe contains a wide variety of sites. Some properties are heavily contaminated while others were contaminated but have since been cleaned up. Still others have not been fully investigated yet, and may require little or no remediation. Inclusion in the 2020 Universe does not necessarily imply failure on the part of a facility to meet its RCRA obligations.

Date of Government Version: 04/22/2013 Date Data Arrived at EDR: 03/03/2015 Date Made Active in Reports: 03/09/2015

Number of Days to Update: 6

Source: Environmental Protection Agency

Telephone: 703-308-4044 Last EDR Contact: 11/13/2015

Next Scheduled EDR Contact: 02/22/2016 Data Release Frequency: Varies

TSCA: Toxic Substances Control Act

Toxic Substances Control Act. TSCA identifies manufacturers and importers of chemical substances included on the TSCA Chemical Substance Inventory list. It includes data on the production volume of these substances by plant site

Date of Government Version: 12/31/2012 Date Data Arrived at EDR: 01/15/2015 Date Made Active in Reports: 01/29/2015

Number of Days to Update: 14

Source: EPA

Telephone: 202-260-5521 Last EDR Contact: 09/25/2015

Next Scheduled EDR Contact: 01/04/2016 Data Release Frequency: Every 4 Years

TRIS: Toxic Chemical Release Inventory System

Toxic Release Inventory System. TRIS identifies facilities which release toxic chemicals to the air, water and land in reportable quantities under SARA Title III Section 313.

Date of Government Version: 12/31/2013 Date Data Arrived at EDR: 02/12/2015 Date Made Active in Reports: 06/02/2015

Number of Days to Update: 110

Source: EPA

Telephone: 202-566-0250 Last EDR Contact: 11/24/2015

Next Scheduled EDR Contact: 03/07/2016 Data Release Frequency: Annually

SSTS: Section 7 Tracking Systems

Section 7 of the Federal Insecticide, Fungicide and Rodenticide Act, as amended (92 Stat. 829) requires all registered pesticide-producing establishments to submit a report to the Environmental Protection Agency by March 1st each year. Each establishment must report the types and amounts of pesticides, active ingredients and devices being produced, and those having been produced and sold or distributed in the past year.

Date of Government Version: 12/31/2009 Date Data Arrived at EDR: 12/10/2010 Date Made Active in Reports: 02/25/2011

Number of Days to Update: 77

Source: EPA

Telephone: 202-564-4203 Last EDR Contact: 10/26/2015

Next Scheduled EDR Contact: 02/08/2016
Data Release Frequency: Annually

ROD: Records Of Decision

Record of Decision. ROD documents mandate a permanent remedy at an NPL (Superfund) site containing technical and health information to aid in the cleanup.

Date of Government Version: 11/25/2013 Date Data Arrived at EDR: 12/12/2013 Date Made Active in Reports: 02/24/2014

Number of Days to Update: 74

Source: EPA

Telephone: 703-416-0223 Last EDR Contact: 09/11/2015

Next Scheduled EDR Contact: 12/21/2015 Data Release Frequency: Annually

RMP: Risk Management Plans

When Congress passed the Clean Air Act Amendments of 1990, it required EPA to publish regulations and guidance for chemical accident prevention at facilities using extremely hazardous substances. The Risk Management Program Rule (RMP Rule) was written to implement Section 112(r) of these amendments. The rule, which built upon existing industry codes and standards, requires companies of all sizes that use certain flammable and toxic substances to develop a Risk Management Program, which includes a(n): Hazard assessment that details the potential effects of an accidental release, an accident history of the last five years, and an evaluation of worst-case and alternative accidental releases; Prevention program that includes safety precautions and maintenance, monitoring, and employee training measures; and Emergency response program that spells out emergency health care, employee training measures and procedures for informing the public and response agencies (e.g the fire department) should an accident occur.

Date of Government Version: 08/01/2015 Date Data Arrived at EDR: 08/26/2015 Date Made Active in Reports: 11/03/2015

Number of Days to Update: 69

Source: Environmental Protection Agency

Telephone: 202-564-8600 Last EDR Contact: 10/26/2015

Next Scheduled EDR Contact: 02/08/2016 Data Release Frequency: Varies

RAATS: RCRA Administrative Action Tracking System

RCRA Administration Action Tracking System. RAATS contains records based on enforcement actions issued under RCRA pertaining to major violators and includes administrative and civil actions brought by the EPA. For administration actions after September 30, 1995, data entry in the RAATS database was discontinued. EPA will retain a copy of the database for historical records. It was necessary to terminate RAATS because a decrease in agency resources made it impossible to continue to update the information contained in the database.

Date of Government Version: 04/17/1995 Date Data Arrived at EDR: 07/03/1995 Date Made Active in Reports: 08/07/1995

Number of Days to Update: 35

Source: EPA

Telephone: 202-564-4104 Last EDR Contact: 06/02/2008

Next Scheduled EDR Contact: 09/01/2008 Data Release Frequency: No Update Planned

PRP: Potentially Responsible Parties

A listing of verified Potentially Responsible Parties

Date of Government Version: 10/25/2013 Date Data Arrived at EDR: 10/17/2014 Date Made Active in Reports: 10/20/2014

Number of Days to Update: 3

Source: EPA

Telephone: 202-564-6023 Last EDR Contact: 11/13/2015

Next Scheduled EDR Contact: 02/22/2016 Data Release Frequency: Quarterly

PADS: PCB Activity Database System

PCB Activity Database. PADS Identifies generators, transporters, commercial storers and/or brokers and disposers of PCB's who are required to notify the EPA of such activities.

Date of Government Version: 07/01/2014 Date Data Arrived at EDR: 10/15/2014 Date Made Active in Reports: 11/17/2014

Number of Days to Update: 33

Source: EPA

Telephone: 202-566-0500 Last EDR Contact: 10/29/2015

Next Scheduled EDR Contact: 01/25/2016 Data Release Frequency: Annually

ICIS: Integrated Compliance Information System

The Integrated Compliance Information System (ICIS) supports the information needs of the national enforcement and compliance program as well as the unique needs of the National Pollutant Discharge Elimination System (NPDES) program.

Date of Government Version: 01/23/2015 Date Data Arrived at EDR: 02/06/2015 Date Made Active in Reports: 03/09/2015

Number of Days to Update: 31

Source: Environmental Protection Agency

Telephone: 202-564-5088 Last EDR Contact: 10/08/2015

Next Scheduled EDR Contact: 01/25/2016 Data Release Frequency: Quarterly

FTTS: FIFRA/ TSCA Tracking System - FIFRA (Federal Insecticide, Fungicide, & Rodenticide Act)/TSCA (Toxic Substances Control Act)

FTTS tracks administrative cases and pesticide enforcement actions and compliance activities related to FIFRA, TSCA and EPCRA (Emergency Planning and Community Right-to-Know Act). To maintain currency, EDR contacts the Agency on a quarterly basis.

Date of Government Version: 04/09/2009 Date Data Arrived at EDR: 04/16/2009 Date Made Active in Reports: 05/11/2009

Number of Days to Update: 25

Source: EPA/Office of Prevention, Pesticides and Toxic Substances

Telephone: 202-566-1667 Last EDR Contact: 11/18/2015

Next Scheduled EDR Contact: 03/07/2016 Data Release Frequency: Quarterly

FTTS INSP: FIFRA/ TSCA Tracking System - FIFRA (Federal Insecticide, Fungicide, & Rodenticide Act)/TSCA (Toxic Substances Control Act)

A listing of FIFRA/TSCA Tracking System (FTTS) inspections and enforcements.

Date of Government Version: 04/09/2009 Date Data Arrived at EDR: 04/16/2009 Date Made Active in Reports: 05/11/2009

Number of Days to Update: 25

Telephone: 202-566-1667 Last EDR Contact: 11/18/2015

Next Scheduled EDR Contact: 03/07/2016 Data Release Frequency: Quarterly

MLTS: Material Licensing Tracking System

MLTS is maintained by the Nuclear Regulatory Commission and contains a list of approximately 8,100 sites which possess or use radioactive materials and which are subject to NRC licensing requirements. To maintain currency, EDR contacts the Agency on a quarterly basis.

Source: EPA

Date of Government Version: 06/26/2015 Date Data Arrived at EDR: 07/10/2015 Date Made Active in Reports: 10/13/2015

Number of Days to Update: 95

Source: Nuclear Regulatory Commission

Telephone: 301-415-7169 Last EDR Contact: 09/03/2015

Next Scheduled EDR Contact: 12/21/2015 Data Release Frequency: Quarterly

COAL ASH DOE: Steam-Electric Plant Operation Data

A listing of power plants that store ash in surface ponds.

Date of Government Version: 12/31/2005 Date Data Arrived at EDR: 08/07/2009 Date Made Active in Reports: 10/22/2009

Number of Days to Update: 76

Source: Department of Energy Telephone: 202-586-8719 Last EDR Contact: 07/13/2015

Next Scheduled EDR Contact: 10/28/2015 Data Release Frequency: Varies

COAL ASH EPA: Coal Combustion Residues Surface Impoundments List

A listing of coal combustion residues surface impoundments with high hazard potential ratings.

Date of Government Version: 07/01/2014 Date Data Arrived at EDR: 09/10/2014 Date Made Active in Reports: 10/20/2014

Number of Days to Update: 40

Source: Environmental Protection Agency

Telephone: N/A

Last EDR Contact: 09/11/2015

Next Scheduled EDR Contact: 12/21/2015 Data Release Frequency: Varies

PCB TRANSFORMER: PCB Transformer Registration Database

The database of PCB transformer registrations that includes all PCB registration submittals.

Date of Government Version: 02/01/2011 Date Data Arrived at EDR: 10/19/2011 Date Made Active in Reports: 01/10/2012

Number of Days to Update: 83

Source: Environmental Protection Agency Telephone: 202-566-0517

Last EDR Contact: 10/29/2015

Next Scheduled EDR Contact: 02/08/2016 Data Release Frequency: Varies

RADINFO: Radiation Information Database

The Radiation Information Database (RADINFO) contains information about facilities that are regulated by U.S. Environmental Protection Agency (EPA) regulations for radiation and radioactivity.

Date of Government Version: 07/07/2015 Date Data Arrived at EDR: 07/09/2015 Date Made Active in Reports: 09/16/2015

Number of Days to Update: 69

Source: Environmental Protection Agency

Telephone: 202-343-9775 Last EDR Contact: 10/07/2015

Next Scheduled EDR Contact: 01/18/2016 Data Release Frequency: Quarterly

HIST FTTS: FIFRA/TSCA Tracking System Administrative Case Listing

A complete administrative case listing from the FIFRA/TSCA Tracking System (FTTS) for all ten EPA regions. The information was obtained from the National Compliance Database (NCDB). NCDB supports the implementation of FIFRA (Federal Insecticide, Fungicide, and Rodenticide Act) and TSCA (Toxic Substances Control Act). Some EPA regions are now closing out records. Because of that, and the fact that some EPA regions are not providing EPA Headquarters with updated records, it was decided to create a HIST FTTS database. It included records that may not be included in the newer FTTS database updates. This database is no longer updated.

Date of Government Version: 10/19/2006 Date Data Arrived at EDR: 03/01/2007 Date Made Active in Reports: 04/10/2007

Number of Days to Update: 40

Source: Environmental Protection Agency

Telephone: 202-564-2501 Last EDR Contact: 12/17/2007

Next Scheduled EDR Contact: 03/17/2008

Data Release Frequency: No Update Planned

HIST FTTS INSP: FIFRA/TSCA Tracking System Inspection & Enforcement Case Listing

A complete inspection and enforcement case listing from the FIFRA/TSCA Tracking System (FTTS) for all ten EPA regions. The information was obtained from the National Compliance Database (NCDB). NCDB supports the implementation of FIFRA (Federal Insecticide, Fungicide, and Rodenticide Act) and TSCA (Toxic Substances Control Act). Some EPA regions are now closing out records. Because of that, and the fact that some EPA regions are not providing EPA Headquarters with updated records, it was decided to create a HIST FTTS database. It included records that may not be included in the newer FTTS database updates. This database is no longer updated.

Date of Government Version: 10/19/2006 Date Data Arrived at EDR: 03/01/2007 Date Made Active in Reports: 04/10/2007

Number of Days to Update: 40

Source: Environmental Protection Agency

Telephone: 202-564-2501 Last EDR Contact: 12/17/2008

Next Scheduled EDR Contact: 03/17/2008 Data Release Frequency: No Update Planned

DOT OPS: Incident and Accident Data

Department of Transporation, Office of Pipeline Safety Incident and Accident data.

Date of Government Version: 07/31/2012 Date Data Arrived at EDR: 08/07/2012 Date Made Active in Reports: 09/18/2012

Number of Days to Update: 42

Source: Department of Transporation, Office of Pipeline Safety

Telephone: 202-366-4595 Last EDR Contact: 11/07/2015

Next Scheduled EDR Contact: 02/15/2016 Data Release Frequency: Varies

CONSENT: Superfund (CERCLA) Consent Decrees

Major legal settlements that establish responsibility and standards for cleanup at NPL (Superfund) sites. Released periodically by United States District Courts after settlement by parties to litigation matters.

Date of Government Version: 12/31/2014 Date Data Arrived at EDR: 04/17/2015 Date Made Active in Reports: 06/02/2015

Number of Days to Update: 46

Source: Department of Justice, Consent Decree Library

Telephone: Varies

Last EDR Contact: 09/28/2015

Next Scheduled EDR Contact: 01/11/2016 Data Release Frequency: Varies

BRS: Biennial Reporting System

The Biennial Reporting System is a national system administered by the EPA that collects data on the generation and management of hazardous waste. BRS captures detailed data from two groups: Large Quantity Generators (LQG) and Treatment, Storage, and Disposal Facilities.

Date of Government Version: 12/31/2013 Date Data Arrived at EDR: 02/24/2015 Date Made Active in Reports: 09/30/2015

Number of Days to Update: 218

Source: EPA/NTIS Telephone: 800-424-9346 Last EDR Contact: 11/24/2015

Next Scheduled EDR Contact: 03/07/2016 Data Release Frequency: Biennially

INDIAN RESERV: Indian Reservations

This map layer portrays Indian administered lands of the United States that have any area equal to or greater than 640 acres.

Date of Government Version: 12/31/2005 Date Data Arrived at EDR: 12/08/2006 Date Made Active in Reports: 01/11/2007

Number of Days to Update: 34

Source: USGS

Telephone: 202-208-3710 Last EDR Contact: 10/16/2015

Next Scheduled EDR Contact: 01/25/2016 Data Release Frequency: Semi-Annually

UMTRA: Uranium Mill Tailings Sites

Uranium ore was mined by private companies for federal government use in national defense programs. When the mills shut down, large piles of the sand-like material (mill tailings) remain after uranium has been extracted from the ore. Levels of human exposure to radioactive materials from the piles are low; however, in some cases tailings were used as construction materials before the potential health hazards of the tailings were recognized.

Date of Government Version: 09/14/2010
Date Data Arrived at EDR: 10/07/2011
Date Made Active in Reports: 03/01/2012

Number of Days to Update: 146

Source: Department of Energy Telephone: 505-845-0011 Last EDR Contact: 11/19/2015

Next Scheduled EDR Contact: 03/07/2016 Data Release Frequency: Varies

LEAD SMELTER 1: Lead Smelter Sites

A listing of former lead smelter site locations.

Date of Government Version: 11/25/2014 Date Data Arrived at EDR: 11/26/2014 Date Made Active in Reports: 01/29/2015

Number of Days to Update: 64

Source: Environmental Protection Agency

Telephone: 703-603-8787 Last EDR Contact: 10/05/2015

Next Scheduled EDR Contact: 01/18/2016 Data Release Frequency: Varies

LEAD SMELTER 2: Lead Smelter Sites

A list of several hundred sites in the U.S. where secondary lead smelting was done from 1931and 1964. These sites may pose a threat to public health through ingestion or inhalation of contaminated soil or dust

Date of Government Version: 04/05/2001 Date Data Arrived at EDR: 10/27/2010 Date Made Active in Reports: 12/02/2010

Number of Days to Update: 36

Source: American Journal of Public Health

Telephone: 703-305-6451 Last EDR Contact: 12/02/2009 Next Scheduled EDR Contact: N/A

Data Release Frequency: No Update Planned

US AIRS (AFS): Aerometric Information Retrieval System Facility Subsystem (AFS)

The database is a sub-system of Aerometric Information Retrieval System (AIRS). AFS contains compliance data on air pollution point sources regulated by the U.S. EPA and/or state and local air regulatory agencies. This information comes from source reports by various stationary sources of air pollution, such as electric power plants, steel mills, factories, and universities, and provides information about the air pollutants they produce. Action, air program, air program pollutant, and general level plant data. It is used to track emissions and compliance data from industrial plants.

Date of Government Version: 07/22/2015 Date Data Arrived at EDR: 07/24/2015 Date Made Active in Reports: 09/02/2015

Number of Days to Update: 40

Source: EPA

Telephone: 202-564-2496 Last EDR Contact: 09/28/2015

Next Scheduled EDR Contact: 01/11/2016 Data Release Frequency: Annually

US AIRS MINOR: Air Facility System Data A listing of minor source facilities.

Date of Government Version: 07/22/2015 Date Data Arrived at EDR: 07/24/2015 Date Made Active in Reports: 09/02/2015

Number of Days to Update: 40

Source: EPA

Telephone: 202-564-2496 Last EDR Contact: 09/28/2015

Next Scheduled EDR Contact: 01/11/2016 Data Release Frequency: Annually

US MINES: Mines Master Index File

Contains all mine identification numbers issued for mines active or opened since 1971. The data also includes violation information.

Date of Government Version: 05/14/2015 Date Data Arrived at EDR: 06/03/2015 Date Made Active in Reports: 09/02/2015

Number of Days to Update: 91

Source: Department of Labor, Mine Safety and Health Administration

Telephone: 303-231-5959 Last EDR Contact: 12/03/2015

Next Scheduled EDR Contact: 03/14/2016 Data Release Frequency: Semi-Annually

US MINES 2: Ferrous and Nonferrous Metal Mines Database Listing

This map layer includes ferrous (ferrous metal mines are facilities that extract ferrous metals, such as iron ore or molybdenum) and nonferrous (Nonferrous metal mines are facilities that extract nonferrous metals, such as gold, silver, copper, zinc, and lead) metal mines in the United States.

Date of Government Version: 12/05/2005 Date Data Arrived at EDR: 02/29/2008 Date Made Active in Reports: 04/18/2008

Number of Days to Update: 49

Source: USGS

Telephone: 703-648-7709 Last EDR Contact: 09/04/2015

Next Scheduled EDR Contact: 12/14/2015 Data Release Frequency: Varies

US MINES 3: Active Mines & Mineral Plants Database Listing

Active Mines and Mineral Processing Plant operations for commodities monitored by the Minerals Information Team of the USGS.

Date of Government Version: 04/14/2011 Date Data Arrived at EDR: 06/08/2011 Date Made Active in Reports: 09/13/2011

Number of Days to Update: 97

Source: USGS

Telephone: 703-648-7709 Last EDR Contact: 09/04/2015

Next Scheduled EDR Contact: 12/14/2015 Data Release Frequency: Varies

FINDS: Facility Index System/Facility Registry System

Facility Index System. FINDS contains both facility information and 'pointers' to other sources that contain more detail. EDR includes the following FINDS databases in this report: PCS (Permit Compliance System), AIRS (Aerometric Information Retrieval System), DOCKET (Enforcement Docket used to manage and track information on civil judicial enforcement cases for all environmental statutes), FURS (Federal Underground Injection Control), C-DOCKET (Criminal Docket System used to track criminal enforcement actions for all environmental statutes), FFIS (Federal Facilities Information System), STATE (State Environmental Laws and Statutes), and PADS (PCB Activity Data System).

Date of Government Version: 07/20/2015 Date Data Arrived at EDR: 09/09/2015 Date Made Active in Reports: 11/03/2015

Number of Days to Update: 55

Source: EPA

Telephone: (415) 947-8000 Last EDR Contact: 09/09/2015

Next Scheduled EDR Contact: 12/21/2015 Data Release Frequency: Quarterly

CA BOND EXP. PLAN: Bond Expenditure Plan

Department of Health Services developed a site-specific expenditure plan as the basis for an appropriation of Hazardous Substance Cleanup Bond Act funds. It is not updated.

Date of Government Version: 01/01/1989 Date Data Arrived at EDR: 07/27/1994 Date Made Active in Reports: 08/02/1994

Number of Days to Update: 6

Source: Department of Health Services

Telephone: 916-255-2118 Last EDR Contact: 05/31/1994 Next Scheduled EDR Contact: N/A

Data Release Frequency: No Update Planned

CORTESE: "Cortese" Hazardous Waste & Substances Sites List

The sites for the list are designated by the State Water Resource Control Board (LUST), the Integrated Waste Board (SWF/LS), and the Department of Toxic Substances Control (Cal-Sites).

Date of Government Version: 09/28/2015 Date Data Arrived at EDR: 09/29/2015 Date Made Active in Reports: 11/05/2015

Number of Days to Update: 37

Source: CAL EPA/Office of Emergency Information

Telephone: 916-323-3400 Last EDR Contact: 09/29/2015

Next Scheduled EDR Contact: 01/11/2016 Data Release Frequency: Quarterly

DRYCLEANERS: Cleaner Facilities

A list of drycleaner related facilities that have EPA ID numbers. These are facilities with certain SIC codes: power laundries, family and commercial; garment pressing and cleaner's agents; linen supply; coin-operated laundries and cleaning; drycleaning plants, except rugs; carpet and upholster cleaning; industrial launderers; laundry and garment services.

Date of Government Version: 08/10/2015 Date Data Arrived at EDR: 08/27/2015 Date Made Active in Reports: 10/01/2015

Number of Days to Update: 35

Source: Department of Toxic Substance Control

Telephone: 916-327-4498 Last EDR Contact: 09/03/2015

Next Scheduled EDR Contact: 12/21/2015 Data Release Frequency: Annually

EMI: Emissions Inventory Data

Toxics and criteria pollutant emissions data collected by the ARB and local air pollution agencies.

Date of Government Version: 12/31/2013 Date Data Arrived at EDR: 09/25/2015 Date Made Active in Reports: 11/05/2015

Number of Days to Update: 41

Source: California Air Resources Board

Telephone: 916-322-2990 Last EDR Contact: 09/25/2015

Next Scheduled EDR Contact: 01/04/2016

Data Release Frequency: Varies

ENF: Enforcement Action Listing

A listing of Water Board Enforcement Actions. Formal is everything except Oral/Verbal Communication, Notice of Violation, Expedited Payment Letter, and Staff Enforcement Letter.

Date of Government Version: 08/24/2015 Date Data Arrived at EDR: 08/26/2015 Date Made Active in Reports: 10/01/2015

Number of Days to Update: 36

Source: State Water Resoruces Control Board

Telephone: 916-445-9379 Last EDR Contact: 11/18/2015

Next Scheduled EDR Contact: 02/08/2016 Data Release Frequency: Varies

Financial Assurance 1: Financial Assurance Information Listing

Financial Assurance information

Date of Government Version: 08/03/2015 Date Data Arrived at EDR: 08/06/2015 Date Made Active in Reports: 09/03/2015

Number of Days to Update: 28

Source: Department of Toxic Substances Control

Telephone: 916-255-3628 Last EDR Contact: 10/26/2015

Next Scheduled EDR Contact: 02/08/2016 Data Release Frequency: Varies

Financial Assurance 2: Financial Assurance Information Listing

A listing of financial assurance information for solid waste facilities. Financial assurance is intended to ensure that resources are available to pay for the cost of closure, post-closure care, and corrective measures if the owner or operator of a regulated facility is unable or unwilling to pay.

Date of Government Version: 08/17/2015 Date Data Arrived at EDR: 08/18/2015 Date Made Active in Reports: 09/03/2015

Number of Days to Update: 16

Source: California Integrated Waste Management Board

Telephone: 916-341-6066 Last EDR Contact: 11/13/2015

Next Scheduled EDR Contact: 02/29/2016 Data Release Frequency: Varies

HAZNET: Facility and Manifest Data

Facility and Manifest Data. The data is extracted from the copies of hazardous waste manifests received each year by the DTSC. The annual volume of manifests is typically 700,000 - 1,000,000 annually, representing approximately 350,000 - 500,000 shipments. Data are from the manifests submitted without correction, and therefore many contain some invalid values for data elements such as generator ID, TSD ID, waste category, and disposal method. This database begins with calendar year 1993.

Date of Government Version: 12/31/2013 Date Data Arrived at EDR: 10/15/2014 Date Made Active in Reports: 11/19/2014

Number of Days to Update: 35

Source: California Environmental Protection Agency

Telephone: 916-255-1136 Last EDR Contact: 10/14/2015

Next Scheduled EDR Contact: 01/25/2016 Data Release Frequency: Annually

HIST CORTESE: Hazardous Waste & Substance Site List

The sites for the list are designated by the State Water Resource Control Board [LUST], the Integrated Waste Board [SWF/LS], and the Department of Toxic Substances Control [CALSITES]. This listing is no longer updated by the

state agency.

Date of Government Version: 04/01/2001 Date Data Arrived at EDR: 01/22/2009 Date Made Active in Reports: 04/08/2009

Number of Days to Update: 76

Source: Department of Toxic Substances Control

Telephone: 916-323-3400 Last EDR Contact: 01/22/2009 Next Scheduled EDR Contact: N/A

Data Release Frequency: No Update Planned

HWP: EnviroStor Permitted Facilities Listing

Detailed information on permitted hazardous waste facilities and corrective action ("cleanups") tracked in EnviroStor.

Date of Government Version: 08/24/2015 Date Data Arrived at EDR: 08/26/2015 Date Made Active in Reports: 10/01/2015

Number of Days to Update: 36

Source: Department of Toxic Substances Control

Telephone: 916-323-3400 Last EDR Contact: 11/24/2015

Next Scheduled EDR Contact: 03/07/2016 Data Release Frequency: Quarterly

HWT: Registered Hazardous Waste Transporter Database

A listing of hazardous waste transporters. In California, unless specifically exempted, it is unlawful for any person to transport hazardous wastes unless the person holds a valid registration issued by DTSC. A hazardous waste transporter registration is valid for one year and is assigned a unique registration number.

Date of Government Version: 07/27/2015 Date Data Arrived at EDR: 10/14/2015 Date Made Active in Reports: 11/19/2015

Number of Days to Update: 36

Source: Department of Toxic Substances Control

Telephone: 916-440-7145 Last EDR Contact: 10/14/2015

Next Scheduled EDR Contact: 01/25/2016 Data Release Frequency: Quarterly

MINES: Mines Site Location Listing

A listing of mine site locations from the Office of Mine Reclamation.

Date of Government Version: 09/14/2015 Date Data Arrived at EDR: 09/15/2015 Date Made Active in Reports: 10/14/2015

Number of Days to Update: 29

Source: Department of Conservation

Telephone: 916-322-1080 Last EDR Contact: 09/15/2015

Next Scheduled EDR Contact: 12/28/2015 Data Release Frequency: Varies

MWMP: Medical Waste Management Program Listing

The Medical Waste Management Program (MWMP) ensures the proper handling and disposal of medical waste by permitting and inspecting medical waste Offsite Treatment Facilities (PDF) and Transfer Stations (PDF) throughout the state. MWMP also oversees all Medical Waste Transporters.

Date of Government Version: 09/03/2015 Date Data Arrived at EDR: 09/09/2015 Date Made Active in Reports: 10/12/2015

Number of Days to Update: 33

Source: Department of Public Health

Telephone: 916-558-1784 Last EDR Contact: 09/09/2015

Next Scheduled EDR Contact: 12/21/2015

Data Release Frequency: Varies

NPDES: NPDES Permits Listing

A listing of NPDES permits, including stormwater.

Date of Government Version: 08/17/2015 Date Data Arrived at EDR: 08/18/2015 Date Made Active in Reports: 09/11/2015

Number of Days to Update: 24

Source: State Water Resources Control Board

Telephone: 916-445-9379 Last EDR Contact: 11/18/2015

Next Scheduled EDR Contact: 02/29/2016 Data Release Frequency: Quarterly

PEST LIC: Pesticide Regulation Licenses Listing

A listing of licenses and certificates issued by the Department of Pesticide Regulation. The DPR issues licenses and/or certificates to: Persons and businesses that apply or sell pesticides; Pest control dealers and brokers; Persons who advise on agricultural pesticide applications.

Date of Government Version: 09/08/2015 Date Data Arrived at EDR: 09/09/2015 Date Made Active in Reports: 10/12/2015

Number of Days to Update: 33

Source: Department of Pesticide Regulation

Telephone: 916-445-4038 Last EDR Contact: 09/09/2015

Next Scheduled EDR Contact: 12/21/2015 Data Release Frequency: Quarterly

PROC: Certified Processors Database A listing of certified processors.

Date of Government Version: 09/14/2015 Date Data Arrived at EDR: 09/15/2015 Date Made Active in Reports: 10/14/2015

Number of Days to Update: 29

Source: Department of Conservation

Telephone: 916-323-3836 Last EDR Contact: 09/15/2015

Next Scheduled EDR Contact: 12/28/2015 Data Release Frequency: Quarterly

NOTIFY 65: Proposition 65 Records

Listings of all Proposition 65 incidents reported to counties by the State Water Resources Control Board and the Regional Water Quality Control Board. This database is no longer updated by the reporting agency.

Date of Government Version: 08/04/2015 Date Data Arrived at EDR: 08/25/2015 Date Made Active in Reports: 10/05/2015

Number of Days to Update: 41

Source: State Water Resources Control Board

Telephone: 916-445-3846 Last EDR Contact: 11/16/2015

Next Scheduled EDR Contact: 01/04/2016
Data Release Frequency: No Update Planned

UIC: UIC Listing

A listing of wells identified as underground injection wells, in the California Oil and Gas Wells database.

Date of Government Version: 07/23/2015 Date Data Arrived at EDR: 09/15/2015 Date Made Active in Reports: 10/13/2015

Number of Days to Update: 28

Source: Deaprtment of Conservation Telephone: 916-445-2408

Last EDR Contact: 09/15/2015

Next Scheduled EDR Contact: 12/28/2015 Data Release Frequency: Varies

WASTEWATER PITS: Oil Wastewater Pits Listing

Water officials discovered that oil producers have been dumping chemical-laden wastewater into hundreds of unlined pits that are operating without proper permits. Inspections completed by the Central Valley Regional Water Quality Control Board revealed the existence of previously unidentified waste sites. The water board?s review found that more than one-third of the region?s active disposal pits are operating without permission.

Date of Government Version: 04/15/2015 Date Data Arrived at EDR: 04/17/2015 Date Made Active in Reports: 06/23/2015

Number of Days to Update: 67

Source: RWQCB, Central Valley Region

Telephone: 559-445-5577 Last EDR Contact: 10/16/2015

Next Scheduled EDR Contact: 01/25/2016

Data Release Frequency: Varies

WDS: Waste Discharge System

Sites which have been issued waste discharge requirements.

Date of Government Version: 06/19/2007 Date Data Arrived at EDR: 06/20/2007 Date Made Active in Reports: 06/29/2007

Number of Days to Update: 9

Source: State Water Resources Control Board

Telephone: 916-341-5227 Last EDR Contact: 11/18/2015

Next Scheduled EDR Contact: 03/07/2016 Data Release Frequency: Quarterly

WIP: Well Investigation Program Case List

Well Investigation Program case in the San Gabriel and San Fernando Valley area.

Date of Government Version: 07/03/2009 Date Data Arrived at EDR: 07/21/2009 Date Made Active in Reports: 08/03/2009

Number of Days to Update: 13

Source: Los Angeles Water Quality Control Board

Telephone: 213-576-6726 Last EDR Contact: 09/28/2015

Next Scheduled EDR Contact: 01/11/2016

Data Release Frequency: Varies

EDR HIGH RISK HISTORICAL RECORDS

EDR Exclusive Records

EDR MGP: EDR Proprietary Manufactured Gas Plants

The EDR Proprietary Manufactured Gas Plant Database includes records of coal gas plants (manufactured gas plants) compiled by EDR's researchers. Manufactured gas sites were used in the United States from the 1800's to 1950's to produce a gas that could be distributed and used as fuel. These plants used whale oil, rosin, coal, or a mixture of coal, oil, and water that also produced a significant amount of waste. Many of the byproducts of the gas production, such as coal tar (oily waste containing volatile and non-volatile chemicals), sludges, oils and other compounds are potentially hazardous to human health and the environment. The byproduct from this process was frequently disposed of directly at the plant site and can remain or spread slowly, serving as a continuous source of soil and groundwater contamination.

Date of Government Version: N/A Date Data Arrived at EDR: N/A Date Made Active in Reports: N/A Number of Days to Update: N/A Source: EDR, Inc. Telephone: N/A Last EDR Contact: N/A

Next Scheduled EDR Contact: N/A

Data Release Frequency: No Update Planned

EDR Hist Auto: EDR Exclusive Historic Gas Stations

EDR has searched selected national collections of business directories and has collected listings of potential gas station/filling station/service station sites that were available to EDR researchers. EDR's review was limited to those categories of sources that might, in EDR's opinion, include gas station/filling station/service station establishments. The categories reviewed included, but were not limited to gas, gas station, gasoline station, filling station, auto, automobile repair, auto service station, service station, etc. This database falls within a category of information EDR classifies as "High Risk Historical Records", or HRHR. EDR's HRHR effort presents unique and sometimes proprietary data about past sites and operations that typically create environmental concerns, but may not show up in current government records searches.

Date of Government Version: N/A Date Data Arrived at EDR: N/A Date Made Active in Reports: N/A

Number of Days to Update: N/A

Source: EDR, Inc. Telephone: N/A Last EDR Contact: N/A

Next Scheduled EDR Contact: N/A Data Release Frequency: Varies

EDR Hist Cleaner: EDR Exclusive Historic Dry Cleaners

EDR has searched selected national collections of business directories and has collected listings of potential dry cleaner sites that were available to EDR researchers. EDR's review was limited to those categories of sources that might, in EDR's opinion, include dry cleaning establishments. The categories reviewed included, but were not limited to dry cleaners, cleaners, laundry, laundromat, cleaning/laundry, wash & dry etc. This database falls within a category of information EDR classifies as "High Risk Historical Records", or HRHR. EDR's HRHR effort presents unique and sometimes proprietary data about past sites and operations that typically create environmental concerns, but may not show up in current government records searches.

Date of Government Version: N/A
Date Data Arrived at EDR: N/A
Date Made Active in Reports: N/A
Number of Days to Update: N/A

Source: EDR, Inc. Telephone: N/A Last EDR Contact: N/A

Next Scheduled EDR Contact: N/A Data Release Frequency: Varies

EDR RECOVERED GOVERNMENT ARCHIVES

Exclusive Recovered Govt. Archives

RGA LF: Recovered Government Archive Solid Waste Facilities List

The EDR Recovered Government Archive Landfill database provides a list of landfills derived from historical databases and includes many records that no longer appear in current government lists. Compiled from Records formerly available from the Department of Resources Recycling and Recovery in California.

Date of Government Version: N/A
Date Data Arrived at EDR: 07/01/2013
Date Made Active in Reports: 01/13/2014
Number of Days to Update: 196

Source: Department of Resources Recycling and Recovery Telephone: N/A

Last EDR Contact: 06/01/2012 Next Scheduled EDR Contact: N/A Data Release Frequency: Varies

RGA LUST: Recovered Government Archive Leaking Underground Storage Tank

The EDR Recovered Government Archive Leaking Underground Storage Tank database provides a list of LUST incidents derived from historical databases and includes many records that no longer appear in current government lists. Compiled from Records formerly available from the State Water Resources Control Board in California.

Date of Government Version: N/A
Date Data Arrived at EDR: 07/01/2013
Date Made Active in Reports: 12/30/2013
Number of Days to Update: 182

Source: State Water Resources Control Board Telephone: N/A

Last EDR Contact: 06/01/2012 Next Scheduled EDR Contact: N/A Data Release Frequency: Varies

COUNTY RECORDS

ALAMEDA COUNTY:

Contaminated Sites

A listing of contaminated sites overseen by the Toxic Release Program (oil and groundwater contamination from chemical releases and spills) and the Leaking Underground Storage Tank Program (soil and ground water contamination from leaking petroleum USTs).

Date of Government Version: 10/09/2015 Date Data Arrived at EDR: 10/13/2015 Date Made Active in Reports: 11/16/2015

Source: Alameda County Environmental Health Services

Telephone: 510-567-6700 Last EDR Contact: 10/09/2015

Number of Days to Update: 34 Next Scheduled EDR Contact: 01/25/2016
Data Release Frequency: Semi-Annually

Underground Tanks

Underground storage tank sites located in Alameda county.

Date of Government Version: 10/09/2015 Date Data Arrived at EDR: 10/13/2015 Date Made Active in Reports: 11/19/2015 Number of Days to Update: 37 Source: Alameda County Environmental Health Services Telephone: 510-567-6700

Last EDR Contact: 10/09/2015

Next Scheduled EDR Contact: 01/25/2016 Data Release Frequency: Semi-Annually

AMADOR COUNTY:

CUPA Facility List

Cupa Facility List

Date of Government Version: 08/24/2015 Date Data Arrived at EDR: 09/08/2015 Date Made Active in Reports: 10/13/2015

Number of Days to Update: 35

Source: Amador County Environmental Health

Telephone: 209-223-6439 Last EDR Contact: 09/08/2015

Next Scheduled EDR Contact: 12/21/2015

Data Release Frequency: Varies

BUTTE COUNTY:

CUPA Facility Listing Cupa facility list.

> Date of Government Version: 11/20/2014 Date Data Arrived at EDR: 11/24/2014 Date Made Active in Reports: 01/07/2015

Number of Days to Update: 44

Source: Public Health Department Telephone: 530-538-7149 Last EDR Contact: 11/23/2015

Next Scheduled EDR Contact: 01/25/2016 Data Release Frequency: No Update Planned

CALVERAS COUNTY:

CUPA Facility Listing Cupa Facility Listing

> Date of Government Version: 10/22/2015 Date Data Arrived at EDR: 10/23/2015 Date Made Active in Reports: 11/16/2015

Number of Days to Update: 24

Source: Calveras County Environmental Health

Telephone: 209-754-6399 Last EDR Contact: 09/28/2015

Next Scheduled EDR Contact: 01/11/2016 Data Release Frequency: Quarterly

COLUSA COUNTY:

CUPA Facility List Cupa facility list.

> Date of Government Version: 06/08/2015 Date Data Arrived at EDR: 09/22/2015 Date Made Active in Reports: 10/14/2015

Number of Days to Update: 22

Source: Health & Human Services Telephone: 530-458-0396 Last EDR Contact: 11/09/2015

Next Scheduled EDR Contact: 02/22/2016

Data Release Frequency: Varies

CONTRA COSTA COUNTY:

Site List

List includes sites from the underground tank, hazardous waste generator and business plan/2185 programs.

Date of Government Version: 08/24/2015 Date Data Arrived at EDR: 08/25/2015 Date Made Active in Reports: 10/01/2015

Number of Days to Update: 37

Source: Contra Costa Health Services Department

Telephone: 925-646-2286 Last EDR Contact: 11/07/2015

Next Scheduled EDR Contact: 02/15/2016 Data Release Frequency: Semi-Annually

DEL NORTE COUNTY:

CUPA Facility List

Cupa Facility list

Date of Government Version: 05/20/2015 Date Data Arrived at EDR: 08/03/2015 Date Made Active in Reports: 09/03/2015

Number of Days to Update: 31

Source: Del Norte County Environmental Health Division

Telephone: 707-465-0426 Last EDR Contact: 11/13/2015

Next Scheduled EDR Contact: 02/15/2016

Data Release Frequency: Varies

EL DORADO COUNTY:

CUPA Facility List CUPA facility list.

> Date of Government Version: 09/23/2015 Date Data Arrived at EDR: 09/25/2015 Date Made Active in Reports: 10/15/2015

Number of Days to Update: 20

Source: El Dorado County Environmental Management Department

Telephone: 530-621-6623 Last EDR Contact: 11/07/2015

Next Scheduled EDR Contact: 02/15/2016

Data Release Frequency: Varies

FRESNO COUNTY:

CUPA Resources List

Certified Unified Program Agency. CUPA's are responsible for implementing a unified hazardous materials and hazardous waste management regulatory program. The agency provides oversight of businesses that deal with hazardous materials, operate underground storage tanks or aboveground storage tanks.

Date of Government Version: 10/15/2015 Date Data Arrived at EDR: 10/15/2015 Date Made Active in Reports: 11/16/2015

Number of Days to Update: 32

Source: Dept. of Community Health Telephone: 559-445-3271 Last EDR Contact: 10/05/2015

Next Scheduled EDR Contact: 01/18/2016

Data Release Frequency: Semi-Annually

HUMBOLDT COUNTY:

CUPA Facility List CUPA facility list.

> Date of Government Version: 08/04/2015 Date Data Arrived at EDR: 08/07/2015 Date Made Active in Reports: 09/03/2015

Number of Days to Update: 27

Source: Humboldt County Environmental Health

Telephone: N/A

Last EDR Contact: 11/12/2015

Next Scheduled EDR Contact: 12/07/2015

Data Release Frequency: Varies

IMPERIAL COUNTY:

CUPA Facility List Cupa facility list.

> Date of Government Version: 08/11/2015 Date Data Arrived at EDR: 08/14/2015 Date Made Active in Reports: 09/03/2015

Number of Days to Update: 20

Source: San Diego Border Field Office

Telephone: 760-339-2777 Last EDR Contact: 10/26/2015

Next Scheduled EDR Contact: 02/08/2016

Data Release Frequency: Varies

INYO COUNTY:

CUPA Facility List

Cupa facility list.

Date of Government Version: 09/10/2013 Date Data Arrived at EDR: 09/11/2013 Date Made Active in Reports: 10/14/2013

Number of Days to Update: 33

Source: Inyo County Environmental Health Services

Telephone: 760-878-0238 Last EDR Contact: 11/18/2015

Next Scheduled EDR Contact: 03/07/2016

Data Release Frequency: Varies

KERN COUNTY:

Underground Storage Tank Sites & Tank Listing Kern County Sites and Tanks Listing.

Date of Government Version: 05/19/2015 Date Data Arrived at EDR: 06/18/2015 Date Made Active in Reports: 07/22/2015

Number of Days to Update: 34

Source: Kern County Environment Health Services Department

Telephone: 661-862-8700 Last EDR Contact: 11/18/2015

Next Scheduled EDR Contact: 02/22/2016 Data Release Frequency: Quarterly

KINGS COUNTY:

CUPA Facility List

A listing of sites included in the county's Certified Unified Program Agency database. California's Secretary for Environmental Protection established the unified hazardous materials and hazardous waste regulatory program as required by chapter 6.11 of the California Health and Safety Code. The Unified Program consolidates the administration, permits, inspections, and enforcement activities.

Date of Government Version: 08/25/2015 Date Data Arrived at EDR: 08/27/2015 Date Made Active in Reports: 09/30/2015

Number of Days to Update: 34

Source: Kings County Department of Public Health

Telephone: 559-584-1411 Last EDR Contact: 11/18/2015

Next Scheduled EDR Contact: 03/07/2016 Data Release Frequency: Varies

LAKE COUNTY:

CUPA Facility List Cupa facility list

> Date of Government Version: 08/11/2015 Date Data Arrived at EDR: 08/14/2015 Date Made Active in Reports: 09/03/2015

Number of Days to Update: 20

Source: Lake County Environmental Health

Telephone: 707-263-1164 Last EDR Contact: 10/19/2015

Next Scheduled EDR Contact: 02/01/2016 Data Release Frequency: Varies

LOS ANGELES COUNTY:

San Gabriel Valley Areas of Concern

San Gabriel Valley areas where VOC contamination is at or above the MCL as designated by region 9 EPA office.

Date of Government Version: 03/30/2009 Date Data Arrived at EDR: 03/31/2009 Date Made Active in Reports: 10/23/2009

Number of Days to Update: 206

Source: EPA Region 9 Telephone: 415-972-3178 Last EDR Contact: 09/21/2015

Next Scheduled EDR Contact: 01/04/2016
Data Release Frequency: No Update Planned

HMS: Street Number List

Industrial Waste and Underground Storage Tank Sites.

Date of Government Version: 11/24/2014 Date Data Arrived at EDR: 01/30/2015 Date Made Active in Reports: 03/04/2015

Number of Days to Update: 33

Source: Department of Public Works

Telephone: 626-458-3517 Last EDR Contact: 10/09/2015

Next Scheduled EDR Contact: 01/25/2016 Data Release Frequency: Semi-Annually

List of Solid Waste Facilities

Solid Waste Facilities in Los Angeles County.

Date of Government Version: 10/19/2015 Date Data Arrived at EDR: 10/20/2015 Date Made Active in Reports: 11/19/2015

Number of Days to Update: 30

Source: La County Department of Public Works

Telephone: 818-458-5185 Last EDR Contact: 10/20/2015

Next Scheduled EDR Contact: 02/01/2016

Data Release Frequency: Varies

City of Los Angeles Landfills

Landfills owned and maintained by the City of Los Angeles.

Date of Government Version: 01/01/2015 Date Data Arrived at EDR: 07/27/2015 Date Made Active in Reports: 08/10/2015

Number of Days to Update: 14

Source: Engineering & Construction Division

Telephone: 213-473-7869 Last EDR Contact: 10/19/2015

Next Scheduled EDR Contact: 02/01/2016

Data Release Frequency: Varies

Site Mitigation List

Industrial sites that have had some sort of spill or complaint.

Date of Government Version: 01/15/2015 Date Data Arrived at EDR: 01/29/2015 Date Made Active in Reports: 03/10/2015

Number of Days to Update: 40

Source: Community Health Services

Telephone: 323-890-7806 Last EDR Contact: 10/19/2015

Next Scheduled EDR Contact: 02/01/2016 Data Release Frequency: Annually

City of El Segundo Underground Storage Tank

Underground storage tank sites located in El Segundo city.

Date of Government Version: 03/30/2015 Date Data Arrived at EDR: 04/02/2015 Date Made Active in Reports: 04/13/2015

Number of Days to Update: 11

Source: City of El Segundo Fire Department

Telephone: 310-524-2236 Last EDR Contact: 10/19/2015

Next Scheduled EDR Contact: 02/01/2016 Data Release Frequency: Semi-Annually

City of Long Beach Underground Storage Tank

Underground storage tank sites located in the city of Long Beach.

Date of Government Version: 03/03/2015 Date Data Arrived at EDR: 05/26/2015 Date Made Active in Reports: 06/11/2015

Number of Days to Update: 16

Source: City of Long Beach Fire Department

Telephone: 562-570-2563 Last EDR Contact: 10/26/2015

Next Scheduled EDR Contact: 02/08/2016 Data Release Frequency: Annually

City of Torrance Underground Storage Tank

Underground storage tank sites located in the city of Torrance.

Date of Government Version: 10/13/2015 Date Data Arrived at EDR: 10/14/2015 Date Made Active in Reports: 12/01/2015

Number of Days to Update: 48

Source: City of Torrance Fire Department

Telephone: 310-618-2973 Last EDR Contact: 10/09/2015

Next Scheduled EDR Contact: 01/25/2016 Data Release Frequency: Semi-Annually

MADERA COUNTY:

CUPA Facility List

A listing of sites included in the county's Certified Unified Program Agency database. California's Secretary for Environmental Protection established the unified hazardous materials and hazardous waste regulatory program as required by chapter 6.11 of the California Health and Safety Code. The Unified Program consolidates the administration, permits, inspections, and enforcement activities.

Date of Government Version: 09/15/2015 Date Data Arrived at EDR: 09/17/2015 Date Made Active in Reports: 10/14/2015

Number of Days to Update: 27

Source: Madera County Environmental Health

Telephone: 559-675-7823 Last EDR Contact: 11/18/2015

Next Scheduled EDR Contact: 03/07/2016 Data Release Frequency: Varies

MARIN COUNTY:

Underground Storage Tank Sites

Currently permitted USTs in Marin County.

Date of Government Version: 10/05/2015 Date Data Arrived at EDR: 10/08/2015 Date Made Active in Reports: 10/15/2015

Number of Days to Update: 7

Source: Public Works Department Waste Management

Telephone: 415-499-6647 Last EDR Contact: 10/05/2015

Next Scheduled EDR Contact: 01/18/2016 Data Release Frequency: Semi-Annually

MERCED COUNTY:

CUPA Facility List
CUPA facility list.

Date of Government Version: 09/21/2015 Date Data Arrived at EDR: 09/22/2015 Date Made Active in Reports: 11/03/2015

Number of Days to Update: 42

Source: Merced County Environmental Health

Telephone: 209-381-1094 Last EDR Contact: 11/18/2015

Next Scheduled EDR Contact: 03/07/2016 Data Release Frequency: Varies

MONO COUNTY:

CUPA Facility List CUPA Facility List

> Date of Government Version: 09/02/2015 Date Data Arrived at EDR: 09/04/2015 Date Made Active in Reports: 10/13/2015

Number of Days to Update: 39

Source: Mono County Health Department

Telephone: 760-932-5580 Last EDR Contact: 11/23/2015

Next Scheduled EDR Contact: 03/14/2016 Data Release Frequency: Varies

MONTEREY COUNTY:

CUPA Facility Listing

CUPA Program listing from the Environmental Health Division.

Date of Government Version: 06/30/2015 Date Data Arrived at EDR: 07/07/2015 Date Made Active in Reports: 07/16/2015

Number of Days to Update: 9

Source: Monterey County Health Department

Telephone: 831-796-1297 Last EDR Contact: 11/18/2015

Next Scheduled EDR Contact: 03/07/2016

Data Release Frequency: Varies

NAPA COUNTY:

Sites With Reported Contamination

A listing of leaking underground storage tank sites located in Napa county.

Date of Government Version: 12/05/2011 Date Data Arrived at EDR: 12/06/2011 Date Made Active in Reports: 02/07/2012

Number of Days to Update: 63

Source: Napa County Department of Environmental Management

Telephone: 707-253-4269 Last EDR Contact: 11/23/2015

Next Scheduled EDR Contact: 03/14/2016 Data Release Frequency: No Update Planned

Closed and Operating Underground Storage Tank Sites

Underground storage tank sites located in Napa county.

Date of Government Version: 01/15/2008 Date Data Arrived at EDR: 01/16/2008 Date Made Active in Reports: 02/08/2008

Number of Days to Update: 23

Source: Napa County Department of Environmental Management

Telephone: 707-253-4269 Last EDR Contact: 11/23/2015

Next Scheduled EDR Contact: 03/14/2016
Data Release Frequency: No Update Planned

NEVADA COUNTY:

CUPA Facility List
CUPA facility list.

Date of Government Version: 06/03/2015 Date Data Arrived at EDR: 06/04/2015 Date Made Active in Reports: 07/22/2015

Number of Days to Update: 48

Source: Community Development Agency

Telephone: 530-265-1467 Last EDR Contact: 11/06/2015

Next Scheduled EDR Contact: 02/15/2016 Data Release Frequency: Varies

ORANGE COUNTY:

List of Industrial Site Cleanups

Petroleum and non-petroleum spills.

Date of Government Version: 08/01/2015 Date Data Arrived at EDR: 08/10/2015 Date Made Active in Reports: 09/03/2015

Number of Days to Update: 24

Source: Health Care Agency Telephone: 714-834-3446 Last EDR Contact: 11/10/2015

Next Scheduled EDR Contact: 02/22/2016 Data Release Frequency: Annually

List of Underground Storage Tank Cleanups

Orange County Underground Storage Tank Cleanups (LUST).

Date of Government Version: 08/03/2015 Date Data Arrived at EDR: 08/10/2015 Date Made Active in Reports: 09/11/2015

Number of Days to Update: 32

Source: Health Care Agency Telephone: 714-834-3446 Last EDR Contact: 11/10/2015

Next Scheduled EDR Contact: 02/22/2016 Data Release Frequency: Quarterly

List of Underground Storage Tank Facilities

Orange County Underground Storage Tank Facilities (UST).

Date of Government Version: 08/01/2015 Date Data Arrived at EDR: 08/11/2015 Date Made Active in Reports: 09/03/2015

Number of Days to Update: 23

Source: Health Care Agency Telephone: 714-834-3446 Last EDR Contact: 11/11/2015

Next Scheduled EDR Contact: 02/22/2016 Data Release Frequency: Quarterly

PLACER COUNTY:

Master List of Facilities

List includes aboveground tanks, underground tanks and cleanup sites.

Date of Government Version: 09/08/2015 Date Data Arrived at EDR: 09/08/2015 Date Made Active in Reports: 10/14/2015

Number of Days to Update: 36

Source: Placer County Health and Human Services

Telephone: 530-745-2363 Last EDR Contact: 09/08/2015

Next Scheduled EDR Contact: 12/21/2015 Data Release Frequency: Semi-Annually

RIVERSIDE COUNTY:

Listing of Underground Tank Cleanup Sites

Riverside County Underground Storage Tank Cleanup Sites (LUST).

Date of Government Version: 10/26/2015 Date Data Arrived at EDR: 10/28/2015 Date Made Active in Reports: 11/19/2015

Number of Days to Update: 22

Source: Department of Environmental Health

Telephone: 951-358-5055 Last EDR Contact: 09/21/2015

Next Scheduled EDR Contact: 01/04/2016 Data Release Frequency: Quarterly

Underground Storage Tank Tank List

Underground storage tank sites located in Riverside county.

Date of Government Version: 10/26/2015 Date Data Arrived at EDR: 10/28/2015 Date Made Active in Reports: 11/19/2015

Number of Days to Update: 22

Source: Department of Environmental Health

Telephone: 951-358-5055 Last EDR Contact: 09/21/2015

Next Scheduled EDR Contact: 01/04/2016 Data Release Frequency: Quarterly

SACRAMENTO COUNTY:

Toxic Site Clean-Up List

List of sites where unauthorized releases of potentially hazardous materials have occurred.

Date of Government Version: 08/03/2015 Date Data Arrived at EDR: 10/06/2015 Date Made Active in Reports: 11/16/2015

Number of Days to Update: 41

Source: Sacramento County Environmental Management

Telephone: 916-875-8406 Last EDR Contact: 10/06/2015

Next Scheduled EDR Contact: 01/18/2016 Data Release Frequency: Quarterly

Master Hazardous Materials Facility List

Any business that has hazardous materials on site - hazardous material storage sites, underground storage tanks, waste generators.

Date of Government Version: 08/03/2015 Date Data Arrived at EDR: 10/06/2015 Date Made Active in Reports: 11/06/2015

Number of Days to Update: 31

Source: Sacramento County Environmental Management

Telephone: 916-875-8406 Last EDR Contact: 10/06/2015

Next Scheduled EDR Contact: 01/18/2016 Data Release Frequency: Quarterly

SAN BERNARDINO COUNTY:

Hazardous Material Permits

This listing includes underground storage tanks, medical waste handlers/generators, hazardous materials handlers, hazardous waste generators, and waste oil generators/handlers.

Date of Government Version: 06/30/2015 Date Data Arrived at EDR: 07/07/2015 Date Made Active in Reports: 07/14/2015

Number of Days to Update: 7

Source: San Bernardino County Fire Department Hazardous Materials Division

Telephone: 909-387-3041 Last EDR Contact: 11/09/2015

Next Scheduled EDR Contact: 02/22/2016 Data Release Frequency: Quarterly

SAN DIEGO COUNTY:

Hazardous Materials Management Division Database

The database includes: HE58 - This report contains the business name, site address, business phone number, establishment 'H' permit number, type of permit, and the business status. HE17 - In addition to providing the same information provided in the HE58 listing, HE17 provides inspection dates, violations received by the establishment, hazardous waste generated, the quantity, method of storage, treatment/disposal of waste and the hauler, and information on underground storage tanks. Unauthorized Release List - Includes a summary of environmental contamination cases in San Diego County (underground tank cases, non-tank cases, groundwater contamination, and soil contamination are included.)

Date of Government Version: 09/23/2013 Date Data Arrived at EDR: 09/24/2013 Date Made Active in Reports: 10/17/2013

Number of Days to Update: 23

Source: Hazardous Materials Management Division

Telephone: 619-338-2268 Last EDR Contact: 09/08/2015

Next Scheduled EDR Contact: 12/21/2015 Data Release Frequency: Quarterly

Solid Waste Facilities

San Diego County Solid Waste Facilities.

Date of Government Version: 10/31/2014
Date Data Arrived at EDR: 11/21/2014
Date Made Active in Reports: 12/29/2014

Number of Days to Update: 38

Source: Department of Health Services

Telephone: 619-338-2209 Last EDR Contact: 10/26/2015

Next Scheduled EDR Contact: 02/08/2016 Data Release Frequency: Varies

Environmental Case Listing

The listing contains all underground tank release cases and projects pertaining to properties contaminated with hazardous substances that are actively under review by the Site Assessment and Mitigation Program.

Date of Government Version: 03/23/2010 Date Data Arrived at EDR: 06/15/2010 Date Made Active in Reports: 07/09/2010

Number of Days to Update: 24

Source: San Diego County Department of Environmental Health

Telephone: 619-338-2371 Last EDR Contact: 09/03/2015

Next Scheduled EDR Contact: 12/21/2015 Data Release Frequency: No Update Planned

SAN FRANCISCO COUNTY:

Local Oversite Facilities

A listing of leaking underground storage tank sites located in San Francisco county.

Date of Government Version: 09/19/2008 Date Data Arrived at EDR: 09/19/2008 Date Made Active in Reports: 09/29/2008

Number of Days to Update: 10

Source: Department Of Public Health San Francisco County

Telephone: 415-252-3920 Last EDR Contact: 11/09/2015

Next Scheduled EDR Contact: 02/22/2016 Data Release Frequency: Quarterly

Underground Storage Tank Information

Underground storage tank sites located in San Francisco county.

Date of Government Version: 11/29/2010 Date Data Arrived at EDR: 03/10/2011 Date Made Active in Reports: 03/15/2011

Number of Days to Update: 5

Source: Department of Public Health Telephone: 415-252-3920 Last EDR Contact: 11/09/2015

Next Scheduled EDR Contact: 02/22/2016 Data Release Frequency: Quarterly

SAN JOAQUIN COUNTY:

San Joaquin Co. UST

A listing of underground storage tank locations in San Joaquin county.

Date of Government Version: 09/23/2015 Date Data Arrived at EDR: 09/25/2015 Date Made Active in Reports: 10/15/2015

Number of Days to Update: 20

Source: Environmental Health Department

Telephone: N/A

Last EDR Contact: 09/21/2015

Next Scheduled EDR Contact: 01/04/2016 Data Release Frequency: Semi-Annually

SAN LUIS OBISPO COUNTY:

CUPA Facility List

Cupa Facility List.

Date of Government Version: 08/25/2015 Date Data Arrived at EDR: 08/27/2015 Date Made Active in Reports: 09/30/2015

Number of Days to Update: 34

Source: San Luis Obispo County Public Health Department

Telephone: 805-781-5596 Last EDR Contact: 11/18/2015

Next Scheduled EDR Contact: 03/07/2016

Data Release Frequency: Varies

SAN MATEO COUNTY:

Business Inventory

List includes Hazardous Materials Business Plan, hazardous waste generators, and underground storage tanks.

Date of Government Version: 10/14/2015 Date Data Arrived at EDR: 10/15/2015 Date Made Active in Reports: 11/16/2015

Number of Days to Update: 32

Source: San Mateo County Environmental Health Services Division

Telephone: 650-363-1921 Last EDR Contact: 09/14/2015

Next Scheduled EDR Contact: 12/28/2015 Data Release Frequency: Annually

Fuel Leak List

A listing of leaking underground storage tank sites located in San Mateo county.

Date of Government Version: 09/16/2015 Date Data Arrived at EDR: 09/17/2015 Date Made Active in Reports: 11/05/2015

Number of Days to Update: 49

Source: San Mateo County Environmental Health Services Division

Telephone: 650-363-1921 Last EDR Contact: 09/14/2015

Next Scheduled EDR Contact: 12/28/2015 Data Release Frequency: Semi-Annually

SANTA BARBARA COUNTY:

CUPA Facility Listing

CUPA Program Listing from the Environmental Health Services division.

Date of Government Version: 09/08/2011 Date Data Arrived at EDR: 09/09/2011 Date Made Active in Reports: 10/07/2011

Number of Days to Update: 28

Source: Santa Barbara County Public Health Department

Telephone: 805-686-8167 Last EDR Contact: 11/18/2015

Next Scheduled EDR Contact: 03/07/2016 Data Release Frequency: Varies

SANTA CLARA COUNTY:

Cupa Facility List Cupa facility list

Date of Government Version: 08/24/2015 Date Data Arrived at EDR: 08/28/2015 Date Made Active in Reports: 11/03/2015

Number of Days to Update: 67

Source: Department of Environmental Health

Telephone: 408-918-1973 Last EDR Contact: 11/18/2015

Next Scheduled EDR Contact: 03/07/2016 Data Release Frequency: Varies

HIST LUST - Fuel Leak Site Activity Report

A listing of open and closed leaking underground storage tanks. This listing is no longer updated by the county. Leaking underground storage tanks are now handled by the Department of Environmental Health.

Date of Government Version: 03/29/2005 Date Data Arrived at EDR: 03/30/2005 Date Made Active in Reports: 04/21/2005

Number of Days to Update: 22

Source: Santa Clara Valley Water District

Telephone: 408-265-2600 Last EDR Contact: 03/23/2009

Next Scheduled EDR Contact: 06/22/2009

Data Release Frequency: No Update Planned

LOP Listing

A listing of leaking underground storage tanks located in Santa Clara county.

Date of Government Version: 03/03/2014 Date Data Arrived at EDR: 03/05/2014 Date Made Active in Reports: 03/18/2014

Number of Days to Update: 13

Source: Department of Environmental Health

Telephone: 408-918-3417 Last EDR Contact: 11/23/2015

Next Scheduled EDR Contact: 03/14/2016 Data Release Frequency: Annually

Hazardous Material Facilities

Hazardous material facilities, including underground storage tank sites.

Date of Government Version: 08/10/2015 Date Data Arrived at EDR: 08/14/2015 Date Made Active in Reports: 09/03/2015

Number of Days to Update: 20

Source: City of San Jose Fire Department

Telephone: 408-535-7694 Last EDR Contact: 11/18/2015

Next Scheduled EDR Contact: 02/22/2016 Data Release Frequency: Annually

SANTA CRUZ COUNTY:

CUPA Facility List

CUPA facility listing.

Date of Government Version: 08/25/2015 Date Data Arrived at EDR: 08/26/2015 Date Made Active in Reports: 10/01/2015

Number of Days to Update: 36

Source: Santa Cruz County Environmental Health

Telephone: 831-464-2761 Last EDR Contact: 11/18/2015

Next Scheduled EDR Contact: 03/07/2016

Data Release Frequency: Varies

SHASTA COUNTY:

CUPA Facility List

Cupa Facility List.

Date of Government Version: 09/15/2015 Date Data Arrived at EDR: 09/17/2015 Date Made Active in Reports: 11/05/2015

Number of Days to Update: 49

Source: Shasta County Department of Resource Management

Telephone: 530-225-5789 Last EDR Contact: 11/18/2015

Next Scheduled EDR Contact: 03/07/2016

Data Release Frequency: Varies

SOLANO COUNTY:

Leaking Underground Storage Tanks

A listing of leaking underground storage tank sites located in Solano county.

Date of Government Version: 09/02/2015 Date Data Arrived at EDR: 09/17/2015 Date Made Active in Reports: 11/05/2015

Number of Days to Update: 49

Source: Solano County Department of Environmental Management

Telephone: 707-784-6770 Last EDR Contact: 09/10/2015

Next Scheduled EDR Contact: 12/28/2015 Data Release Frequency: Quarterly

Underground Storage Tanks

Underground storage tank sites located in Solano county.

Date of Government Version: 09/02/2015 Date Data Arrived at EDR: 09/18/2015 Date Made Active in Reports: 10/15/2015

Number of Days to Update: 27

Source: Solano County Department of Environmental Management

Telephone: 707-784-6770 Last EDR Contact: 09/10/2015

Next Scheduled EDR Contact: 12/28/2015 Data Release Frequency: Quarterly

SONOMA COUNTY:

Cupa Facility List

Cupa Facility list

Date of Government Version: 09/28/2015 Date Data Arrived at EDR: 09/30/2015 Date Made Active in Reports: 11/05/2015

Number of Days to Update: 36

Source: County of Sonoma Fire & Emergency Services Department

Telephone: 707-565-1174 Last EDR Contact: 09/28/2015

Next Scheduled EDR Contact: 01/11/2016 Data Release Frequency: Varies

Leaking Underground Storage Tank Sites

A listing of leaking underground storage tank sites located in Sonoma county.

Date of Government Version: 10/01/2015 Date Data Arrived at EDR: 10/02/2015 Date Made Active in Reports: 11/05/2015

Number of Days to Update: 34

Source: Department of Health Services

Telephone: 707-565-6565 Last EDR Contact: 09/28/2015

Next Scheduled EDR Contact: 01/11/2016 Data Release Frequency: Quarterly

SUTTER COUNTY:

Underground Storage Tanks

Underground storage tank sites located in Sutter county.

Date of Government Version: 06/05/2015 Date Data Arrived at EDR: 06/09/2015 Date Made Active in Reports: 07/06/2015

Number of Days to Update: 27

Source: Sutter County Department of Agriculture

Telephone: 530-822-7500 Last EDR Contact: 09/08/2015

Next Scheduled EDR Contact: 12/21/2015 Data Release Frequency: Semi-Annually

TUOLUMNE COUNTY:

CUPA Facility List

Cupa facility list

Date of Government Version: 07/13/2015 Date Data Arrived at EDR: 07/28/2015 Date Made Active in Reports: 08/03/2015

Number of Days to Update: 6

Source: Divison of Environmental Health

Telephone: 209-533-5633 Last EDR Contact: 10/26/2015

Next Scheduled EDR Contact: 02/08/2016 Data Release Frequency: Varies

VENTURA COUNTY:

Business Plan, Hazardous Waste Producers, and Operating Underground Tanks

The BWT list indicates by site address whether the Environmental Health Division has Business Plan (B), Waste Producer (W), and/or Underground Tank (T) information.

Date of Government Version: 07/27/2015 Date Data Arrived at EDR: 08/17/2015 Date Made Active in Reports: 09/03/2015

Number of Days to Update: 17

Source: Ventura County Environmental Health Division

Telephone: 805-654-2813 Last EDR Contact: 08/12/2015

Next Scheduled EDR Contact: 11/30/2015 Data Release Frequency: Quarterly

Inventory of Illegal Abandoned and Inactive Sites

Ventura County Inventory of Closed, Illegal Abandoned, and Inactive Sites.

Date of Government Version: 12/01/2011 Date Data Arrived at EDR: 12/01/2011 Date Made Active in Reports: 01/19/2012

Number of Days to Update: 49

Source: Environmental Health Division

Telephone: 805-654-2813 Last EDR Contact: 10/02/2015

Next Scheduled EDR Contact: 01/18/2016 Data Release Frequency: Annually

Listing of Underground Tank Cleanup Sites

Ventura County Underground Storage Tank Cleanup Sites (LUST).

Date of Government Version: 05/29/2008 Date Data Arrived at EDR: 06/24/2008 Date Made Active in Reports: 07/31/2008

Number of Days to Update: 37

Source: Environmental Health Division

Telephone: 805-654-2813 Last EDR Contact: 11/13/2015

Next Scheduled EDR Contact: 02/29/2016 Data Release Frequency: Quarterly

Medical Waste Program List

To protect public health and safety and the environment from potential exposure to disease causing agents, the Environmental Health Division Medical Waste Program regulates the generation, handling, storage, treatment and disposal of medical waste throughout the County.

Date of Government Version: 09/28/2015 Date Data Arrived at EDR: 10/28/2015 Date Made Active in Reports: 11/19/2015

Number of Days to Update: 22

Source: Ventura County Resource Management Agency

Telephone: 805-654-2813 Last EDR Contact: 10/26/2015

Next Scheduled EDR Contact: 02/08/2016 Data Release Frequency: Quarterly

Underground Tank Closed Sites List

Ventura County Operating Underground Storage Tank Sites (UST)/Underground Tank Closed Sites List.

Date of Government Version: 08/26/2015 Date Data Arrived at EDR: 09/15/2015 Date Made Active in Reports: 10/15/2015

Number of Days to Update: 30

Source: Environmental Health Division Telephone: 805-654-2813

Last EDR Contact: 09/15/2015

Next Scheduled EDR Contact: 12/28/2015 Data Release Frequency: Quarterly

YOLO COUNTY:

Underground Storage Tank Comprehensive Facility Report

Underground storage tank sites located in Yolo county.

Date of Government Version: 10/19/2015 Date Data Arrived at EDR: 10/27/2015 Date Made Active in Reports: 11/19/2015

Number of Days to Update: 23

Source: Yolo County Department of Health

Telephone: 530-666-8646 Last EDR Contact: 10/19/2015

Next Scheduled EDR Contact: 01/18/2016 Data Release Frequency: Annually

YUBA COUNTY:

CUPA Facility List

CUPA facility listing for Yuba County.

Date of Government Version: 08/04/2015 Date Data Arrived at EDR: 08/07/2015 Date Made Active in Reports: 09/03/2015

Number of Days to Update: 27

Source: Yuba County Environmental Health Department

Telephone: 530-749-7523 Last EDR Contact: 11/13/2015

Next Scheduled EDR Contact: 02/15/2016

Data Release Frequency: Varies

OTHER DATABASE(S)

Depending on the geographic area covered by this report, the data provided in these specialty databases may or may not be complete. For example, the existence of wetlands information data in a specific report does not mean that all wetlands in the area covered by the report are included. Moreover, the absence of any reported wetlands information does not necessarily mean that wetlands do not exist in the area covered by the report.

CT MANIFEST: Hazardous Waste Manifest Data

Facility and manifest data. Manifest is a document that lists and tracks hazardous waste from the generator through transporters to a tsd facility.

Date of Government Version: 07/30/2013 Date Data Arrived at EDR: 08/19/2013 Date Made Active in Reports: 10/03/2013

Number of Days to Update: 45

Source: Department of Energy & Environmental Protection

Telephone: 860-424-3375 Last EDR Contact: 11/16/2015

Next Scheduled EDR Contact: 02/29/2016
Data Release Frequency: No Update Planned

NJ MANIFEST: Manifest Information

Hazardous waste manifest information.

Date of Government Version: 12/31/2013 Date Data Arrived at EDR: 07/17/2015 Date Made Active in Reports: 08/12/2015

Number of Days to Update: 26

Source: Department of Environmental Protection

Telephone: N/A

Last EDR Contact: 10/13/2015

Next Scheduled EDR Contact: 01/25/2016 Data Release Frequency: Annually

NY MANIFEST: Facility and Manifest Data

Manifest is a document that lists and tracks hazardous waste from the generator through transporters to a TSD

facility.

Date of Government Version: 08/01/2015 Date Data Arrived at EDR: 08/06/2015 Date Made Active in Reports: 08/24/2015

Number of Days to Update: 18

Source: Department of Environmental Conservation

Telephone: 518-402-8651 Last EDR Contact: 11/08/2015

Next Scheduled EDR Contact: 02/15/2016 Data Release Frequency: Annually

PA MANIFEST: Manifest Information

Hazardous waste manifest information.

Date of Government Version: 12/31/2014 Date Data Arrived at EDR: 07/24/2015 Date Made Active in Reports: 08/18/2015

Number of Days to Update: 25

Source: Department of Environmental Protection

Telephone: 717-783-8990 Last EDR Contact: 10/19/2015

Next Scheduled EDR Contact: 02/01/2016 Data Release Frequency: Annually

RI MANIFEST: Manifest information

Hazardous waste manifest information

Date of Government Version: 12/31/2013 Date Data Arrived at EDR: 06/19/2015 Date Made Active in Reports: 07/15/2015

Number of Days to Update: 26

Source: Department of Environmental Management

Telephone: 401-222-2797 Last EDR Contact: 11/19/2015

Next Scheduled EDR Contact: 03/07/2016 Data Release Frequency: Annually

WI MANIFEST: Manifest Information

Hazardous waste manifest information.

Date of Government Version: 12/31/2014 Date Data Arrived at EDR: 03/19/2015 Date Made Active in Reports: 04/07/2015

Number of Days to Update: 19

Source: Department of Natural Resources

Telephone: N/A

Last EDR Contact: 09/10/2015

Next Scheduled EDR Contact: 12/28/2015 Data Release Frequency: Annually

Oil/Gas Pipelines

Source: PennWell Corporation

Petroleum Bundle (Crude Oil, Refined Products, Petrochemicals, Gas Liquids (LPG/NGL), and Specialty Gases (Miscellaneous)) N = Natural Gas Bundle (Natural Gas, Gas Liquids (LPG/NGL), and Specialty Gases (Miscellaneous)). This map includes information copyrighted by PennWell Corporation. This information is provided on a best effort basis and PennWell Corporation does not guarantee its accuracy nor warrant its fitness for any particular purpose. Such information has been reprinted with the permission of PennWell.

Electric Power Transmission Line Data

Source: PennWell Corporation

This map includes information copyrighted by PennWell Corporation. This information is provided on a best effort basis and PennWell Corporation does not guarantee its accuracy nor warrant its fitness for any particular purpose. Such information has been reprinted with the permission of PennWell.

Sensitive Receptors: There are individuals deemed sensitive receptors due to their fragile immune systems and special sensitivity to environmental discharges. These sensitive receptors typically include the elderly, the sick, and children. While the location of all sensitive receptors cannot be determined, EDR indicates those buildings and facilities - schools, daycares, hospitals, medical centers, and nursing homes - where individuals who are sensitive receptors are likely to be located.

AHA Hospitals:

Source: American Hospital Association, Inc.

Telephone: 312-280-5991

The database includes a listing of hospitals based on the American Hospital Association's annual survey of hospitals.

Medical Centers: Provider of Services Listing

Source: Centers for Medicare & Medicaid Services

Telephone: 410-786-3000

A listing of hospitals with Medicare provider number, produced by Centers of Medicare & Medicaid Services,

a federal agency within the U.S. Department of Health and Human Services.

Nursing Homes

Source: National Institutes of Health

Telephone: 301-594-6248

Information on Medicare and Medicaid certified nursing homes in the United States.

Public Schools

Source: National Center for Education Statistics

Telephone: 202-502-7300

The National Center for Education Statistics' primary database on elementary

and secondary public education in the United States. It is a comprehensive, annual, national statistical database of all public elementary and secondary schools and school districts, which contains data that are comparable across all states.

Private Schools

Source: National Center for Education Statistics

Telephone: 202-502-7300

The National Center for Education Statistics' primary database on private school locations in the United States.

Daycare Centers: Licensed Facilities Source: Department of Social Services

Telephone: 916-657-4041

Flood Zone Data: This data, available in select counties across the country, was obtained by EDR in 2003 & 2011 from the Federal Emergency Management Agency (FEMA). Data depicts 100-year and 500-year flood zones as defined by FEMA.

NWI: National Wetlands Inventory. This data, available in select counties across the country, was obtained by EDR in 2002, 2005 and 2010 from the U.S. Fish and Wildlife Service.

State Wetlands Data: Wetland Inventory Source: Department of Fish & Game

Telephone: 916-445-0411

Current USGS 7.5 Minute Topographic Map Source: U.S. Geological Survey

STREET AND ADDRESS INFORMATION

© 2010 Tele Atlas North America, Inc. All rights reserved. This material is proprietary and the subject of copyright protection and other intellectual property rights owned by or licensed to Tele Atlas North America, Inc. The use of this material is subject to the terms of a license agreement. You will be held liable for any unauthorized copying or disclosure of this material.

GEOCHECK®-PHYSICAL SETTING SOURCE ADDENDUM

TARGET PROPERTY ADDRESS

SHERMAN AND GARBANI ROAD GARBANI ROAD MENIFEE, CA 92584

TARGET PROPERTY COORDINATES

Latitude (North): 33.655 - 33° 39' 18.00" Longitude (West): 117.1779 - 117° 10' 40.44"

Universal Tranverse Mercator: Zone 11 UTM X (Meters): 483504.8 UTM Y (Meters): 3723725.0

Elevation: 1488 ft. above sea level

USGS TOPOGRAPHIC MAP

Target Property Map: 5641314 ROMOLAND, CA

Version Date: 2012

EDR's GeoCheck Physical Setting Source Addendum is provided to assist the environmental professional in forming an opinion about the impact of potential contaminant migration.

Assessment of the impact of contaminant migration generally has two principal investigative components:

- 1. Groundwater flow direction, and
- 2. Groundwater flow velocity.

Groundwater flow direction may be impacted by surface topography, hydrology, hydrogeology, characteristics of the soil, and nearby wells. Groundwater flow velocity is generally impacted by the nature of the geologic strata.

GROUNDWATER FLOW DIRECTION INFORMATION

Groundwater flow direction for a particular site is best determined by a qualified environmental professional using site-specific well data. If such data is not reasonably ascertainable, it may be necessary to rely on other sources of information, such as surface topographic information, hydrologic information, hydrogeologic data collected on nearby properties, and regional groundwater flow information (from deep aquifers).

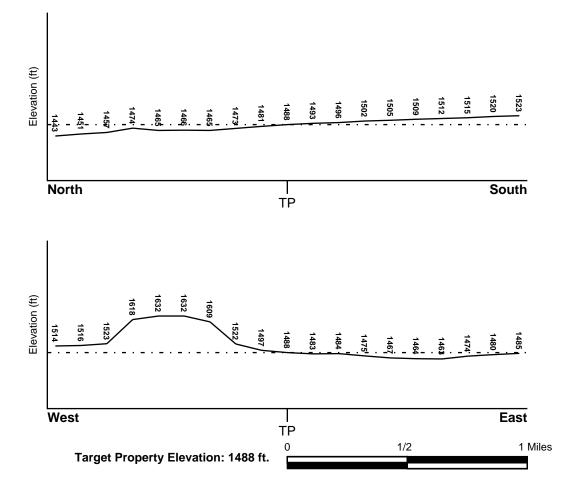
TOPOGRAPHIC INFORMATION

Surface topography may be indicative of the direction of surficial groundwater flow. This information can be used to assist the environmental professional in forming an opinion about the impact of nearby contaminated properties or, should contamination exist on the target property, what downgradient sites might be impacted.

TARGET PROPERTY TOPOGRAPHY

General Topographic Gradient: General ENE

SURROUNDING TOPOGRAPHY: ELEVATION PROFILES



Source: Topography has been determined from the USGS 7.5' Digital Elevation Model and should be evaluated on a relative (not an absolute) basis. Relative elevation information between sites of close proximity should be field verified.

HYDROLOGIC INFORMATION

Surface water can act as a hydrologic barrier to groundwater flow. Such hydrologic information can be used to assist the environmental professional in forming an opinion about the impact of nearby contaminated properties or, should contamination exist on the target property, what downgradient sites might be impacted.

Refer to the Physical Setting Source Map following this summary for hydrologic information (major waterways and bodies of water).

FEMA FLOOD ZONE

FEMA Flood Electronic Data

Target Property County RIVERSIDE, CA

YES - refer to the Overview Map and Detail Map

Flood Plain Panel at Target Property:

06065C - FEMA DFIRM Flood data

Additional Panels in search area:

Not Reported

NATIONAL WETLAND INVENTORY

NWI Electronic

NWI Quad at Target Property

Data Coverage

NOT AVAILABLE

YES - refer to the Overview Map and Detail Map

HYDROGEOLOGIC INFORMATION

Hydrogeologic information obtained by installation of wells on a specific site can often be an indicator of groundwater flow direction in the immediate area. Such hydrogeologic information can be used to assist the environmental professional in forming an opinion about the impact of nearby contaminated properties or, should contamination exist on the target property, what downgradient sites might be impacted.

Site-Specific Hydrogeological Data*:

Search Radius: 1.25 miles Status: Not found

AQUIFLOW®

Search Radius: 1.000 Mile.

EDR has developed the AQUIFLOW Information System to provide data on the general direction of groundwater flow at specific points. EDR has reviewed reports submitted by environmental professionals to regulatory authorities at select sites and has extracted the date of the report, groundwater flow direction as determined hydrogeologically, and the depth to water table.

For additional site information, refer to Physical Setting Source Map Findings.

GROUNDWATER FLOW VELOCITY INFORMATION

Groundwater flow velocity information for a particular site is best determined by a qualified environmental professional using site specific geologic and soil strata data. If such data are not reasonably ascertainable, it may be necessary to rely on other sources of information, including geologic age identification, rock stratigraphic unit and soil characteristics data collected on nearby properties and regional soil information. In general, contaminant plumes move more quickly through sandy-gravelly types of soils than silty-clayey types of soils.

GEOLOGIC INFORMATION IN GENERAL AREA OF TARGET PROPERTY

Geologic information can be used by the environmental professional in forming an opinion about the relative speed at which contaminant migration may be occurring.

ROCK STRATIGRAPHIC UNIT

GEOLOGIC AGE IDENTIFICATION

Era: Mesozoic Category: Plutonic and Intrusive Rocks

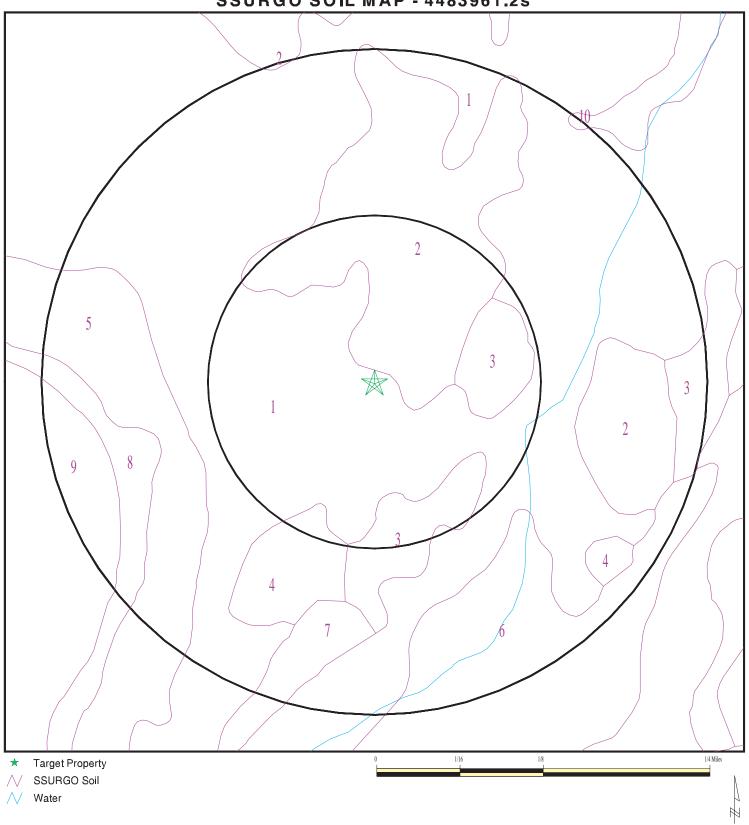
System: Cretaceous

Series: Cretaceous granitic rocks

Code: Kg (decoded above as Era, System & Series)

Geologic Age and Rock Stratigraphic Unit Source: P.G. Schruben, R.E. Arndt and W.J. Bawiec, Geology of the Conterminous U.S. at 1:2,500,000 Scale - a digital representation of the 1974 P.B. King and H.M. Beikman Map, USGS Digital Data Series DDS - 11 (1994).

SSURGO SOIL MAP - 4483961.2s



SITE NAME: Sherman and Garbani Road ADDRESS: Garbani Road

Menifee CA 92584 LAT/LONG: 33.655 / 117.1779

CLIENT: Rainwater Consulting CONTACT: Tim Doyle INQUIRY#: 4483961.2s

DATE: December 04, 2015 3:31 pm

DOMINANT SOIL COMPOSITION IN GENERAL AREA OF TARGET PROPERTY

The U.S. Department of Agriculture's (USDA) Soil Conservation Service (SCS) leads the National Cooperative Soil Survey (NCSS) and is responsible for collecting, storing, maintaining and distributing soil survey information for privately owned lands in the United States. A soil map in a soil survey is a representation of soil patterns in a landscape. The following information is based on Soil Conservation Service SSURGO data.

Soil Map ID: 1

Soil Component Name: YOKOHL

Soil Surface Texture: loam

Hydrologic Group: Class D - Very slow infiltration rates. Soils are clayey, have a high

water table, or are shallow to an impervious layer.

Soil Drainage Class: Well drained

Hydric Status: Partially hydric

Corrosion Potential - Uncoated Steel: High

Depth to Bedrock Min: > 0 inches

Depth to Watertable Min: > 0 inches

			Soil Laye	r Information			
	Bou	ındary		Classi	fication	Saturated hydraulic	
Layer	Upper	Lower	Soil Texture Class	AASHTO Group	Unified Soil	conductivity micro m/sec	Soil Reaction (pH)
1	0 inches	9 inches	loam	Silt-Clay Materials (more than 35 pct. passing No. 200), Silty Soils.	FINE-GRAINED SOILS, Silts and Clays (liquid limit less than 50%), Lean Clay. FINE-GRAINED SOILS, Silts and Clays (liquid limit less than 50%), silt.	Max: 14 Min: 4	Max: 7.3 Min: 6.1
2	9 inches	25 inches	clay loam	Silt-Clay Materials (more than 35 pct. passing No. 200), Clayey Soils.	FINE-GRAINED SOILS, Silts and Clays (liquid limit 50% or more), Fat Clay.	Max: 0.42 Min: 0.01	Max: 7.3 Min: 6.1
3	25 inches	29 inches	indurated	Not reported	Not reported	Max: 0.01 Min: 0	Max: Min:
4	29 inches	59 inches	stratified sandy loam to gravelly loam	Silt-Clay Materials (more than 35 pct. passing No. 200), Silty Soils.	COARSE-GRAINED SOILS, Sands, Sands with fines, Clayey sand. COARSE-GRAINED SOILS, Sands, Sands with fines, Silty Sand.	Max: 1.4 Min: 0.42	Max: 8.4 Min: 6.6

Soil Map ID: 2

Soil Component Name: LAS POSAS

Soil Surface Texture: loam

Hydrologic Group: Class C - Slow infiltration rates. Soils with layers impeding downward

movement of water, or soils with moderately fine or fine textures.

Soil Drainage Class: Well drained

Hydric Status: Not hydric

Corrosion Potential - Uncoated Steel: Low

Depth to Bedrock Min: > 0 inches

Depth to Watertable Min: > 0 inches

	Soil Layer Information										
	Bou	ındary	Soil Texture Class	Classif	fication	Saturated hydraulic					
Layer	Upper	Lower		AASHTO Group	Unified Soil	conductivity micro m/sec	Soil Reaction (pH)				
1	0 inches	11 inches	loam	Silt-Clay Materials (more than 35 pct. passing No. 200), Silty Soils.	FINE-GRAINED SOILS, Silts and Clays (liquid limit less than 50%), Lean Clay	Max: 14 Min: 4	Max: 7.3 Min: 6.1				
2	11 inches	31 inches	clay loam	Silt-Clay Materials (more than 35 pct. passing No. 200), Clayey Soils.	FINE-GRAINED SOILS, Silts and Clays (liquid limit 50% or more), Fat Clay.	Max: 1.4 Min: 0.42	Max: 7.8 Min: 6.6				
3	31 inches	53 inches	weathered bedrock	Not reported	Not reported	Max: 0.42 Min: 0	Max: Min:				

Soil Map ID: 3

Soil Component Name: LAS POSAS

Soil Surface Texture: loam

Hydrologic Group: Class C - Slow infiltration rates. Soils with layers impeding downward

movement of water, or soils with moderately fine or fine textures.

Soil Drainage Class: Well drained

Hydric Status: Not hydric

Corrosion Potential - Uncoated Steel: Low

Depth to Bedrock Min: > 0 inches

Depth to Watertable Min: > 0 inches

	Bou	ındary	Soil Texture Class	Classif	fication	Saturated hydraulic	
Layer	Upper	Lower		AASHTO Group	Unified Soil	conductivity micro m/sec	Soil Reaction (pH)
1	0 inches	11 inches	loam	Silt-Clay Materials (more than 35 pct. passing No. 200), Silty Soils.	FINE-GRAINED SOILS, Silts and Clays (liquid limit less than 50%), Lean Clay	Max: 14 Min: 4	Max: 7.3 Min: 6.1
2	11 inches	29 inches	clay loam	Silt-Clay Materials (more than 35 pct. passing No. 200), Clayey Soils.	FINE-GRAINED SOILS, Silts and Clays (liquid limit 50% or more), Fat Clay.	Max: 1.4 Min: 0.42	Max: 7.8 Min: 6.6
3	29 inches	53 inches	weathered bedrock	Not reported	Not reported	Max: 0.42 Min: 0	Max: Min:

Soil Map ID: 4

Soil Component Name: CAJALCO

Soil Surface Texture: fine sandy loam

Class C - Slow infiltration rates. Soils with layers impeding downward movement of water, or soils with moderately fine or fine textures. Hydrologic Group:

Soil Drainage Class: Well drained

Hydric Status: Not hydric

Corrosion Potential - Uncoated Steel: Low

Depth to Bedrock Min: > 0 inches

Depth to Watertable Min: > 0 inches

			Soil Layer	Information			
	Bou	ındary		Classi	fication	Saturated hydraulic	
Layer	Upper	Lower	Soil Texture Class	AASHTO Group	Unified Soil	conductivity micro m/sec	
1	0 inches	12 inches	fine sandy loam	Granular materials (35 pct. or less passing No. 200), Silty, or Clayey Gravel and Sand.	COARSE-GRAINED SOILS, Sands, Sands with fines, Silty Sand.	Max: 42 Min: 14	Max: 7.3 Min: 6.1
2	12 inches	29 inches	loam	Silt-Clay Materials (more than 35 pct. passing No. 200), Clayey Soils.	FINE-GRAINED SOILS, Silts and Clays (liquid limit less than 50%), Lean Clay	Max: 14 Min: 4	Max: 7.3 Min: 6.6
3	29 inches	61 inches	weathered bedrock	Not reported	Not reported	Max: 0.42 Min: 0	Max: Min:

Soil Map ID: 5

Soil Component Name: WYMAN

Soil Surface Texture: fine sandy loam

Hydrologic Group: Class B - Moderate infiltration rates. Deep and moderately deep,

moderately well and well drained soils with moderately coarse

textures.

Soil Drainage Class: Well drained

Hydric Status: Not hydric

Corrosion Potential - Uncoated Steel: Moderate

Depth to Bedrock Min: > 0 inches

Depth to Watertable Min: > 0 inches

Soil Layer Information											
	Boundary			Classi	fication	Saturated hydraulic					
Layer	Upper	Lower	Soil Texture Class	AASHTO Group	Unified Soil		Soil Reaction (pH)				
1	0 inches	11 inches	fine sandy loam	Silt-Clay Materials (more than 35 pct. passing No. 200), Silty Soils.	COARSE-GRAINED SOILS, Sands, Sands with fines, Silty Sand.	Max: 42 Min: 14	Max: 7.3 Min: 6.1				

	Soil Layer Information										
	Bou	ındary	Soil Texture Class	Classi	fication	Saturated hydraulic					
Layer	Upper	Lower		AASHTO Group	Unified Soil	conductivity micro m/sec	Soil Reaction (pH)				
2	11 inches	35 inches	clay loam	Silt-Clay Materials (more than 35 pct. passing No. 200), Clayey Soils.	FINE-GRAINED SOILS, Silts and Clays (liquid limit less than 50%), Lean Clay	Max: 14 Min: 4	Max: 7.8 Min: 6.1				
3	35 inches	59 inches	stratified loam to clay loam	Silt-Clay Materials (more than 35 pct. passing No. 200), Silty Soils.	FINE-GRAINED SOILS, Silts and Clays (liquid limit less than 50%), Lean Clay	Max: 4 Min: 1.4	Max: 8.4 Min: 6.6				

Soil Map ID: 6

Soil Component Name: HONCUT

Soil Surface Texture: sandy loam

Hydrologic Group: Class B - Moderate infiltration rates. Deep and moderately deep,

moderately well and well drained soils with moderately coarse

textures.

Soil Drainage Class: Well drained

Hydric Status: Not hydric

Corrosion Potential - Uncoated Steel: Low

Depth to Bedrock Min: > 0 inches

Depth to Watertable Min: > 0 inches

	Soil Layer Information											
	Boundary			Classi	fication	Saturated hydraulic						
Layer	Upper	Lower	Soil Texture Class	AASHTO Group	Unified Soil		Soil Reaction (pH)					
1	0 inches	22 inches	sandy loam	Silt-Clay Materials (more than 35 pct. passing No. 200), Silty Soils.	COARSE-GRAINED SOILS, Sands, Sands with fines, Silty Sand.	Max: 42 Min: 14	Max: 7.3 Min: 5.6					

	Soil Layer Information											
	Bou	ndary		Classif	ication	Saturated hydraulic						
Layer	Upper	Lower	Soil Texture Class	AASHTO Group	Unified Soil	conductivity micro m/sec						
2	22 inches	59 inches	coarse sandy loam	Silt-Clay Materials (more than 35 pct. passing No. 200), Silty Soils.	COARSE-GRAINED SOILS, Sands, Sands with fines, Silty Sand.	Max: 42 Min: 14	Max: 8.4 Min: 6.1					

Soil Map ID: 7

Soil Component Name: WYMAN

Soil Surface Texture: loam

Hydrologic Group: Class B - Moderate infiltration rates. Deep and moderately deep,

moderately well and well drained soils with moderately coarse

textures.

Soil Drainage Class: Well drained

Hydric Status: Not hydric

Corrosion Potential - Uncoated Steel: Moderate

Depth to Bedrock Min: > 0 inches

Depth to Watertable Min: > 0 inches

	Soil Layer Information											
Layer	Воц	ındary	Soil Texture Class	Classi	fication	Saturated hydraulic						
	Upper	Lower		AASHTO Group	Unified Soil	conductivity micro m/sec						
1	0 inches	14 inches	loam	Silt-Clay Materials (more than 35 pct. passing No. 200), Silty Soils.	FINE-GRAINED SOILS, Silts and Clays (liquid limit less than 50%), Lean Clay. FINE-GRAINED SOILS, Silts and Clays (liquid limit less than 50%), silt.	Max: 14 Min: 4	Max: 7.3 Min: 6.1					

	Soil Layer Information										
	Bou	ındary	Soil Texture Class	Classi	fication	Saturated hydraulic					
Layer	Upper	Lower		AASHTO Group	Unified Soil	conductivity micro m/sec	Soil Reaction (pH)				
2	14 inches	35 inches	clay loam	Silt-Clay Materials (more than 35 pct. passing No. 200), Clayey Soils.	FINE-GRAINED SOILS, Silts and Clays (liquid limit less than 50%), Lean Clay	Max: 14 Min: 4	Max: 7.8 Min: 6.1				
3	35 inches	50 inches	stratified loam to clay loam	Silt-Clay Materials (more than 35 pct. passing No. 200), Silty Soils.	FINE-GRAINED SOILS, Silts and Clays (liquid limit less than 50%), Lean Clay	Max: 4 Min: 1.4	Max: 8.4 Min: 6.6				
4	50 inches	59 inches	stratified loam to clay loam	Silt-Clay Materials (more than 35 pct. passing No. 200), Silty Soils.	FINE-GRAINED SOILS, Silts and Clays (liquid limit less than 50%), Lean Clay	Max: 4 Min: 1.4	Max: 8.4 Min: 6.6				

Soil Map ID: 8

Soil Component Name: LAS POSAS

Soil Surface Texture: loam

Class C - Slow infiltration rates. Soils with layers impeding downward movement of water, or soils with moderately fine or fine textures. Hydrologic Group:

Soil Drainage Class: Well drained

Hydric Status: Not hydric

Corrosion Potential - Uncoated Steel: Low

Depth to Bedrock Min: > 0 inches

Depth to Watertable Min: > 0 inches

	Soil Layer Information										
	Вои	ındary	Soil Texture Class	Classi	fication	Saturated hydraulic					
Layer	Upper	Lower		AASHTO Group	Unified Soil	conductivity micro m/sec	0011 1104011011				
1	0 inches	11 inches	loam	Silt-Clay Materials (more than 35 pct. passing No. 200), Silty Soils.	FINE-GRAINED SOILS, Silts and Clays (liquid limit less than 50%), Lean Clay	Max: 14 Min: 4	Max: 7.3 Min: 6.1				
2	11 inches	29 inches	clay loam	Silt-Clay Materials (more than 35 pct. passing No. 200), Clayey Soils.	FINE-GRAINED SOILS, Silts and Clays (liquid limit 50% or more), Fat Clay.	Max: 1.4 Min: 0.42	Max: 7.8 Min: 6.6				
3	29 inches	53 inches	weathered bedrock	Not reported	Not reported	Max: 0.42 Min: 0	Max: Min:				

Soil Map ID: 9

Soil Component Name: LAS POSAS

Soil Surface Texture: stony loam

Hydrologic Group: Class C - Slow infiltration rates. Soils with layers impeding downward

movement of water, or soils with moderately fine or fine textures.

Soil Drainage Class: Well drained

Hydric Status: Not hydric

Corrosion Potential - Uncoated Steel: Low

Depth to Bedrock Min: > 0 inches

Depth to Watertable Min: > 0 inches

	Soil Layer Information											
	Воц	ındary		Classi	fication	Saturated hydraulic	Oon Reaction					
Layer	Upper	Lower	Soil Texture Class	AASHTO Group	Unified Soil	conductivity micro m/sec						
1	0 inches	5 inches	stony loam	Silt-Clay Materials (more than 35 pct. passing No. 200), Silty Soils.	FINE-GRAINED SOILS, Silts and Clays (liquid limit less than 50%), Lean Clay. FINE-GRAINED SOILS, Silts and Clays (liquid limit less than 50%), silt.	Max: 14 Min: 4	Max: 7.3 Min: 6.1					

Soil Layer Information							
Boundary			Classification		Saturated hydraulic		
Layer	Upper	Lower	Soil Texture Class	AASHTO Group	Unified Soil	conductivity micro m/sec	
2	5 inches	20 inches	clay loam	Silt-Clay Materials (more than 35 pct. passing No. 200), Clayey Soils.	FINE-GRAINED SOILS, Silts and Clays (liquid limit 50% or more), Fat Clay.	Max: 1.4 Min: 0.42	Max: 7.8 Min: 6.6
3	20 inches	24 inches	weathered bedrock	Not reported	Not reported	Max: 0.42 Min: 0	Max: Min:

Soil Map ID: 10

Soil Component Name: CHINO

Soil Surface Texture: silt loam

Hydrologic Group: Class B - Moderate infiltration rates. Deep and moderately deep,

moderately well and well drained soils with moderately coarse

textures.

Soil Drainage Class: Somewhat poorly drained

Hydric Status: Not hydric

Corrosion Potential - Uncoated Steel: High

Depth to Bedrock Min: > 0 inches

Depth to Watertable Min: > 0 inches

	Boundary			r Information Classification		Saturated	
Layer	Upper	Lower	Soil Texture Class		Unified Soil	hydraulic conductivity micro m/sec	0011 11000011011
1	0 inches	14 inches	silt loam	Silt-Clay Materials (more than 35 pct. passing No. 200), Silty Soils.	FINE-GRAINED SOILS, Silts and Clays (liquid limit less than 50%), Lean Clay. FINE-GRAINED SOILS, Silts and Clays (liquid limit less than 50%), silt.	Max: 14 Min: 4	Max: 8.4 Min: 6.1

Soil Layer Information							
	Bou	ındary		Classification		Saturated hydraulic	
Layer	Upper	Lower	Soil Texture Class	AASHTO Group	Unified Soil	conductivity micro m/sec	Soil Reaction (pH)
2	14 inches	27 inches	silty clay loam	Silt-Clay Materials (more than 35 pct. passing No. 200), Clayey Soils.	FINE-GRAINED SOILS, Silts and Clays (liquid limit less than 50%), Lean Clay	Max: 4 Min: 1.4	Max: 8.4 Min: 7.9
3	27 inches	59 inches	silty clay loam	Silt-Clay Materials (more than 35 pct. passing No. 200), Clayey Soils.	FINE-GRAINED SOILS, Silts and Clays (liquid limit less than 50%), Lean Clay	Max: 4 Min: 1.4	Max: 8.4 Min: 7.9

LOCAL / REGIONAL WATER AGENCY RECORDS

EDR Local/Regional Water Agency records provide water well information to assist the environmental professional in assessing sources that may impact ground water flow direction, and in forming an opinion about the impact of contaminant migration on nearby drinking water wells.

WELL SEARCH DISTANCE INFORMATION

DATABASE	SEARCH DISTANCE (miles)
Federal USGS	1.000
Federal FRDS PWS	Nearest PWS within 1 mile

1.000

FEDERAL USGS WELL INFORMATION

State Database

MAP ID	WELL ID	LOCATION FROM TP
No Wells Found		

FEDERAL FRDS PUBLIC WATER SUPPLY SYSTEM INFORMATION

MAP ID WELL ID FROM TP

No PWS System Found

Note: PWS System location is not always the same as well location.

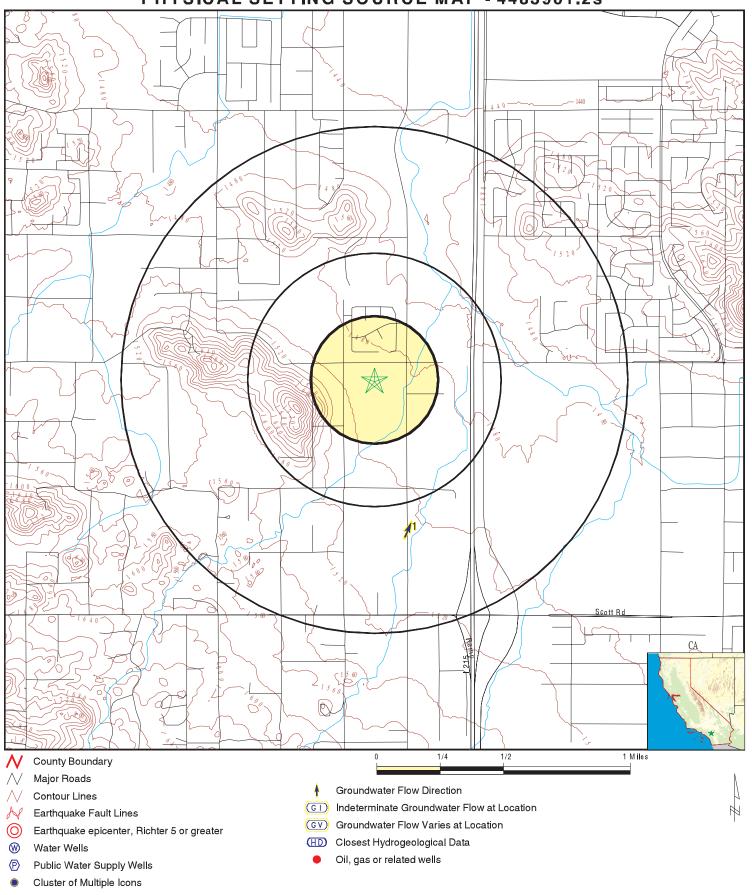
GEOCHECK[®] - PHYSICAL SETTING SOURCE SUMMARY

STATE DATABASE WELL INFORMATION

MAP ID WELL ID FROM TP

No Wells Found

PHYSICAL SETTING SOURCE MAP - 4483961.2s



SITE NAME: Sherman and Garbani Road

ADDRESS: Garbani Road

Menifee CA 92584 LAT/LONG: 33.655 / 117.1779

Rainwater Consulting

CLIENT: Rainwater CONTACT: Tim Doyle

INQUIRY#: 4483961.2s

DATE: December 04, 2015 3:31 pm

GEOCHECK®-PHYSICAL SETTING SOURCE MAP FINDINGS

Map ID Direction Distance Elevation

Elevation Database EDR ID Number

1 SSE 1/2 - 1 Mile Higher Site ID: 083303193T
Groundwater Flow: NNE
Shallow Water Depth: 13.23
Deep Water Depth: 17.15

Average Water Depth: Not Reported Date: 03/26/1999

66385

AQUIFLOW

GEOCHECK®- PHYSICAL SETTING SOURCE MAP FINDINGS RADON

AREA RADON INFORMATION

State Database: CA Radon

Radon Test Results

Zipcode	Num Tests	> 4 pCi/L
92584	3	0

Federal EPA Radon Zone for RIVERSIDE County: 2

Note: Zone 1 indoor average level > 4 pCi/L.

: Zone 2 indoor average level >= 2 pCi/L and <= 4 pCi/L.

: Zone 3 indoor average level < 2 pCi/L.

Federal Area Radon Information for RIVERSIDE COUNTY, CA

Number of sites tested: 12

Area	Average Activity	% <4 pCi/L	% 4-20 pCi/L	% >20 pCi/L
Living Area - 1st Floor Living Area - 2nd Floor	0.117 pCi/L 0.450 pCi/L	100% 100%	0% 0%	0% 0%
Basement	1.700 pCi/L	100%	0%	0%

PHYSICAL SETTING SOURCE RECORDS SEARCHED

TOPOGRAPHIC INFORMATION

USGS 7.5' Digital Elevation Model (DEM)

Source: United States Geologic Survey

EDR acquired the USGS 7.5' Digital Elevation Model in 2002 and updated it in 2006. The 7.5 minute DEM corresponds to the USGS 1:24,000- and 1:25,000-scale topographic quadrangle maps. The DEM provides elevation data with consistent elevation units and projection.

Current USGS 7.5 Minute Topographic Map Source: U.S. Geological Survey

HYDROLOGIC INFORMATION

Flood Zone Data: This data, available in select counties across the country, was obtained by EDR in 2003 & 2011 from the Federal Emergency Management Agency (FEMA). Data depicts 100-year and 500-year flood zones as defined by FEMA.

NWI: National Wetlands Inventory. This data, available in select counties across the country, was obtained by EDR in 2002, 2005 and 2010 from the U.S. Fish and Wildlife Service.

State Wetlands Data: Wetland Inventory Source: Department of Fish & Game

Telephone: 916-445-0411

HYDROGEOLOGIC INFORMATION

AQUIFLOW^R Information System

Source: EDR proprietary database of groundwater flow information

EDR has developed the AQUIFLOW Information System (AIS) to provide data on the general direction of groundwater flow at specific points. EDR has reviewed reports submitted to regulatory authorities at select sites and has extracted the date of the report, hydrogeologically determined groundwater flow direction and depth to water table information.

GEOLOGIC INFORMATION

Geologic Age and Rock Stratigraphic Unit

Source: P.G. Schruben, R.E. Arndt and W.J. Bawiec, Geology of the Conterminous U.S. at 1:2,500,000 Scale - A digital representation of the 1974 P.B. King and H.M. Beikman Map, USGS Digital Data Series DDS - 11 (1994).

STATSGO: State Soil Geographic Database

Source: Department of Agriculture, Natural Resources Conservation Services

The U.S. Department of Agriculture's (USDA) Natural Resources Conservation Service (NRCS) leads the national Conservation Soil Survey (NCSS) and is responsible for collecting, storing, maintaining and distributing soil survey information for privately owned lands in the United States. A soil map in a soil survey is a representation of soil patterns in a landscape. Soil maps for STATSGO are compiled by generalizing more detailed (SSURGO) soil survey maps.

SSURGO: Soil Survey Geographic Database

Source: Department of Agriculture, Natural Resources Conservation Services (NRCS)

Telephone: 800-672-5559

SSURGO is the most detailed level of mapping done by the Natural Resources Conservation Services, mapping scales generally range from 1:12,000 to 1:63,360. Field mapping methods using national standards are used to construct the soil maps in the Soil Survey Geographic (SSURGO) database. SSURGO digitizing duplicates the original soil survey maps. This level of mapping is designed for use by landowners, townships and county natural resource planning and management.

PHYSICAL SETTING SOURCE RECORDS SEARCHED

LOCAL / REGIONAL WATER AGENCY RECORDS

FEDERAL WATER WELLS

PWS: Public Water Systems

Source: EPA/Office of Drinking Water

Telephone: 202-564-3750

Public Water System data from the Federal Reporting Data System. A PWS is any water system which provides water to at least 25 people for at least 60 days annually. PWSs provide water from wells, rivers and other sources.

PWS ENF: Public Water Systems Violation and Enforcement Data

Source: EPA/Office of Drinking Water

Telephone: 202-564-3750

Violation and Enforcement data for Public Water Systems from the Safe Drinking Water Information System (SDWIS) after August 1995. Prior to August 1995, the data came from the Federal Reporting Data System (FRDS).

USGS Water Wells: USGS National Water Inventory System (NWIS)

This database contains descriptive information on sites where the USGS collects or has collected data on surface water and/or groundwater. The groundwater data includes information on wells, springs, and other sources of groundwater.

STATE RECORDS

Water Well Database

Source: Department of Water Resources

Telephone: 916-651-9648

California Drinking Water Quality Database Source: Department of Public Health

Telephone: 916-324-2319

The database includes all drinking water compliance and special studies monitoring for the state of California since 1984. It consists of over 3,200,000 individual analyses along with well and water system information.

OTHER STATE DATABASE INFORMATION

California Oil and Gas Well Locations Source: Department of Conservation

Telephone: 916-323-1779

Oil and Gas well locations in the state.

RADON

State Database: CA Radon

Source: Department of Health Services

Telephone: 916-324-2208 Radon Database for California

Area Radon Information

Source: USGS

Telephone: 703-356-4020

The National Radon Database has been developed by the U.S. Environmental Protection Agency

(USEPA) and is a compilation of the EPA/State Residential Radon Survey and the National Residential Radon Survey. The study covers the years 1986 - 1992. Where necessary data has been supplemented by information collected at

private sources such as universities and research institutions.

EPA Radon Zones Source: EPA

Telephone: 703-356-4020

Sections 307 & 309 of IRAA directed EPA to list and identify areas of U.S. with the potential for elevated indoor

radon levels.

PHYSICAL SETTING SOURCE RECORDS SEARCHED

OTHER

Airport Landing Facilities: Private and public use landing facilities

Source: Federal Aviation Administration, 800-457-6656

Epicenters: World earthquake epicenters, Richter 5 or greater

Source: Department of Commerce, National Oceanic and Atmospheric Administration

California Earthquake Fault Lines: The fault lines displayed on EDR's Topographic map are digitized quaternary fault lines, prepared in 1975 by the United State Geological Survey. Additional information (also from 1975) regarding activity at specific fault lines comes from California's Preliminary Fault Activity Map prepared by the California Division of Mines and Geology.

STREET AND ADDRESS INFORMATION

© 2010 Tele Atlas North America, Inc. All rights reserved. This material is proprietary and the subject of copyright protection and other intellectual property rights owned by or licensed to Tele Atlas North America, Inc. The use of this material is subject to the terms of a license agreement. You will be held liable for any unauthorized copying or disclosure of this material.

APPENDIX

E

Sherman and Garbani Road

Garbani Road Menifee, CA 92584

Inquiry Number: 4483961.3

December 04, 2015

Certified Sanborn® Map Report



Certified Sanborn® Map Report

12/04/15

Site Name: Client Name:

Sherman and Garbani Road

Garbani Road Menifee, CA 92584 Rainwater Consulting 24051 Golden Pheasant Lane

Murrieta, CA 92562

EDR Inquiry # 4483961.3 Contact: Tim Doyle



The Sanborn Library has been searched by EDR and maps covering the target property location as provided by Rainwater Consulting were identified for the years listed below. The Sanborn Library is the largest, most complete collection of fire insurance maps. The collection includes maps from Sanborn, Bromley, Perris & Browne, Hopkins, Barlow, and others. Only Environmental Data Resources Inc. (EDR) is authorized to grant rights for commercial reproduction of maps by the Sanborn Library LLC, the copyright holder for the collection. Results can be authenticated by visiting www.edrnet.com/sanborn.

The Sanborn Library is continually enhanced with newly identified map archives. This report accesses all maps in the collection as of the day this report was generated.

Certified Sanborn Results:

Site Name: Sherman and Garbani Road

Address: Garbani Road City, State, Zip: Menifee, CA 92584

Cross Street:

P.O. # 120415A
Project: Garbani Road
Certification # F04E-4EEB-AA87

UNMAPPED PROPERTY

This report certifies that the complete holdings of the Sanborn Library, LLC collection have been searched based on client supplied target property information, and fire insurance maps covering the target property were not found.



Sanborn® Library search results Certification # F04E-4EEB-AA87

The Sanborn Library includes more than 1.2 million fire insurance maps from Sanborn, Bromley, Perris & Browne, Hopkins, Barlow and others which track historical property usage in approximately 12,000 American cities and towns. Collections searched:

✓ Library of Congress

✓ University Publications of America

✓ EDR Private Collection

The Sanborn Library LLC Since 1866™

Limited Permission To Make Copies

Rainwater Consulting (the client) is permitted to make up to FIVE photocopies of this Sanborn Map transmittal and each fire insurance map accompanying this report solely for the limited use of its customer. No one other than the client is authorized to make copies. Upon request made directly to an EDR Account Executive, the client may be permitted to make a limited number of additional photocopies. This permission is conditioned upon compliance by the client, its customer and their agents with EDR's copyright policy; a copy of which is available upon request.

Disclaimer - Copyright and Trademark notice

This Report contains certain information obtained from a variety of public and other sources reasonably available to Environmental Data Resources, Inc. It cannot be concluded from this Report that coverage information for the target and surrounding properties does not exist from other sources. NO WARRANTY EXPRESSED OR IMPLIED, IS MADE WHATSOEVER IN CONNECTION WITH THIS REPORT. ENVIRONMENTAL DATA RESOURCES, INC. SPECIFICALLY DISCLAIMS THE MAKING OF ANY SUCH WARRANTIES, INCLUDING WITHOUT LIMITATION, MERCHANTABILITY OR FITNESS FOR A PARTICULAR USE OR PURPOSE. ALL RISK IS ASSUMED BY THE USER. IN NO EVENT SHALL ENVIRONMENTAL DATA RESOURCES, INC. BE LIABLE TO ANYONE, WHETHER ARISING OUT OF ERRORS OR OMISSIONS, NEGLIGENCE, ACCIDENT OR ANY OTHER CAUSE, FOR ANY LOSS OF DAMAGE, INCLUDING, WITHOUT LIMITATION, SPECIAL, INCIDENTAL CONSEQUENTIAL, OR EXEMPLARY DAMAGES. ANY LIABILITY ON THE PART OF ENVIRONMENTAL DATA RESOURCES, INC. IS STRICTLY LIMITED TO A REFUND OF THE AMOUNT PAID FOR THIS REPORT. Purchaser accepts this Report "AS IS". Any analyses, estimates, ratings, environmental risk levels or risk codes provided in this Report are provided for illustrative purposes only, and are not intended to provide, nor should they be interpreted as providing any facts regarding, or prediction or forecast of, any environmental risk for any property. Only a Phase I Environmental Site Assessment performed by an environmental professional can provide information regarding the environmental risk for any property. Additionally, the information provided in this Report is not to be construed as legal advice.

Copyright 2015 by Environmental Data Resources, Inc. All rights reserved. Reproduction in any media or format, in whole or in part, of any report or map of Environmental Data Resources, Inc., or its affiliates, is prohibited without prior written permission.

EDR and its logos (including Sanborn and Sanborn Map) are trademarks of Environmental Data Resources, Inc. or its affiliates. All other trademarks used herein are the property of their respective owners.

Wednesday, December 16, 2015 10:11:54

Search Again

Water District:

Fema Flood Plan:

Property Information Center

EMWD

FLOOD ZONE X

Property Information for the 2014-2015 tax year as of January 1, 2014

Property Informa	tion	Assessed Value Information	on
Parcel Number: Property Address: Legal Description: Property Type: Assessment Description Year Built Square Feet: Bedroom: Bath: Pool:	360350006-9 Lot G PM 087/009 PM 1352 N/A on: N/A 0000 N/A N/A N/A N/A N	Land	713,514 713,514 713,514 360350006-9 026-014 0-00 1999
Lot Size:	17.94 Acres	View Parcel Map	
Sales Information Last Recorded Docume Recording Number: Related Property In	ent:09/2005 0313643		
City Sphere: Supervisorial District: Landuse Designation: Agriculture Preserve: School District:	· ·	Tax Assessment District N/A	

Parcel Number: 360350006-9

Map Book: 360

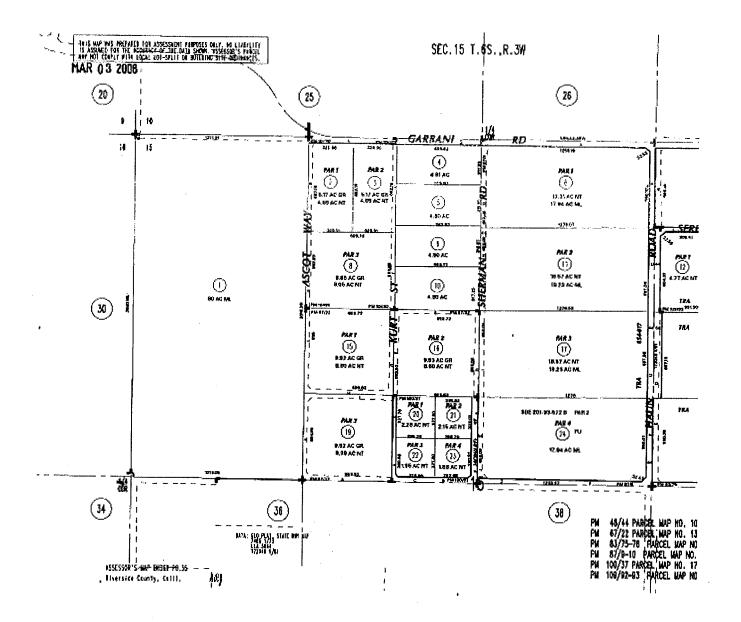
Page/Block: 350

Parcel: 6

Check Digit: 9

HOW TO READ THE ASSESSOR'S MAP PAGE

The numerical parcel number on a map page consists of three main segments. The first three digits is the map book number. The second set of three numbers is the page/block number, and the third segment identifies the parcel number.



APPENDIX

F



ENVIRONMENTAL SITE ASSESSMENT TRANSACTION SCREEN QUESTIONNAIRE

This document is an excerpt of Practice E1528-06: Standard Practice for Environmental Site Assessments: Transaction Screen Process, which is under the jurisdiction of ASTM Committee E50 on Environmental Assessment as is the direct responsibility of Subcommittee E50.02 on Commercial Real Estate Transactions. This questionnaire represents only Sections 5 and 6 of Practice E 1528-06 and should not be construed as being the complete standard. It is necessary to refer to the full standard prior to using this questionnaire. COPYRIGHT@ 2006 ASTM INTERNATIONAL, West Conshohocken, PA. Prior edition copyrighted 2000. Stock # ADJE152806. For the complete standard, or to order additional copies of this questionnaire, contact ASTM Customer service at (610) 832-9585.

5. Introduction to Transaction Screen Questionnaire

- 5.1 Process—The transaction screen process consists of asking questions contained within the transaction screen questionnaire of owners and occupants of the property, observing site conditions at the property with direction provided by the transaction screen questionnaire, and, to the extent reasonably ascertainable, conducting limited research regarding certain government records and certain standard historical sources. The questions asked of overpants.
- 5.2 Guide--The transaction screen questionnaire is followed by a guide designed to assist the person completing the transaction screen questionnaire. The guide to the transaction screen questionnaire is set out in Sections 7-10 of this practice. The guide is divided into three sections: Guide for Owner/Occupant Inquiry, Guide to Site Visit, and Guide to Government Records/Historical Sources Inquiry.
- 5.2.1 To assist the *user*, its employee or agent, or the preparer in preparing a report, the guide repeats each of the questions set out in the *transaction screen questionnaire* in both the guide for *owner/occupant* inquiry and the guide to *site visit*. The questions regarding government records/historical sources inquiry are also repeated in the guide to that section.
- 5.2.2 The guide also describes the procedures to be followed to determine if reliance upon the information in a prior *transaction screen* is appropriate under this practice.
- 5.2.3 A user, his employee or agent, or preparer conducting the transaction screen process should not use the transaction screen questionnaire without reference to or without familiarity with the guide based on prior use of the guide.
- 5.3 The user may either conduct the transaction screen process, or delegate it to an employee or agent or may contract with a third party to prepare the questionnaire on behalf of the user. No matter who prepares the questionnaire, the user remains responsible for the decision to conduct limited environmental due diligence and the impact of that decision on risk management.
- 5.4 The *preparer* conducting the *transaction screen* process should use good faith efforts in determining answers to the questions set forth in the *transaction screen questionnaire*. The *user* should take time and care to check whatever records are in the *user's* possession and forward relevant information or specialized knowledge to the *preparer*.
- 5.5 Knowledge—All answers should be given to the best of the owner's or occupant's knowledge. The most knowledgeable person available should be chosen to answer the questions.
- 5.5.1 While the person conducting the *transaction screen* has an obligation to ask the questions in the *transaction screen questionnaire*, others may have no obligation to answer them.
- 5.5.2 The transaction screen questionnaire and the transaction screen guide sometimes include the phrase "to the best of your knowledge." This phrase does not impose a constructive knowledge standard. It is intended as an assurance to the person being questioned that he or she is not obligated to search out information he or she does not currently have in order to answer the particular question.

- 5.6 Conclusions Regarding Afirmative or Unknown Answers-Once a transaction screen questionnaire has been completed, it shall be presented to the user. Subject to 5.6 through 5.7, an affirmative, unknown, or no response is presumed to be a potential environmental concern. If any of the questions set forth in the transaction screen questionnaire are answered in the affirmative, the preparer must document the reason for the affirmative answer. If any of the questions are not answered or the answer is unknown, the user should document such nonresponse or answer of unknown and evaluate it in light of the other information obtained in the transaction screen process, including, in particular, the site visit and the government recordslhistorical sources inquiry. If the user decides no further inquiry is warranted after receiving no response, an answer of unknown, or an affirmative answer, the user must document the reasons for any such conclusion
- 5.6.1 Upon obtaining an affirmative answer, an answer of unknown or no response, the *user* should first refer to the guide. The guide may provide sufficient explanation to allow a *user* to conclude that no further inquiry is appropriate with respect to the particular question.
- 5.6.2 If the guide to a particular question does not, in itself, permit a user to conclude that no further inquiry is appropriate, then the user should consider other information obtained from the transaction screen process relating to this question. For example, while on the site performing a site visit, a person may find a storage tank on the property and therefore answer Question 10 of the transaction screen questionnaire in the affirmative. However, during or subsequent to the owner/occupant inquiry, the owner may establish that substances now or historically contained in the tank (for example, water) are not likely to cause contamination.
- 5.6.3 If either the guide to the question or other information obtained during the *transaction screen process* does not permit a *user* to conclude no further inquiry is appropriate with respect to such question, then the user must determine, in the exercise of the *user's* reasonable business judgment, based upon the totality of unresolved affirmative answers or answers of unknown received during the *transaction screen process*, whether further inquiry may be limited to those specific issues identified as of concern.
- 5.7 Presumption--A presumption exists that further inquiry is necessary if an affirmative answer is given to a question or because the answer was unknown or no response was given. In rebutting this presumption, the user should evaluate information obtained from each component of the transaction screen process and consider whether sufficient information has been obtained to conclude that no further inquiry is necessary. The user must determine, in the exercise of the user's reasonable business judgment, the scope of such further inquiry.
- 5.8 Further Inquiry--Upon completing the transaction screen questionnaire, if the user concludes that further inquiry or action is needed (for example, consult with an environmental consultant, contractor, governmental authority, or perform additional governmental and/or historical records review), the user should proceed with such inquiry. (Note that if the user determines to proceed with a Phase I Environment Site Assessment, the user may apply the current Practice E 1527 or alternatively the provisions of EPA's regulation "Standards and Practices for All Appropriate Inquiries," 40 C.F.R. Part 312.)
- 5.9 Signature--The user and the preparer of the transaction screen questionnaire must complete and sign the questionnaire as provided at the end of the questionnaire.

6. Transaction Screen Questionnaire

6.1 Persons to Be Questioned-The following questions should be asked of (1) the current owner of the property, (2) any major occupant of the property or, if the property does not have any major occupants, at least 10 % of the occupants of the property, and (3) in addition to the current owner and the occupants identified in (2), any occupant likely to be using, treating, generating, storing, or disposing of hazardous substances or petroleum products on or from the property. A major occupant is any occupant using at least 40 % of the leasable area of the property or any anchor tenant when the property is a

shopping center. In a multifamily property containing both residential and commercial uses, the preparer does not need to ask questions of the residential occupants. The preparer should ask each person to answer all questions to the best of the respondent's actual knowledge and in good faith. When completing the site visit column, the preparer should be sure to observe the property and any buildings and other structures on the property. The guide to this transaction screen questionnaire (see Sections 7-10) provides further details on the appropriate use of this questionnaire. (See Note 2.) NOTE 2-Unk = "unknown" or "no response."

Description of Site Address:

APN	360-350-006,	Riverside,	Ca
-----	--------------	------------	----

Corner of Garbani and Haun Roads

Question	Owner	Occupants Observed Duri (if applicable) Site Visit	ng If yes, provide description
la. Is the property used for an industrial use?	Yes No Unk	Yes No Unk Yes No	
1b. Is any adjoining property used for an industrial use?	Yes No Unk	Yes No Unk Yes No	
2a. Did you observe evidence or do you have any prior knowledge that the property has been used for an industrial use in the past?	Yes No Unk	Yes No Unk Yes No	
2b. Did you observe evidence or do you have any prior knowledge that any adjoining property has been used for an industrial use in the past?	Yes No Unk	Yes No Unk Yes No	
3a. Is the property used as a gasoline station, motor repair facility, commercial printing facility, dry cleaners, photo developing laboratory, junkyard or landfill, or as a waste treatment, storage, disposal, processing, or recycling facility (if applicable, identify which)?	Yes No Unk	Yes No Unk Yes No	
3b. Is any adjoining property used as a gasoline station, motor repair facility, commercial printing facility, dry cleaners, photo developing laboratory, junkyard or landfill, or as a waste treatment, storage, disposal, processing, or recycling facility (if applicable, identify which)?	Yes No Unk	Yes No Unk Yes No	
4a. Did you observe evidence or do you have any prior knowledge that the property has been used as a gasoline station, motor repair facility, commercial printing facility, dry cleaners, photo developing laboratory, junkyard or landfill, or as a waste treatment, storage, disposal, processing, or recycling facility (if applicable, identify which)?	Yes No Unk	Yes No Unk Yes No	
4b. Did you observe evidence or do you have any prior knowledge that any adjoining property has been used as a gasoline station, motor repair facility, commercial printing facility, dry cleaners, photo developing laboratory, junkyard or landfill, or as a waste treatment, storage, disposal, processing, or recycling facility (if applicable, identify which)?	Yes No Unk	Yes No Unk Yes No	
5a. Are there currently any damaged or discarded automotive or industrial batteries, pesticides, paints, or other chemicals in individual containers of >5 gal (19 L) in volume or 50 gal (190 L) in the aggregate, stored on or used at the property or at the facility?	Yes No Unk	Yes No Unk Yes No	
5b. Did you observe evidence or do you have any prior knowledge that there have been previously any damaged or discarded automotive or industrial batteries, or pesticides, paints, or other chemicals in individual containers of >5 gal (19 L) in volume or 50 gal (190 L) in the aggregate, stored on or used at the property or at the facility?	Yes No Unk	Yes No Unk Yes No	
6a. Are there currently any industrial drums (typically 55 gal (208 L)) or sacks of chemicals located on the property or at the facility?	Yes No Unk	Yes No Unk Yes No	
6b. Did you observe evidence or do you have any prior knowledge that there have been previously any industrial drums (typically 55 gal (208 L)) or sacks of chemicals located on the property or at the facility?	Yes No Unk	Yes No Unk Yes No	
7a. Did you observe evidence or do you have any prior knowledge that fill dirt has been brought onto the property that originated from a contaminated site?	Yes No Unk	Yes No Unk Yes No	

^{&#}x27;Unik = "unknown" or "no response"

Copyright 0 2006 ASTM INTERNATIONAL, West Conshohocker, PA

This document is an except of E 1528-06; Standard Practice for Environmental Site Assessments: Transaction Screen Process, which is under the jurisdiction of ASTM Committee E50 on Environmental Assessments and is the direct responsibility of Subcommittee E50.02 on Commercial Real Estate Transactions. This questionaire represents only Sections 5 and 6 of Practice E 1528-06 and should not be construed as being the complete standard. It isnecessary to refer to the full standard prior to using this questionaire, For the complete standard, or lo order additional copies of this questionaire, contact ASTM Customer Service at (610) 832-9585.

Question	Owner	Occupants (if applicable)	Observed During Site Visit	If yes, provide description
7b. Did you observe evidence or do you have any prior knowledge that fill dirt has been brought onto the property that is of an unknown origin?	Yes No Unk	Yes No Unk	Yes No	
8a. Are there currently any pits, ponds, or lagoons located on the property in connection with waste treatment or waste disposal?	Yes No Unk	Yes No Unk	Yes No	
8b. Did you observe evidence or do you have any prior knowledge that there have been previously, any pits, ponds, or lagoons located on the property in connection with waste treatment or waste disposal?	Yes No Unk	Yes No Unk	Yes No	Ŷ
9a. Is there currently any stained soil on the property?	Yes No Unk	Yes No Unk	Yes No	
9b. Did you observe evidence or do you have any prior knowledge that there has been previously, any stained soil on the property?	Yes No Unk	Yes No Unk	Yes No	
10a. Are there currently any registered or unregistered storage tanks (above or underground) located on the property?	Yes No Unk	Yes No Unk	Yes No	
10b. Did you observe evidence or do you have any prior knowledge that there have been previously, any registered or unregistered storage tanks (above or underground) located on the property?	Yes No Unk	Yes No Unk	Yes No	
11a. Are there currently any vent pipes, fill pipes, or access ways indicating a fill pipe protruding from the ground on the property or adjacent to any structure located on the property?	Yes No Unk	Yes No Unk	Yes No	
11b. Did you observe evidence or do you have any prior knowledge that there have been previously, any vent pipes, fill pipes, or access ways indicating a fill pipe protruding from the ground on the property or adjacent to any structure located on the property?	Yes No Unk	Yes No Unk	Yes No	
12a. Is there currently evidence of leaks, spills or staining by substances other than water, or foul odors, associated with any flooring, drains, walls, ceilings, or exposed grounds on the property?	Yes No Unk	Yes No Unk	Yes No	
12b. Did you observe evidence or do you have any prior knowledge that there have been previously any leaks, spills, or staining by substances other than water, or foul odors, associated with any flooring drains, walls, ceilings or exposed grounds on the property?	Yes No Unk	Yes No Unk	Yes No	
13a. If the property is served by a private well or non-public water system, is there evidence or do you have prior knowledge that contaminants have been identified in the well or system that exceed guidelines applicable to the water system?	Yes No Unk	Yes No Unk	Yes No	
13b. If the property is served by a private well or non-public water system, is there evidence or do you have prior knowledge that the well has been designated as contaminated by any government environment health agency?	Yes No Unk	Yes No Unk	Yes No	
14. Does the owner or occupant of the property have any knowledge of environmental liens or governmental notification relating to past or recurrent violations of environmental laws with respect to the property or any facility located on the property?	Yes No Unk	Yes No Unk		
15a. Has the owner or occupant of the property been informed of the past existence of hazardous substances or petroleum products with respect to the property or any facility located on the property?	Yes No Unk	Yes No Unk		1
15b. Has the owner or occupant of the property been informed of the current existence of hazardous substances or petroleum products with respect to the property or any facility located on the property?	Yes No Unk	Yes No Unk		
15c. Has the owner or occupant of the property been informed of the past existence of environmental violations with respect to the property or any facility located on the property?	Yes No Unk	Yes No Unk		
15d. Has the owner or occupant of the property been informed of the current existence of environmental violations with respect to the property or any facility located on the property?	Yes No Unk	Yes No Unk		

Copyright m 2006 ASTM INTERNATIONAL, West Conshohocken, PA This document is an excerpt of E 1528-06; Standard Practice for Environmental Site Assessments: Transaction Screen Process, which is under the jurisdiction of ASTM Committee E50 on Environmental Assessments and is the direct responsibility of Subcommittee E50.02 on Commercial Real Estate Transactions. This questionaire represents only Sections 5 and 6 of Practice E 1528-06 and should not be construed as being the complete standard. It is necessary to refer to the full standard prior to using this questionaire. For the complete standard, or to order additional copies of this questionaire, contact ASTM Customer Service at (610) 832-9585.

Question	Owner	Occupants (if applicable)	Observed During Site Visit	If yes, provide description	
16. Does the owner or occupant of the property have any knowledge of any environmental site assessment of the property or facility that indicated the presence of hazardous substances or petroleum products on, or contamination of, the property or recommended further assessment of the property?	Yes No Unk	Yes No Unk			
17. Does the owner or occupant of the property know of any past, threatened, or pending lawsuits or administrative proceedings concerning a release or threatened release of any hazardous substance or petroleum products involving the property by any owner or occupant of the property?	Yes No Unk	Yes No Unk			
18a. Does the property discharge waste-water (not including sanitary waste or storm water) onto or adjacent to the property and/or into a storm water system?	Yes No Unk	Yes No Unk	Yes No		
18b. Does the property discharge waste water (not including sanitary waste or storm water) onto or adjacent to the property and/or into a sanitary sewer system?	Yes No Unk	Yes No Unk	Yes No	·	
19. Did you observe evidence or do you have any prior knowledge that any hazardous substances or petroleum products, unidentified waste materials, tires, automotive or industrial batteries, or any other waste materials have been dumped above grade, buried and/or burned on the property?	Yes No Unk	Yes No Unk	Yes No		
20. Is there a transformer, capacitor, or any hydraulic equipment for which there are any records indicating the presence of PCBs?	Yes No Unk	Yes No Unk	Yes No		
Government Reco	ords/Historical Sou guide, Section 10)	ırces Inquiry			
21. Do any of the following federal, state, or tribal government record systems list the property within the search distance noted below (where available):	roperty or any	Approximate Minim miles (kil			
Federal NPL site		1.0		Yes No 💽	}
Federal Delisted NPL site		0.5		Yes No 💽	;
Federal CERCLIS		0.5		Yes 🔵 No 💽	ı
Federal CERCLIS NFRAP site		0.5		Yes No 💽	<i>†</i>
Federal RCRA CORRACTS facilities		1.0		Yes 🦳 No 💽	ı
Federal RCRA non-CORRACTS TSD		0.5		Yes No 💽	<i>}</i>
Federal RCRA generators		property as	nd adjoining properties	Yes No 🕡	ŀ
Federal institutional control/engineering control registries		property or	nly		
Federal ERNS	,	property of	nly	Yes 🦳 No 💽	}
State and tribal lists of hazardous waste sites identified for investigation or re	mediation:				
State-and tribal-equivalent NPL		1.0		Yes 🦳 No 💽)
State-and tribal-equivalent		0.5		Yes 🦳 No 💽	;
State-and tribal-landfill andlor solid waste disposal site lists		0.5		Yes 🦳 No 💽	j
State-and tribal-leaking storage tank lists		0.5		Yes No 💽)
State and tribal registered storage tank lists		property as	nd adjoiningproperties	Yes No No)
State and tribal institutional controllengineering control registries		property of	aly	Yes No 💽)
State and tribal voluntary cleanup sites		0.5		Yes No 💽)
State and tribal Brownfield sites		0:5		Yes No 📵)
22. Based upon a review of fire insurance maps (10.2.3) or local street directories (10.2.3 guide, are any buildings or other improvements on the property or on an adjoining proper used for an industrial use or uses likely to lead to contamination of the property?		and the second s	res No 🕥 Una	available 🔘	

Result Clear

The Owner questionnaire answers were provided was completed by:	The Government Records and Historical Sources Inquiry questionnaire was completed by:
Name	
Title	Title C. 1 14
Firm	
Address	ACCITIVATED TO THE PARTY OF THE
	2 1001 Golden I Medsdate 27 Me
Phone Number	Murrieta, Ca 92562
Date	Phone Number 951-219-4752
Role (s) at the site	Date 12/14/15
Number of years at the site	Role (s) at the site ESA
Relationship to use (e.g. principal, employee, agent, consultant)	Number of years at the site Relationship to use (e.g. principal, employee, agent, Employee
	consultant)
The Occupant questionnaire answers were provided by:	User's relationship to the site (for example, owner, prospective purchaser, lender, etc.)
Name	If the preparer (s) is different from the user, complete the
Title	following:
Firm	Name of User
Address	User's Address
Phone Number	
Dota	User's Phone Number
Role (s) at the site	Copies of the completed questionnaires have been filed at:
Number of years at the site	
Realationship to use (e.g. principal, employee, agent, consultant)	
he Site Visit questionnaire was completed by:	Copies of the completed questionnaires have been mailed or delivered to:
Name	
Title	
Firm	
Address	Preparer represents that to the best of the preparer's knowledge the above statements and facts are true and correct and to the best of the preparer's actual knowledge no material facts have been suppressed
Phone Number	or misstated.
Date	Signature: William Doyle
Role (s) at the site	Date: 12/14/2015
Number of years at the site	Signature:
Realationship to use (e.g. principal, employee, agent, consultant)	Date:
	Signature:
It is the user's responsibility to draw conclusions regarding afirmative or unknown answers.	Date:
with the tall	

Copyright b 2006 ASTM INTERNATIONAL, West Conshohoken, PA This document is an excerpt of E 1528-06; Standard Practice for Environmental Site Assessments: Transactions Screen Process, which is under the jurisdiction of ASTM Committee E50 on Environmental Assessments and is the direct responsibility of Subcommittee E50.02 on Commercial Real Estate Transactions. This questionaire represents only Sections 5 and 6 of Practice E 1528-06 and should not be construed as being the complete standard. It is necessary to refer to the full standard prior to using this questionaire. For the complete standard, or to order additional copies of this questionaire, contact ASTM Customer Service at (610) 832-9585

To order additional copies of this questionaire, contact ASTM International, Customer Service.

phone: (610) 832-9585 fax: (610) 9555 e-mail: service@astm.org



100 Barr Harbor Drive PO Box C700 West Conshohocken, PA 19428-2959