Oil and Gas Leasing and Development Resource Management Plan Amendment Public Meetings Summary Report

Prepared for:
Bureau of Land Management
Central Coast Field Office



Prepared by:



April 2017

Contents

Intro	oduction	1
1.1	Purpose of Comment Period	1
1.2	Summary of the Project	1
Publ	ic Outreach and Meetings	3
2.1	Outreach	3
2.2	Public Meetings	3
	Meeting Location	3
	Press Release	4
Com	ments Received	5
3.1	Oral Comments	5
	March 14, 2017, Meeting in Coalinga	5
	Air Quality	5
	Climate Change	5
	Public Health and Safety	5
	Seismicity	5
	Water Use and Contamination	5
	March 15, 2017, Meeting in Hollister	6
	Air Quality	6
	Climate Change	6
	Public Health and Safety	6
	,	
	·	
	S .	
	,	
	·	
	Wildlife and the Environment	8
	1.1 1.2 Publ 2.1 2.2	1.2 Summary of the Project

Appendices

Appendix A Public Meeting Sign-in Sheets and Speaker Cards

Appendix B Meeting Handouts (Project Fact Sheet and Meeting Presentation)

1. Introduction

This Public Meetings Summary Report documents the public meetings conducted by the U.S. Bureau of Land Management (BLM) for the Central Coast Field Office (CCFO) Draft Resources Management Plan Amendment and Environmental Impact Statement (RMPA/EIS) for Oil and Gas Leasing and Development. The Draft RMPA/EIS was published on January 6, 2017 and analyzes the effects of alternative oil and gas management approaches on lands with Federal mineral estate within the CCFO and evaluates the potential environmental impacts of the project in compliance with the National Environmental Policy Act (NEPA). The purpose of the amendment to the 2007 Resource Management Plan (RMP) is to determine which BLM-managed lands or subsurface Federal minerals are open or closed to oil and gas leasing and which restrictions apply to protect specific resources. The RMPA would not authorize any actual drilling for exploration or development of oil and gas resources. Actual drilling authorization would be analyzed on a site-specific basis dependent on the project specifications before the BLM at that time.

A Notice of Intent (NOI) was published in the Federal Register for the RMPA/EIS on August 5, 2013. The official scoping period began with the publication of the NOI continued for 207 days (ending on February 28, 2014). During the public scoping period, the public was invited to submit oral and written comments to the BLM on the scope of the RMPA/EIS and to identify issues that should be addressed in the environmental document. Four public meetings were held for the RMPA/EIS during the public scoping period on January 29, February 4, February 11, and February 12 of 2014. A Social and Economic Workshop was held on February 4, 2015, in Monterey County, one of the twelve counties located in the Decision Area to provide input on the social and economic analysis for the RMPA/EIS.

In order to provide the public with an opportunity to comment on the completed Draft RMPA/EIS, the BLM is holding a 90-day public comment period from January 6, 2017 to April 6, 2017. Substantive comments could lead to changes in one or more of the alternatives or in the analysis of environmental consequences. A press release was released on February 21, 2017, notifying interested parties of the planned public meetings concerning the project. This report documents the issues and concerns expressed orally during the three public comment meetings held March 14-16, 2017.

1.1 Purpose of Comment Period

The intent of the comment period is to provide the public with an opportunity to review the Draft RMPA and EIS and provide feedback on the analysis. The BLM invites and encourages comments on alternatives, objectives, and actions described in the Draft RMPA/EIS. The Proposed RMPA may reflect changes or adjustments based on information received during public comment, new information, or changes in BLM policies or priorities.

Written comments received during the comment period are a part of the public record. BLM officials were present at the public meetings and notes were taken on all public comments raised at these meetings. The oral comments will be considered in preparing the Proposed RMPA and Final EIS. However, the public meetings were not recorded and the oral comments will not be individually responded to in the Proposed RMPA and Final EIS.

1.2 Summary of the Project

The CCFO RMPA/EIS for Oil and Gas Leasing and Development analyzes the effects of alternative oil and gas management approaches on lands with Federal mineral estate within the CCFO Planning Area. The current management decisions for oil and gas resources are described in the RMP for the Southern

April 2017 1

Diablo Mountain Range and Central Coast of California. The Decision Area for the RMPA includes approximately 793,000 acres of BLM-administered subsurface mineral estate underlying public lands or split estate lands within the CCFO Planning Area, or the geographical boundaries of the CCFO. This includes 6.8 million acres of Federal, State, and private lands across all or portions of the 12 counties in western-central California:

■ Alameda	■ Monterey	■ San Mateo
■ Contra Costa	■ San Benito	■ Santa Clara
■ Fresno	■ San Francisco	■ Santa Cruz
■ Merced	■ San Joaquin	■ Stanislaus

The RMP Amendment describes which lands are open or closed to oil and gas leasing, defines leasing restrictions to protect resources, and does *not* authorize drilling for oil and gas resources.

2 April 2017

2. Public Outreach and Meetings

This section describes the methods used to notify the public and agencies about the public comment process conducted for the Draft RMPA/EIS. It outlines how information was made available for public review and identifies the different avenues available for providing comments on the project (i.e., meetings, email, mail, and phone).

2.1 Outreach

Project Information and Communication

In addition to public meetings, the BLM provides opportunities for the public to ask questions and/or comment on the Draft RMPA/EIS. The BLM established a project-specific website to provide ongoing information about the proposed project, including project details, current project progress, and avenues for communication. The BLM Project manager, Sky Painter Murphy, can be contacted via email at BLM_CA_OGEIS@blm.gov or by phone at (831) 582-2231. The website will remain a public information resource and will announce project updates. The website address is:

https://eplanning.blm.gov/epl-front-

office/eplanning/planAndProjectSite.do?methodName=dispatchToPatternPage¤tPageId=96878

O

https://tinyurl.com/jhsrwrp

Distribution List/Database

The mailing list/database for the RMPA/EIS was updated after the public meetings and was reviewed to confirm all meeting attendees and all individuals, organizations, and agencies that provided comments are on the list. This mailing list will continue to be used and updated throughout the environmental review process to ensure that all interested parties are notified of key project milestones.

2.2 Public Meetings

The BLM held three public meetings on March 14, 15, and 16, 2017. The three meetings provided an opportunity for the public, community and interest groups, and government agencies to obtain more information on the project, learn more about the NEPA environmental review processes, ask questions regarding the project, and provide comment on the RMPA/EIS.

Meeting Location

Table 1 presents information about the public meetings held for the Draft RMPA/EIS during the public comment period. Handouts and information materials available at the meeting were:

- PowerPoint Presentation (see Appendix B)
- Project Fact Sheet (see Appendix B)
- Self-Addressed Comment Form
- Speaker Registration Card

April 2017 3

Table 1. Public Meetings			
Date and Time	Location	Signed-in	Speakers
Tuesday, March 14, 2017 6 pm to 8 pm	Coalinga Harris Ranch 24505 West Dorris Avenue Coalinga, CA 93210	9	3
Wednesday, March 15, 2017 4 pm to 6 pm	Hollister San Juan Oaks Golf Club 3825 Union Road Hollister, CA 95023	54	22
Thursday, March 16, 2017 4 pm to 6 pm	Salinas California State University Monterey Bay at Salinas City Center 1 Main Street Salinas, CA 93901	50	29

Other information made available for public review during the public comment meetings included an overview map of the RMPA/EIS Decision Area, figures depicting each of the five alternatives presented in the Draft RMPA/EIS, and a series of display boards that showed active oil and gas wells, oil and gas leasing areas, oil and gas potential, air basins, area hydrology, and fluid materials leasing.

Press Release

The BLM issued an online press release announcing the start of the public comment period as well as the date, time, and location of the three public meetings. The press release can be found on the BLM website at: https://www.blm.gov/press-release/blm-announces-public-meetings-draft-plan-oil-and-gas-leasing-central-california.

4 April 2017

3. Comments Received

A total of 54 individuals presented oral comments during the three public meetings. This section summarizes the key issues raised at each public meeting.

3.1 Oral Comments

March 14, 2017, Meeting in Coalinga

The BLM held a Draft RMPA/EIS on March 14, 2015, at Harris Ranch from 6pm to 8pm. After a brief presentation, the BLM opened the meeting to public comments on the RMPA/EIS. Public comments organized by key themes are summarized below.

Air Quality

Concerns associated with air quality were primarily related to the higher level of methane in gas extracted via hydraulic fracturing compared to conventional gas and the need for PM_{2.5} flaring to be regulated.

Climate Change

Speakers voiced concerns about the continued intensification and acceleration of climate change through the pursuit of more fossil fuels, and also expressed the need to pursue more renewable energy.

Public Health and Safety

A speaker expressed concern about the physical dangers of gas extracted via hydraulic fracturing related to the transportation risks of transporting gas due to the higher volatility of gas compared to crude oil, and the risks to existing pipelines due to the potential increased flow of gas through the pipes as a result of increased gas extraction.

Seismicity

Speakers expressed concerns associated with increased seismicity caused by hydraulic fracturing, citing Oklahoma as an example.

Water Use and Contamination

Speakers expressed concerns associated with water use and contamination related to the need for large amounts of water for hydraulic fracturing, wastewater disposal from hydraulic fracturing, the potential leaching of wastewater from hydraulic fracturing in groundwater used for crop irrigation, the resulting impacts of leached wastewater in groundwater on human health, and the unsuccessfulness of enhanced oil recovery (as observed through the attempts in Kern County).

April 2017 5

March 15, 2017, Meeting in Hollister

The BLM held a public comment meeting for the Draft RMPA/EIS on March 15, 2015, at San Juan Oaks Golf Club from 4pm to 6pm. After a brief presentation, the BLM opened the meeting to public comments about the RMPA/EIS. Public comments organized by key themes are summarized below.

Air Quality

Concerns associated with air quality were primarily related to the increased occurrences of asthma in areas surrounding oil and gas wells and the overall quality of the air.

BLM Mission Statement

Speakers expressed concern that moving forward with approval of the RMPA/EIS and supporting continued extraction of oil and gas would go against the BLM Mission Statement: "to sustain the health, diversity, and productivity of America's public lands for the use and enjoyment of present and future generations."

Climate Change

Speakers voiced concerns related to the continued intensification and acceleration of climate change through the pursuit of more fossil fuels. In addition, speakers expressed the need to pursue more renewable energy.

Local Laws

Numerous speakers stated that the alternatives should be within the parameters of Measure J, BLM should abide by Measures J and Z and the will of the local people, and BLM should not violate local county laws. These concerns were raised by numerous individuals and members of organized groups supporting the passage of Measures J in San Benito County and Measure Z in Monterey County.

Public Health and Safety

A speaker was concerned about the potential for explosions of gas extracted via hydraulic fracturing.

Seismicity

Speakers were concerned about the potential for increased seismicity caused by hydraulic fracturing, and cited Oklahoma as an example.

Water Use and Contamination

Numerous speakers expressed concerns associated with water use and contamination related to the need for large amounts of water for hydraulic fracturing, the disposal of wastewater from hydraulic fracturing, the potential leaching of wastewater from hydraulic fracturing in groundwater used for crop irrigation, and the resulting impacts of leached wastewater in groundwater on human health.

March 16, 2017, Meeting in Salinas

The BLM held a public comment meeting for the Draft RMPA/EIS on March 16, 2015, at California State University Monterey Bay at Salinas City Center from 4pm to 6pm. After a brief presentation, the BLM opened the meeting to public comments about the RMPA/EIS. Public comments received at the Salinas meeting organized by key themes are summarized below.

6 April 2017

Air Quality and Greenhouse Gases

Numerous speakers were concerned about air quality, primarily related to the greater greenhouse gas potential of methane compared to carbon dioxide, the increased occurrences of asthma in areas surrounding oil and gas development, and the overall quality of the air.

Alternatives

Speakers requested that BLM consider an alternative that would not allow hydraulic fracturing, and an alternative that would close all BLM Federal mineral estate to oil and gas leasing.

BLM Mission Statement

Several speakers were concerned that moving forward with approval of the RMPA/EIS and supporting continued extraction of oil and gas would go against the BLM Mission Statement: "to sustain the health, diversity, and productivity of America's public lands for the use and enjoyment of present and future generations."

Climate Change

Numerous speakers voiced concerns related to the continued intensification and acceleration of climate change through the pursuit of more fossil fuels. In addition, speakers expressed the need to pursue more renewable energy.

Environmental Justice

Speakers voiced concerns about potential environmental justice impacts, especially to rural communities.

Local Laws

Numerous speakers stated that BLM should abide by Measures J and Z. That is, BLM should respect the decisions of the local people and BLM should not violate local county laws. These concerns were raised by numerous individuals and members of organized groups supporting the passage of Measures J in San Benito County and Measure Z in Monterey County.

Public Health and Safety

A speaker was concerned about the physical dangers of gas and oil extraction.

Seismicity

Several concerns were voiced about increased seismicity caused by hydraulic fracturing, noting increased seismicity due to hydraulic fracturing activities in Oklahoma.

Water Use and Contamination

Numerous speakers expressed concerns associated with water use and contamination related to the need for large amounts of water for hydraulic fracturing, the disposal of wastewater from hydraulic fracturing, the potential leaching of wastewater from hydraulic fracturing in groundwater used for crop irrigation, and the resulting impacts of leached wastewater in groundwater on human health.

April 2017 7

Wildlife and the Environment

Concerns associated with impact of oil and gas extraction on wildlife and the environment.

8 April 2017

Appendix A

Public Meeting Sign-in Sheets & Speaker Cards



Central Coast Field Office Draft Resource Management Plan Amendment and Draft Environmental Impact Statement for Oil and Gas Leasing and Development March 14, 2017 — Harris Ranch, 24505 West Dorris Avenue, Coalinga

Do you prefer to receive notifications via email? Check here

Name	Affiliation	Address	City, State, Zip	Phone	Email	PLEASE PRINT CLEARLY
Jean Hays		5493 N. Roose	ret Fresno CA 9370	4 559-313-76	74 skyh	orse 3593@sbcelobalone
Megan Lopez	Chernon	9525 Camino M	media Bakersfield y	493311 661654	7970 meo	Jan. Topeza chevron, com
Loren Rager	Cherron		edia Bakersfield, CA 98			en. Vager @ Cherron-con
RON SMITH			Idan Fresno?		3737 —	- '[
Kacy O'Malley	Chevran	9525 Camino	Media Batersfordel	CA 93311 661	-477-1865	Kacyomally @ Chevran. co
			*			
				2		



Sign-In

(Note: If you are already on the mailing list, you do not need to complete your address information.)

Central Coast Field Office Draft Resource Management Plan Amendment and Draft Environmental Impact Statement for Oil and Gas Leasing and Development March 14, 2017 — Harris Ranch, 24505 West Dorris Avenue, Coalinga

Do you prefer to receive notifications via email? Check here Name Affiliation **Address** PLEASE PRINT CLEARLY City, State, Zip Phone (66) 322-4031

Speaker Registration Card (Please Print) Name: Cherylyn Smith Affiliation (if any): Sierra Uub & Fresnans Against Fracking Address: 1230 N. Van Ness Ave City, State, and Zip: Fresno, CA 93728 Phone: (559) 999-9673

Speaker Registration Card
(Please Print)
Name: CATINERINE FAVLER
Affiliation (if any):
Address: 18928 Rb. 400
City, State, and Zip: MADERA, CA. 93636 Phone: (559) 674 - 6990
Phone: (559) (674 - 6990
Email: Elwistordaice @ y=hea
Meeting\Location: ☑ COALINGA ☐ HOLLISTER ☐ SALINAS


Email: cherylynsmitha aol. com



Central Coast Field Office Draft Resource Management Plan Amendment and Draft Environmental Impact Statement for Oil and Gas Leasing and Development March 15, 2017 - San Juan Oaks Golf Club, 3825 Union Road, Hollister

Do you prefer to receive notifications via email? Check here

Name	Affiliation	Address	City, State, Zip	Phone	Email	PLEASE PRINT CLEARLY
WES WHITE	MEASURE	J/Z PO BOX 653	4 SALINAS, CA 931	912 (510)	lucky	agent wes Gyahoo, com
Lynn Figure	CA WIN for As	P.O.Bx 76	IT Tres Pinos CH	9595	35361	tions 4 mas paid. com
Jen Moore		87 Law to	nDr. Milpobas CA	408718 950356053	, kitty	shrink@hotmail.com
Arged head	measare J	1290 Rancho R.	Ad. B-S Hallister, CA,	45023 (88031		285 crye 970@gmeil.com
Sura M Tricos Y	somens march	A	1 - 1 - 1 - 1			soly lunesera Dyohor com
Refuse & C	ellegas	348 ma	sledy Rd Ho		37-30	



Central Coast Field Office Draft Resource Management Plan Amendment and Draft Environmental Impact Statement for Oil and Gas Leasing and Development March 15, 2017 - San Juan Oaks Golf Club, 3825 Union Road, Hollister

-			Do you prefer to	receive notif	ications via ema	il? Check here	1
Name	Affiliation	Address	City, State, Zip	Phone	Email PLEAS	E PRINT CLEARL	Y
Mary H	sia-Coron San	Bento Risin	501 Ricardo Dr	831-72 Aromas	6-3350 mary, h siace	ovon Q g mail.	Com
Elvia Si	Kow Hol	Victor			Elvia garl	ic. Com	. 4
Asael a C	Sutiennes 751	1 Enterpri	se ud Hollister Co				
Maureen,	. // /		esta Holliste		blochie	Charter ne	4
Lean 2				5045			
Anthony &	- 1 1:			045 E	pt-utaga	ducon	1
Rob Berno	sky 445	Olympiat. Marks Dr	Holl., In 95	023 re	ebernos yes	mail con	Y
					- A) ()	



Sign-In

(Note: If you are already on the mailing list, you do not need to complete your address information.)

Central Coast Field Office Draft Resource Management Plan Amendment and Draft Environmental Impact Statement for Oil and Gas Leasing and Development March 15, 2017 – San Juan Oaks Golf Club, 3825 Union Road, Hollister

Do you prefer to receive notifications via email? Check here Name **Affiliation** Address PLEASE PRINT CLEARLY City, State, Zip Phone amgazoesbeglok PO Box 937 831 578-6888 POB 20331 San Jose 95160 sallice paicing ranch com PO Box 8



Central Coast Field Office Draft Resource Management Plan Amendment and Draft Environmental Impact Statement for Oil and Gas Leasing and Development March 15, 2017 – San Juan Oaks Golf Club, 3825 Union Road, Hollister

Do you prefer to receive notifications via email? Check here

Name	Affiliation	Address	City, State, Zip	Phone	Email	PLEASE PRINT CLEARLY
KARI SUL	self	4382 2064	nson ST HOLLISTER	(831) Z13 SSIZ		
Cooks Man		342 Blown	Aus Acomas	83.682-5978	ies.	Mars Bose Bracklose
Utllian MC(que me	561 Saly	Ave Promas	831-726-1729	>	1LD7438@gmail
Sara Steiner		13140 Cies	rega Hollister			Kilosas @ gmail.com
natusku W		5850 San	Felipe 11			matashawest agm
Stephen M	1113	713 He	elendr Holliste	2-(405)802	-534	phennills pgo con E
Ellic Wakest	ield	713 Hele	en Dr Hollist	er (408)464.	1279	phenmills 190 2 gmail. com Wakestield ellie @ 2 gmail. com
Ann Vasqu		120 Daf	fodil Dr, Ho	Mister 831	537	7190 annuasque 15
Mary Zan	men :	7380 Pach	es Pass Alvy	r 851-6	37-	7190 annuasquens a) yahoo. Opt
	0					



Sign-In

(Note: If you are already on the mailing list, you do not need to complete your address information.)

Central Coast Field Office Draft Resource Management Plan Amendment and Draft Environmental Impact Statement for Oil and Gas Leasing and Development March 15, 2017 – San Juan Oaks Golf Club, 3825 Union Road, Hollister

Do you prefer to receive notifications via email? Check here Name Affiliation **Address** PLEASE PRINT CLEARLY City, State, Zip Phone Email 40 Chappell Cir nick b 2018 gmailicom County



Central Coast Field Office Draft Resource Management Plan Amendment and Draft Environmental Impact Statement for Oil and Gas Leasing and Development March 15, 2017 - San Juan Oaks Golf Club, 3825 Union Road, Hollister

Do you prefer to receive notifications via email? Check here

Name	Affiliation	Address	City, State, Zip	Phone	Email PL	EASE PRINT CLEARL	Y
KAthleen	Ruiz	6681 PAMEROPAS	5 KAllister CA.		HATHYRUI	2. Co G mail con	Ü
Polly Here	hes				phpain	heracruzio.com	n D
SETH C		1811 COLE ROM	AROMAS, CA	004	sethcapro	n@razzolink.com	m 🖸
Carolyn He		9723 Blackfo	of 4 9502	γ .		cnandez 1966 agmail.	2
()	te Langsfaff		161	lister 5023			
	the Bio. Div.	1212 Broady		kland, CA 74606 81	510 14.7135	abaygmail - ce	لم أيا
	nor-Cowon		ia Ct. Hollis.			skymc@gmail.com	
	. /	,		1	1,0	garetrebecchia mai	
U)	0		,)*	П



Central Coast Field Office Draft Resource Management Plan Amendment and Draft Environmental Impact Statement for Oil and Gas Leasing and Development March 15, 2017 - San Juan Oaks Golf Club, 3825 Union Road, Hollister

			Do you prefer to	receive notifi	ications via email? Che	eck here
Name	Affiliation	Address	City, State, Zip	Phone	Email PLEASE PRINT	CLEARLY
hael L. Ostrou	USK: OF BASE	55 Sun Tore	1+ Son Tran Bank	831	-2397	
MICHAEL ICE	RHIN SIERRA	CLUB LOWA (ORICIA MICE	9	B CNAIL Com	
Andres SI	reikh 9400	to Center for	Billegical Divis:		847-3738	
Suzanne F	Fellenz Sierr	/	/	+	auntsuzy@ho	tmail com
Reta Roc	4		\$645ler		3 - retarochelle	
Jerry Ma	uenzer Coun	ty of San Ber	1-to 461 454 St Ho	11,3h 95023	jerrymuerze o g	inal.com
Dob S	igAla 955	3 Sante	Lerese Det	ry		
plue a	IBS 3	32 mar	m on u	euster	· CA	
JASON LA	THAM 120	& WELDURY AVE	GILROY CA 95020	1		



Sign-In

(Note: If you are already on the mailing list, you do not need to complete your address information.)

Do you prefer to receive notifications via email? Check here

Central Coast Field Office Draft Resource Management Plan Amendment and Draft Environmental Impact Statement for Oil and Gas Leasing and Development March 15, 2017 – San Juan Oaks Golf Club, 3825 Union Road, Hollister

Name Affiliation Address Phone PLEASE PRINT CLEARLY City, State, Zip 831537-7722 mary janewat not mail. Co lovertree@sbcg/8bc

Speaker Registration Card (Please Print) Name: Alexandra Kluk ff Affiliation (if any): Address: 6 Verduso Are City, State, and Zip: La Salva Beach CA 95076 Phone: Email: Skapidia Gynand, con Meeting Location: COALINGA AHOLLISTER SALINAS

Speaker Registration Card					
(Please Print)					
Name: Suzanne Fellenz					
Affiliation (if any):					
Address: 50/0 Montreal Dr					
City, State, and Zip: San Jose CA 95130					
Phone: 408 /483 - 419/					
Email: <u>auntsuzy @ hotmail. Com</u> Meeting Location: COALINGA MHOLLISTER SALINAS					

Speaker Registration Card
(Please Print)
Name: WES WHITE
Affiliation (if any): MEASURE J/Z
Address: PO BOX 6534
City, State, and Zip: SALINASICA 93912
Phone: (5(0) 274-9275
Email: Luckyagentwes@yahoo.com Meeting Location: COALINGA AHOLLISTER SALINAS
Meeting Location: ☐ COALINGA HOLLISTER ☐ SALINAS

Speaker Registration Card
(Please Print) Name: SETH CAPRON
Affiliation (if any):
Address: 1811 COLE RD
City, State, and Zip: AROWAS CA 95004
Phone:
Email: SETHCAPRON@RAZZOLINK. COM
Meeting Location: 🔲 COALINGA 📜 HOLLISTER 🔲 SALINAS

Speaker Registration Card (Please Print) Name: Natasha Wist Affiliation (if any): Address: 5850 San Felipe Rd City, State, and Zip: Hollisler 95023 Phone: Email: matishand gmal com Meeting Location: COALINGA HOLLISTER SALINAS

Speaker Registration Card
(Please Print)
Name: <u>Jeannette</u> <u>Langsfaff</u>
Affiliation (if any): San Benito Rising
Address: 163/ Tiburon Dr.)
City, State, and Zip: Hollis fer, Ca. 95023
Phone: 83/ 636 149/
Email: 1/5 chob @ gmail - Com
✓ Meeting Location: □ COALINGA □ HOLLISTER □ SALINAS

Speaker Registration Card (Please Print) Name: ANDY AS (A - CONO N Affiliation (if any): San Bay Ito Resim Address: SN Registration City, State, and Zip: ANOMAS CA 4500 V Phone: 83(-726-3350 Email: Meeting Location: COALINGA HOLLISTER SALINAS

Speaker Registration Card
(Please Print)
Name: Audles Shoch
Affiliation (if any): (uter for biological Diversity
Address: 440 Harmon Dd
City, State, and Zip: 3 So Caule (A GUGOS)
Phone: (615) 841 - 37 34
Email: asheikh @ biologica l diversity. Ory Meeting Location: COALINGA MOLLISTER SALINAS

Speaker Registration Card (Please Print) Name: Mary Hs.a. Coron Affiliation (if any): San Benito Rising Address: SOI Ricardo Dr City, State, and Zip: Aromas Phone: 831-726-3350 Email: Mary . hs.a.coron amal. Lom Meeting Location: DCOALINGA MHOLLISTER SALINAS

Speaker Registration Card
(Please Print) Name: MIKE KERH IN
Affiliation (if any): SIELRA CUB LOWA PRIETA
Address:
City, State, and Zip:
Phone:
Email: MIKE KECHING GMIL. Com Meeting Location: COALINGA CHOLLISTER SALINAS

Speaker Registration Card (Please Print) Name: Rufert Sugula Affiliation (if any): Address: 9555 Santh Leresu City, State, and Zip: Luly Phone: 408 - 427 - 7575 Email: Meeting Location: COALINGA HOLLISTER SALINAS

Speaker Registration Card
(Please Print) Name: ASH LAUTH
Affiliation (if any): CTR FOR BIOLOGICAL DIVERSITY
Address: 1212 BROADWAY STE 800
City, State, and Zip: OAKLAND, CA 94606
Phone: 510.844.7135
Email: alauthe biological diversity.org Meeting Location: COALINGA AHOLLISTER SALINAS

Speaker Registration Card
(Please Print)
Name: Alette Brooks
Affiliation (if any):
Address: POB 20331
City, State, and Zip: San Jose CA 95160
Phone: 408 705-6869
Email: alette Brooks @ gmail. com Meeting Location: COALINGA CHOLLISTER SALINAS

Speaker Registration Card
(Please Print)
Name: Aryl head
Affiliation (if any):
Address: 1200 Rancholl, Apt. 13-5
City, State, and Zip: Colfornia, Hollister 95123
Phone: (831) 313-657
Email: ZSrange 471 @gmul, com
U Meeting Location: ☐ COALINGA ☐ HOLLISTER ☐ SALINAS

Speaker Registration Card (Please Print) Name: Serry Muenzer Affiliation (if any): Sun Benito Ca Supervisor 1 Address: City, State, and Zip: Phone: Meeting Location: COALINGA HOLLISTER SALINAS

Speaker Registration Card
(Please Print)
Name: Margalot Rebeach,
Affiliation (if any): San Santo Hesing
Address:
City, State, and Zip: Hollistell (9, 95025
Phone: 83/-637-9727
Email: Declarate Declarate Declarate
Meeting Location: ☐ COALINGA ☐ HOLLISTER ☐ SALINAS



Central Coast Field Office Draft Resource Management Plan Amendment and Draft Environmental Impact Statement for Oil and Gas Leasing and Development March 16, 2017 - California State University Monterey Bay at Salinas City Center, 1 Main Street, Salinas

Name		Do you prefer to receive notifications via email? Check here						
	Affiliation	Address	City, State, Zip	Phone 831-224 659	Email	PLEASE PRINT CLEARLY		
Debra Rubin	industable	17E Garras	ild Carmel Valle	~93924	drub	oin@mon.ovax 1		
Angel head	Measure J	1290 rencho Dr.	Apt. 13-5 Hollister, CA	1.45023 (831)313	15571 20	Brange 470 agmist com		
Sera M. Frius	women's murch/	7		- 1		solvenusera Quelosocom		
Gail Chain	ber Pacif	ic Hele	7 Bx 1773 Sce & CA	(831)402				
						J comeast net		



Central Coast Field Office Draft Resource Management Plan Amendment and Draft Environmental Impact Statement for Oil and Gas Leasing and Development March 16, 2017 – California State University Monterey Bay at Salinas City Center, 1 Main Street, Salinas

Do you prefer to receive notifications via email? Check here **Email PLEASE PRINT CLEARLY** Name Affiliation Address City, State, Zip Phone Herman Gascia CHEER P.O. Box 1735 Gilroy, Ca 95021 (408) 497-3037 Herman Ccheercentral.org



Central Coast Field Office Draft Resource Management Plan Amendment and Draft Environmental Impact Statement for Oil and Gas Leasing and Development March 16, 2017 – California State University Monterey Bay at Salinas City Center, 1 Main Street, Salinas

Do you prefer to receive notifications via email? Check here

Name	Affiliation	Address	City, State, Zip	Phone	Email PLE	ASE PRINT CLEARI	LY
Lynda Marin Citiz	iens Clavate	hopby Grade	Santa Cuz, CA	831-458- L	marinoca		
Pristie Turano	yes on =	mBCP 322	mhy CA 93942	2382750	ChTuran	oroses Gma Cor	
WES WHITE	YES ON Z	PO ROY 657		(510) 274 9275	luckyagent	wes Byahoo.com	Þ
Essard MCRII	yes AZ	1 158 Kew 81 5	93901	931-737-7940	preedman.	enterbiament o	quain
Pat Abel	CDOGGR	1953 Brown	y 101	805 937-7246	Pat. Abel @	Oconservation.c	a.go
Deirdre Means		14 Nacional S	+, Salinos, CA	831 2400756			
Mirlam Bmith	СИЦ	5 est	side	831-789-603	3 msn	11HUSSS@MA	Cedy
Anna Mae G	-a26	Da Bay 93	Gonzales	726 (821)-78	-6888 am	gaza sbeglob	, È



Central Coast Field Office Draft Resource Management Plan Amendment and Draft Environmental Impact Statement for Oil and Gas Leasing and Development March 16, 2017 - California State University Monterey Bay at Salinas City Center, 1 Main Street, Salinas

Do you prefer to receive notifications via email? Check here

Name	Affiliation	Address	City, State, Zip	Phone	Email PLEASE PRINT CLEARLY
Sarbara Evans	PMC	Co book 2-26	Carnel 93921	625-1711	bjevansflamenca@lobel.net
saian Henningte	Citizen n (PMC)	72050aktrePl.	Montery 93940	831 747-4529	daian. hennington ? gmail. con
Alt: Slamine	ja.			22.71	
Severy Bean	30	Calera Gn Rd	Salmas 93908	484-2451	beverlygb@gnail.com!
DAVID PERRY	INDIVISIEUR MONTEREY BAY	& Louvaine Ct.	SEAS, DE CA- 93955	831 394-7748	SURDINE BPACISELL . NET
Patty Simone	Indivisible	2 MB	Pebble Beach 93	3993 617-36	25 Poresimone@gnail.com
arta Fife		164 Alvarado C+ Salinus CA 939	iot a	831-594- 3	3951 martafile cattener
ym y.	Tha	G. 11.	info		
har Biddle	50I	384 Sunset In Sayel (4, 9507	3 — 8	331 423 -05 14	charbet @somcast, not



Sign-In

(Note: If you are already on the mailing list, you do not need to complete your address information.)

Central Coast Field Office Draft Resource Management Plan Amendment and
Draft Environmental Impact Statement for Oil and Gas Leasing and Development
March 16, 2017 – California State University Monterey Bay at Salinas City Center, 1 Main Street, Salinas

			Do you prefer to	receive notif	fications v	via email? Check he	re \
Name	Affiliation	Address	City, State, Zip	Phone	Email	PLEASE PRINT CLEAR	RLY]
Posler Hughes	CHIZENS (1)	made Pobber					P
Brett Garre			Santa Cruz, CA 9506	50	brette	edolphyn.com	
Jeanne Tur	ner Measure	Z	Monterey	831-373-7671	iturne	r 215e comeast net	3
Laure 500	prio Measu	Mo. Co re Z	Salinas CA 939	01 831 -23	195284		0 0
RYAN STURET	PMC		MONTBREY CA 93	831 3940 86939	78 %	Handake Egmai	1.co
Janet Stah	L	148 South	view Santa Ch	15060 83 12, C9 42	60465	Jetslar@druzi	o. 2 -
CHRIS TUCK	5.C. INDIV ER 20 RO	ISIBLE GERWAY	SC 95060	1	cztu	cker@sbcglobal	net
Andres Sheike	a Cantery	la Bio Dive	isity El Sobrant	e CA	9480	}	
	-						



Central Coast Field Office Draft Resource Management Plan Amendment and Draft Environmental Impact Statement for Oil and Gas Leasing and Development March 16, 2017 - California State University Monterey Bay at Salinas City Center, 1 Main Street, Salinas

Do you prefer to receive notifications via email? Check here

Name	Affiliation	Address	City, State, Zip	Phone	Email	PLEASE PRINT CLEARLY
Lynette Perry		8 Louvaine	CT Seaside, Co 939	155 831917	2578	
CONNIE ROSE	45	of Dela Vinn Am	#306 Montey OF	1 93940 83	318095989	& CONSTANCERNE CSBCGLI
Stephen Brown	211	2 Carleton St	Berkeley CA 9470	1	stefbra	aun 435 egmarl.com
Dominico Durga	1(0	7 PAjnu H	SA 1/145 GA 97901			/
ANDY Itsia-co		RicardoDo	AROMAS CA 950	831-206 CY 2597	ando	de 70 gmail. con
	a-Coron	(1	(c	"	"	
	Gray CTA	205 945	t. Pacific Grove	93950	31-521-	natalieugraye gmail.com
Mary FLO	dea	140 He	1 -1 -1 -	a CAUZ CA 9	831359 - 1060 34	
5. luca 5/661	1	680 11		3955		. /



Central Coast Field Office Draft Resource Management Plan Amendment and Draft Environmental Impact Statement for Oil and Gas Leasing and Development March 16, 2017 - California State University Monterey Bay at Salinas City Center, 1 Main Street, Salinas

			Do you prefer to	receive notif	fications v	ia email? Check here	1
Name	Affiliation	Address	City, State, Zip	Phone	Email	PLEASE PRINT CLEARL	Y
Megan Lopez	Cherron						
CECILY A CAHIL	L sca	ccor	SANTA CKUZ	195005	ceci	cahille skeyligh	uaj.
Mike Roberts	NA	202 Rike	Terr Salina	01			4
Lubray Docas	PMC	508 18th Pacif	c Grove Ca 93950		$ad\infty 0$	ya pacbell, net	
Barbara McKinder	NA	Parifie grow	. CA 93950		MCK	inder eath. ret	
Anthony . Rocha	N/A	v U	het Blud API.303	1.0			
Roland Garward			Salmas CA9	13908 To	2WGARW	OODGGMAIL.COM	
MIKE SAINT	CCL	516 SANTA M		CA 95003	Solarev	saint@amail.com	Ø
1 - 1-000	CABRILLO COL		ATH ST. SANTA CRUZ, CA			JORDANOSKY-POWER.	



Central Coast Field Office Draft Resource Management Plan Amendment and Draft Environmental Impact Statement for Oil and Gas Leasing and Development March 16, 2017 - California State University Monterey Bay at Salinas City Center, 1 Main Street, Salinas

Do you prefer to receive notifications via email? Check here

Name	Affiliation	Address	City, State, Zip	Phone	Email PLEASE PRINT CLEARLY
But Sizal	en 95.	55 Sant	a teres Gety	Cal 95.	SS-BF. Sig. At. HOTM
Quen A	aun Ba	X442	Selevois	9390.	2 831.606866
	00				

Speaker Registration Card (Please Print) Name: Beverly Bean Affiliation (if any): Address: 39 Calera Canyon Rd City, State, and Zip: Salinas CA 93908 Phone: 831-484-2451 Email: Weverlygb a g Mail. Com Meeting Location: COALINGA HOLLISTER SALINAS

Speaker Registration Card
(Please Print)
Name: Daian ("Drane") Hennington
Affiliation (if any): Citizen, resident Monte org Cound
Address: 7205 Bak Tree Pl
City, State, and Zip: Montery CA 73940
Phone: 831-747-4529
Email: dacan. hennington@gmail.com
Meeting Location: ☐ COALINGA ☐ HOLLISTER ☐ SALINAS

Speaker Registration Card
(Please Print)
Name: YOLV THUGHES
Affiliation (if any): CHZEW Elewate Lobby
Address:
City, State, and Zip:
Phone:
Email: Phrainter @ Cruzio.com
Meeting Location: ☐ COALINGA ☐ HOLLISTER ☐ SALINAS

Speaker Registration Card
(Please Print)
Name: ASH LAUTH
Affiliation (if any): CTR for Bro . DIV.
Address: Z Z BROADWAY STE 800
City, State, and Zip: OAKLAND, CA 94606
Phone: 510.844.7135
Email: alauthe bological diversity. org Meeting Location: COALINGA HOLLISTER & SALINAS

Speaker Registration Card (Please Print) Name: ______ Hughes Affiliation (if any): ______ Cli Marke Lobbey, Sourta Cruz Address: ______ City, State, and Zip: ______ Phone: ______ Email: _____ Prainter @ SALINAS

\bigcirc
Speaker Registration Card
(Please Print)
Name: DAVE BERRY
Affiliation (if any): INDIVISIBLE MONTEREY BAY VOLUNTZERS
Address: 8 LOUVAINE CT.
City, State, and Zip: SEASINE, CA, 93955
Phone: 831-394 - 7748
Email: SURONDE @ PACBELL . NET
Meeting Location: ☐ COALINGA ☐ HOLLISTER ★ SALINAS

Speaker Registration Card
(Please Print)
Name: Marta Martinez - Fife
Affiliation (if any): cetizen
Address: Lely Alvando Ct. Sulvas (A 93907
City, State, and Zip:
Phone:
Email: Martafife eath. net
Meeting Location: ☐ COALINGA ☐ HOLLISTER SALINAS

Speaker Registration Card
(Please Print)
Name: ANDY H31A-CORON
Affiliation (if any): PROTECT Monferry County
Address: 501 Recardo
City, State, and Zip: AROMAS CA G.SOC Y
Phone: 831 - 726-3350
Email:

(a)

Phone: 831-687-0166

Email: Solar ev saint @ amaiz.com

Meeting Location: 🔲 COALINGA 🔲 HOLLISTER 🔯 SALINAS

Speaker Registration Card

(Please Print)

Name: JOE JORDAN

Affiliation (if any): CABRILLO COLLEGE

Address: 140 HEATH ST.,

City, State, and Zip: SANTK CRUZ, CA. 95060

Phone: 831/334-1838

Email: JJORDAN @ SKY-POWER, ORG

Meeting Location: COALINGA HOLLISTER SALINAS

Speaker Registration Card
(Please Print)
Name: Mary Floder
Affiliation (if any): educator in Merelercy 6
Address: 140 Heath St
City, State, and Zip: Santa Crey (A 95060)
Phone: 831 359-35039
Email: flo abluebind creek, net
Meeting Location: COALINGA HOLLISTER SALINAS

Email: <u>Cztucker@sbcglobalonet</u>

Phone:

Meeting Location: ☐ COALINGA ☐ HOLLISTER ☐ SALINAS

Speaker Registration Card
(Please Print)
Name: Gail Champers
Affiliation (if any): Pace fic Valley School
Address: 4067 Box 1773
City, State, and Zip: Big Sur CA 93920
Phone: (831) 402 6954
Email: Skypilat 12000 (a) concest, not
Meeting Location: COALINGA HOLLISTER SALINAS

Speaker Registration Card

Name: Meeting Location: COALINGA HOLLISTER SALINAS

Speaker Registration Card

(Please Print)
Name: Turano
Affiliation (if any): SASS - MAPP
Address: PO BOX 322
City, State, and Zip: MAN, CA 93942
City, State, and Zip: MAN, CA 93942 Phone: (831) 238-2750
Email: <u>CL Turano Pose</u> a G mail. Com
Meeting Location: ☐ COALINGA ☐ HOLLISTER ☐ SALINAS

Speaker Registration Card

(Please Print)

Name: Matalie M. Gray

Affiliation (if any): CTA - California Teachers Association

Address: 305 94 St.

City, State, and Zip: Pacific Grove, CA 93950

Phone: 831-521-6843

Email: Matalieugrayo gmail. Com

Meeting Location: COALINGA HOLLISTER SESALINAS

Speaker Registration Card
(Please Print)
Name: Sara Frias
Affiliation (if any): MEASUARE J Z
Address:
City, State, and Zip:
Phone: (831) 5373792
Email: Solylun25212/2/2200-Com
Meeting Location: ☐ COALINGA ☐ HOLLISTER ☐ SALINAS

Meeting Location: □ COALINGA □ HOLLISTER □ SALINAS

Appendix B

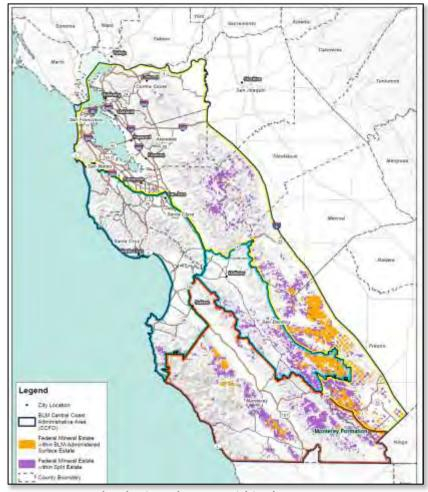
Meeting Handouts: Project Fact Sheet & Meeting Presentation



Central Coast Field Office Draft Resources Management Plan Amendment and Draft Environmental Impact Statement for Oil and Gas Leasing and Development – Public Meetings

March 2017

The United States (US) Department of the Interior, Bureau of Land Management (BLM), Central Coast Field Office (CCFO) has prepared a Draft Resource Management Plan Amendment and Environmental Impact Statement (RMPA/EIS) for Oil and Gas Leasing and Development to analyze the effects of alternative oil and gas management approaches on lands with Federal mineral estate within the CCFO. The current management decisions for oil and gas resources are described in the 2007 Resource Management Plan for the Southern Diablo Mountain Range and Central Coast of California.



Federal Mineral Estate within the BLM CCFO

The purpose of this amendment to the 2007 RMP is to determine which BLM-managed lands or subsurface Federal minerals (see figure) are open or closed to oil and gas leasing and which restrictions apply to protect specific resources. The RMPA would not authorize any actual drilling for exploration or development of oil and gas resources. Actual drilling authorization would be analyzed on a site-specific basis dependent on the project specifications before the BLM at that time.

There is also a need to determine appropriate stipulations for the two suspended non–no surface occupancy (NSO) leases referenced in Case No. 11-06174 and the 12 prospective non-NSO leases identified in Case No. 13-01749.¹

Reasonably Foreseeable Development Scenario

The BLM development a new Reasonably Foreseeable Development (RFD) Scenario that considered current and future use of well stimulation technologies, including hydraulic

fracturing, acid matrix stimulation and acid fracturing, and future uses of enhanced oil recovery. Because this RFD Scenario forecasts a greater amount of development as compared to the scenario developed for the 2007 RMP, there is a need to consider whether the land use plan decisions in the 2007 RMP should be adjusted to address the current and potential future uses of well stimulation technologies.

The Center for Biological Diversity v. Bureau of Land Management (Case No. 11-06174) decision determined that the BLM violated NEPA when it failed to prepare an EIS prior to issuing two non-NSO leases. BLM has agreed to prepare an EIS to analyze and assess the adequacy of proposed stipulations for the non-NSO leases referenced in Case No. 11-06174, and has suspended operations and production on those leases. The BLM has also agreed to not issue and to assess the adequacy of proposed stipulations for 12 prospective non-NSO leases identified in Case No. 13-01749, pending completion of the EIS (Center for Biological Diversity v. Bureau of Land Management, 2014).

The 2015 RFD Scenario assumes that the current development trends in this region are likely to continue for the next 15 to 20 years. It estimates between 0 and 32 development wells could be expected on Federal mineral estate within existing fields in the CCFO Planning Area and three to five exploratory wells would be drilled on Federal mineral estate in the CCFO Planning Area. Given the limited extent of Federal mineral estate (793,000 acres) within the entire Planning Area (6.8 million acres), it is unlikely that more than a total of 37 exploratory and development wells will be drilled on new Federal oil and gas leases over the next 15 to 20 years. Well stimulation technologies and enhanced oil recovery techniques are assumed to be used on any or all of these wells.

Alternatives

As noted above, each alternative includes lands that would be open and closed to oil and gas leasing. Table 1 provides an overview, including acreages, for each alternative. Table 2 summarizes the leases subject to the settlement by alternative.

Alter- native	Areas Closed / Open to Oil & Gas Leasing	Stipulations	Open with CSU ²	Closed	Open with NSO ³
A (No Action)	Open areas would remain open; Areas closed under 2007 RMP would remain closed (Wilderness, WSAs, ⁴ Clear Creek Serpentine ACEC, Ft. Ord National Monument).	Stipulations under the 2007 HFO RMP. NSO stipulations for: ACECs; and R&PP leases. Endangered Species stipulations for all open areas.	683,800	67,500	41,700
В	Lands within oil & gas fields and 0.5-mile buffer areas currently defined by DOGGR would be open; All other areas would be closed including those in the 2007 RMP.	CSU stipulations on lands open to leasing.	39,000	754,000	N/A
С	High oil & gas occurrence potential areas or lands within oil and gas fields and 0.5-mile buffer areas would be open (except core population areas of the giant kangaroo rat in the vicinity of Panoche, Griswold, Tumey, and Ciervo Hills); Moderate, low and no oil and gas potential areas would be closed; Areas closed under 2007 RMP would remain closed.	CSU stipulations on lands open to leasing. NSO stipulations for: T&E critical habitat; BLM developed recreation sites and administrative sites; and Special status split estate lands (state and county parks, conservation easements, land trusts, scenic designations).	368,800	394,400	29,800
D	Federal mineral estate underlying BLM surface estate would be open; Split estate lands would be closed; Ciervo Panoche Natural Area would be closed; Areas closed under 2007 RMP would remain closed.	CSU stipulations on lands open to leasing. NSO stipulations for: ACECs; and R&PP leases.	121,200	655,400	16,400

Table 1. Summary of Alt	ternatives⁺
-------------------------	-------------

Alter- native	Areas Closed / Open to Oil & Gas Leasing	Stipulations	Open with CSU ²	Closed	Open with NSO ³
E	Federal mineral estate within California DWR Bulletin 118 groundwater basins and sub-basins would be closed; all other Federal mineral estate would be open; Areas closed under 2007 RMP would remain closed.	CSU stipulations on lands open to leasing. NSO stipulations for: Hydrologic Units intersecting EPA impaired, perennial surface waters, or non-impaired, perennial surface waters that intersect split estate; Hydrologic Unit subwatersheds with the highest aquatic intactness score O.25 miles from non-impaired, perennial surface waters; and O.25 miles from eligible Wild & Scenic Rivers.	487,200	99,400	206,400

^{1 -} All numbers are in acres.

Table 2. Summary of Leases Subject to Settlement by Alternative

	Calculated GIS Acres Open with CSU	Calculated GIS Acres Closed	Calculated GIS Acres Open with NSO	
Alternative A (No Action)	17,600	N/A	N/A	
Alternative B	3,800	13,800	N/A	
Alternative C (Preferred)	17,600	N/A	N/A	
Alternative D	4,400	13,200	N/A	
Alternative E	10,000	300	7,300	

Preferred Alternative. Alternative C is the BLM's current Preferred Alternative. This is not a final agency decision, but instead an indication of the agency's preliminary preference. The Proposed RMP may reflect changes or adjustments based on information received during public comment, new information, or changes in BLM policies or priorities. The Proposed RMP may include objectives and actions described in the other analyzed alternatives. For this reason, BLM invites and encourages comments on all alternatives, objectives, and actions described in this Draft RMPA/Draft EIS.

Environmental Consequences

The analysis of all alternatives assumes up to 37 wells would be drilled resulting in an estimated 206 acres of ground disturbance.

Alternative A would open the greatest number of acres of Federal mineral estate to potential oil and gas development. It provides the most flexibility for oil and gas drilling. It would have the greatest potential for causing localized air quality impacts to sensitive receptors. The alternative could impact the largest number

^{2 -} CSU: Controlled Surface Use, use and occupancy is allowed (unless restricted by another stipulation), but identified resource values require special operation constraints that may modify the lease rights.

^{3 -} NSO: No surface occupancy, use or occupancy of the land surface for fluid mineral exploration or development is prohibited to protect identified resource values.

^{4 -} WSA = Wilderness Study Areas, ACEC = Area of Critical Environmental Concern, R&PP = Recreation & Public Purpose lease, DOGGR = California Department of Conservation Division of Oil, Gas, & Geothermal Resources, T&E = Threatened & Endangered species, DWR = California Department of Water Resources

of groundwater basins assigned a high ranking priority and the largest number of watersheds. It is the least protective of biological resources and has the greatest potential for impacts to National Wild and Scenic Rivers.

Alternative B would open the fewest acres of Federal mineral estate to potential oil and gas development. It provides the least flexibility for oil and gas drilling and would substantially limit future wildcat wells. It confines impacts to the public due to risk of upset to the smallest area and would likely have the shortest emergency response times. With Alternative E, it would impact the fewest groundwater basins assigned a high ranking priority and watersheds. It would have the potential to be inconsistent with fewer Visual Resource Management Class objectives and would have the least adverse effects to Special Management Areas and negligible impacts to National Wild and Scenic Rivers.

Alternative C would balance open and closed acreages of Federal mineral estate, with almost the same amount of each. It provides more flexibility for oil and gas drilling than Alternatives B and D but less than Alternatives A and E. It is the most protective of threatened and endangered species critical habitat. It has the greatest potential for adverse effects to Special Management Areas.

Alternative D would open the second fewest acres of Federal mineral estate to potential oil and gas development and would open no split estate lands, limiting the flexibility for oil and gas drilling. It is the most protective of the Ciervo Panoche Natural Area and the special status species found in that region. It has no potential adverse effects from split estate lands but would limit some of the economic benefits of oil and gas development in certain areas.

Alternative E would open the second highest number of acres of Federal mineral estate to potential oil and gas development. It is the most protective for groundwater resources and with Alternative B, would impact the fewest number of watersheds. It has the potential to be inconsistent with the largest number of Visual Resource Management Classes, including Class I, the most protective class.

Next Steps

The comment period on this Draft RMPA/EIS ends April 6, 2017. Comments can be sent to:

BLM, California State Office Attn: CCFO O&G Leasing EIS 2800 Cottage Way, Room W-1623 Sacramento, CA 95825 Email: BLM CA OGEIS@blm.gov

After comments are received they will be evaluated. Substantive comments could lead to changes in one or more of the alternatives, or in the analysis of environmental consequences. A Proposed RMPA/Final EIS will then be completed and released for a review period. If protests are received on the Proposed RMPA/Final EIS, they will be reviewed and addressed by the Director of the BLM before a Record of Decision and Approved Plan is released.

Information on the project can be found on the BLM's ePlanning website:

https://eplanning.blm.gov/epl-front-office/eplanning/nepa/nepa_register.do

or

https://tinyurl.com/jhsrwrp

U.S. Bureau of Land Management Central Coast Field Office

Oil & Gas

Leasing and Development RESOURCE MANAGEMENT PLAN AMENDMENT

PUBLIC MEETING

March 2017



Overview of Presentation

- BLM's Mission
- Planning Area Federal Minerals
- NEPA & FLPMA
- Draft Resource Management Plan (RMP)
 Amendment
 - Range of Alternatives & Preferred Alternative
- Reasonably Foreseeable Development (RFD)
 Scenario
- Draft Environmental Impact Statement (EIS)
- How to Comment



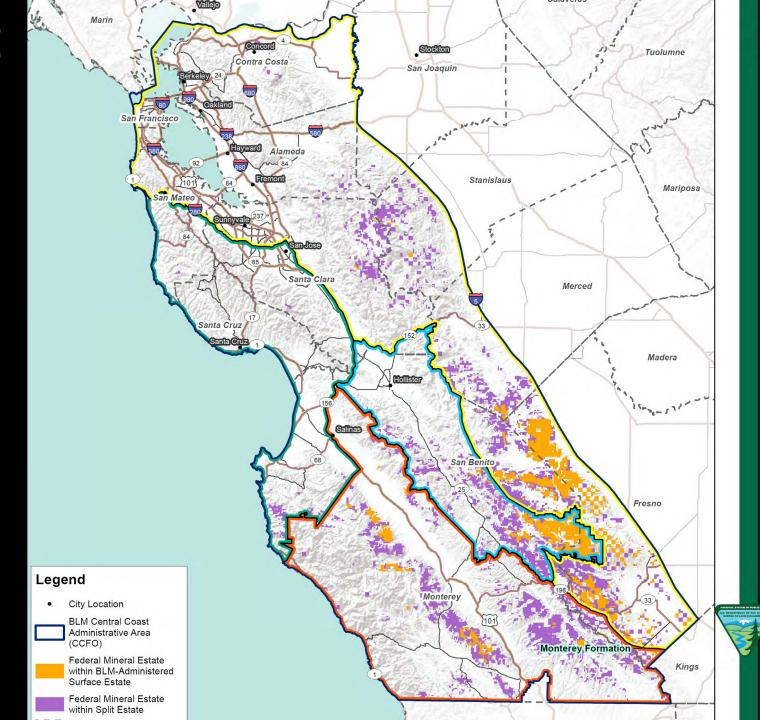
Bureau of Land Management

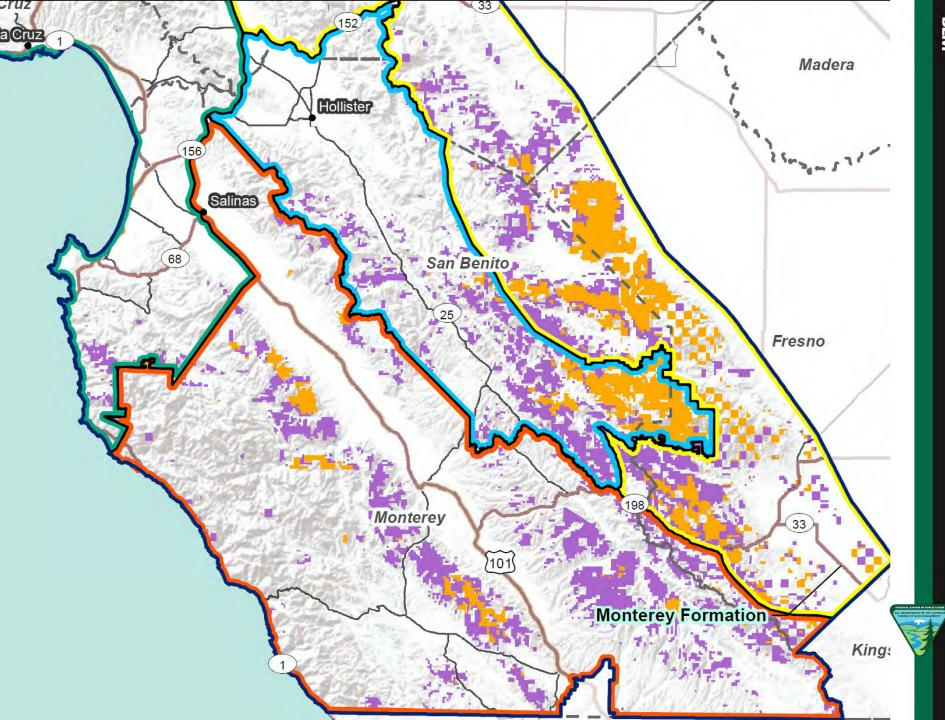
- The BLM is the federal agency that has the delegated authority to manage public lands and all onshore federal mineral estate on behalf of the American people.
- The BLM's multiple-use mission is: "...to sustain the health, diversity, and productivity of the public lands for the use and enjoyment of present and future generations."
- The BLM accomplishes this by managing such activities as outdoor recreation, livestock grazing, mineral development, and energy production, and by conserving natural, historical, cultural, and other resources on public lands.



Planning Area

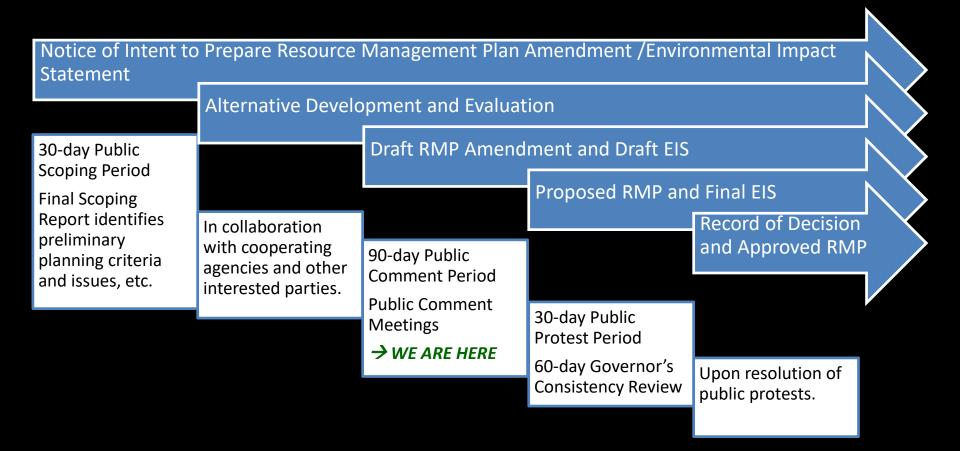
Federal Mineral Estate





National Environmental Policy Act (NEPA)

Federal Land Policy Management Act (FLPMA)



Phases of BLM Authorization – Oil and Gas

Land Use Plans

RMP's, as amended, define which federal minerals are open or closed to leasing

RMP's also identify stipulations for BLM lease areas



We are here

Leasing

Occurs via lease sale

Only in areas defined as "open to leasing" in RMP

Environmental review and public notice required

Offer lease at public auction

Bidders must agree to lease stipulations and protect identified resources

Development

Receive Application for Permit to Drill (APD) from oil or gas company

Confirm proposed activities conform to lease stipulations

Apply Conditions of Approval to specific plan of operations

Issue or Deny Permit to Drill





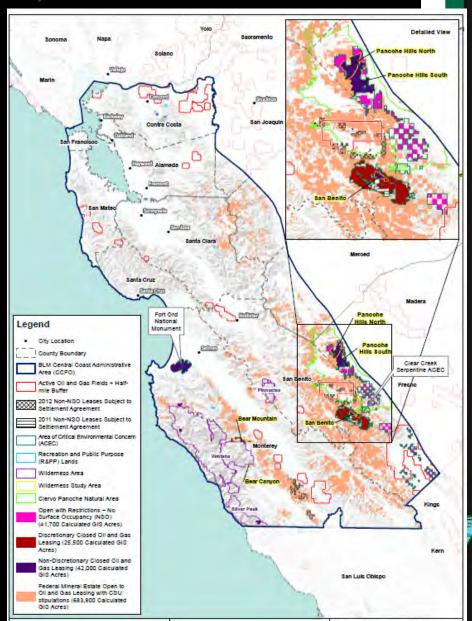
RMP Amendment

- Describes which lands are open or closed to oil and gas leasing
- Defines leasing restrictions to protect resources
- Does <u>not</u> authorize drilling for oil and gas resources



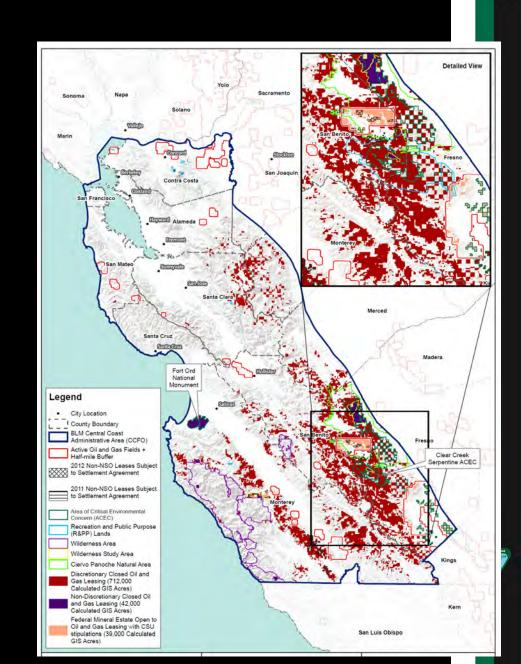
Alternative A (No Action)

- Continue current management
- Federal mineral estate OPEN <u>except</u>:
 - DesignatedWilderness
 - Wilderness StudyAreas
 - Fort Ord National Monument,
 - Clear CreekSerpentine ACEC



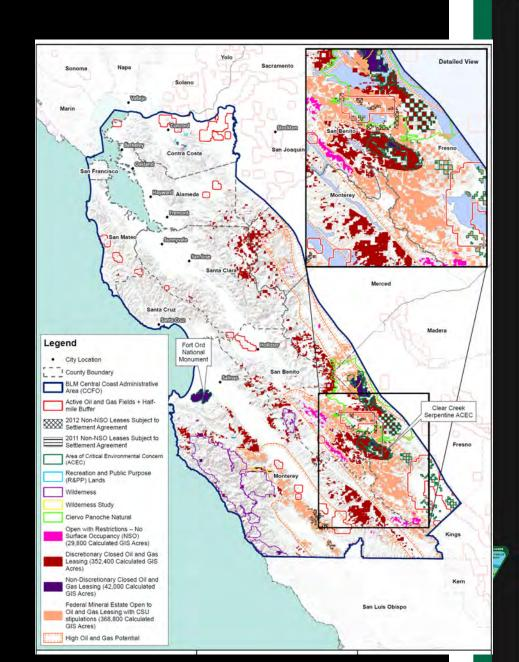
Alternative B

- Federal mineral estate CLOSED except:
 - Within boundaries of oil & gas fields, plus 0.5-mile buffer
 - Only up to 32development wellsanticipated
 - No exploratory wells



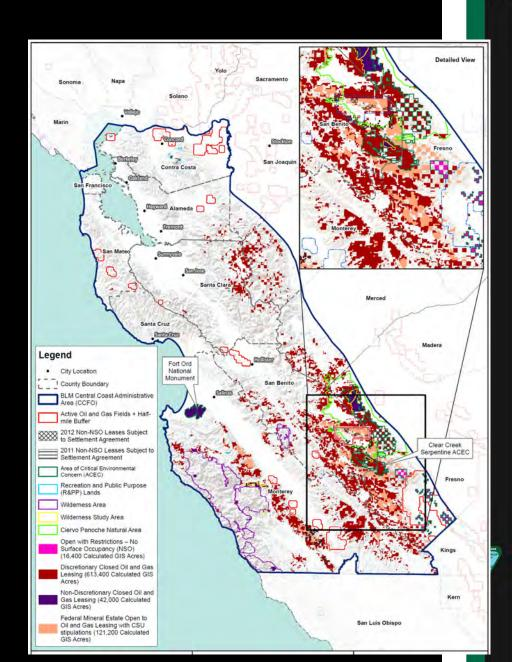
Alternative C

- Unless currently closed, Federal mineral estate OPEN in areas with high oil & gas potential and within oil & gas fields except:
 - Core populations
 of giant kangaroo
 rat (GKR) in
 sensitive areas



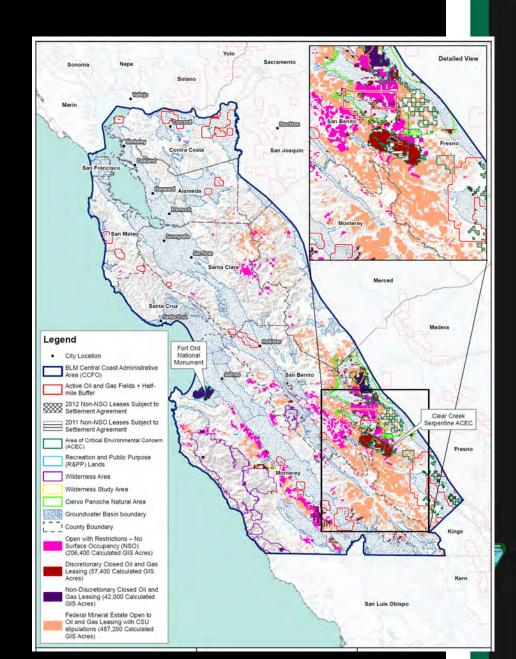
Alternative D

- Unless currently closed, Federal mineral estate
 OPEN except:
 - Split estate lands
 - Ciervo PanocheNatural Area



Alternative E

- Unless currently closed, Federal mineral estate
 OPEN except:
 - California
 Department of
 Water Resources
 (CDWR)
 groundwater
 basins or sub basins



Reasonably Foreseeable Development (RFD) Scenario

- RFD scenario's describe information used to determine where oil and gas leasing and development may occur in a planning area.
- Central Coast Field Office RFD Scenario estimates:
 - between 0 & 32 development wells over 15 yrs
 - Between 3 to 5 exploratory wells
 - Well stimulation technologies and enhanced oil recovery techniques assumed on any or all of these wells



Environmental Impact Statement

- EIS presents the affected environment and environmental consequences of alternatives
 - Alternative A: most flexibility for oil & gas drilling, least protective of biological resources
 - Alternative B: least flexibility for oil & gas drilling, reduces effects
 - Alternative C: balances open and closed areas and most protective of critical habitat
 - Alternative D: limits flexibility for oil & gas drilling on split estate lands and most protective of Ciervo Panoche Natural Area
 - Alternative E: most protective of groundwater resources



How to Comment

Please send comments by April 6, 2017 to:

Mail:

BLM, California State Office

Attn: CCFO O&G Leasing EIS

2800 Cottage Way, Rm. W-1623

Sacramento, CA 95825

Email: BLM_CA_OGEIS@blm.gov

Keep up to date: BLM ePlanning website

(https://eplanning.blm.gov/epl-front-office/eplanning/nepa/nepa_register.do)

